VICTORY AND OCCUPATION

History of U.S. Marine Corps Operations in World War II



VOLUME V

HISTORICAL BRANCH, G-3 DIVISION, HEADQUARTERS, U.S. MARINE CORPS

Victory and Occupation

HISTORY OF U. S. MARINE CORPS

OPERATIONS IN WORLD WAR II

VOLUME V

by
BENIS M. FRANK
HENRY I. SHAW, JR.

Historical Branch, G-3 Division, Headquarters, U. S. Marine Corps

1968

Other Volumes in this Series

Ι

LtCol Frank O. Hough, Maj Verle E. Ludwig, and Henry I. Shaw, Jr.

Pearl Harbor to Guadalcanal

II

Henry I. Shaw, Jr. and Maj Douglas T. Kane

Isolation of Rabaul.

III

Henry I. Shaw, Jr., Bernard C. Nalty, and Edwin T. Turnbladh

Central Pacific Drive

Library of Congress Catalog Card No. 58-60002

PCN 19000262800

Foreword

This book represents the final work in the five-volume history of Marine Corps operations in World War II. The story of the Okinawa campaign, told earlier in a separate monograph, has been reevaluated and rewritten to detail events in proper proportion to each other and in a correct perspective to the war as a whole. New material, particularly from Japanese sources and from the recorded interviews conducted with senior Marine Corps officers who participated in the Marine Corps Oral History Program, has been included to provide fresh insight into the Marine Corps' contribution to the final victory of the Pacific War.

These pages cover Marine Corps activities in the Okinawa invasion and the occupations of Japan and North China as well as the little-known story of Marine prisoners of war. The book relates the Corps' postwar demobilization and reorganization programs as well. By 1945, amphibious warfare doctrine and techniques had become highly developed. While new and improved weapons were employed in the Okinawa campaign, the landing operation itself realistically demonstrated the soundness of fundamental amphibious doctrine developed over the years by the Navy and the Marine Corps. Again, as at Guadalcanal, the battle for Okinawa clearly reemphasized the fact that basic Marine Corps tactics and techniques were sound. An outgrowth of the lessons learned at Okinawa was the establishment of a balanced air-ground amphibious force in readiness which has become the hallmark of the present-day Marine Corps. Many of the senior officers and commanders at Okinawa were prewar teachers and planners who had participated in the early operations of the war in the Pacific. The successful application at Okinawa of the knowledge, expertise, and experiences of these individuals against a fanatic foe fighting a last-ditch battle to protect his homeland was a vital factor in the final victory over Japan.

The assault and capture of Okinawa represents the most ambitious joint Army-Navy-Marine Corps operation in the history of the Pacific War. Statistically, in comparison to previous assaults in this war zone, the numbers of men, ships, and planes as well as the tons of munitions and supplies employed in this campaign stagger the imagination. But, had the enemy not capitulated in face of the American victories in the western Pacific and as a result of the atom bomb attacks on Hiroshima and Naga-

IV FOREWORD

saki, the personnel and logistics figures reflecting the requirements for the planned assault on Japan would have been even more overwhelming. Fortunately for both sides, the war ended before more blood was shed.

After participating in several Central Pacific landings, I returned to the United States and was assigned to Headquarters Marine Corps. From this vantage point, I observed the conduct of Marine Corps operations in the late stages of the war, when ground, sea, and air forces drove relentlessly towards the heart of the Japanese Empire. I also viewed with great pride the outstanding performance of duty of Marine occupation troops in Japan and North China. Here, small units and individual Marines proved themselves and the validity of Marine Corps training and discipline under conditions that were often trying. The fund of command experience acquired by junior officers and noncommissioned officers in a variety of circumstances has since been drawn on constantly in peace and war.

Similarly, the discipline and training of Marines captured at the outbreak of the war and after was tried and found not wanting in face of trials that beggar the imagination. In their own way, against the everpresent threat of death, these men continued fighting the enemy by various means, including sabotage and escape. The heroism of such Marines equalled and at times surpassed the records of the men who were engaged in the march across the Pacific. The record of our Marine POWs in World War II is something we can all be proud of.

Like other active duty Marines at the end of the war, I, too, experienced the period of transition when the Corps reverted to a peacetime role in the defense of this nation. Responsive to its combat experiences in World War II, the Marine Corps made many tactical and organizational changes, as this book shows. Unchanged, however, was our highly prized esprit de corps, which, even as this is written, is being as jealously guarded as when our Corps was first formed.

When the roll of America's battle honors is read, the names of the World War II campaigns in which Marines fought—Wake Island to Okinawa—will strike a familiar ring to all who cherish liberty and freedom. I am proud of my association with the men who won these honors and to have shared their hardships and their victories.

Wallace M. Greene, Jr.

WALLACE M. GREENE, JR. GENERAL, U.S. MARINE CORPS COMMANDANT OF THE MARINE CORPS

Reviewed and approved 29 November 1967

Preface

After the amphibious assault of Guadalcanal, which marked the opening of the American offensive in the Pacific, the steadily accelerating tempo of successful operations against the enemy inexorably led to an Allied victory in the war. Highlighting American operations was the Navy-Marine Corps team's extensive reliance on the employment of amphibious warfare techniques developed in the years before the war and improved upon under combat conditions.

The Okinawa landing has been accurately depicted as representing the culmination of amphibious development in the Pacific War and as the most audacious and complex military effort undertaken by amphibious forces of the Pacific Fleet. This operation also marked the last major ground action of the war against Japan, and the touchstone to the decisive Allied victory here was the massive interservice effort which, as much as anything else, hastened enemy capitulation.

Victory at Okinawa and the subsequent end of the war did not signal any letdown in the number and types of missions facing the Marine Corps, for at the same time that the postwar demobilization program drastically reduced their strength, Fleet Marine Force units were assigned to occupation duty in Japan and North China and to re-establishing the Pacific garrisons. This book treats these and such other hitherto-unpublished matters as the tragic story of those Marines who became prisoners of war. Appearing here also for the first time is a full treatment of the development and organization of the Marine infantry division and the many changes it experienced during the course of the war. In addition, this book presents an overview of the salient facts concerning Marine Corps campaigns in the Pacific War first discussed in the previously published volumes of this series.

Our purpose in publishing this operational history in durable form is to make the Marine Corps record permanently available for study by military personnel and the general public as well as by serious students of military history. We have made a conscious effort to be objective in our treatment of the actions of Marines and of the men of other services who fought at their side. We have tried to write with understanding about our former enemies and in this effort have received invaluable help from the Japanese themselves. Few people so militant and unyielding in war have, in VI PREFACE

peace, been as dispassionate and analytical about their actions. We owe a special debt of gratitude to Mr. Susumu Nishiura, Chief of the War History Office, Defense Agency of Japan, and to the many researchers and historians of his office that reviewed our draft manuscripts.

This five-volume series was planned and outlined by Mr. Henry I. Shaw, Jr., Chief Historian, while Mr. Benis M. Frank was responsible for Volume V itself. Mr. Shaw wrote the story of Marines in North China and his earlier research and writing provided the basis for that part of the book concerning Marines in the occupation of Japan. Mr. Frank wrote the rest of this book, revising and editing it for publication. In his research on the Okinawa operation, Mr. Frank frequently consulted the material assembled for the monograph Okinawa: Victory in the Pacific by Major Charles S. Nichols, Jr., and Mr. Shaw. Mr. Frank also prepared all the appendices. Successive Heads of the Historical Branch—Major John H. Johnstone, Colonel Thomas G. Roe, Colonel Joseph F. Wagner, Jr., Lieutenant Colonel Richard J. Schening, and Colonel Frank C. Caldwell—made the final critical review of portions of the manuscript. The book was completed under the direction of Colonel Caldwell, current Head of the Branch.

A number of leading participants in the actions described have commented on the preliminary drafts of pertinent portions of the book. Their valuable assistance is gratefully acknowledged. Several senior officers, in particular General Alexander A. Vandegrift, General Lemuel C. Shepherd, Jr., General Gerald C. Thomas, Lieutenant General Keller E. Rockey, Lieutenant General Louis E. Woods, Lieutenant General Pedro A. del Valle, Lieutenant General Francis P. Mulcahy, Major General DeWitt Peck, Major General William A. Worton, Major General Ford O. Rogers, Major General Wilburt S. Brown, and Rear Admiral Charles J. Moore made valuable additions to their written comments during personal interviews. A number of these interviews were conducted by Mr. Frank in his capacity as Head of the Oral History Unit, Historical Branch, which administers the Marine Corps Oral History Program.

Special thanks are due to the historical agencies of the other services for their critical readings of draft chapters of this book. Outstanding among the many official historians who measurably assisted the authors were: the late Dr. John Miller, Jr., Deputy Chief Historian, and Dr. Stetson Conn, Chief Historian, Office of the Chief of Military History, Department of the Army; Dr. Dean C. Allard, Head, Operational Archives Branch, Naval History Division, Department of the Navy; and Dr. Robert F. Futrell, Historian, Historical Studies Branch, U. S. Air Force Historical Division, Aerospace Studies Institute, Maxwell Air Force Base.

Chief Warrant Officer Jo E. Kennedy, and his predecessors as Historical Branch Administrative Officer, Second Lieutentant Gerald S. Duncan and First Lieutenants John J. Hainsworth and D'Arcy E. Grisier, ably

PREFACE

handled the many exacting duties involved in processing the volume from first drafts through final printed form. A number of the early preliminary typescripts were prepared by Mrs. Miriam R. Smallwood, Mrs. Joyce E. Bonnett, and Miss Alexandria Jozwick, while the remainder were done by Miss Kay P. Sue, who expertly handled the painstaking task of typing the final manuscript for the printer. Miss Sue also did much of the meticulous work demanded in preparing the index.

The maps were drafted by Sergeant Thomas L. Russell. Unless otherwise noted, official Department of Defense photographs have been used throughout the text.

H. NICKERSON, JR.

MAJOR GENERAL, U.S. MARINE CORPS ASSISTANT CHIEF OF STAFF, G-3



Contents

PART I PROLOGUE TO THE END

CHAPTER	PAGE
1. Strategic Background	3
2. The Japanese Situation	14
3. Marine Corps Order of Battle	23
PART II OKINAWA	
1. The Target and the Enemy	31
2. Project ICEBERG	57
3. Assault Preparations	83
4. The First Days Ashore	109
5. Phase I Continued	157
6. The Defense Stiffens	188
7. Forging Ahead	214
8. Reduction of the Shuri Bastion	244
9. Breakout to the South	288
10. Battle's End	325
11. ICEBERG Dissolves	367
PART III THE END OF THE WAR	
1. Future Operations	397
2. The Closing Days	410
3. Return to the Islands	449
PART IV OCCUPATION OF JAPAN	
1. Initial Planning and Operations	475
2. Kyushu Deployment to December 1945	497
3. Last Months in Japan	510

X CONTENTS

PART	\mathbf{v}	NORTH	CHINA	MARINI	25

CHAPTER	PAGE
1. Background for Military Assistance	521
2. Ashore in North China	537
3. An Extended Stay	571
4. Abortive Peace Mission	594
5. Withdrawal of the 1st Marine Division	615
6. Withdrawal	635
PART VI CONCLUSION	
1. Amphibious Doctrine in World War II	653
2. A Final Accounting	677
APPENDICES	
A. Marine POWs	731
B. Bibliographical Notes	790
C. Guide to Abbreviations	804
D. Military Map Symbols	810
E. Chronology	811
F. Fleet Marine Force Status—30 April 1945	819
G. Fleet Marine Force Status—31 October 1946	835
H. Table of Organization G-100—Marine Division	840
I. Comparison of Organization—Marine Division	843
J. Comparison of Equipment—Marine Division	847
K. World War II Development of the Marine Infantry Regiment.	849
L. Marine Task Organization and Command List	852
M. Marine Casualties	884
N. Unit Citations	885
Index	893
ILLUSTRATIONS	
Admiral Nimitz Briefs the President at Pearl Harbor	10
Combined Chiefs of Staff Meet at Quebec	10
Thirty-second Army Officers Sit For a Portrait	42
North Bank of the Bishi Gawa	42

CONTENTS XI

ILLUSTRATIONS—Continued		PAGE
Landing Craft Form Up For the Run to Kerama Retto Beaches		101
155mm Guns of the 420th Field Artillery Group on Keise Shima		101
Main Batteries of USS Tennessee Hurl Tons of Explosives		110
Aerial View of the Hagushi Anchorage		110
Bewildered Civilians	•	124
Two Marines Safeguard a Young Okinawan		124
Heavy Undergrowth on the Ishikawa Isthmus		133
Grinning Troops of the 29th Marines Heading For Chuta		133
Japanese 105mm Gun Captured on Yae Take		137
Suicide Boats Found at Unten Ko		137
USS Enterprise Is Hit By a Kamikaze		156
Tracers Fill the Sky		156
Yellow Beach 3 On L Plus 2		161
Causeways Relieve Logistical Problems		161
Marine Reconnaissance Personnel Prepare Rubber Boats		165
Dominating Ie Shima is Iegusugu Yama		165
Marine Rocket Launchers in Support of the Drive South		170
Awacha Pocket		170
Sugar Loaf Hill		246
Tanks Evacuate the Wounded		246
Wana Ridge		25 8
105mm Howitzer of the 15th Marines		25 8
Aerial View of Shuri on 28 April		279
Shuri, One Month Later		279
Corkscrew		285
Blowtorch		285
Air Delivery Section Marines		294
VMTB-232 TBM Drops Supplies		294
6th Division Marines Land on Oroku Peninsula		317
Final Sweep of Oroku Peninsula		317
Marine Casualties Are Evacuated by Spotter Plane		336
8th Marines Landing on Iheya Shima		336
Marine Tanks Shelling Positions in the South		355
Cooperative Prisoners		355
Men of the Tenth Army Pay Homage		366
Surrender of All Japanese Forces in the Ryukyus		366
VMF(CVS)-511 Corsair Ready to be Launched		42 0
An Explosion Rips the Critically Damaged Franklin	•	42 0
Among the Few Marines Present At the Surrender Ceremony .	•	440
Corsairs and Hellcats Fly in Formation Over Tokyo Bay		440
To The Colors		458

XII CONTENTS

ILLUSTRATIONS—Continued	PAGE
Fleet Landing Force Personnel Are Transferred	480
Members of the Yokosuka Occupation Force	486
General Clement Looks Over Yokosuka Naval Base	486
The "New" 4th Marines Passes in Review	491
26th Marines Moves Into Sasebo	491
Battered Buddhist Figures	504
More Than 200 Japanese Planes Are Destroyed	504
1st Marine Division Troops Landing at Taku	554
Tientsin Citizens Welcome First Marines To Return	554
Navy Carrier Planes in a "Show of Force"	562
Repatriated Japanese Soldiers Salute American Flag	562
Arrow Directs Corsairs to Village	587
Communist Mine Damages Roadbed	587
Chinese Nationalist Sentries	646
A Portion of the Marines Remaining in Tsingtao	646
North China Marines	735
POW Quarters at Fengt'ai	735
Shadow of a B-29 on a Supply Drop	784
American and British POWs	784
MAPS	
1. Nansei Shoto	33
2. Okinawa Shima	35
3. Japanese Defensive Positions	52
4. ICEBERG Scheme of Maneuver	59
5. Seizure of Kerama Retto	105
6. Landing Plan	113
7. Severing the Island	119
8. 6th Marine Division Progress, Motobu Peninsula, 14 April 1945	143
9. 6th Marine Division Progress, Motobu Peninsula, 15-16 April	
1945	147
10. 6th Marine Division Progress, Motobu Peninsula, 17–23 April	4 = 0
1945	153
11. Reconnaissance and Capture of the Eastern Islands	163
12. Assault and Capture of Ie Shima	168
13. 1st Marine Division Advances	200
14. Dakeshi–Wana	215
15. Capture of Naha	255
16. Thirty-second Army Dispositions	291

CONTENTS

MAI	PS—Continued		PAGE
17.	Battle for Oroku Peninsula, 4-6 June 1945		301
18.	Battle for Oroku Peninsula, 7-9 June 1945		312
19.	Battle for Oroku Peninsula, 10-11 June 1945		319
20.	Battle for Oroku Peninsula, 12-14 June 1945		322
21.	Seizure of Kunishi Ridge		334
	Outlying Islands		
23.	End of Organized Resistance		359
24.	Scheme of Maneuver, Operation OLYMPIC		405
	Marine Surrender and Occupation Duties		451
26 .	Operations BLACKLIST, CAMPUS—BELEAGUER .		. 477
27.	Yokosuka Occupation		482
28.	Maximum Deployment of VAC		494
29.	VAC Deployment, 8 December 1945		513
	2d Marine Division Deployment		
31.	Typical Deployment of a Marine Regiment		517
32.	China, 1945		523
	North China		
34.	Hopeh Deployment		549
35.	Anping Ambush		611
36.	Attack on Hsin Ho		626
I	. 14th IIB Defensive Dispositions	Мар	Section
II			Section
III	XXIV Corps Progress, 5-30 April 1945	Map	Section
IV	. Japanese Counteroffensive and Tenth Army Prog-		
	ress, 5-21 May 1945	Map	Section
V	. Battle for Sugar Loaf Hill, 13-15 May 1946	Map	Section
VI	. Battle for Sugar Loaf Hill, 16-17 May 1945	Map	Section
VII	. Battle for Sugar Loaf Hill, 18-19 May 1945	Map	Section
VIII	. Tenth Army Progress, 21-31 May 1945	Map	Section
IX		-	Section
X	. Tenth Army Progress, 14-21 June 1945	Map	Section
ΧI	Significant Marine Corps Activities in World War II	Map	Section

PART I

Prologue to the End



Strategic Background

In a report submitted to Secretary of the Navy James V. Forrestal on 12 March 1945, the Commander in Chief, United States Fleet (CominCh), Fleet Admiral Ernest J. King, stated that:

The amphibious operations of the spring, summer and autumn of 1944 carried our forces such great distances across the Pacific that in February 1945 they were enabled to begin the assault upon the inner defenses of the Japanese Empire itself.¹

Recognizing all that had been accomplished to the date of his report, Admiral King at the same time cautioned against complacency and warned of "a long, tough and laborious road ahead." ²

Among the many factors leading to the favorable Allied posture in the Pacific at the beginning of 1945 was the strategic concept for the prosecution of the Pacific War adopted at the Cairo Conference (SEXTANT) in December 1943. In essence, President Roosevelt and Prime Minister Churchill agreed upon a grand plan that dictated the thrust of two concurrent and mutually supporting series of operations across the Pacific towards the heart of the Japanese Empire. These drives along

One drive, to be mounted by Allied forces under General Douglas MacArthur, Commander in Chief, Southwest Pacific Area (CinCSWPA),³ was to move along the northern coast of

separate approach axes would establish bases from which a massive effort could be launched against the Formosa-Luzon-China coastal areas in the spring of 1945.

³ On 3 March 1942, the Combined Chiefs of Staff approved for the Western Pacific a dividing line that separated assigned spheres of command in that area. Burma and all Southeast Asia west of a north-south line between Java and Sumatra were added to General Sir Archibald V. Wavell's India Command responsibility, and the British Chiefs of Staff were charged with the strategic direction of this theater. The whole Pacific east of the new line was assigned to American Joint Chiefs of Staff control. The JCS then divided the Pacific into two strategic regions; the one in which the Navy would have paramount interests was the Pacific Ocean Areas, and the other in which the Army would be dominant was the Southwest Pacific Area. On 18 March 1942, MacArthur was designated CinCSWPA; on 3 April, Admiral Chester W. Nimitz, Commander in Chief. Pacific Fleet, was confirmed as the commander of the Pacific Ocean Areas. See LtCol Frank O. Hough, Maj Verle E. Ludwig, and Henry I. Shaw, Jr., Pearl Harbor to Guadalcanal-History of U.S. Marine Corps Operations in World War II, v. 1 (Washington: HistBr, G-3 Div, HQMC, 1958) pp. 86-87, hereafter Hough, Ludwig, and Shaw, Pearl Harbor to Guadalcanal, and Map I, Map Section of that volume, for additional information concerning these two American commands.

¹ The War Reports of General of the Army George C. Marshall, General of the Army H. H. Arnold, and Fleet Admiral Ernest J. King (Philadelphia: J. B. Lippincott Company, 1947), p. 613, hereafter War Reports.

² Ibid., p. 649.

New Guinea and thence to the Philippines; in the second, forces of Admiral Chester W. Nimitz, Commander in Chief, Pacific Ocean Area (CinCPOA), would push through the Central Pacific to the core of Japanese island defenses guarding the heart of the Empire. During this two-pronged advance, the major components of the Pacific Fleet, under Nimitz as Commander in Chief, Pacific Fleet (CinCPac), would support, as assigned, specific amphibious operations within both strategic command areas, and at the same time contain the Japanese fleet.

Almost immediately after the two heads of state had approved at SEX-TANT the revised plan for the defeat of Japan, the Joint Chiefs of Staff (JCS), forwarded the directive to MacArthur and Nimitz, whose staffs and commands took steps to implement it. January 1944 opened with a landing at Saidor in New Guinea. At the end of the month, Central Pacific forces landed in the Marshalls and spent February thrusting deeply into the island group to collapse those outposts of the imperial defenses.4 By the end of March, the Bismarck Archipelago barrier had been permabreached and airfields in harbors seized the Admiralties. MacArthur's forces began the drive up the New Guinea coast in April, with landings at Aitape and Hollandia. With

the naval attack on and immobilization of Truk, the capture of Guam, Saipan, and Tinian in the Marianas during the summer of 1944, and the defeat of the Japanese fleet in the First Battle of the Philippine Sea, the Central Pacific drive cut the inner ring of Japanese island defenses in several places and consolidated footholds from which the drive westward was to continue. After the amphibious assaults on Peleliu and Angaur and the unopposed capture of Ulithi for use as a fleet anchorage and an advance base. Admiral Nimitz' forces stood poised on the threshold of the Japanese defenses ringing the Home Islands.5

By the end of July, Admiral William F. Halsey's South Pacific troops had advanced up the Solomons. and MacArthur's forces along hundreds of miles of the northern coast of New Guinea, in a series of leapfrogging operations. Thousands of Japanese soldiers on Bougainville, New Britain, New Ireland, and New Guinea itself were neutralized and isolated, and beyond hope of being effectively employed elsewhere. In September, MacArthur's forces occupied Morotai, southeast of the Philippines, before the planned landing on Mindanao.

In the course of naval covering strikes prior to the landings on Morotai and in the Western Carolines, Admiral Halsey's

^{&#}x27;For the story of the Marshalls landing and the Central Pacific drive, see Henry I. Shaw, Jr., Bernard C. Nalty, and Edwin T. Turnbladh, The Central Pacific Drive—History of U. S. Marine Corps Operations in World War II, v. III (Washington: HistBr, G-3 Div, HQMC, 1966), hereafter Shaw, Nalty, and Turnbladh, The Central Pacific Drive.

⁶ For the Peleliu operation and the story of Marine aviation in the Central Pacific, see George W. Garand and Truman R. Strobridge, "Operations in the Western Pacific—History of U. S. Marine Corps Operations in World War II," v. IV, to be published in 1969, hereafter Garand and Strobridge, "Western Pacific Operations."

STRATEGIC BACKGROUND 5

fast carrier forces had discovered surprisingly weak enemy resistance in the central Philippines. In a follow-up to this discovery, the line of advance through the Southwest Pacific was reoriented northwards. Fully aware of "the necessity of being alert for symptoms of enemy weakness and of being ready to exploit them," Halsey recommended an early return of American troops to the Philippines in the Leyte-Samar area and cancellation of certain operations scheduled elsewhere. His recommendation was approved by the JCS.

In the overall planning for the defeat of Japan, the strategists anticipated that the final phase of the Pacific War would involve a massive assault against the industrial heartland of the Empire by means of amphibious landings on the southern coast of Honshu in the area bounded by Shimonoseki in the south and the Kanto Plain near Tokyo in the north. Successful Allied operations in 1944 had brought ultimate victory into sight, and submarine blockade and air bombardment both had the Japanese ultimate defeat, but viewing American commanders doubted the wisdom of using the Formosa-Luzon-China area as a springboard from which to launch the attack against Japan in 1945. More importantly, they believed that valuable time was being wasted and that a decision had to be made. In view of the SEXTANT Plan, and the advanced state of the operations against Japan, JCS planners were confronted with the problem of whether American forces should: (1) move on to Luzon and the rest of the Philippines, (2) invade only Luzon in the Philippines and also strike at Formosa and the China coast, or (3) attack the Philippines, Formosa, and the China coast. Arising out of the third option was an additional thorny problem which area to attack first.

While Admiral King and some planners in Washington considered the possibility of entirely bypassing the Philippines, this concept was apparently only a minor aspect of the major effort by many officers to have Luzon, in particular, bypassed. The alternative to this was the seizure of Formosa. On the other hand, ample evidence exists to indicate that those who sought the Formosa objective did not intend this to be an exclusive operation, for they believed that the invasion of Luzon could proceed simultaneously with the Formosa operation or take place at a later date.

Determined to return to the Philippines, MacArthur doubted the necessity of the Marianas campaign but generally approved the Palaus landings since they would directly support his impending operations. Admiral King took just the opposite view; he concluded that the occupation of the Marianas was essential and that the necessity of recapturing all of the Philippine Islands was questionable. Furthermore, he was firmly convinced that the main American effort should be bent in mounting a drive across the Central Pacific to Formosa

^e FAdm William F. Halsey, USN, and LCdr J. Bryan, III, USNR, Admiral Halsey's Story (New York: Whittlesey House, McGraw-Hill Book Company, Inc., 1947), p. 199, hereafter Halsey and Bryan, Halsey's Story.

⁷ Dir, Naval Hist, ltr to Hd, HistBr, G-3 Div, HQMC, dtd 4Nov65, hereafter *Dir*, *Naval Hist ltr I*.

and then on to the China coast.⁸ Although various subordinate commanders in the Pacific Ocean Area held conflicting views regarding what course should be taken for the final phases of the war, the SEXTANT decision made it imperative that their staffs spend most of 1944 in planning for Operation CAUSEWAY, the invasion of Formosa, projected for the spring of 1945.

On the basis of a JCS directive issued on 12 March 1944,9 the prevailing conflict was partially allayed. Admiral Nimitz was directed to land on 15 June in the Southern Marianas and on 15 September in the Palaus. General MacArthur was instructed to seize Hollandia in April and make plans for a landing on 15 November on Mindanao. Contained in the JCS order was a statement of long-range objectives that required Nimitz as CinCPOA to prepare the plans for an assault early in 1945 on Formosa, and assigned CinCSWPA the responsibility of planning for the recapture of Luzon "should such operations prove necessary prior to the move on Formosa." 10

In view of the March JCS directive, which outlined the general concept of CAUSEWAY, Nimitz reconsidered and revised the troop list for the operation many times, and finally designated the task force commanders. Admiral Raymond A. Spruance, Commander, Fifth Fleet and Central Pacific Task Forces was to be in overall charge. Vice Admiral Richmond K. Turner was to command the expeditionary forces, and Lieutenant General Simon B. Buckner, Jr., USA, was to command the expeditionary troops and the Tenth Army.¹¹

Further discussion regarding what the nature of Pacific strategy was to be following the Marianas operation continued after the JCS had directed the preparation of plans for CAUSEWAY. This topic was the subject of one of the periodic conferences which Admirals King and Nimitz and their key deputies held throughout the war, either at Pearl Harbor or San Francisco. At one such meeting on 6 May 1944, Vice Admiral Charles M. Cooke, Jr., King's chief of staff, pointed out that, although the JCS directive envisioned a landing on Formosa in February 1945, the best time for this operation—in view of other considerations—would probably be November-December 1944.12 Cooke also noted that once Japan had been cut off from the mainland, her islands could be bombed and perhaps Kyushu invaded.

During 1944, the Joint War Plans Committee (JWPC) had also considered

⁸ FAdm Ernest H. King and Cdr Walter M. Whitehill, Fleet Admiral King: A Naval Record (New York: W. W. Norton & Co., Inc., 1952), p. 537, hereafter King and Whitehill, King's Naval Record.

^o JCS 713/4, dtd 12Mar44, cited in Maj Charles S. Nichols, Jr., and Henry I. Shaw, Jr., Okinawa: Victory in the Pacific (Washington: HistBr, G-3 Div, HQMC, 1955), p. 12, hereafter Nichols and Shaw, Okinawa Victory.

¹⁰ Ibid.

¹¹ CinCPOA msg of 10Aug44 to addees, cited in History of USAFMidPac and Predecessor Commands During World War II, 7Dec41-2Sep45, Hist of G-5 Sec, n.d., p. 174, (OCMH), hereafter USAFMidPac G-5 Hist.

¹² Minutes, 2d meeting, CominCh-CinCPac Pacific Conference, 6May44, p. 14 (OAB, NHD), hereafter *Minutes CominCh-CinCPac Conference* with date.

STRATEGIC BACKGROUND 7

what the nature of future Pacific strategy should be. In early June, it issued a comprehensive study which far exceeded in scope and perspective the previous strategic positions taken by the Joint Chiefs and the Combined Chiefs of Staff (CCS), and outlined a series of campaigns that would lead to an assault on the Tokyo Plain by the end of 1945.13 In this study, the JWPC pointed out that in view of the present and anticipated rate of advance of increasingly stronger American forces in the Pacific, it would appear that the "Inner Zone Defense of Japan" would be reached by spring 1945. The study concluded that the overall strategy approved at SEXTANT was inadequate, i.e., future operations as planned extended only to the perimeter of the Formosa-Luzon line.

Instead, the JWPC recommended a new schedule or strategic concept for ending the war in the Pacific. The committee suggested that three phases precede the invasion of Japan: (1) During the period 1 April to 30 June 1945, American forces would seize positions in the Bonins and the Ryukyus from which they would launch an invasion against the central China coast in the Hangchow Bay area; (2) They would spend the time from 30 June to 30 September in consolidating and initially exploiting the China beachhead; and (3) The forces would land in Southern

Kyushu 1 October and on the Tokyo Plain on Honshu on 31 December. This planning paper was passed to the Joint Staff Planners, who approved and forwarded it to the Joint Chiefs of Staff, who likewise favored the revised concept. On 11 July, the CCS received the study along with a JCS recommendation that the SEXTANT timetable for operations in the Pacific be changed to reflect the suggested JWPC schedule.

At one of the meetings held during the CominCh-CinCPac conference in the period 13-22 July 1944, Admiral King informed the conferees of the JCS action regarding the JWPC study. He also indicated that he believed Luzon could not be invaded before Formosa or Japan without the Americans first investigating what Saipan and Guam could offer in the way of fleet anchorages and base facilities for the support of the Luzon invasion forces.14 Vice Admiral John H. Tower, Commander, Air Forces, Pacific Fleet, stated that neither the areas in American possession at that time or prospectively available would permit the establishment of naval and supply bases which would be adequate for the support of the future operations contemplated in the JWPC study.15

Along these lines, it was suggested that the feasibility and advisability of

¹³ JPS 476, dtd 4Jun44, Subj: Operations Against Japan, Subsequent to Formosa, cited in Ray S. Cline, Washington Command Post: The Operations Division—United States Army in World War II (Washington: OCMH, DA, 1951), p. 337, hereafter Cline, Washington Command Post.

¹⁴ Minutes, CominCh-CinCPac Conference, 13-22Jul44, p. 10. It should be noted that Saipan, invaded on 15 June, was not secured until 9 July, when the general mop-up began. The invasion of Guam, which had been delayed until 21 July, had caused a backup in the supply pipeline and it was contemplated that this situation could adversely affect subsequent operations.

¹⁵ Ibid., p. 13.

taking San Pedro Bay in Leyte Gulf as a fleet anchorage be investigated. Although considerable discussion of this recommendation resulted, no firm decision was made at this time.

Regarding the invasion of the Bonins, Admiral Tower stated that, because the United States plans for the establishment of VLR (very long range) bomber bases in the Marianas were close to being realized, steps to enhance their effectiveness should be taken at the earliest practicable date. This meant the seizure and development of positions in the Bonins, where fighter and bomber aircraft stationed on fields developed there could supplement and support the planned air raids on Japan. On the other hand, Admiral Tower added that a study of the prospective employment of fleet and assault forces did not indicate the Bonins could be taken until 1945. unless the timing of then currently planned operations could be drastically revised. Because these were of greater importance in the overall scheme for the defeat of Japan, the occupations of Iwo Jima and Chichi Jima would have to be deferred.16

Most of the others present at this meeting generally agreed with Admiral Tower's conclusions. Rear Admiral Forrest P. Sherman, Nimitz' chief of staff and head of his War Plans Division, pointed out that for the invasions of Leyte and Formosa—the two major operations of a decisive nature scheduled following the completion of the landings in the Palaus—American forces had been tailored down considerably. Sherman emphasized that if more ships and

troops became available, they should be employed to supplement those already assigned to the landings on Leyte and Formosa. In no case, should they be diverted for such "minor operations" as the occupation of Iwo Jima and Chichi Jima.¹⁷

Admiral King agreed with this line of thinking, and added that it would be unwise to assault the Bonins until American forces were ready to invade Japan following the Formosa operation. Nonetheless, at this time, he directed CinCPac to prepare plans for the invasion of the Bonins.

As for determining those objectives that were to follow the capture of the Southern Marianas and the Pal us and were to be mounted before the avasion of Japan, even President R osevelt's visit to Pearl Harbor late in July to confer with MacArthur and Nimitz failed to resolve the impasse. When the conference began, Admiral Nimitz, the first to speak, presented the Navy position.

Contrary to general belief, no real controversy arose between Nimitz and MacArthur regarding the conduct of future operations against Japan. Nimitz made this quite clear in a letter to Admiral King, summarizing in a few words the discussions at the Pearl Harbor meetings. Nimitz told CominCh that:

... our conferences with the Commander in Chief of the Army and Navy [President Roosevelt] and the Commander in Chief, Southwest Pacific Area [MacArthur] were quite satisfactory. The general trend of the discussion, like our own, was along the line of seeing

¹⁶ Ibid., p. 14.

¹⁷ Ibid.

STRATEGIC BACKGROUND

MacArthur into the central Philippines, thereafter going direct to the Formosa Strait, and leaving the SWPA forces to work into Luzon under the cover of the Formosa operation. It was made clear that the time has not yet arrived for firm decisions on moves subsequent to Leyte. 18

It is possible, however, that Nimitz and some of his staff had some doubts on the feasibility of the Formosa operation and the concept underlying the Formosa-first policy. Partial evidence for this is found in the fact that CinCPac staff members had prepared plans to seize Okinawa as a substitute for Formosa "well before such an operation gained serious consideration among high-level planners in Washington." 19

After listening to the views of both MacArthur and Nimitz, the President returned to Washington without rendering a decision on the courses of action to be followed after the landings on Leyte. Nor does it appear that a firm decision for post-Leyte operations was expected. Although Nimitz may have entertained other opinions concerning future strat-

egy, he was still operating under a JCS directive relative to the Formosa operation. On 23 August 1944, the CinCPac joint staff study of CAUSEWAY was published. In this document Admiral Nimitz indicated that he intended to invade Formosa after SWPA forces had established positions in the south and central Philippines. Following the successful operations on Formosa, the Ryukyus and the Bonins or the China coast were to be invaded as a prelude to the assault on Japan itself. A Luzon operation, as such, was not mentioned in this plan.

The dispute remained unresolved until 9 September, when, at the Quebec Conference (OCTAGON), the Combined Chiefs of Staff formally adopted and incorporated the JWPC concept within the SEXTANT schedule for the defeat of Japan, and in effect revised it. For planning purposes, the CCS then approved a new schedule of operations, which ended the campaigns of 1945 with a landing on Kyushu in October and on the Tokyo Plain in December.²⁰

The Combined Chiefs also agreed that, if the Formosa operation materialized, it would be preceded by invasions of the Bonins in April, the Ryukyus in May, and the China coast in the period March to June 1945. On 15 September 1944, the JCS further clarified impending Pacific operations by cancelling the scheduled invasions of Mindanao and Yap and

¹⁸ Adm Chester W. Nimitz ltr to Adm Ernest J. King, dtd 31Jul44 (OAB, NHD). This letter also indicates that King favored the establishment of positions in the southern or central Philippines.

¹⁰ Robert R. Smith, Triumph in the Philippines—United States Army in World War II—The War in the Pacific (Washington: OCMH, DA, 1963), p. 9. For a thorough discussion of the Luzon-Formosa controversy, see Ibid., chap 1, "The Debate Over Luzon," and Samuel Eliot Morison, The Liberation of the Philippines—Luzon, Mindanao, the Visayas: 1944-1945—History of United States Naval Operations in World War II, v. XIII (Boston: Little, Brown and Company, 1959), chap 1, "Planning for Luzon, October-December 1944."

²⁰ CCS 417/8, dtd 9Sep44, title: Opn for the Defeat of Japan; CCS 417/9, OCTAGON, dtd 11Sep44, title: Over-All Objective in War Against Japan; Min 173d Meeting CCS, 13Sep44, all cited in Cline, Washington Command Post, p. 339.



ADMIRAL NIMITZ briefs General MacArthur, President Roosevelt, and Admiral Leahy at the July 1944 Pearl Harbor conference. (USA SC207297)



COMBINED CHIEFS OF STAFF meet with President Roosevelt and Prime Minister Churchill at the OCTAGON Conference in Quebec, September 1944. (USA SC194469)

setting 20 October as the date for the invasion of Leyte.²¹

On 11 September, Lieutenant General Millard F. Harmon, Commanding General, Army Air Forces (AAF), Pacific Ocean Areas, proposed the abandonment of the Formosa operation in favor of amphibious landings in the Bonins and the Ryukyus. Harmon recommended the capture of Iwo Jima by 1 January 1945 and Luzon by 1 June 1945. Further, he suggested that POA troops seize Okinawa and Amami O Shima after MacArthur's forces recaptured Luzon; Kyushu was to be invaded in September 1945. Harmon also stated that he believed that the seizure and use of Luzon was an important consideration in the overall strategy of the Pacific War and that the launching of a major operation against Formosa would dilute some of the force being applied against the Japanese in other action areas.²² In order to husband resources and to accelerate the march toward Japan, Harmon believed that the capture of Luzon for its airfields was imperative. Air operations launched from Luzon could neutralize Formosa and effectively cut Japanese communications to South China and Malaya.²³

Less than a week later, after a review of the plans contemplated for the CAUSEWAY operation, Admiral Nimitz set forth his thoughts in a letter circulated to his senior commanders. In a key section of this letter, CinCPac recommended to consider the possibility:

the Pacific which will provide for an advance northward with eventual assaults on the Empire itself, rather than intermediate action along the China Coast, thus indicating the probability of occupation of Iwo Jima and Okinawa with target dates as early as practicable after CAUSEWAY.²⁴

He also directed Admirals Spruance and Turner and General Buckner to recommend suitable physical targets in the Formosa-Amoy-Pescadores areas for Operation CAUSEWAY. Criteria for the selections were the number of naval and air bases that would have to be established and the type and total of major troop units required. On 26 September, General Buckner submitted what he considered to be the primary objection to the entire projected operation; he said that the shortage of available supporting and service troops in the

²¹ The invasion of Mindanao was restored to the plans for the recapture of the Philippines, and MacArthur's X Corps landed on the beaches of Illana Bay on 17 April 1945.

²² General George C. Marshall, Chief of Staff of the Army, had favored the Formosa-first plan, and like Admiral King "had expressed the opinion that Japan itself, rather than Luzon, should be considered the substitute for Formosa." Smith, op. cit., p. 9. In September, General Marshall revised his opinion and believed, that, in view of existing facts, the choice for the next operation would have to be Luzon. It seemed more logical to him to secure Luzon-which MacArthur promised to take in six weeks-than to concentrate on Formosa, which would take longer to capture. Marshall reasoned that if all of the resources that were to be poured into Formosa were diverted to Luzon, Admiral Nimitz could get ready to attack the Bonins and Ryukyus all the sooner, and the timetable for the invasion of Japan could be advanced.

²³ CGAAFPOA ltr to CinCPOA, dtd 11Sep44 (no file or serial number), cited in Nichols and Shaw, Okinawa Victory, p. 15.

²⁴ CinCPOA ltr to ComFifthFlt, ComGenTen, and ComPhibsPac, Ser 000113, dtd 16Sep44 (OAB, NHD).

POA for CAUSEWAY made it infeasible.²⁵ In an afterthought, on 4 October Buckner wrote Nimitz that the need for invading Formosa would be diminished greatly if plans for the invasion of Luzon came to fruition.²⁶

The minutes of the CominCh-CinCPac conference held in San Francisco from 29 September to 1 October 1944, indicate that by this time, Admiral King had given serious thought to bypassing Formosa. He told Nimitz that, at his proposal, the Joint Logistics Committee (JLC) had made a survey of the resources available for the Formosa operation, and that the report of this committee was very discouraging. At the time of its survey, the JLC found that resources were not available for CAUSEWAY, and would not be available unless Germany capitulated a long time before it was expected to do so.

CinCPac then told King of General Buckner's requirements for additional men and equipment and that he, Nimitz, was in no position to dispute these figures. Nimitz then submitted a memorandum recommending changes for future Pacific operations based on the non-availability of necessary resources and the favorable results of recent carrier operations. Admiral Nimitz recommended that CinCPac forces support the SWPA invasion of Luzon with a target date of 20 December 1944, and the invasions of Iwo Jima on 20 January 1945 and of Okinawa on 1 March by POA Forces.²⁷

CinCPac stated that the proposal for the SWPA forces to work up through the Philippines from Leyte by shore-to-shore operations had been discussed with President Roosevelt and General MacArthur at the Pearl Harbor conference in July. Because MacArthur had stated that he could not undertake these operations and in view of the insufficient resources for Formosa, Nimitz believed that the best way to keep pressure on the Japanese was for him to support the Lingayen Gulf operation proposed by MacArthur and to take the Bonins and the Ryukyus with POA forces.²⁸

Admiral Sherman then told King that Nimitz expected to take Iwo Jima with two divisions and then to send in large numbers of construction personnel to build up the airfields rapidly. Following that, assuming that enemy air power on Formosa had been neutralized by carrier strikes assisted by shore-based air from Luzon, it was expected that Okinawa would be invaded on 1 March. King asked Nimitz why he was going to seize the Bonins if Okinawa was to be taken.

²⁵ CG, Tenth Army ltr to CinCPOA, dtd 26Sep44, Subj: Feasibility of CAUSEWAY, cited in USAFMidPac G-5 Hist, p. 177. Concerning the Marine troop requirements for Formosa, Lieutenant General Alexander A. Vandegrift. Commandant of the Corps, informed Admiral King that many of the service forces General Buckner had said were needed to support the Marine component of the Tenth Army were, in fact, already organic to the Fleet Marine Force or else were neither suited nor required for Marine Corps amphibious operations. CominCh-CNO Memo to JCS, dtd 4Sep44, Subj: Employment of Marine Divisions in "Formosa" Operations (OAB, NHD).

²⁰ CG, Tenth Army ltr to CinCPOA, dtd 4Oct44, Subj: CAUSEWAY Objectives, cited in *USAFMidPac G-5 Hist*, p. 179.

²⁷ Minutes, CominCh-CinCPac Conference, 29Sep-1Oct44, p. 4.

²⁸ Ibid., p. 5.

STRATEGIC BACKGROUND

Nimitz replied that fighters based in the Bonins could give protection to the B-29s raiding Japan, and that the AAF wanted this added protection.

King returned to Washington and on 2 October proposed to the JCS a course of action for the Pacific. He stated that in view of the lack of necessary resources in the POA for CAUSEWAY, and because of the inability of the War Department to make up the deficit before the end of the war in Europe, he believed that operations should be mounted against Luzon, Iwo Jima, and the Ryukyus in succession. He also added that CAUSEWAY might be feasible at a later date if conditions in the Pacific and Europe warranted.29 Concurring with King's proposal, the next day the JCS ordered MacArthur to invade Luzon on 20 December 1944 and Admiral Nimitz to land Marines on Iwo Jima on 20 January 1945. Following these operations, Operation ICEBERG was to be launched on 1 March 1945.30 This date was flexible, however, since it would be

affected by the: (1) Capture of Iwo Jima in time for the prompt release of fire support units and close air support squadrons required at Okinawa; (2) Prompt release of supporting naval forces and assault shipping from the Luzon operation; and (3) Attainment of undisputed control of the sea and air in the target area in preliminary strikes against the Ryukyus, Formosa, and Japan.³¹

With all attention and efforts now focused on the new objectives, the Formosan venture was reserved as a strategic goal for possible future reconsideration.³² Although the basic command concept and troop list organization that had been set up for CAUSEWAY were retained for employment in ICE-BERG,³³ there was much to be done between the time that the JCS ordered the capture of Okinawa and the actual date of the invasion.

²⁰ CominCh-CNO Memo to JCS dtd 2Oct44, Subj: Future Operations in the Pacific (OAB, NHD).

³⁰ JCS 713/19, dtd 3Oct44, cited in Nichols and Shaw, Okinawa Victory, p. 17.

³¹ CinCPOA Joint Staff Study—ICEBERG, dtd 25Oct44, p. 1 (Okinawa AreaOp File, HistBr, HQMC), hereafter ICEBERG Study.

³² JCS 713/19, dtd 3Oct44, cited in Nichols and Shaw, op. cit., p. 17.

³³ Tenth Army AR, Ryukyus, 26Mar-30Jun45, dtd 3Sep45, chap 3, p. 3 (Okinawa Area Op File, HistBr, HQMC), hereafter Tenth Army AR.

The Japanese Situation¹

As early as the spring of 1944, the high commands of the Japanese Army and Navy in the *Imperial General Head-quarters* (IGHQ)² had, with some accuracy, predicted the trend of American strategy in Pacific War. The Japanese foresaw that the turning point of the conflict would begin developing in March or April in the Marianas. Further, the military chiefs were concerned with

¹ Unless otherwise indicated, the material in this chapter is derived from: Foreign Histories Div, G-3, Hq, U. S. Army Japan, Japanese Monograph No. 45, rev. ed. 1959, History of Imperial General Headquarters, Army Section (OCMH), hereafter IGHQ Hist; Robert J. C. Butow, Japan's Decision to Surrender (Stanford: Stanford University Press, 1954), hereafter Butow, Japan's Decision; Takushiro Hattori, Dai Toa Senso Zenshi [The Complete History of The Greater East Asia War], MS trans, 4 vols (Tokyo: Matsu Publishing Co., 1955), v. IV (OCMH, DA), hereafter War History; Saburo Hayashi and Alvin Coox, Kogun (Quantico: Marine Corps Association, 1959), hereafter Hayashi and Coox, Kogun; Toshikasu Kase, Journey to the Missouri, David N. Rowe, ed. (New Haven: Yale University Press, 1950), hereafter Kase, Journey to the Missouri; USSBS, Japan's Struggle to End the War (Washington: July 1946), hereafter USSBS, Japan's Struggle.

² IGHQ was only a term used to denote the co-equal status and existence of the Tokyobased headquarters of the Army General Staff and the Navy General Staff and their subordinate general and special staff sections. This duality of command typified the Japanese military system not only at the highest level, but in the lower echelons also.

what Japanese strategy should be at this critical time.

Faced with an impending accelerated American drive in the Central Pacific. IGHQ issued an Army-Navy agreement for Japanese operations in that area. The Navy was given primary responsibility for denying the Allies bases from which further operations could be launched against other islands and finally Japan itself. By the spring of 1944, defenses in the Carolines. Marianas, and Volcano Islands were to be completed. Japanese Army units were to reinforce the island defenses and would operate under overall naval control in conducting ground operations.3 A broader aspect of Japanese strategy was the decision to try to entrap and defeat decisively a major portion of U. S. naval forces. As island defenses were being strengthened, the Japanese Navy committed the bulk of its aerial strength—about 1,000 aircraft of which only 650 were operational—4 to the Marianas and part of the remainder to the Carolines. Meanwhile, surface forces were to remain alert and ready to steam into combat when the time to strike arose.

Most *IGHQ* officers and government officials alike were supremely confident of winning the war and directed every

³ IGHQ Hist, p. 154.

⁴ Hayashi and Coox, Kogun, p. 106.

effort to ensure an ultimate Japanese victory. Not so certain that Japan was going to be the victor was an opposition group composed of former ministers, cabinet members, and elder statesmen (Jushin) who had opposed the war in the pre-Pearl Harbor period. Also in this group were some other influential Japanese leaders who, while not holding positions of power, had given mere lip service to their nation's involvement in a conflict. Rounding out the opposition were other formerly powerful men, who had "retired" in the early years of the war. The original doubts of the opposition gave it a basis for believing as early as the spring of 1944 that Japan was faced with inexorable defeat. These beliefs were buttressed by a demonstration of the American determination to fight aggressively and an ability to mount successful operations in the Pacific even before a second front had been opened in Europe. Alone, these two factors gave portents of disaster to those Japanese who were able to interpret them.5

Between September 1943 and February 1944, Rear Admiral Sokichi Takagi, chief of the Naval Ministry's research section, prepared a study of Japanese lessons learned in the fighting to that date. He maintained that it was impossible to continue the war and that it was manifestly impossible for Japan to win. He thus corroborated an estimate made by top Japanese naval officers before 1941. At that time, they concluded that unless the war was won before the end of 1943, Japan was

doomed, for it did not have the resources to continue the war after that time.

Takagi's study and his conclusions were based on an analysis of fleet, air, and merchant shipping losses as of the last of 1943. He pointed out the serious difficulty Japan was facing in importing essential materials, high-level confusion regarding war aims and the direction of the war and the growing feeling among some political and military leaders that General Hideki Tojo, Prime Minister since 1941, should be removed from office.

Takagi stated also that both the possibility of American bombing raids on Japan and the inability of the Japanese to obtain essential raw and finished products dictated that the nation should seek a compromise peace immediately. In March he presented his findings orally to two influential naval officers, Admiral Mitsumasa Yonai, a former prime minister, and Vice Admiral Seibi Inouye, who employed the facts of the study to induce other members of the opposition to take firm steps to help change the course that Japan was travelling.⁶

Less than two months after the invasion of Normandy in June 1944, Japanese leaders began receiving reports of the massive numbers of men and amount of materiel that the Allies were able to land unopposed each day on the French coast. As a Japanese foreign ministry official later wrote:

That was more than enough to dishearten us, the defenses of our home islands were far more vulnerable than the European invasion coast. Our amazement

⁵ USSBS, Japan's Struggle, p. 2.

⁶ Ibid., p. 3.

was boundless when we saw the American forces land on Saipan only ten days after D day in Europe. The Allies could execute simultaneous full-scale offensives in both European and Asiatic theaters!

By all accounts, Japanese and other, what really tipped the scales in favor of an eventual Allied victory in the Pacific, and more immediately caused the fall of the Tojo government, were the landings at Saipan and Japanese losses in the First Battle of the Philippine Sea. Only 1,350 miles from Tokyo, Saipan constituted one of the most vital points in the Japanese outer defense system. Toshikasu Kase, the foreign ministry official quoted above, wrote that the island:

... was so strongly defended that it was considered impregnable. More than once I was told by the officers of the General Staff that Saipan was absolutely invincible. Our Supreme Command, however, made a strategic miscalculation. Anticipating an early attack on Palau Island, they transferred there the main fleet and the land-based air forces in order to deal a smashing blow to the hostile navy. The result was that Saipan, lacking both naval and air protection, proved surprisingly vulnerable.8

An even greater disaster befell the Japanese in the Battle of the Philippine Sea, 19–20 June 1944. This two-day conflict began when carrier-based aircraft of the Japanese First Mobile Fleet attacked Admiral Spruance's Fifth Fleet while it covered the Saipan operation. On the first day, two U. S. battleships, two carriers, and a heavy cruiser were damaged; the Japanese lost over 300 aircraft and two carriers. Pilots from Vice Admiral Marc A. Mitscher's fast

carrier task force struck back violently the next day, sinking another enemy carrier and downing many Japanese planes. According to American estimates, their opponents suffered staggering losses in the two days: 426 carrier planes and 31 float planes. In addition, the Americans claimed that approximately 50 Guam-based aircraft had been destroyed.9

Japanese sources confirm the loss of carriers and state that four others of the nine committed in the fight were damaged. Enemy records show that of the 360 carrier-based aircraft sent to attack the American fleet, only 25 sur-"Although no battleships or cruisers were sunk, . . . the loss of aircraft carriers proved an almost fatal blow to the Japanese navy. With the loss of the decisive aerial and naval battles, the Marianas were lost." 10 Despite this thorough defeat, most Japanese were told that it was a glorious victory for them; "it was customary for GH [IGHQ] to make false announcements of victory in utter disregard of facts, and for the elated and complacent public to believe in them." 11

Although the Japanese government did not announce its losses in the Battle of the Philippine Sea—or that it had even lost the battle—news of the fall of Saipan was made public. Upon learning this in July, an opposition group consisting mainly of Jushin determined to

⁷ Kase, Journey to the Missouri, p. 90.

⁸ Ibid., p. 73.

^o Samuel Eliot Morison, New Guinea and the Marianas—History of United States Naval Operations in World War II, v. VIII (Boston: Little, Brown and Company, 1960), pp. 319– 321.

¹⁰ IGHQ Hist, p. 172.

¹¹ Kase, Journey to the Missouri, p. 74.

overthrow the Tojo regime, and forced the Prime Minister to resign from office on 18 July 1944.

The problems facing Japan were hardly resolved with the appointment and installation of General Kuniaki Koiso as premier. The Japanese Army was still a political power, capable of dictating the rise, fall, and course of government, and Tojo and his followers remained uncontrite in their adherence to a chauvinistic program of Japanese conquest and supremacy. Although the Home Islands had not yet experienced the devastation and chaos to be brought by the vast Allied air raids, after the fall of Saipan a number of critical domestic problems affecting the war effort faced the Japanese government. The output of a number of essential items fell below peak requirements, and severe shipping losses reduced the amount of raw and finished material reaching Japanese shores to a point far short of needs.

On the home front, despite its unhappiness with Tojo and his handling of the war, the Japanese public was confident in ultimate victory. Those leaders in government opposed to the war, opposition leaders behind the scenes, and some of the war hawks, too, began to have greater misgivings as they learned of previous defeats and potential disasters. As this knowledge spread, the military factions slowly lost face and became discredited, but not until the last months of the war did they lose power.

Nonetheless, confident of their ability to guide Japan to what they considered would be a just victory, the military leaders made adjustment after adjustment in strategy and troop dispositions in one area after another as the Allied threat to the Home Islands intensified and accelerated. On the other hand, it is possible to understand their reluctance to view the situation realistically. From their earliest days, Japanese citizens were taught to believe that the one alternative to victory was death and that surrender was so disgraceful as to be unthinkable. And the high command planned, therefore, to continue the war, even on Japanese soil if necessary, but to fight to the finish in any case.

Even lower ranking Japanese Army and Navy officers, many of them products of a prewar conscript system, who very often came from peasant families, held the same beliefs as their seniors regarding honor and obedience and the disgrace of surrendering. The code of the samurai had been all-pervasive for many years and had influenced the attitude and outlook of nearly every facet of Japanese society.

IGHQ took steps for the defense of the homeland as early as the beginning of 1944, when it perceived the course that the war was taking and judged what future American strategy was to Japanese strategists believed that Allied forces would attack Japan proper from the direction of the Marianas and The Tokyo through the Philippines. headquarters prepared for this eventuality by setting up a defense line along the sea front connecting the Philippines, Formosa, the Ryukyu Islands, the Japanese homeland, and the Kurile Islands, and strengthened the garrisons on each. According to this plan, the Japanese would concentrate their full strength to destroy the Allied threat at whatever point it developed.

A schedule of four prepared reactions, called the *Sho-Go* operations, was drawn up. For the defense of Formosa and the Nansei group, *Sho-Go* No. 2, *IGHQ* placed the *Thirty-second Army* under the command of the *Formosa Army* in July 1944, and added two divisions to the order of battle of the former. In the 10 months between the landing on Saipan and the invasion of Okinawa, Japanese strength was built up in the Ryukyus from an estimated 10,000 to approximately 155,000 air, ground, and naval troops.¹²

For the defense of the Philippines, the high command had planned Sho-Go No. 1. Based on a decision of the Imperial War Council on 19 August 1944, Japan staked her national destiny on the outcome of the impending battle of Leyte.¹³ It was here that the Army and Navy had to destroy the Americans. The critical losses sustained by the Combined Fleet in the four-day battle for Leyte Gulf, 23-26 October 1944, three days after the invasion of Leyte, and the inability of ground forces to contain the invaders, created a grave threat to Japanese hegemony in the Western Pacific and even more so to the safety of Japan proper. Allied task forces dominated the waters surrounding Japan proper and the East and South China Seas as well. An additional liability resulting from American successes was the concomitant loss of airdromes from

which land-based planes could pummel Japan unmercifully.

Seeing that no good purpose would be served by prolonging the Leyte operation, *IGHQ* decided to withdraw Japanese forces from the island and to conduct delaying tactics elsewhere in the Philippines. The Luzon landing in January 1945 made it apparent that there was no further way of holding off the Americans. From November 1944 on, American air attacks on Tokyo, Nagoya, Osaka, and northern Kyushu increased in intensity, destroying great sections of these areas and seriously impeding the war effort.

In January, the overall IGHQ estimate of the situation concluded that although Japan and Germany had suffered many reverses, the Axis had exacted a heavy penalty of their enemy. In viewing the Japanese cause in the same way that the viewed the Emperor and sacred homeland-through an emotional and reverent haze—14 the senior commanders concluded that "the final victory will be for those who will stand up against increasing hardship and will fight to the last with a firm belief in ultimate victory." 15 While it acknowledged that the defeat of Germany would mean the unleashing of tremendously powerful forces against Japan, IGHQ believed that one of the major American problems would be in the area of manpower mobilization. The Japanese commanders hoped that, tiring of the war, the American people would favor its end.16

¹² MID, WD, Disposition and Movement of Japanese Ground Forces, 1941-1945, dtd 10Dec45 (OAB, NHD).

¹³ Hattori, War History, p. 1.

¹⁴ USSBS, Japan's Struggle, p. 2.

¹⁵ IGHQ Hist, p. 236.

¹⁶ Ibid.

Believing that the United States wanted to terminate the war quickly, IGHQ speculated that American forces would take the shortest possible route leading to Japan. This estimate foresaw that after the landings in the Philippines, the Allies would move to Formosa, Okinawa, and Iwo Jima. Based on the fact that most Japanese supply lines to the south had been well interdicted early in 1945, and an interpretation of radio intelligence reports, it seemed very likely that Iwo Jima was to be attacked in the very near future. 17 IGHQ also speculated that American forces would land on mainland China in southern Kwantung and Hongkong. 18

In the face of the impending invasion and to strengthen homeland defenses further, IGHQ planned a large-scale mobilization of all segments of the pop-In October 1944, when the ulation. government invoked general mobilization, there were 6.390,000 reservists available for call-up. Of these, 4,690,000 were ready for immediate assignment to active duty. There was a problem, however, of achieving a proper balance in the armed forces, since a shortage of trained technical personnel existed. Moreover, of the approximately 87 percent of the Japanese adult population already employed in the vital food and munitions industries, 47 percent were reservists and not available unless the war effort was to be damaged. 19

Further, at this late stage in the war. all branches of science were mobilized in the faint hope that they could develop surprise attack weapons. Unfortunately for this program, students at Army schools and serving officers were not very well trained in scientific and technological subjects; because of the nature of their duties and the weapons which the Navy employed, naval officers were in a little better position. The Army, however, was and always had been the dominant military authority in Japan, and as in the past, determined how the country would fight a war. Nevertheless, as the Japanese war situation deteriorated, military leaders optimistically sought the development of miraculously effective weapons.

Nonetheless, it became abundantly clear that the low scientific level of the nation could not possibly yield elaborate weapons.

The Army's attitude toward technology incurred many kinds of great criticism from private sources at the time, the major points being the following:

The Army keeps matters tightly secret. The Army has a great predilection for bamboo-spear tactics, and has little understanding of technology. . . . 20

Despite the many imposing obstacles looming ahead, *IGHQ* prepared to execute a protracted war in the Japanese islands. The command headquarters made itself the supreme authority for the operation of the war and took steps to see that the governmental structure would be revised so that the Prime Minister would have comparable authority over political matters. In addition, the entire nation was to be mobilized and all citizens capable of bearing

¹⁷ Ibid., p. 239.

¹⁸ Chief, War History Office, Defense Agency of Japan, ltr to Hd, HistBr, G-3 Div, HQMC, dtd 4Feb66, hereafter War History Office Comments.

¹⁹ Ibid.

³¹⁰⁻²²⁴ O - 69 - 3

²⁰ Hayashi and Coox, Kogun, pp. 118-119.

weapons were to be armed. Key industries as well as the communications and transportation facilities were to be reorganized and operated by the state along rigidly controlled lines.²¹

As Japan was already a corporate state, i.e., a nation in which the government controlled every facet of industry and all other productive areas, and since military control of the state had been a fact of life from the time that Japan embarked upon her course of conquest in the early 1930s, there was little new in this revised policy, except for one phrase, ". . . in a military manner." This was a naked declaration of military ascendancy and control over all governmental functions. Even Tojo had given lip service to civilian primacy in nonmilitary matters. But opposition elements were not yet strong enough to take over the reins of government and to begin steps to sue for a negotiated peace; the militarists were still in power, and they continued preparations for a last-ditch fight.

IGHQ remained convinced the America was wearying of the war and that, even if this were not so, Japanese ground strength of some 4,747,000 men in uniform—a million and a half of whom were based in Japan—²² was enough to prevent the Americans from reaching Japanese shores. If invaders did attempt to come ashore, homeland defense forces would drive them back into the sea. At the beginning of 1945

a large proportion of Japanese troop strength overall was tied down in China and Manchuria, however, and a smaller portion was isolated in the Central and Southwest Pacific, where replacements, reinforcements, and replenishment could not be sent. Nor could these units be withdrawn to Japan or elsewhere, so complete was the Allied encirclement. For all practical purposes, the units in the Pacific were lost to Japan and out of the war for good.

In late 1944 and early 1945, American bombings, fast carrier task force raids, and especially the submarine blockade had increased in intensity and reduced the Japanese north-south maritime shipments to a mere trickle, so that the economic structure of that country was slowly forced to a halt. Undoubtedly, the single most effective agent in this action was the blockade imposed by the ships of the U.S. Pacific submarine fleet. American submarines torpedoed or destroyed by gunfire 60 percent of the 2,117 Japanese merchant vessels, totalling 7,913,858 tons, sunk by American forces during the war. In addition, U.S. underseas forces accounted for 201 of the 686 enemy warships sunk in World War II.23

On 13 January 1945, IGHQ was startled to learn that an entire convoy of nine tankers and its escort squadron had been sunk off Qui Nhon, a town on the east coast of French Indo-China. In face of this crowning blow and to

²¹ Hattori, War History, p. 5.

²² OCMH, DA Estimate of Japanese Strength and Disposition of Forces, dtd Oct55, File No. 320.2, Geographic V-Japan (OCMH). This collation was derived from authoritative American intelligence sources published in 1945.

²³ JANAC, Japanese Naval and Merchant Ship Losses (Feb47), pp. vi, vii, cited in Samuel Eliot Morrison, Leyte, June 1944– January 1945—History of United States Naval Operations in World War II, v. XII (Boston: Little, Brown and Company, 1958), p. 413.

evade American planes and submarines, the Japanese devised a new system employing small convoys guarded by dispersed escorts instead of the larger convoys and concentrated escorts sent out previously. Even this method failed when air and naval bases on Luzon became operational and American attacks from the island quickened in pace with the submarine attacks.

At the beginning of March 1945, *IGHQ* stopped sending convoys to the south; northbound convoys carrying essential war material continued the attempt to reach Japanese ports, however. Some 70 to 80 percent of the ships never made it. Later in the month, Tokyo ordered shipping halted altogether.²⁴ The noose around Japan was drawing tighter and tighter.

Since February, *IGHQ* had received a mounting influx of reports of increasingly larger numbers of American convoys operating in the vicinity of the Marianas and Ulithi. On 12 February, Tokyo was alerted to the movement of a sizable task force heavily protected by carriers and headed towards Iwo Jima. On the 16th, *IGHQ* was certain that the Bonins were the American target. When the actual invasion of Iwo began three days later, there was litle doubt that Okinawa would be next.²⁵

In March, the Army and Navy concluded yet another agreement concerning joint defense operations, this one establishing responsibilities for containing Allied advances into the East China Sea. According to the plan, when American task forces approached this

area, Army and Navy air elements would mount massive attacks against the convoys. Included in the Japanese aerial formations were to be special aircraft flown by pilots trained in suicide tactics.

At the end of the month, Japanese air strength available for the defense of Okinawa was as follows:

8th Air Division (Army), Formosa; 120 fighters, 60 bombers, 10 reconnaissance planes, 250 special attack planes. The targets of the latter were American transports.

Sixth Air Army (Army), Japan; 90 fighters, 90 bombers, 45 reconnaissance aircraft, and 300 special attack planes were assigned to attack American transports; 60 fighters, 30 bombers, 20 reconnaissance aircraft, and 100 special attack planes were assigned to strike task force carriers, and Ryukuyan airfields when captured by the Americans. An additional 400 fighters and 45 reconnaissance planes were assigned to fly combat air patrols.

First Air Fleet (Navy), Formosa; 40 fighters, 40 bombers, 5 reconnaissance planes.

Third Air Fleet (Navy), Japan; 40 fighters, 30 bombers, and 20 reconnaissance planes.

Fifth Air Fleet (Navy), Japan; 200 fighters, 310 bombers, and 10 reconnaissance aircraft.

Tenth Air Fleet (Navy), Japan; 700 combat planes, 1,300 training planes. This fleet was a reserve force, and its aircraft were to be employed as special attack planes. According to the Army-Navy agreement, the Navy planes were to attack the U. S. task forces and the escort shipping guarding them. To en-

²⁴ Hattori, War History, p. 6.

²⁵ IGHQ Hist, p. 256.

large the number of special attack units, both the Army and the Navy were to indoctrinate their pilots "in the spirit of suicide attacks." ²⁶

From early January until the middle of March, American carrier-based pilots had battered Formosa and Okinawa in an aerial onslaught that showed no signs of letting up. It seemed inevitable to the Imperial General Headquarters that the U.S. move following Iwo would be against the Ryukyus. Late in March. the Tokyo command received word that American forces had steamed out of anchorages at Ulithi and in the Marianas. During the same period, fast carrier task force aircraft pummelled Okinawa with from 500 to 700 sorties daily. The prologue to the grand climax was reached on 26 March when the Kerama Retto was invaded: Okinawa's time was not far off.

Despite the clear indication that Okinawa was the major U. S. target, Japanese air strength had dwindled to the point where it was in no condition to contest the landing. The *Fifth Air Fleet*,

with a major assignment in the defense of the Ryukyus, had been soundly crushed in February when American fast carriers visited Kyushu. The other major air commands slated for important roles in protecting Okinawa either were not yet deployed in positions from which they could fly out to hold back the impending invasion or, having been severely punished in earlier American attacks, were unable to strike back.

Japanese naval strength was hardly in better condition. The fleet was in woefully sad shape and unbalanced. The high toll in the loss of its carriers, destroyers, and aircraft had left it in a pitiable condition, while the overall shortage of fuel would have immobilized it in any case. By March 1945, it "was nothing but a partially paralyzed surviving unit." ²⁷

Following the news of the fall of Iwo Jima, the *Thirty-second Army* on Okinawa stood wary—listening, waiting, and watching for an invasion force to appear over the horizon. Its expectations were soon to be fulfilled.

²⁶ IGHQ Hist, pp. 274-275, 277-278.

²⁷ Hattori, War History, p. 26.

Marine Corps Order of Battle¹

In July 1940, the Marine Corps had 28,000 men in uniform. The January 1945 strength figure of the Corps reflected some 421,605 Marines, men and women; before the end of the war, this number was to become even larger. Broken down, the Marine Corps January strength figure represented: FMF ground forces, 212,165; aviation, 125,162; sea-going Marines, 9,430; foreign and domestic naval and shore activities, 54,483; Women's Reserve, 18,365. In addition to the above and not included in the overall total were 16,017 doctors,

hospital corpsmen, and other naval personnel assigned to the Marine Corps.²

In the beginning of 1945, no major Marine ground force as such was engaged in a major operation against the enemy. The 2d Division on Saipan and the 3d on Guam, where veterans and new replacements alike participated in on-the-job training, however, were mopping up survivors of the major Japanese defense garrisons which were defeated when those islands were officially declared secured in 1944.

The senior Marine commander in the Pacific at this time was Lieutenant General Holland M. Smith, Commanding General, Fleet Marine Force, Pacific

Robert A. Aurthur and Kenneth Cohlmia, The Third Marine Division (Washington: Infantry Journal Press, 1948), hereafter Aurthur and Cohlmia, 3d MarDiv Hist; Carl W. Proehl, ed., The Fourth Marine Division in World War II (Washington: Infantry Journal Press, 1946), hereafter Proehl, 4th MarDiv Hist; Howard M. Conner, The Spearhead: The World War II History of the 5th Marine Division (Washington: Infantry Journal Press, 1950), hereafter Conner, 5th MarDiv Hist; Bevan G. Cass, ed., History of the Sixth Marine Division (Washington: Infantry Journal Press, 1948) hereafter Cass, 6th MarDiv Hist; Robert Sherrod, History of Marine Corps Aviation in World War II (Washington: Combat Forces Press, 1952), hereafter Sherrod, Marine Air Hist.

² G-1 OpDs, 7Dec41-31Dec44 and Jan45; FMF Status Rpts, Ground and Air for Jan45, prepared by G-3 Sec, Div P&P, HQMC (Pers and Loc File, HistBr, HQMC), hereafter FMF Grd (or Air) Status Rpt with month. See App F for a complete location and strength breakdown of the FMF as of 30Apr45.

¹ Unless otherwise indicated, the material in this chapter is derived from: CMC AnRpt to SecNav for the Fiscal Year Ending 30Jun45, hereafter CMC Rpt 1945 (CMC Rpts for other years will be cited CMC Rpt with year); DivAvn, HQMC, OpD, Jan45 (AdminFile, HistBr, HQMC), hereafter DivAvn OpD with date; G-1 Sec, Div P&P, HQMC, OpDs, 7Dec41-31Dec44 and Jan45 (AdminFile Hist-Br, HQMC), hereafter G-1 OpD with date; CO, 1st ProvHistPlat, FMF, MS, "Historical Outline of the Development of Fleet Marine Force, Pacific, 1941-1950 (Preliminary)," 1951 (HistBr, HQMC), hereafter FMFPac Hist; Kenneth W. Condit, Gerald Diamond, and Edwin T. Turnbladh, Marine Corps Ground Training in World War II (Washington: HistBr, G-3 Div, HQMC, 1956), hereafter Condit, Diamond, and Turnbladh, Marine Corps Training; George McMillan, The Old Breed: A History of the First Marine Division in World War II (Washington: Infantry Journal Press, 1949), hereafter McMillan, The Old Breed; Richard W. Johnston, Follow Me! The Story of the Second Marine Division in World War II (New York: Random House, 1948), hereafter Johnston, 2d MarDiv Hist; 1stLts

(FMFPac).3 His was a type command which involved administrative control only over FMFPac units.4 The majority of Marine combat troops were located in the Central Pacific under Admiral Spruance's control. By January 1945, six Marine divisions had been activated. grouped three each in two corps. Headquarters of Major General Roy S. Geiger's III Amphibious Corps (IIIAC) was on Guadalcanal, where Major General Lemuel C. Shepherd, Jr., based his 6th Marine Division. On Pavuvu in the Russells, approximately 65 miles northwest of Guadalcanal, was the 1st Marine Division commanded by Major General Pedro A. del Valle. Also in IIIAC was Major General Thomas E. Watson's 2d Marine Division on Saipan. The other major Marine ground command under FMFPac, V Amphibious Corps (VAC). was headed by Major General Harry Schmidt. whose headquarters located on Maui, Hawaiian Islands. Also on Maui in VAC was Major General Clifton B. Cates' 5 4th Marine Division. On the island of Hawaii was Major General Keller E. Rockey and his 5th Marine Division, and on Guam was the 3d Marine Division of Major General Graves B. Erskine.

All six divisions had long been in receipt of orders for their next combat

assignments and were actively engaged in preparing for them. Authorized strength for a Marine division at this time was 856 officers and 16,069 enlisted Marines. The 1st, 2d, and 3d Divisions were short a few officers, while the 3d Division was short 271 enlisted men and the 6th Division, 513. Replacement drafts had been assigned to the divisions, however, and were in transit to join them either before or just after the impending landings. In January 1945. 11 replacement drafts, containing 14,-331 Marines and naval corpsmen and doctors, were either en route to or in the process of joining the six Marine divisions at the staging areas.6

In addition to the combat divisions, there were other FMF organizations spread throughout the Pacific undertaking assigned support, garrison, or defense missions. A total of 74,474 Marines and naval personnel was involved in the operations of these units.⁷ Two provisional field service commands, one at Guam and the other at Guadalcanal, and seven field depots and four service and supply battalions based in close proximity to the Marine divisions provided major supply support in the Pacific. Also available from FMFPac for support of and attachment to the two corps for upcoming operations were a variety of other units. These included 11 antiaircraft artillery battalions, 6 155mm gun and 6 155mm howitzer battalions, 3 armored amphibian battalions, 9 amphibian tractor battalions, and 6 amphibian truck companies. In January, most of these organizations were a part of the III and V

³ For the history of FMFPac, see Garand and Strobridge, "Western Pacific Operations."

⁴ Generally, a type commander has an administrative mission only and has no tactical responsibilities. For the Iwo Jima operation, General Smith was assigned an additional tactical responsibility as Commander, Expeditionary Troops.

⁵ Generals Cates and Shepherd later became the 19th and 20th Commandants of the Marine Corps, respectively.

⁶ FMF Grd Status Rpt, Jan 45.

⁷ Ibid.

Amphibious Corps, although a few of the antiaircraft artillery battalions were still fulfilling island defense missions. Within FMFPac also were such other types of organizations as defense battalions, Joint Assault Signal Companies (JASCOs), provisional rocket detachments, war dog platoons, motor transport battalions, corps evacuation hospitals, bomb disposal companies, and separate engineer battalions; not all of them would be employed in future operations.

The highest level Marine aviation echelon in the Pacific, Aircraft, Fleet Marine Force, Pacific (AirFMFPac), was commanded by Major General Francis P. Mulcahy, whose headquarters was at Ewa, on the island of Oahu. A type command like FMFPac, AirFMF-Pac organized, administered, supplied, and deployed all Marine aviation squadrons in the Pacific, but controlled none. The four Marine aircraft wings (MAWs) in AirFMFPac were based on islands at widespread points in the Pacific. Included in the four wings was a total of 16 Marine aircraft groups (MAGs) holding 70 tactical squadrons broken down as follows: 28 fighter (VMFs); 14 scout bomber (VMSBs); 7 bomber (VMBs); 7 transport (VMRs); 5 night fighter (VMF(N)s); 5 observation (VMOs); and 3 torpedo bomber (VMTBs).

Major General Ralph J. Mitchell's 1st MAW headquarters was on Bougainville. He had under his command six MAGs; three of the groups and part of a fourth were assigned to CinCSWPA for the Philippines campaign; and one squadron of a fifth group was en route to join MacArthur. MAG-25, the latter

group, and the portions of the other two not committed in the Philippines, were based on Emirau, Green Island, Manus, and Cape Torokina at Bougainville.8 (See Map XI, Map Section.) A transport group, MAG-25 also had another designation, SCAT (South Pacific Combat Air Transport Command), and as such, with a few AAF transport squadrons assigned from time to time flew many extensive air supply missions all over the Pacific from the time it was activated, 24 November 1942, until the end of the war. When available for such an assignment, the group also evacuated casualties from captured islands which had strips capable of sustaining the operations of transport-type aircraft.

Headquarters of the 2d MAW was at Ewa. Major General James T. Moore had only one MAG within his command at this time, and it was based on Espiritu Santo, in the New Hebrides. The reason that the wing was so depleted in January was that in mid-1944 most of Moore's squadrons had been transferred to the 4th MAW, and at the end of the year his command became the nucleus for Tactical Air Force, Tenth Army, and assigned as a task unit for the invasion of Okinawa.

The 3d Marine Aircraft Wing was commanded for the first seven days in January 1945 by Colonel Ford O. Rogers, who was relieved on the 8th by Colonel Byron F. Johnson. The wing had its headquarters command and a group at Ewa, and a MAG based on

⁸ Green Island is approximately. 80 miles north of the tip of Bougainville, and Manus is 280 miles southeast of Emirau and 80 miles north of the northeast coast of New Guinea.

Midway. Four fighter squadrons of the Ewa-based group were on carriers and supported the Lingayen landings in January and later flew strikes against Luzon, Formosa, and Indochina. Essex carried two of the VMFs, and Wasp the other two. The primary mission of 3d MAW was to train AirFMFPac tactical squadrons and pilots in night-fighting, air-warning, and radar-bombing techniques.

Major General Louis E. Woods' 4th MAW was based on Majuro in the Marshalls, and with seven located on islands all over the Central Pacific, his was the largest of the four AirFMFPac wings. From airfields on such widely separated islands as those in the Marshalls, Marianas, and Palaus, Woods' squadrons took off day after day to neutralize bypassed Japanese defenses. Although boring and seemingly prosaic in nature, important benefits derived from the operations of the 4th Wing squadrons in neutralizing the Marshalls. "The 4th MAW's perfection of the napalm fire jelly formula was a big contribution to the rest of the Pacific. Also important was the development of the fighter bomber, that trusty weapon so sorely needed when more planes had to be had to save the fleet from the Kamikaze." 9

There were two other major aviation commands in the Marine Corps; these were based on each coast of the United States and held similar missions. At San Diego, Marine Fleet Air, West Coast, administered, operated, trained, and equipped all Marine aviation organ-

izations on the west coast; it also channelled personnel and materiel to Air-FMFPac for further deployment in the Pacific. The east coast training command was the 9th MAW, with headquarters at the Marine Corps Air Station, Cherry Point, N. C. Within these two commands were 14 groups-6 on the west coast and 8 on the east. There were in turn a total of 100 tactical and 29 training squadrons of various types in the groups. On the west coast were 22 carrier squadrons, 16 fighter (VMF(CVS)) and 6 torpedo bombing (VMTB(CVS)), that were slated to go aboard new Commencement Bay-class escort carriers as soon as the latter had completed shake-down trials.

At the beginning of 1945, Marine Corps aviation had already passed through a period of expansion and was entering an era of consolidation with respect to its ultimate objectives in the war effort. Three months earlier, in October 1944, the Chief of Naval Operations had approved a plan to man four of the new class of escort carriers with Marine squadrons. Accordingly, that same month, the Marine Corps redesignated two groups already in existence on the west coast as Marine Air Support Groups (MASGs). By January 1945, the VMF(CVS)s and VMTB-(CVS)s were ready to begin a period of intense training from the decks of the carriers and at their former home bases. the Marine Corps Air Stations at El Centro and Mojave, in California. To each MASG was attached a Marine Carrier Group (MCVG), composed of a fighter and a torpedo bombing squadron; one of six Carrier Aircraft Service Detachments was to complete the

⁹ Sherrod, Marine Air Hist, p. 246.

Marine complement in the carriers after the detachments had been organized on the west coast in February.

To enable Marine Corps aviation "to give support to the Fleet Marine Force in landing operations" more effectively in the future, the Navy approved a major revision of the Corps aviation structure at the beginning of 1945. Marine Corps planners envisioned a program encompassing balanced landbased and carrier-based aviation forces, which would be soundly supported by shore activities. Not all of the Marine carrier program went into effect before the end of the war, but its progress was such that the validity of basing Marine squadrons in the flattops was proven.

Fleet Marine Force ground training facilities in 1945 had advanced far beyond those in existence at the beginning of the war. In addition to base command housekeeping and training units, Camp Lejeune had 10 battalions undergoing infantry training in January 1945 and Camp Pendleton had 12. Besides this number, Camp Pendleton housed four

replacement drafts, a total of some 5,000 Marines, who were awaiting shipment to the Pacific. With the record number of six Marine divisions in the field, the constant demand for replacements and the heavy burden imposed upon the training command continued incessantly.

As IIIAC and VAC completed their training phases and began combat loading for the trip to the target areas, the anticipated demands for replacement of expected casualties on Iwo Jima and Okinawa were already being met by the organization and training of new replacement drafts. As each Marine destined for assignment to a combat organization in the Pacific left the United States, he was aware that his was the same path taken by fellow Marines who had fought at such nowfamous places as Guadalcanal, Bougainville, and Tarawa. His sole consolation, if one was needed, was the knowledge that, although he had not participated in the beginning of the fight, he might possibly be there to help end it.



PART II

Okinawa



The Target and the Enemy

BACKGROUND 1

Once the Joint Chiefs of Staff decided on Okinawa as a future target, intensive planning and preparations were begun for the assault on this once obscure island. Large amounts of information of varying importance poured into the intelligence centers concerned with the impending operation, and were added to

¹ Unless otherwise indicated, the material in this chapter is derived from: HQUSAFPOA G-2 Study of Okinawa Gunto, n.d., hereafter HQUSAFPOA Study; MIS, WD, Survey of the Nansei Shoto, dtd 15Feb43, hereafter WD Survey; War Reports; USSBS (Pac), Nav-AnalysisDiv, The Campaigns of the Pacific War (Washington, 1946), hereafter USSBS, Campaigns; Roy E. Appleman, et. al., Okinawa: The Last Battle-U.S. Army in World War II—The War in the Pacific (Washington: HistDiv, DA, 1948), hereafter, Appleman, et. al., Okinawa Battle; Wesley Frank Craven and James Lea Cate, eds., The Pacific: Matterhorn to Nagasaki—The Army Air Forces in World War II, v. 5 (Chicago: The University of Chicago Press, 1953), hereafter Craven and Cate, Matterhorn to Nagasaki; Jeter A. Isely and Philip A. Crowl, The U. S. Marines and Amphibious War (Princeton: Princeton University Press, 1951), hereafter Isely and Crowl, Marines and Amphibious War; Nichols and Shaw, Okinawa Victory. Documents not otherwise identified in this part are located in the following files of the HistBr, HQMC: Unit Historical Reports; Okinawa Area Operations; Publications; Aviation; and Okinawa Monograph and Comments. Because Appleman, et. al., Okinawa Battle, and Nichols and Shaw, Okinawa Victory have served as guidelines for pt II, hereafter they will be cited in direct reference only.

files already bulging with a store of knowledge of the Ryukyus group. Okinawa soon became the focus of attention of the CinCPac-CinCPOA headquarters and staff members who, in compliance with the JCS directive to Admiral Nimitz ".... to occupy one or more positions in the Nansei Shoto," ² filled in the details of an outline plan. A flurry of disciplined activity immediately engulfed the commands and staffs of the expeditionary forces assigned to the assault as they began their operational studies for ICEBERG, the code-name given to the approaching invasion.

The strategic importance of Okinawa was its location, and all other considerations stemmed from this. The Japanese viewed it as an integral link in a chain of islands, the Ryukyus or the Nansei Shoto, which formed an effective barrier to an Allied advance from the east or southeast towards the Chinese mainland, Korea, or the western coast of Japan. This group of islands was ideally situated to aid in the protection of the Japanese maritime lines of supply and communication to imperial conquests in southeast Asia. The island chain also provided the Japanese Navy with the only two substantial fleet anchorages south of the Home Islands 3 between

² ICEBERG Study, p. 1.

³ The Home Islands were generally considered to consist of the four principal islands and the hundreds of smaller islands immediately adjacent to Hokkaido, Honshu, Shikoku, and Kyushu, which formed Japan.

Kyushu and Formosa, and numerous operating bases for aircraft of all types as well. (See Map 1.)

From the Allied point of view, the conquest of Okinawa would be most lucrative. As the largest island in the Ryukyus, it offered excellent locations for military and naval facilities. There was sufficient land area on the island on which to train and stage assault troops for subsequent operations against the heart of the Empire. Kyushu was only 350 nautical miles away. Formosa 330 miles distant, and Shanghai, 450. Two other major purposes of the impending invasion were to secure and develop airbase sites from which Allied aircraft could operate to gain air superiority over Japan. It was expected that by taking Okinawa, while at the same time subjecting the Home Islands to blockade and bombardment, Japanese military forces and their will to resist would be severely weakened.

OKINAWA: HISTORY, LAND, AND PEOPLE 4

Before Commodore Matthew C. Perry, USN, visited Okinawa in 1853—54, few Americans had ever heard of the island. This state of ignorance did not change much in nearly a century, but American preinvasion studies in

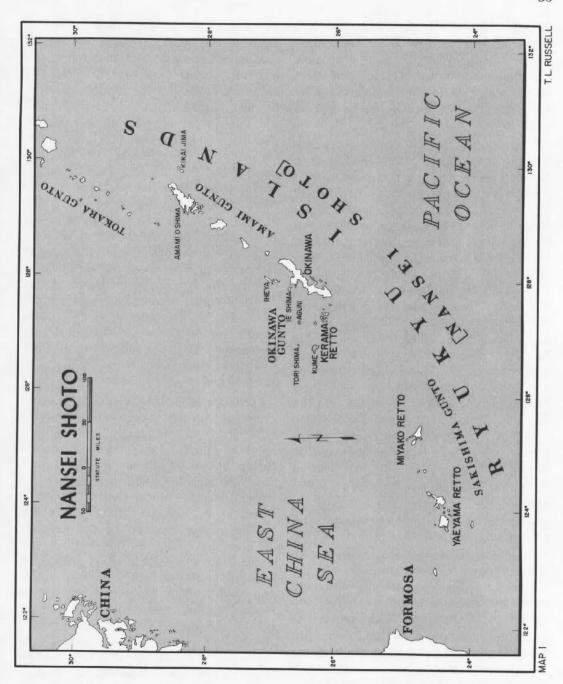
1944 soon shed some light on this allbut-unknown area.

The course of Okinawa historyfrom the Chinese invasions about 600 A. D. until Japanese annexation in 1879 —was dominated by an amalgamation of Chinese and Japanese cultural and political determinants. For many years, the Chinese influence reigned supreme. After the first Chinese-Okinawan contacts had been made, they warred against each other until the island peoples were subdued. Shortly after 1368, when the Ming Dynasty came to power. China demanded payment of tribute from Satsudo, the King of Okinawa. The payment was given along with his pledge of fealty as a Chinese subject.

In the midst of incessant Okinawan dynastic squabbles, Chinese control remained loose and intermittent until 1609, when the Japanese overran the island, devastating all that stood in their way. The king of Okinawa then reigning was taken prisoner, and a Japanese local government was established temporarily.

For the next 250 years, the Okinawan Kingdom, as such, was in the unenviable position of having to acknowledge both Chinese and Japanese suzerainty at the same time. Finally, in May 1875, Japan forbade the islanders to send any more tribute to China, whose right to invest the Okinawan kings was now ended. In the face of mounting Okinawan protests against this arbitrary action, Japan followed its decree by dethroning the king in March 1879; he was reduced in rank, becoming a marquis of Japan. Okinawa and its neighboring islands were then incorporated within the

^{&#}x27;Unless otherwise noted, the material in this section is derived from: JICPOA Bul 63-44, Nansei Shoto, dtd 15May44; CinCPac-CinC-POA Bul 161-44, Okinawa Gunto, dtd 15Nov44; EngrSec, FMFPac, EngrIntelInfo, Okinawa Gunto, n.d. The terrain description presented in this section is that of Okinawa as it existed at the time of the American invasion and before engineer and Seabee units performed their earth-transforming feats.



Japanese political structure as the Okinawan Prefecture. Over the years, China remained restive at this obvious encroachment, until the question was one of many settled in Japan's favor by its victory in the Sino-Japanese War of 1894.

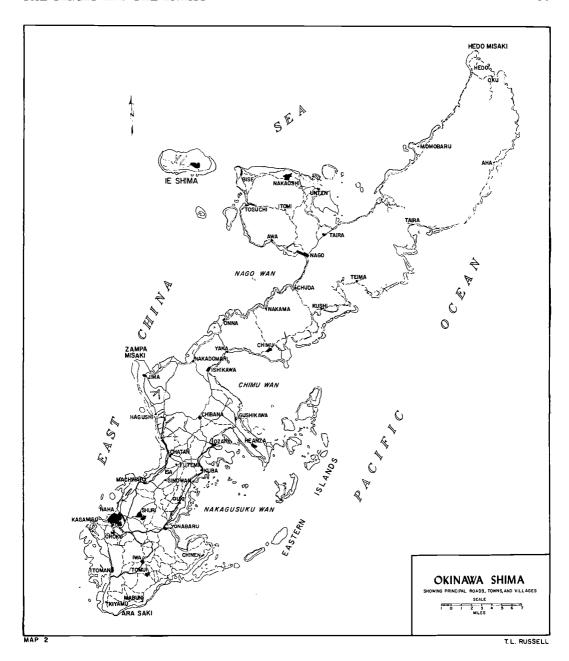
The islands to which the Japanese successfully gained title, the Ryukyu Retto, were in the southernmost of two groups which make up the Nansei Shoto. The shoto is a chain of islands which stretch in a 790-mile-long arc between Kyushu and Formosa, separating the Pacific Ocean from the East China Sea. One of the groups which make up the Ryukyu Retto is the Okinawa Gunto.5 The other four major island groups in the retto are Osumi, Tokara, Amami, and Sakishima. Okinawa Gunto is located at the half-way point in the arc and consists of Okinawa and numerous smaller islands. These include Kumi Shima, Aguni Shima, Ie Shima, and the Kerama Retto in the west; Iheya Retto and Yoron Shima in the north; and a group of small islands, named the Eastern Islands by the Americans. roughly paralleling the east central coast of Okinawa.

The island of Okinawa is narrow and irregularly shaped throughout its 60-mile length. (See Map 2.) In the north, the Motobu Peninsula juts out into the East China Sea and extends the island to its maximum breadth, 18 miles; immediately to the south is the narrowest part, the two-mile-wide Ishikawa Isthmus. The coastline of the island ranges

in nature from a precipitous and rocky shore in the north, through a generally reef-bound lowland belt just below the isthmus, to an area of sea cliffs and raised beaches in the south. Landing beaches suitable for large-scale amphibious operations were neither numerous nor good. The most extensive flat areas and largest beaches on the east coast were found along the shores of Nakagusuku Wan (or bay) and, on the west coast, in the area between Zampa Misaki (or point) and Oroku Peninsula. Two major fleet anchorages existed, both on the eastern side of the island: Nakagusuku Wan (later named Buckner Bay by the Americans in honor of the Tenth Army Commander) and Chimu Wan. The leading port of the Okinawa Gunto was on the west coast at Naha. the major city of the island group. Port facilities elsewhere were limited to small vessels.

Okinawa is easily divisible into three geographical parts, each one physically different from the other. The territory north of the Ishikawa Isthmus, constituting about two-thirds of the island area, is largely mountainous, heavily wooded, and rimmed with dissected terraces-or one-time flatlands which became deeply ravined by the ravages of erosion. About 80 percent of the north is covered with a dense growth of live oak and conifers, climbing vines, and brush. The highlands, rising to rugged peaks, 1,000 to 1,500 feet in height, dominate the area. Small, swift streams drain the clay or sandy-loam topsoil of the interior which is trafficable under most conditions. Crosscountry movement is limited mainly by the steepness of the hills and the lush

⁵ Gunto, retto, shoto all are Japanese geographic terms for group or chain of islands; jima or shima is translated as island.



vegetation. The few roads that existed in 1945 were mostly along the coast.

The middle division, consisting of that area lving between Ishikawa Isthmus and an east-west valley running between the cities of Naha and Yonabaru, is broadest in its northernmost part. Just south of the isthmus is an area resembling northern Okinawa. but the rest of the sector is, for the most part, rolling, lightly wooded country interrupted by steep cliffs and ravines. The few streams, flowing through hills which rarely exceeded a height of 500 feet, are generally narrow and shallow, so they could be easily bridged or forded.

The southernmost tip of the island, triangular in shape, is extremely hilly and was dominated by extensive limestone plateaus, some reaching over 500 feet in height. At each angle of the base of the triangle is a peninsula, Oroku on the west, and Chinen on the east.

The primary roads built by the Japanese were little more than coral- or limestone-surfaced trails, varying in width from 12 to 16 feet, on a sand and clay base. Use of these roads depended largely upon the weather, since rain reduced them to sticky and slowdrying morasses. In the dry season. the slightest movement on the roads threw up dense clouds of dust. The major arteries threaded along the coastlines, branching off into a few crossisland roads which then broke down into a capillary system of trails connecting the small villages, settlements, and individual farms. The central sector, the densely populated part of the island, contains an intricate network of roads. Only one, the broad stone-paved highway connecting the cities of Shuri and Naha, could support two lanes of traffic. In this area, the road net was augmented by a narrow gauge railway, with approximately 30 miles of track. This system provided the major transisland communications net, running from Naha to Yonabaru on the east coast, via the towns of Kobakura and Kokuba, while trunk lines linked Kobakura and Kokuba with the west coast towns of Kadena and Itoman, respectively.

Okinawa's climate is tropical, with moderate winters, hot summers, and high humidity throughout the year. The annual temperature range is from a minimum of 40 degrees to a mean maximum of 95 degrees in July. The months of May through September are marked by a heavy and erratic rainfall. During the typhoon season (July-November), torrential rains and winds of over 75 miles-per-hour have been recorded. During the rest of the year, except for brief downpours, good climatic conditions generally prevail.

The inhabitants of Okinawa in 1945 were heirs to a complex racial mixture. The original population is believed to have been a branch of the hairy Ainu and Kumaso stock which formerly inhabited Kyushu and other Japanese islands. A Mongoloid strain was introduced when Japanese pirates, who made Okinawa their headquarters, engaged in their time-honored habit of kidnapping women from the Chinese mainland.

⁶ A typhoon in late September 1945 recorded winds of up to 120 miles per hour. LtGen Edward W. Snedeker ltr to Hd, HistBr, G-3 Div, HQMC, dtd 15Oct65, hereafter Snedeker ltr 1965.

Malayan blood was infused into this melting pot through intermarriage, immigration, and invasion. This evolution produced a people with the same basic characteristics as those of the Japanese, but with slight physical differences. The Okinawans are shorter, darker, and are inclined to have more body hair.

The 1940 census gave an estimate of slightly over 800,000 people in the Nansei Shoto as a whole, with nearly a half-million of these on Okinawa proper. Farmers constituted the largest single population class, with fishermen forming a smaller, but important, group. Approximately 15 percent of the Okinawa populace lived in Naha, and within this community were most of the higher officials, businessmen, and white collar workers—most of them Japanese who either had emigrated or been assigned from the Home Islands.

During the period of the Okinawan monarchy. there was an social hierarchy dominated by nobles and court officials. After Japanese annexation, the major social distinctions became those that existed between governing officials and natives, between urban and rural inhabitants, and between the rich and the poor-with the latter in the majority. Assimilation of the Japanese and Okinawan societies was minimal, a situation that was further irritated by the preferential treatment tendered by the Japanese to their fellow-countrymen when the more important administrative and political posts were assigned.

Another chasm separating the Japanese and Okinawan was the difference in languages. Despite a common archaic tongue which had branched into the

language families of both Okinawa and Japan, there were at least five Ryukyuan dialects which rendered the two languages mutually unintelligible. Japanese attempted to reduce the language barrier somewhat by directing that standard (Tokyo) Japanese was to be part of the Okinawan school curriculum. Several decades of formal education, however, failed to remove the influence of many generations of Chinese ethnic features which shaped the Okinawan national characteristics. Chinese imprint on the island was such that one Japanese soldier noted that "the houses and customs here resemble those of China, and remind one of a Chinese town." 7 The natives retained their own culture, religion, and form of ancestor worship. One outward manifestation of these cultural considerations were the thousands of horseshoeshaped burial vaults, many of impressive size and peculiar beauty, which were set into the sides of numerous cliffs and hills throughout the island.

The basic Okinawan farm settlement consisted of a group of farmsteads, each having the main and other buildings situated on a small plot of land. The farmhouses were small, thatch-roofed, and set off from the invariably winding trailside by either clay or reed walls. The agricultural communities generally clustered around their own individual marketplaces. Towns, such as Nago and Itoman, were outgrowths of the villages, differing only in the fact that these larger settlements had several modern business and government struc-

[&]quot;"Diary of a Superior Private, 272d IIB," in CinCPac-CinCPOA Bul 147-45, Translations and Interrogations No. 32, dtd 16Jun45, p. 48.

tures. The island's cities, Naha and Shuri, were conspicuous by their many large stone and concrete public structures and the bustle that accompanies an urban setting. Shuri was the ancient capital of the Ryukyuan kingdom and its citadel stood on a high hill in the midst of a natural fortress area of the island.

The fundamentally agrarian nawan economy was dependent upon three staple crops. About four-fifths of southern Okinawa was arable, and half of the land here was used for the cultivation of sweet potatoes, the predominant foodstuff of both men and animals. Sugar cane was the principal commercial crop and its cultivation utilized the second largest number of acres. Some rice was also grown, but this crop consistently produced a yield far below local requirements. Since rice production was sufficient to satisfy only twothirds of the population's annual consumption needs, more than 10 million bushels had to be imported annually from Formosa.8

Industrial development on the island was rudimentary. The Naha-Shuri area was the leading manufacturing center where such items as alcoholic beverages, lacquerware, and silk pongee were produced. Manufacturing was carried out chiefly in small factories or by workers in their homes. The only relatively important industry carried on outside of the Naha-Shuri complex was sugar refining, in which cattle supplied the power in very primitive mills. The fish-

ing trade, of some importance, centered around Naha and Itoman. There were also small numbers of fishing craft based at all of the other usable harbors on the island; however, lack of refrigeration, distance to the fishing grounds, and seasonal typhoons all hindered the development of this industry and prevented its becoming a large source of income for the Okinawans.

From the very beginnings of the 1879 annexation, the Japanese government made intensive efforts to bring the Ryukyuan people under complete domination through the means of a closely controlled educational system, military conscription, and a carefully supervised system of local government. The prefectural governor answerable was only to the Home Minister in Tokyo. Although the elected prefectural assembly acted as the gubernatorial advisory body, the governor accepted, rejected, or ignored their suggestions as he saw fit. On a local level, assemblies elected in the cities, towns, and townships in turn elected a mayor. All local administrative units were, in effect, directly under the governor's control, and their acts or very existence were subject to his pleasure.

In every aspect—social, political, and economic—the Okinawan was kept in a position inferior to that of any other Japanese citizen residing either on Okinawa or elsewhere in the Empire. This did not prevent the government from imposing on the Okinawan a period of obligated military service. The periodic

⁸ MilHistSec, Japanese Research Div, HQ-USAFFE, Japanese Monograph No. 135, Okinawa Operations Record, revised edition dtd Nov49, p. 60, hereafter Okinawa Operations Record.

^o Military conscription was first enforced on Okinawa in 1898, although in Japan proper, conscription had been in effect since 1873. War History Office Comments.

call-ups of age groups was enforced equally upon the natives of Okinawa and the Ryukyus as on the male inhabitants of Japan proper. This provided Japan with a reservoir of trained reservists from which it could draw whenever necessary.

With the exception of those drafts of reservists leaving for active duty elsewhere, Okinawa, for all practical purposes, was in the backwash of the early stages of World War II. The island remained in this state until April 1944, when Japan activated the *Thirty-second Army*, set up its headquarters on Okinawa, and assigned it responsibility for the defense of the island chain.

THE JAPANESE FORCES 10

Following the massive and devastating United States naval air and surface bombardment of Truk, 17–18 February 1944, and the breaching of the Marianas line shortly thereafter, the Japanese Imperial General Headquarters awakened to the obviously weak condition of the Ryukyus' defenses. Prior to 1944, little attention had been paid to the arming of the Nansei Shoto. The island group boasted two minor naval bases only, one at Amami O-Shima and the

other at Naha, and a few small Army garrisons such as the *Nakagusuku Wan Fortress Artillery Unit* on Okinawa.¹¹ Acting with an alacrity born of distinct necessity, *IGHQ* took steps to correct this weakness in the Empire's inner defensive positions by expediting and intensifying:

... operational preparations in the area extending from Formosa to the Nansei Islands with the view of defending our territory in the Nansei area and securing our lines of communication with our southern sector of operations, and thereby build a structure capable first, of resisting the enemy's surprise attacks' and, second, of crushing their attempts to seize the area when conditions [change] in our favor.¹²

In order to improve Japanese defenses in the Ryukyus, IGHQ assigned this mission on 22 March 1944, to the Thirty-second Army, the command of which was assumed formally on 1 April by Lieutenant General Masao Watanabe. At Naha, headquarters of the new army, staff officers hoped that enough time would be available for adequate fortification of the island. All planning was tempered by memories of the immediate past which indicated that "an army trained to attack on any and every occasion, irrespective of conditions, and with no calculation as to the real chances of success, could be beaten soundly." 13 Added stimuli to Japanese

¹⁰ Unless otherwise noted, the material in this section is derived from: Tenth Army Intel-Mono, dtd Aug45, pt I, secs A and B, hereafter IntelMono; Tenth Army G-3 POW Interrogation Summaries Nos. 1-19, Jul-Aug45, hereafter POW InterSum; Tenth Army G-2 Interrogation Rpt No. 27, Akira Shimada, dtd 24Jul45, hereafter Shimada Interrogation; Tenth Army Interrogation Rpt No. 28, Col Hiromichi Yahara (Senior Staff Thirty-second Army), dtd 6Aug45, hereafter Yahara Interrogation; Hayashi and Coox, Kōgun; Okinawa Operations Record.

¹¹ Actually, there were three garrisons located in Nansei Shoto: one on Amami O-Shima founded in 1922; and two founded in August 1941—Funauki Fortress at Nishi Omote-Jima and the Nakagusuku Wan Fortress noted above. War History Office Comments.

¹² Okinawa Operations Record, p. 1.

¹³ IntelMono, pt I, sec A, p. 3.

preparations were the American invasions of Peleliu and Morotai on 15 September 1944. By this time, the Japanese high command became quite certain that either Formosa, the Ryukyus, or the Bonins, or all three, were to be invaded by the spring of 1945 at the latest. Initially, Japanese Army and Navy air forces were to blunt the assaults in a major air counteroffensive. The establishment of Allied air superiority and demonstrated weaknesses of Japanese air forces, however, caused the military leaders in Tokyo to downgrade the aviation role in the coming struggle for the defense of the Home Islands. The ground forces, then, would carry the major burden.

The Thirty-second Army staff planners wasted no time in organizing the ground defenses of Okinawa. They had learned by the cruel experiences of Japanese forces on islands which had been invaded by the Americans that a stand at the shoreline would only result in complete annihilation and that their beach positions would be torn to pieces in a naval bombardment. It became apparent, therefore, that the primary defensive positions had to be set up inland. Then, should the invaders escape destruction at sea under the guns and torpedoes of Japanese naval forces, or at the beachhead under the downpour of artillery shells, the death blow would be administered by the ground forces' assumption "of the offensive in due course." 14 To steel the troops' determination to fight and to keep their morale at a high peak, army headquarters devised the following battle slogans:

One Plane for One Warship
One Boat for One Ship
One Man for Ten of the Enemy
or One Tank.¹⁵

The command of the Thirty-second Army was assumed by Lieutenant General Mitsuru Ushijima in August 1944, when General Watanabe was forced to retire because of a continuing illness. Because of the importance of the impending Okinawa battle, IGHQ assigned General Ushijima one of the most competent officers of the Japanese Army, Major General Isamu Cho, as his chief of staff. On 21 January, army headquarters was split into two groups. Ushijima's operations staff moved to Shuri where the general was to direct his army for the major portion of the campaign. A "rear headquarters" composed of the ordnance, veterinary, judicial, intendance, 16 and the greater part of the medical staff set up near Tsukasan, south of Shuri.

Lieutenant Generals Ushijima and Cho ¹⁷ complemented each other's military qualities and personality, and formed a command team that reflected mutual trust and respect. They were ably abetted by the only holdover from

¹⁴ Hayashi and Coox, Kogun, p. 116.

¹⁵ "Thirty-second Army Battle Instructions, dtd 15Feb45," in CinCPac-CinCPOA Bul 122–45, Translations and Interrogations No. 30, dtd 1Jun45.

¹⁶ The intendance service, which had no exact U. S. military equivalent, controlled clothing, rations, forage, pay, and the upkeep of Army buildings. In effect, it combined the functions of the U. S. Army Quartermaster Corps and Finance Department. WD, Handbook on Japanese Military Forces, TM-30-480 (Washington, 10ct44), p. 50.

¹⁷ On 1Mar45, at the age of 51, Cho was promoted to lieutenant general.

the old staff, Colonel Hiromichi Yahara, who retained his billet as Senior Officer in Charge of Operations, 18 and Major Tadao Miyake as the logistics officer. 19 Ushijima, a senior officer slated for promotion to general in August 1945, was reputedly a man of great integrity and character who demonstrated a quiet competence which, in turn, inspired great confidence, loyalty, and respect from his subordinates. Cho, in comparison, was a fiery, ebullient, and harddriving individual with a brilliant, inquiring mind. He spared neither himself nor his staff. His abounding energy was effectively counterbalanced by his senior's calm outward appearance. This combination of personalities was served by comparatively young and alert staff members who were allowed a great latitude of action and independence of thought.

The new commander of the Thirtysecond Army inherited a combat organization which had been specially established for the expected invasion of Oki-Many independent artillery, nawa. mortar, antiaircraft artillery (AAA), (AT), and machine gun antitank groups supplemented the fire power of the basic infantry units assigned to the army. As a result of the IGHQ decision in June 1944 to reinforce the Okinawa garrison, nine infantry and three artillery battalions were to be sent to augment the force already on the island.²⁰ The majority of the reinforcements arrived from their previous stations in China, Manchuria, and Japan between June and August 1944.

The veteran 9th Infantry Division, first to arrive, possessed battle honors dating from the Russo-Japanese War of 1904-5. Coming directly from Manchuria, and scheduled by the high command as the backbone of the defense force, the 9th's stay on Okinawa was short-lived. The critical situation on Levte required the assignment of the 9th there, and Ushijima, "... in accordance with orders of Imperial General Headquarters, decided on 17 November to redeploy the 9th Division in order to send an elite unit with a proud and glorious war record to a battlefield where the Imperial Army would engage in a decisive battle." 21

Probably, the most important of all of the factors which may have influenced the course of the coming battle for the Japanese, and favored an Allied victory, was the loss of this division and the fact that it was never replaced. It left in late December for the Philippines by way of Formosa where it sat out the rest of the war, prevented by Allied submarines and airplanes—and MacArthur's landing on Luzon in January—from either continuing on to its destination or returning to Okinawa.²²


¹⁸ Colonel Yahara's professional background included a preponderence of staff assignments. He had been a military attache in the United States and Thailand, returning to the latter country as a participant in the Burma campaign. MIS, HistDiv, GHQ, FEC, Personal History Statements, n.d., p. 56.

¹⁹ War History Office Comments.

²⁰ "Empire Defense Operations Plan, dtd 15Jun44," in CinCPac-CinCPOA Bul 194-45, Special Translation No. 86, dtd 7Aug45, pp. 5-6.

²¹ Okinawa Operations Record, p. 33.

²² MIS, WD, Order of Battle for the Japanese Armed Forces, dtd 1Mar45, p. 32.



THIRTY-SECOND ARMY OFFICERS sit for a formal portrait in February 1945. Numbers identify: (1) Rear Admiral Minoru Ota, Commander, Naval Base Force; (2) Lieutenant General Mitsuru Ushijima, Commanding General, Thirty-second Army; (3) Lieutenant General Isamu Cho, Army C/S; (4) Colonel Hiromichi Yahara, Army Senior Staff Officer. (Photograph courtesy of OCMH, DA)



NORTH BANK of the Bishi Gawa shows the typical integrated tomb-cave-dugout defenses which characterized Japanese organization of Okinawan terrain. (USA SC183743)

Since the 9th Infantry Division was no longer available to the Thirty-second Army, and in order to carry out his defensive plans, Ushijima asked for replacements. He was notified by IGHQ on 23 January 1945 that the 84th Division in Himeji would be sent to Okinawa. This notification was cancelled that same day with the explanation that the greatest possible supply of munitions would be sent, but replacements neither could nor would be sent to the army.²³ This, in effect, put Ushijima on notice that the means to improve his situation had to be found locally.

In June 1944, the Thirty-second Army was to have been reinforced by Major General Shigeji Suzuki's 44th Independent Mixed Brigade (IMB), a unit of approximately 6,000 men organized that very month on Kyushu. It was originally composed of the 1st and 2d Infantry Units (each essentially of regimental size) and attached artillery, engineer, and signal units. While en route to Okinawa, the Toyama Maru, the ship carrying the brigade, was torpedoed by an American submarine off Amami O-Shima on 29 June. More than 5,000 men were lost and only about 600 survivors of the ill-fated brigade landed on Okinawa; these were used as the nucleus of a reconstituted 2d Infantry Unit. Other replacements were obtained from Kyushu as well as from the ranks of conscripted Okinawans, but the reorganized unit was never fully re-equipped. As a result, this lack of basic infantry equipment caused the 2d Infantry Unit to be known among other soldiers on the island as the Bimbo

Tai or "have-nothing-unit." ²⁴ The 1st Infantry Unit was never rebuilt and existed merely as a headquarters organization. Instead, the 15th Independent Mixed Regiment (IMR), a unit newly raised in Narashino, Chiba-ken, was flown directly to Okinawa during the period 6–11 July and added to the 44th IMB in September, bringing its strength up to about 5,000 men.

The next unit of importance to arrive was the 24th Infantry Division which landed in August. Since its initial organization as part of the Kwantung Army in October 1939, the 24th had been responsible for the security of the eastern boundaries of Manchuria. The division, commanded bу Lieutenant General Tatsumi Amamiya, was well-equipped and well-trained, but not battle-proven, before it joined the *Thirty-second Army*. The 24th was a triangular division which had been stripped of its infantry group headquarters, one battalion from each infantry regiment, an artillery battalion, and an engineer company, all of which had been added to expeditionary units sent from Manchuria to the Central Pacific in early 1944. Until a general Thirty-second Army reorganization in February 1945, the 24th's infantry regiments (22d, 32d, and 89th Infantry) functioned with only two battalions each. The division set up its headquarters at Kadena, and in October, it assigned 300 Okinawan conscripts, received from the Thirty-second Army, to each of its infantry regiments for training and retention later by the training unit. The February reorganization brought the 24th nearly up to its

²³ Okinawa Operations Record, pp. 44-45.

²⁴ IntelMono, pt I, sec B, chap 3, p. 9.

original strength and made it the largest tactical unit in the *Thirty-second Army*, with more than 14,000 Japanese troops and Okinawan draftees assigned to infantry, artillery, reconnaissance, engineer, and transport regiments, and divisional troops.

The final major unit assigned to General Ushijima's command was the 62d Infantry Division, commanded by Lieutenant General Takeo Fujioka. This was a brigaded organization which had seen action in China following its activation there in June 1943. Its table of organization, considerably different from the 24th Division's, was similar to that of like units in the Chinese Expeditionary Army. Both of the 62d's brigades had served as independent commands in China since 1938, while the division as a whole fought in the April-June 1944 campaigns in northern Honan Province. Each brigade had four independent infantry battalions (IIBs); the 63d Brigade had the 11th, 12th, 13th, and 14th IIBs, while the 15th, 21st, 22d, and 23d IIBs were assigned to the 64th Brigade. In 1944, two additional IIBs were sent to Okinawa as reinforcements and attached on 15 December to the division which, in turn, assigned them to the brigades. The 272d IIB went to the 64th Brigade, while the 273 IIB went to the 63d.

The 62d Division lacked organic artillery and had few other supporting arms. It never attained a strength greater than 12,000 troops, the largest proportion of whom were infantrymen. The infantry battalions of the 62d were the strongest units of their type on Okinawa, as each battalion mustered a total of 1,200 men organized into five rifle companies, a machine gun company,

and an infantry gun company armed with two 75mm guns and two 70mm howitzers. The 272d and 273d IIBs were reported later as having a strength of 700 men each, but with one or two less rifle companies per battalion.

Some variance in strength was found in the infantry components of the other two major fighting organizations of the Thirty-second Army. The 2d Infantry Unit and 15th IMR of the 44th IMB had in common three rifle battalions, an antitank company (four 37mm or 47mm AT guns), and a regimental gun company (four 75mm guns). Each of the battalions listed a total strength of 700 men who were assigned to three rifle companies, a machine gun company, and an infantry gun unit (two 70mm howitzers). The 24th Division regimental organization was similar except for the replacement, in one battalion of each regiment, of the 70mm howitzers by a mortar platoon manning four 81mm mortars.

Since the Japanese high command envisioned the coming battle for Okinawa as developing into one of fixed position defense, the defenders were not assigned any appreciably strong armored force. The entire Japanese tank strength, given to the Thirty-second Army in July, consisted of the 27th Tank Regiment, organized originally in Manchuria in April 1944, from elements of the 2d Armored Division. It was a regiment in name only, as one of its medium tank companies was sent to the garrison at Miyako Jima. What remained was an armored task force with a strength of 750 men who filled the ranks of one light and one medium tank company, a tractor-drawn artillery battery, an infantry company, a maintenance company, and an engineer platoon. The regiment's heavy weapons included 14 medium and 13 light tanks, 4 75mm guns, 2 47mm AT guns, and 10 machine guns. The heaviest tankmounted weapon was the 57mm gun on the medium tanks.

As the Japanese position in the Philippines became hopeless, shipments of weapons to be sent there were diverted by IGHQ to Okinawa. The result was that the Thirty-second Army possessed a heavier concentration of artillery power, grouped under a single command, than had been available to any Japanese force in previous Pacific campaigns. The total artillery strength on Okinawa, with the exception of the 24th Division's organic 42d Field Artillery Regiment, was grouped within Major General Kosuke Wada's 5th Artillery Command. Besides the comparatively weak 7th Heavy Artillery Regiment (formerly the Nakagusuku Wan Fortress Artillery Unit), General Wada's command included two medium regiments, a heavy battalion, and the artillery units of the 44th IMB and 27th TankRegiment. Combat-tested Bataan in the Philippines, the 1st Medium Artillery Regiment had one of its two battalions assigned to Miyako Jima upon arrival from Manchuria in July. The other medium regiment was the 23d which, until its departure for Okinawa in October, had been stationed in eastern Manchuria from the time of its activation in 1942. The two medium artillery regiments together mustered a total of 2,000 troops who manned 36 150mm howitzers. The artillery command also contained the 100th Independent Heavy Artillery Battalion. This unit was formed in June of 1944 in Yokosuka and sent to Okinawa in July with 500 men and 8 150mm guns.

Besides artillerv units. Wada's troop list included a mortar regiment and two light mortar battalions. The 1st Independent Heavy Mortar Regiment's 320mm spigot mortars were an unusual type of weapons which Marines had first encountered on Iwo Jima.25 These awesome weapons, firing a 675-pound shell dubbed a "flying ashcan" by Americans, were the basic armament of this unit. Only half of its six batteries were on Okinawa. as the other three had been sent to Burma in mid-1942. Although the 96 81mm mortars of the 1st and 2d Light Mortar Battalions were nominally under the command of General Wada, actually they were assigned in close support of the various infantry units and usually operated under the direction of their respective sector defense commanders.

The infantry was strengthened with other types of artillery weapons from antiaircraft artillery, antitank, and automatic weapons units which were attached to them during most of the campaign. A dual air-ground defense role was performed by the 72 75mm guns and 54 20mm machine cannon in 4 independent antiaircraft artillery, 3 field antiaircraft artillery, and 3 machine-cannon battalions. In addition, 48 lethal, high-velocity, flat trajectory 47mm guns (located in 3 independent antitank battalions and 2 independent

²⁵ LtCol Whitman S. Bartley, *Iwo Jima:* Amphibious Epic (Washington: HistBr, G-3 Div, HQMC, 1954), pp. 13-14, hereafter Bartley, *Iwo Jima*.

companies) were added to the defense. Completing the infantry fire support of the *Thirty-second Army* were 4 independent machine gun battalions which had a total of 96 heavy machine guns.

The rest of General Ushijima's army consisted of many diverse units and supporting elements. The departure of the 9th Division created a shortage of infantry troops which had to be made up in as expeditious a manner as possible. The reserve of potential infantry replacements on the island varied in quality from good, in the two shipping engineer regiments, to poor, at best, in the various rear area service organizations. The 19th Air Sector Command, whose airfield maintenance and construction troops were stationed at the Yontan, Kadena, and Ie Shima airstrips, provided the largest number of replacements, 7,000 men.

Another source of troops to fill infantry ranks was found in the sea-raiding units. These organizations, first encountered by American forces in the Philippines, were designed for the destruction of amphibious invasion shipmeans of explosive-laden ping suicide boats. There were a total of seven sea-raiding squadrons in the Okinawa Gunto, three of which were based at Kerama Retto. Each of the squadrons had assigned to it 100 hand-picked candidates for suicide and martyrdom, whose caliber was uniformly high since each man was considered officer material. When one of these men failed to return, it was presumed that his had been a successful mission and, reportedly, he was therefore given a posthumous promotion to second lieutenant.

Japanese naval base activities on Okinawa were under the command of Rear Admiral Minoru Ota. Admiral Ota was commander of the Naval Base Force for the Okinawa area, commander of the 4th Surface Escort Unit, and also was in charge of naval aviation activities in the Nansei Islands. Army-Navy relations and the chain of command on Okinawa were based locally on mutual agreements between the Thirty-second Army and the Naval Base Force.²⁶

Admiral Ota directed the activities of approximately 10,000 men, of whom 3,500 were Japanese naval personnel and the other 6,000-7,000 were civilian employees belonging to sub-units of the Naval Base Force. Of the total number of uniformed naval troops, only about 200 were considered to have received any kind of infantry training. Upon the activation of the base force on 15 April 1944, a small number of naval officers and enlisted men, and most of the civilians, were formed into maintenance, supply, and construction units for the large airfield on Oroku Peninsula and the harbor installations at Naha. At Unten-Ko, on Motobu Peninsula in the north, were stationed a torpedo boat squadron and a midget submarine unit.

In organizing for the defense of the island, the greater portion of regular naval troops were formed into antiair-craft artillery and coastal defense bat-

²⁶ Okinawa Operations Record, pp. 57-59; for a discussion of the Japanese high command setup, see Henry I. Shaw, Jr. and Maj Douglas T. Kane, Isolation of Rabaul—History of U. S. Marine Corps Operations in World War II, v. II (Washington: HistBr, G-3 Div, HQMC. 1963), hereafter Shaw and Kane, Isolation of Rabaul, especially that section in chap I entitled "Japanese Strategy."

teries. These were broken down into four battery groups which were emplaced mainly in the Naha-Oroku-Tomigusuku area. The antiaircraft units manned 20 120mm guns, 77 machine cannon, and 60 13mm machine guns, while the 15 coast defense batteries, placed in strategic positions on the coastline under the control of Army local sector commanders, stood ready by their 14cm and 12cm naval guns. Although the total strength in numbers was impressive, the *Okinawa Naval Base Force* did not have a combat potential commensurate with its size.

Continually seeking means to bolster his defenses, General Ushijima received permission to mobilize a home guard on the island. In July 1944, the Okinawa Branch of the Imperial Reservists Association formed a home guard, whose members were called Boeitai. They were organized on a company-sized basis by town or village and were mainly comprised of reservists. Since the Boeitai represented a voluntarily organized group, it did not come under the Japanese Military Service Act, although their training and equipment came from the regular forces into whose ranks they were to be integrated when the battle was joined. The total number of Boeitai thus absorbed by the Thirtysecond Army has been estimated between 17,000 and 20,000 men.

On Okinawa there were certain units which have often been confused with the Boeitai. These were the three Special Guard Companies (223d, 224th, and 225th) and three Special Guard Engineer Units (502d, 503d, and 504th) which were special components of the Thirty-second Army. During peacetime,

each unit had a cadre of several commissioned and noncommissioned officers. When war broke out, certain designated reservists reported to the above units to which they had been previously assigned.²⁷

Even the youth of the island were not exempt from the mobilization. About 1,700 male students, 14 years of age and older, from Okinawa's middle schools, were organized into volunteer youth groups called the *Tekketsu* (*Blood and Iron for the Emperor Duty Units*). These young boys were eventually assigned to front-line duties and to guerrilla-type functions for which they had been trained. Most, however, were assigned to communication units.

It has not been conclusively determined how many native Okinawans were actually added to the forces of the *Thirty-second Army*, or to what extent they influenced the final course of battle. What is known, however, is that their greatest contribution was the labor they performed which, in a period of nine months, transformed the island land-scape into hornets' nests of death and destruction.

THE JAPANESE DEFENSES 28

Continuing American successes in the conduct of amphibious operations forced the Japanese to recognize the increasing difficulties of defending against assaults from the sea. The loss

²⁷ War History Office Comments.

²⁸ Unless otherwise noted, the material in this section is derived from: IntelMono; POW InterSum; Shimada Interrogation; Yahara Interrogation; Hayashi and Coox, Kōgun.

of some islands in 1944 reportedly caused Japanese garrison units at other Imperial bases in the Pacific to lose confidence in themselves and their ability to withstand an American seaborne invasion. The Japanese high command hastily published the "Essentials of Island Defense," a document which credited Americans with overwhelming naval and air power, and emphasized that the garrisons should "lay out and equip positions which can withstand heavy naval and aerial bombardment, and which are suitable for protracted delaying action . . . diminish the fighting effectiveness of landing units . . . seize opportunities to try to annihilate the force in one fell swoop." 29

This document may have influenced General Ushijima's decisions when he settled on a final defense plan, although his particular situation was governed primarily by the strength of the Thirty-second Army and the nature of the area it was to defend. Captured on Okinawa were a set of instructions for the defense of Iwo Jima, which were apparently a blueprint also for the defense of critical areas on the coasts of the islands of Japan. It is assumed that Ushijima may have seen these instructions, for they bore directly on his problem:

In situations where island garrisons cannot expect reinforcements of troops from rear echelons, but must carry on the battle themselves from start to finish, they should exhaust every means for securing a favorable outcome, disrupting the enemy's plans by inflicting maximum losses on him, and, even when the situation is

hopeless, holding out in strong positions for as long as possible.³⁰

In order to deceive the assaulting forces as to Japanese intentions, a *Thirty-second Army* battle instruction warned the troops to "guard against opening fire prematurely." ³¹ A later battle instruction explained that "the most effective and certain way of [the Americans'] ascertaining the existence and organization of our firepower system is to have us open fire prematurely on a powerful force where it can maneuver." ³²

These instructions were a forewarning that, rather than forcing the issue on the beaches, "the Japanese soldier would dig and construct in a way and to an extent that an American soldier has never been known to do." 33 Japanese organization of the ground paralleled that which assault troops had discovered on Biak, Saipan, and Peleliu in 1944 and Iwo Jima in 1945.34 General Cho, a strong advocate of underground and cave fortifications, took an active

²⁹ Hayashi and Coox, Kogun, pp. 115-116.

³⁰ "Land Defense Doctrine (Provisional), dtd 1Dec44," in CinCPac-CinCPOA Bul 147-45, Translations and Interrogations No. 32, dtd 16Jun45, p. 4.

³¹ "Thirty-second Army Battle Instructions No. 3, dtd 15Feb45," in CinCPac-CinCPOA Bul 122-45, Translations and Interrogations No. 30, dtd 1Jun45, p. 2.

^{32 &}quot;Thirty-second Army Battle Instruction No. 8, dtd 8Mar45," in *Ibid.*, p. 7.

³³ IntelMono, pt I, sec A, p. 5.

³⁴ For a discussion of Japanese defenses on these islands, see Robert R. Smith, The Approach to the Philippines—U. S. Army in World War II (Washington: OCMH, DA, 1953), pp. 300-302; Maj Frank O. Hough, The Assault on Peleliu (Washington: HistDiv, HQMC, 1950), pp. 192-197; Bartley, Iwo Jima, pp. 5-18.

part in designating where defensive positions were to be placed. The most favorable terrain for the defense was occupied and honevcombed with mutually supporting gun positions and protected connecting tunnels. Natural and man-made barriers were effectively incorporated to channel attackers into prepared fire lanes and pre-registered impact areas. The reverse as well as the forward slopes of hills were fortified, while artillery, mortars, and automatic weapons were emplaced in cave mouths, with their employment completely integrated within the final protective fire plan.

Each unit commander, from brigade down to company level, was made responsible for the organization of the ground and fortification of the sector assigned to him. The need for heavy construction was lessened, in cases, by the abundance of large caves on Okinawa which required but slight reinforcement to enable them to withstand even the heaviest bombardment. Once improvements were made, these natural fortresses served either as hospitals, barracks, command posts, or all of these combined when the size of the cave permitted. There were generally two or more entrances to the caves, which sometimes had more than one level if time and manpower was available for the extensive digging necessary. Tunnels led from the caves to automatic weapons and light artillery positions which, in conjunction with the pillboxes and rifle pits in the area, dominated each defense zone. The approaches and entryway to each cave were invariably guarded by machine guns and, in addition, by covering fire from positions outside the cave.

Integrated within the whole Japanese defensive system, these cave strongholds were, in turn, centers of small unit positions. Item Pocket, one of the most vigorously defended sectors on Okinawa, was typical of the ones American forces ran into. (See Map I. Map Section.) The area encompassed by this position, roughly 2,500 by 4,500 yards in size, was in the vicinity of Machinato Airfield. Both the 1st Marine and 27th Infantry Divisions fought bitterly to gain it. Disposed within the caves and bunkers of the pocket was a reinforced infantry battalion which manned approximately 16 grenade launchers, 83 light machine guns, 41 heavy machine guns, 7 47mm antitank guns, 2 81mm mortars, 2 70mm howitzers, and 6 75mm guns. A minefield and an antitank trench system completed the defenses. This sector was so organized that there were no weak points visible to the attacker. Any area not swept by automatic weapons fire could be reached by either artillery or mortars. These defensive positions formed a vital link in the chain of the tough outer defenses guarding Shuri.

Based on the dictum that "the island must be divided into sectors according to the defense plan so that command will be simplified," ³⁵ each combat element of the *Thirty-second Army* was assigned a sector to develop and defend as it arrived on Okinawa. By August 1944, the 44th IMB's 2d Infantry Unit (400 troops) under Colonel Takehiko

³⁵ "Combat Regulations for Japanese Garrison Units," n.d., in CinCPac-CinCPOA Bul 115-44, dtd 18Aug44.

Udo had occupied its assigned area, Kunigami Gun (County), and had assumed responsibility for all of the island north of the Ishikawa Isthmus, and also for Ie Shima and its airfields. Upon its arrival on Okinawa, the 24th Division had begun to construct field fortifications around Yontan and Kadena airfields in an area bounded by Ishikawa Isthmus in the north and a line from Sunabe to Ozato in the south. Below the 24th's zone of defense, the 62d Division was unflagging in its efforts to alter the ridges, ravines, and hillsides north of Shuri. Responsibility for the entire southern portion of Okinawa below Shuri had been assumed by the 9th Division commander.

The receipt of orders in November for the transfer of the 9th Division forced a redeployment of Thirty-second Army troops and strained a defense that was already dangerously weak. The 24th Division began moving south to take over some 9th Division positions while the 44th IMB, leaving two reinforced battalions of the 2d Infantry Unit behind on Ie Shima and Motobu Peninsula, occupied an area which reached from Kadena airfield southward to Chatan. The 62d Division positions were likewise affected by the withdrawal of the 9th's 14,000 combat the northern divisional as troops, boundary of the 62d dropped to the Chatan-Futema line. In the south, the 62d zone of responsibility was increased tremendously to include all of Naha, Shuri, Yonabaru, and the entire Chinen Peninsula.

Although the construction of fortifications, underground positions, and cave sites had been going on since the spring of 1944, the urgency of the war situation and the expectance of an imminent invasion compelled the defenders to reevaluate their plans of deployment for blunting the assault. The exact date of the new Thirty-second Army plan is not known, but a reasonable assumption is that the loss of the 9th Division in November which triggered the shuffling of units also forced a decision on a final defense plan. At the end of the month, General Ushijima and his staff pondered the following alternatives before settling on the one which they believed would guarantee the success of their mission:

Plan I: To defend, from extensive underground positions, the Shimajiri sector, the main zone of defenses being north of Naha, Shuri, and Yonabaru. Landings north of these defenses were not to be opposed; landings south of the line would be met at the beaches. Since it was impossible to defend Kadena airfield [with available troops], 15cm guns were to be emplaced so as to bring fire on the airfield and deny the invaders its use.

Plan II: To defend from prepared positions the central portion of the island, including the Kadena and Yontan airfields.

Plan III: To dispose one division around the Kadena area, one division in the southern end of the island, and one brigade between the two divisions. To meet the enemy wherever he lands and attempt to annihilate him on the beaches.

Plan IV: To defend the northern part of the island, with Army Headquarters at Nago, and the main line of defense based on Hill 220, northeast of Yontan airfield.³⁶

Realistically appraising the many factors which might effect each one of the alternate plans, the Japanese settled on Plan I. Plan III was abandoned simply because the *Thirty-second Army*

³⁶ IntelMono, pt I sec A, pp. 1-2.

did not have the strength adequate to realize all that the plan encompassed. Plan IV was rejected because it conceded the loss of the militarily important south even before the battle had been joined. Plan II, the one which American staff planners feared as offering the greatest threat to a successful invasion, was regretfully relinquished by the Japanese. Ushijima, recognizing his troops' capabilities and limitations, realized that his forces, in the main, had not been trained to fight this type of delaying action which would prolong the battle, bloody the invaders, and permit the bulk of his army to withdraw to the more heavily fortified southern portion of Okinawa. Yet, in effect, this is exactly the strategy he was forced to employ after the initial American landings.

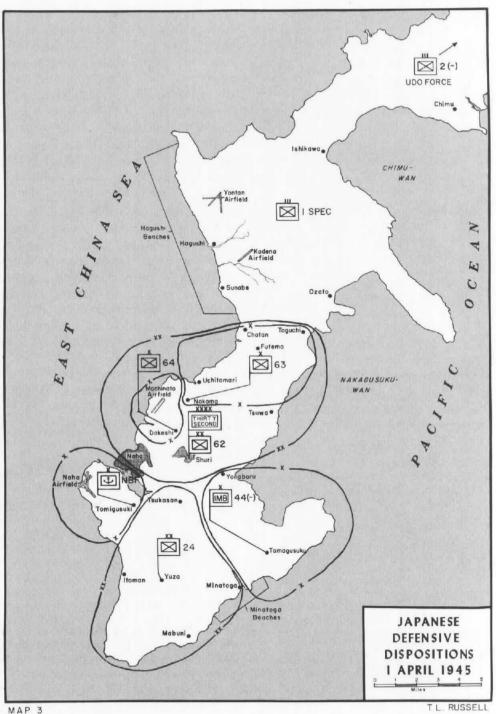
Placing Plan I into effect, the Japanese centered the main battle position in the Shuri area, where the rugged terrain surrounding the ancient capital was developed with the strongest installations oriented north toward Hagushi beaches. (See Map 3.) Hagushi region, coincidentally, evolved as a secondary target to the Japanese and a primary target to American staff planners. In addition, "handicapped by their lack of ability to make a logistics estimate for a landing operation," 37 the Japanese believed that the major effort would be made in the southeast with an assault across the Minatogawa beaches. Overlooking both the Minatogawa and Nakagusuku Wan beaches. Peninsula heights presented the defenders with the most favorable terrain of its type on Okinawa and, as such, it was hoped that the invaders could be met and defeated here. Since, from the standpoint of actual manpower, the Chinen sector was the weakest area in the final defense plan, a goodly portion of the artillery and infantry strength of the *Thirty-second Army*—which could have been better employed in reinforcing Shuri positions—was diverted to the peninsula, remaining there out of action during the first weeks of the campaign.³⁸

Among Ushijima's most pressing needs were additional troops and time in which to train them. Extra time was needed also to provide for expanding and strengthening existing fortifications as well as the communications net. With the exception of a drastic fuel shortage, the army was in good logistical shape. Although the Thirty-second Army itself had no provisions in reserve, enough had been distributed to subordinate units, and stored by them in caves near troop dispositions, to last until September 1945. This system was satisfactory in that the strain on the overworked transportation facilities was removed, but when an area was overrun by Americans and the Japanese were

³⁷ *Ibid.*, p. 3.

³¹⁰⁻²²⁴ O - 69 - 5

³⁸ In the *Thirty-second Army* staff there was sharp disagreement as to the probability of this additional landing. Colonel Yahara, senior staff officer, insisted that a diversionary landing, possibly the principle one, would be made in the Minatoga region. Major Yakamaru, the intelligence officer, held that the only American landing would be in the Hagushi area. Prestige and seniority won the argument. 'Yakamaru, bitterly disappointed at the final decision, went off the next few days to inundate his sorrows in prolonged draughts of expensive sake.' Shimada Interrogation.



forced to withdraw, the supplies were lost.

Unable to halt the inexorable press of time, General Ushijima now found it imperative to beef-up his infantry component from sources on the island, for he knew that he could expect no outside help. In addition to the mobilized Boeitai and a continuing stream of Okinawan conscriptees, the Japanese commander attempted to free his uniformed labor and service personnel for frontline duty by replacing them with ablebodied males from the large population of the island. In February 1945, more than 39,000 Okinawans were assigned to Japanese Army units on the island. The natives were placed into such categories as Main Labor (22,383), Auxiliary Labor (14,415), and Student Labor (2,944).³⁹ The Japanese attempted to evacuate to the northern part of the island all of the rest of the population who were incapable of aiding the war effort or who were potential obstacles in the battle zone.40

General Ushijima found the additional infantry troops he required in the ranks of *Thirty-second Army* special and service units. The first elements affected by an army-wide reorganization at this time were seven sea-raiding base battalions. Each suicide squadron was supported by a base battalion of 900 men, and since they had completed

their basic assignment of cave and suicide boat site construction, the army decided to utilize these men in an area where they were critically needed. Beginning 13 February 1945, these battalions, although retaining their original numerical designations, were reassigned as the 1st, 2d, 3d, 26th, 27th, 28th, and 29th Independent Battalions (each averaging about 600 men) to the 24th and 44th IMB for thorough training and subsequent absorption.41 Only the maintenance company of each battalion was to remain with its respective sea-raiding suicide unit. In comparison with the regular infantry of the Japanese Army, the new battalions were poorly trained and equipped, but these 4,500-5,000 men invested enemy forces with an additional source of strength.

During the next month, March, a final army reorganization took place, at which time the Thirty-second Army directed "the various shipping, air, and rear echelon forces [to] set up organizations and dispositions for land combat." 42 Besides their basic missions, these units now had to give infantry training and field fortification construction priority in their schedules. The March reorganization supplied the army with two brigades and a regiment which appeared more significant on paper than actually was the case. These lightly equipped and untrained service troops could serve only as combat replacements with slight tactical value.

³⁹ "Thirty-second Army Assignment of Conscript Labor, dtd Feb45," in CinCPac-CinC-POA Bul 161-45, Translations and Interrogations No. 34, dtd 27Jun45.

[&]quot;Standards for the Establishment of Nansei Shoto Garrison Plans, dtd 1Jan45," in CICAS Trans No. 83; Okinawa Operations Record, pp. 59-60.

⁴¹ IntelMono, pt I sec A p. 10.

⁴² "Thirty-second Army OpOrd A-113, Reorganization of Service Units into Combat Troops, dtd 21Mar45," in CinCPac-CinCPOA Bul 107-45, Translations and Interrogations No. 28, dtd 14May45, p. 15.

Units from the 19th Air Sector Headquarters were funneled into the 1st Specially Established Regiment which, under 62d Division control, was responsible for the defense of the areas in the vicinity of Kadena and Yontan airfields. Support positions in the Naha-Yonabaru valley were assumed by the 1st Specially Established Brigade, composed of three regiments and formed from Thirty-second Army transport, nance, construction, and supply troops formerly within the 49th Line of Communications Headquarters command. A 2d Specially Established Brigade of three regiments, culled from the 11th Shipping Group Headquarters shipping, sea transport, and engineer rosters, was deployed in support of the 24th Division mission-the defense of southernmost Okinawa. "Army rear echelon agencies not included in this order and their personnel will be under command of the front line unit in the vicinity where their duties are carried on, and will reinforce it in combat," stated the allinclusive 21 March order which put the entire Thirty-second Army in a status of general mobilization for combat.43

By 26 March, Okinawa Base Force naval and civilian personnel had been formed into the same type of jerry-built, poorly equipped, and undertrained defense units as had been the service troops of the Thirty-second Army. On Oroku Peninsula, naval lieutenants commanded those units designated as battalions while lieutenants (junior grade) became company commanders. Admiral Ota's 13mm and 25mm antiaircraft batteries were re-equipped and

transformed into an 81mm mortar battery and two independent machine gun battalions and, thus armed, were the only adequately weaponed units in the naval garrison.

In less than two months after the first reorganization order had been published, General Ushijima had nearly doubled the potential combat strength of his army by the addition of approximately 20,000 *Boeitai*, naval, and service troops. Hurriedly, the concerted efforts of this determined Japanese force converted the Shuri area into what was to be an almost impregnable bastion, for the final defensive plan was strengthened by the defenders' determination to hold Shuri to the last man.

Concurrent with the February army reorganization, the troops were deployed in their final positions. General Ushijima's main battle force was withdrawn to an outpost zone just north of Futema, while elements of the 1st Specially Established Regiment were loosely disposed in the area immediately behind the Hagushi beaches. Although this was the least likely place where the Americans were expected to land, the Japanese troops defending this area were to fight a delaying action in any such eventuality, and then, after destroying the Yontan and Kadena airfields, were to beat a hasty retreat to the Shuri lines.

In the suspected invasion area, the Minatogawa beaches, the bulk of the Japanese infantry and artillery forces were positioned to oppose the landings. The 5th Artillery Command observation post was established near Itokazu in control of all of its major components, which had been emplaced in defense of

⁴³ Ibid.

the Minatogawa sector. Since landings further north on Chinen Peninsula would give the invaders a relatively unopposed, direct route into the heart of the major Japanese defense system, the 44th IMB was assigned control of the rugged heights of the peninsula. The 24th Division, taking over the defense works begun by the 9th Division, occupied the southern portion of Okinawa from Kiyan Point to an area just north of Tsukasan. The whole of Oroku Peninsula was assigned to Admiral Ota's forces, who were prepared to fight the "Navy Way," contesting the invasion at the beaches in a manner reminiscent of the Japanese defense of Tarawa.44

Since the heart and soul of the Japanese defenses were located at Shuri. the most valuable and only battle-tested organization on the island, the 62d Division, was charged with the protection of this vital area. The Japanese had shrewdly and industriously constructed a stronghold centered in a series of concentric rings, each of which bristled with well dug-in, expertly sited weapons. Regardless of where the Americans landed, either at Hagushi or Minatogawa or both, the plans called for delaying actions and, finally, a withdrawal into the hard shell of these welldisguised positions.

The isolated north was defended by the Udo Force, so-called after its leader and commanding officer of the 2d Infantry Unit—Colonel Takehiko Udo. Its mission was twofold, defense of both Motobu Peninsula and Ie Shima. The reinforced battalion on Ie Shima was assigned secondary missions of destroying the island's airfield and assisting in the transfer of aviation materiel to the main island. Upon completion of these duties, the unit was then to return to Okinawa where it would be assigned to the control of the 62d Division. Udo's battalion on Motobu Peninsula, in expectation of an invasion of Ie Shima followed by a landing on the peninsula, was disposed with its few artillery pieces so placed as to make its positions and positions on Ie Shima mutually supporting. As a result of its detachment earlier from the larger portion of the Thirty-second Army, Udo's command was destined to fulfill a hopeless undertaking to the very end.

Air defense was not included in the Thirty-second Army plan, nor was any great aviation force available Ushijima. He had expected that approximately 300 airplanes would be sent to Okinawa, but feared that their projected time of arrival, April, would be too late to influence the local situation. The American preinvasion air and naval bombardments in March, combined with planned Japanese destruction efforts, had rendered the Ie Shima, Yontan, Kadena, and Oroku airfields unusable.

The army did expect, however, that its exertions would be complemented by

[&]quot;Although the Base Force was under command of the Thirty-second Army and Admiral Ota sincerely attempted to cooperate with the army, classic interservice rivalry apparent in many Japanese Pacific operations, on a lower echelon in the case of Okinawa, hampered the naval commander's desires. "Naval Units on Okinawa," in POW InterSum No. 16, dtd 28Jul45.

the combat activity of its organic suicide sea units. The sea-raiding squadrons located at positions in Kerama Retto and along the Okinawa coast, would "blast to pieces the enemy transport groups with a whirlwind attack in the vicinity of their anchorages." 45 Unfortunately for the Japanese, their midget submarines and motor torpedo boats at Unten-Ko could not join this offensive endeavor, for, by the day of the American invasion, they had all been destroyed by American carrier strikes or scattered in the aftermath of an unsuccessful attack on the destroyer Tolman of Task Force 52.46

The significance of *Thirty-second* Army deployments and redeployments, the frenzied last-minute preparations, and the general air of expectancy were not lost upon even the lowest ranks. One private wrote as early as February, "it appears that the army has finally decided to wage a decisive battle on Okinawa." ⁴⁷ Another soldier noted that

"it's like a frog meeting a snake, just waiting for the snake to eat him." 48

Between 20 and 23 March 1945, the Japanese command on Okinawa made an even more realistic estimate than had the troops of what the future held for the garrison. The Japanese reacted to news of a conference held in Washington between Admirals King and Nimitz in early March by placing a general alert into effect "for the end of March and early April," since statistics demonstrated "that new operations occur from 20 days to one month after [American] conferences on strategy are held." 49 This estimate of when the Americans were expected was reduced three days after its publication following receipt of reports of increased shipping in the Marianas, and when repeated submarine sightings and contacts were made. All of this enabled the Japanese intelligence officers to predict without hesitation that the target was to be "Formosa or the Nansei Shoto, especially Okinawa." 50

^{45 &}quot;Thirty-second Army OpOrd A 115, dtd 23Mar45," in CICAS Trans No. 321.

⁴⁶ "Naval Units on Okinawa," in POW Inter-Sum No. 16, dtd 28Jul45; CTF 52 AR, Okinawa Gunto, 21Mar-20Apr45, dtd 1May45, chap III, p. 9, hereafter CTF 52 AR.

⁴⁷ "Diary of a superior private, 272d IIB," in CinCPac-CinCPOA Bul 147-45, Translations and Interrogations No. 32, dtd 16Jun45, p. 48.

⁴⁸ "Diary of a radioman, 5th Harbor Base Unit," in CinCPac-CinCPOA Bul 161-45, Translations and Interrogations No. 34, dtd 27Jun45, p. 50.

⁴⁰ "Thirty-second Army Estimate of the Situation, dtd 20Mar45," in CinCPac-CinCPOA Bul 140-45, Translations and Interrogations No. 31, dtd 7Jun45, p. 5.

^{50 &}quot;62d Division IntelRpt on Findings Since the 20Mar Rpt, dtd 23Mar45," in *Ibid.*, p. 6.

Project ICEBERG

THE TASK DEFINED 1

Three weeks after receipt of the Joint Chiefs of Staff directive ordering the Okinawa invasion, Admiral Nimitz' headquarters published and distributed the ICEBERG Joint Staff Study. This study served as a planning guideline for the units assigned to the campaign and defined for them the objectives, the allotment of forces, and roughly outlined the scheme of maneuver ashore.

Although Operation CAUSEWAY, the invasion of Formosa, had been cancelled in favor of ICEBERG, the principal commanders for CAUSEWAY were retained for the Okinawa landing and redirected their staffs' efforts towards planning for the assault on the newly assigned target. Admiral Raymond A. Spruance, whose Task Force 50 (TF 50) contained the Fifth Fleet and the Central Pacific Task Forces, was made responsible for the Ryukyus operation. His staff, previously charged with preparing plans for the Iwo Jima invasion

scheduled for 20 January 1945, was now given the concurrent assignment of planning for Okinawa.

Certain assumptions governed task planning and the assignment of assault and garrison forces for ICEBERG. Adherence to the scheduled 1 March 1945 invasion date (L-Day) for Okinawa was based on the presupposed seizure of Iwo Jima at a date early enough to permit release of naval gunfire and air support units for the second operation. It was further assumed that ICEBERG commanders would be able to secure the prompt release from General MacArthur of assault shipping, support shipping. supporting naval forces, and Army troops assigned to the Philippines operation which had been earmarked for use later at Okinawa. Finally, before Okinawa was invaded, Allied air and surface superiority had to be gained in the target area.

This last point was one of the most important in the overall concept of the operation, for it was believed that air attacks on Japan, together with the conquest of Iwo Jima, would force a concentration of Japanese air strength on the bases which ringed the Home Islands. It would be necessary, therefore, to destroy enemy air installations at Japanese staging areas in Kyushu and Formosa, and neutralize those at Okinawa, since it was a basic assumption that enemy aircraft would vigorously oppose any invasion attempt. For this reason, the scheme of maneuver ashore included plans for the

¹ Unless otherwise noted, the material in this section is derived from: ICEBERG Study; CinCPac-CinCPOA OPlan 14-44, dtd 31Dec44, hereafter CinCPOA OPlan 14-44; USAFMid-Pac G-5 Hist; ComFifthFlt OPlan 1-45, dtd 3Jan45, hereafter ComFifthFlt OPlan 1-45; CG, Tenth Army TntvOPlan 1-45, ICEBERG, dtd 6Jan45, hereafter Tenth Army TntvOPlan 1-45; Samuel Eliot Morison, Victory in the Pacific, 1945—History of United States Naval Operations in World War II, v. XIV, (Boston: Little, Brown and Company, 1960), hereafter Morison, Victory in the Pacific.

early securing of airfields on Okinawa and their equally early use by Allied land-based aircraft. Japanese sea communications in the Ryukyus area were to be severed before the operation by surface and air attacks on enemy shipping and by a maximum effort mounted by American submarines.

According to the ICEBERG staff study, operations ashore were to be conducted in three phases. To be accomplished in the first phase were the capture of the southern portion of Okinawa and small adjacent islands and the initial development of base facilities. In Phase II. Ie Shima and the remainder of Okinawa were to be seized and the base build-up continued with the construction of installations in favorable locations designated in the development plan. Phase III required the exploitation of Allied positions in the Nansei Shoto and, when Admiral Nimitz directed, the seizure and development of additional positions with forces then locally available. (See Map 4.)

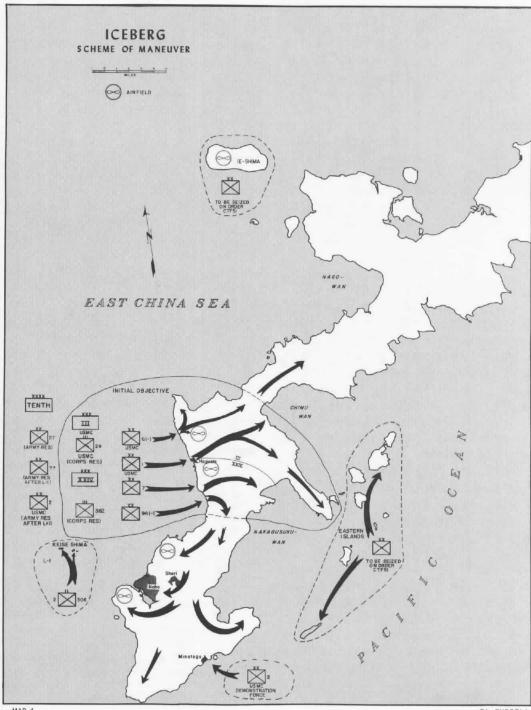
It was envisoned that an army of two corps, each composed of three reinforced infantry divisions, would be required in the initial assault. In addition, two divisions were to be assigned as area reserve. Okinawa's proximity to the heart of the Empire as well as to other major Japanese bases, and the expectation of fanatic resistance by enemy troops on a battleground of such large dimensions, presaged a prolonged period of fierce combat. For these reasons, a new command relationship was established for the Okinawa operation differing, in some respects, from that which had been effective in previous Pacific campaigns.

As strategic commander of the invasion forces. Admiral Nimitz directed that the chain of command would descend to Admiral Spruance, thence to Vice Admiral Richmond K. Turner who would command Task Force 51 (Joint Expeditionary Force), and then to Lieutenant General Simon B. Buckner, Jr., USA, who would command the Army, Navy, and Marine units comprising the Expeditionary Troops. When Spruance had determined that the amphibious phase of the invasion had ended, he would pass the command of all forces ashore to Buckner. As Commanding General of the Tenth Army, Buckner would assume responsibility for the defense and development of positions captured on the island. When the situation permitted, he would also relieve Admiral Spruance of the responsibility for the defense and development of the Ryukyus as a whole and, at that time, he would be directly responsible to CinCPOA for the captured island positions and for the waters within a 25-mile radius. Concurrently, responsibility for the establishment of an Island Command and a military government on Okinawa would be General Buckner's also.

ALLIED COMMANDERS AND FORCES ²

Many units of Admiral Nimitz' command not directly assigned Task Force 50 were to support the Okinawa landing

² Unless otherwise noted the material in this section is derived from: ICEBERG Study; CinCPOA OPlan 14-44; USAFMidPac G-5 Hist; ComFifthFlt OPlan 1-45; Tenth Army TntvOPlan 1-45; Morison, Victory in the Pacific.



MAP 4

T.L. RUSSELL

from bases widespread in the Pacific Ocean Areas. Additionally, from their airdromes in China and the Southwest Pacific, Army Air Forces elements were to assist the ICEBERG effort, both prior to and during the course of the campaign. In all, about 548,000 men of the Marine Corps, Army, and Navy, together with 318 combatant and 1.139 auxiliary vessels-exclusive of numerous small personnel craft of all types 3 -and a profusion of strategic and tactical aircraft were to strike some of the last blows dooming the Japanese attempts to gain supremacy in Asia and the Pacific.

In the Fifth Fleet were the Covering Forces and Special Groups which included the Fast Carrier Force (TF 58, Vice Admiral Marc A. Mitscher) and the British Carrier Force (TF 57, Vice Admiral Sir H. Bernard Rawlings, RN). These two forces were to conduct air strikes and neutralize Japanese air power prior to the landing, and prevent enemy air and surface interference with the Allied landing and subsequent occupation of Okinawa.

The units more directly concerned with the landing were components of Turner's Task Force 51. Its complex composition reflected its many assignments incident to the capture, occupation, and defense of Okinawa. Any enemy attempt to disrupt the movement to the target or landing on the beach would be handled by the force's support elements. These naval units would also undertake air support and minesweeping operations once the beachhead had been gained. Assignments for these

tasks were allocated, in turn, to the Amphibious Support Force (TF 52, Rear Admiral William H. P. Blandy) which provided direct air and naval support, and to the Gunfire and Covering Force (TF 54, Rear Admiral Morton L. Deyo). The Northern Attack Force (TF 53, Rear Admiral Lawrence F. Reifsnider) and the Southern Attack Force (TF 55, Rear Admiral John L. Hall, Jr.,) contained the transports which were to lift the assault troops to the objective and the tractor units which were to land them on L-Day.

The assault of Okinawa and its surrounding islands was to be accomplished by the landing forces of Buckner's Expeditionary Troops (TF 56). The assault force of the Northern Attack Force was Major General Roy Geiger's III Amphibious Corps (IIIAC). composed of the 1st Marine Division (Major General Pedro A. del Valle) and the 6th Marine Division (Major General Lemuel C. Shepherd, Jr.). The Army XXIV Corps (Major General John R. Hodge) would be lifted by the Southern Attack Force and would consist of the 7th Infantry Division (Major General Archibald V. Arnold) and the 96th Infantry Division (Major General James L. Bradley).

One other major Marine echelon in the Tenth Army was Major General Francis P. Mulcahy's joint air task

³ War Reports, p. 664.

⁴ Vice Admiral Jesse B. Oldendorf, originally the commander of TF 54, was injured at Ulithi shortly before the operation. "Fortunately, Rear Admiral Morton L. Deyo, veteran gunfire support commander in Operation OVERLORD [Normandy invasion] and DRAGOON [invasion of southern France], was available to relieve Admiral Oldendorf." Morison, Victory in the Pacific, p. 109.

command, Tactical Air Force (TAF), which was to provide land-based air support for the operation once its squadrons were ashore. The elements initially assigned to TAF were to come primarily from the 2d Marine Aircraft Wing (2d MAW). Although TAF was established under the Tenth Army on 21 November 1944, its staff was not really organized until late in December. By that time, much of the earlier, basic, and important preinvasion planning had been completed without TAF participation. As a matter of fact, the last of the personnel assigned to TAF staff did not even report until after the assault echelon had already left for the target.5 Although he had not taken part in ICE-BERG planning, General Mulcahy was kept fully abreast of Tenth Army activities and decisions by his chief of staff, Colonel Perry O. Parmelee, who daily visited Buckner's headquarters and attended briefings and conferences there.6

A most important element of TAF was its fighter arm, the Air Defense Command (ADC), headed by Brigadier General William J. Wallace who had

formerly been AirFMFPac Chief of Staff. Wallace's squadrons were to begin operations from previously designated airfields on Okinawa as soon as they had been captured by the ground troops. Initially, General Wallace's command consisted of a headquarters squadron and a service squadron, and three MAGs with a total complement of nine fighter, two night fighter, and four air warning squadrons. The radar installations of the units last named would give early warning of enemy air attacks. An Army Air Forces fighter wing was also part of ADC, but only one group was to join TAF before the campaign was brought to a close.

General Mulcahy's Bomber Command was made up wholly of AAF flight and support elements, none of which arrived on Okinawa before the beginning of June. Photographic coverage of enemy installations, interpretation of the pictures thus obtained, and an aerial photographic survey of the island for mapping purposes were to be the missions of an AAF photo-reconnaissance squadron which was also part of the TAF organization.

Rounding out the Tenth Army air force were two Marine torpedo-bomber squadrons which were to conduct antisubmarine warfare operations together with the carrier-based naval aircraft at the target. The Marine squadrons were also prepared to conduct bombing attacks on ground targets and any other missions when the need for them arose.

Marine aviation, other than that which was organic to TAF, was to play an important part in the invasion. Artillery spotting was the assigned mission of Marine observation squad-

⁵ Tenth Army AR, chap 11, sec IV, pp. 2-3; TAF WarDs, 29Oct44-31Jan45; Tactical Air Force, Tenth Army, AR, Ph I, Nansei Shoto, 8Dec44-30Jun45, dtd 12Jul45, pt I, chap 3, p. 2, hereafter TAF AR.

⁶ MajGen Ford O. Rogers interview with HistBr, HQMC, dtd 14Apr66, (Oral History Collection, HistBr, HQMC), hereafter Rogers interview. General, then Colonel, Rogers, who was the Air Defense Command Chief of Staff, did not arrive at Pearl Harbor to take over his new job until early January 1945. In commenting on the fact that TAF and the Air Defense Command had not participated in planning for the invasion, General Rogers said that it had no serious or visible effect on the conduct of Marine air operations at Okinawa.

rons attached to the Marine divisions and corps. Scheduled to control all aircraft in support of the ground forces were Colonel Vernon E. Megee's Landing Force Air Support Control Units (LFASCUs). When directed by Admiral Turner, LFASCUs, set up ashore at the headquarters of Tenth Army and its two corps, would take over control from their shipboard naval counterparts.

In addition to the tactical units assigned to the Tenth Army for the assault and consolidation phases of the operation, General Buckner was to have direct command of the defense and service troops assigned for the garrison phase. Major General Fred C. Wallace, USA, was designated Island Commander, Okinawa,7 while the Naval Forces. Ryukyus, were to be commanded by Rear Admiral Calvin H. Cobb, who would assume his command upon completion of the amphibious phase of the operation. Although strategic air force and naval search squadrons were to be based on Okinawa, they would remain under the operational control of the Commanding General, Army Air Forces, Ocean Area, and Commander, Fifth Fleet, respectively.

Infantry units were assigned also to the Western Islands Attack Group (TG 51.1, Rear Admiral Ingolf N. Kiland) which had the 77th Infantry Division (Major General Andrew D. Bruce) as its landing force; the Demonstration Group (TG 51.2, Rear Admiral Jerauld Wright) whose landing force was the 2d Marine Division (Major General Thomas E. Watson); and the Floating Reserve Group (TG 51.3, Commodore John B. McGovern) which carried 27th Infantry Division (Major General George W. Griner, Jr.).

JOINT PREPARATIONS AND PLANNING 8

Intensive joint planning attested to the immensity of the future operation. Smooth Army, Navy, and Marine Corps coordination of operational, logistical, and administrative matters was imperative. Since the Tenth Army, under CinCPOA, would consist of an Army corps and a Marine amphibious corps, and a large naval contingent, General Buckner believed that it was important for him to have a joint staff. He therefore requested Admiral Nimitz to authorize a Marine and naval augmentation of his staff. When this request was granted, approximately 30 Marine and 30 Navy officers, and enlisted assistants from each of these services, were assigned and integrated within the Tenth Army staff. "There was no Marine or naval section of the staff." 9 One of the Marine officers was Brigadier General Oliver P. Smith, who became the Marine Deputy Chief of Staff; he had been the Assistant Division Commander of the

⁷ This command also was to include the Ie Shima garrison, and, on Okinawa, the Naval Operating Base and the Naval Air Bases.

⁸ Unless otherwise noted the material in this section is derived from: Tenth Army AR; 1st MarDiv SAR, Nansei Shoto, 1Apr-31Jun45, dtd 1Jul, hereafter 1st MarDiv SAR; 6th MarDiv SAR, Okinawa Operation, Phases I and II, dtd 30Apr45, hereafter 6th MarDiv SAR, Ph I & II.

⁹ Gen Oliver P. Smith, Personal Narrative, n. d., p. 4, hereafter Smith, *Personal Narrative*.

1st Marine Division in the Peleliu campaign. His counterpart on the Tenth Army staff was Brigadier General Lawrence E. Schick, who filled the billet of Army Deputy Chief of Staff.

When General Smith arrived at Tenth Army headquarters, he found that Cin-CPOA had already approved the Marine augmentation for the Army staff. The Marine general believed that this augmentation was overly large, for:

This padding would result in Marine officers doing clerical duty at Army Head-quarters as there were manifestly not enough bona fide billets to take care of all the Army officers on the staff as well as the Marine and naval officers.¹⁰

After considerable discussion with the Army officer responsible for the assignment of staff billets, General Smith managed to have the number of Marine officers on the Tenth Army staff reduced by nearly 30 percent.¹¹

A tactical concept based upon the directive stated in the ICEBERG joint staff study, and later incorporated in the TF 50 operation plan, required "early use of sufficient airdrome capacity in Okinawa, together with unloading facilities adequate to support its development and to maintain positive control of the air in the area." ¹² In a study of all landing beach areas in southern Okinawa, those beaches on the west coast which lay north and south of Hagushi were deemed to be best suited to sup-

port the ICEBERG landing. Admiral Turner's operation plan assumed that there would be bitter Japanese air reaction to the Okinawa invasion: that enemy submarines would be very active in the target area; that the Japanese surface fleet might possibly sortie out from its bases in Japan; and, that attempts might be made to reinforce the garrison on Okinawa. The first three assumptions proved correct; the fourth was not tested because, in accordance with the JCS directive ordering the invasion of Okinawa, Allied air and surface superiority had been gained prior to L-Day.

Based on Admiral Turner's plan, the Tenth Army staff drew up Plan Fox. which committed the assault forces to a landing on the west coast. Plan Fox also included the pre-L-Day capture of Keise Shima, since a study of this small island indicated the feasibility of its use as a fixed emplacement for artillery which would first augment the naval and air bombardment of the main objective before the landing, and afterwards provide support during the land This plan, approved by campaign. Buckner, was presented to Turner at the initial joint conference held at Pearl Harbor on 1 November 1944.

Following this presentation, Turner stated his views of the operation and outlined what would be the requirements of the Navy during the course of ICEBERG. He believed that, prior to the landings on Okinawa, the adjacent islands had to be neutralized. Once this had been done, the major landings on Okinawa would be more secure and the fleet could be replenished in a safe an-

¹⁰ Ibid., p. 25.

¹¹ A list of the names of Marine officers on the Tenth Army staff when ICEBERG forces landed on Okinawa is located in *Ibid.*, pp. 25-26.

¹² ComFifthFlt OPlan 1-45, Anx B, p. 2.

chorage without danger from enemy surface vessels or submarines.

Two provisions of Plan Fox particularly concerned the Fifth Fleet commander. Because of the suspected presence of Japanese mines and submarines immediately west of Okinawa, should the Hagushi beaches be used for the invasion, the landings here would perforce require the fleet to steam into a hazard-The second apprehension ous area. arose because 1 March had been scheduled as L-Day. He feared that unfavorable weather conditions, which generally prevailed in March, might possibly affect the conduct of the landings and unduly prolong the unloading of supplies on exposed beaches. Available meteorological data justified this concern, for from October to March the Ryukyus experienced strong northerly winds with a mean velocity of 17-19 miles-per-hour as well as frequent gales. A generally moderate wind, averaging 11 miles-per-hour, marked the beginning of the summer monsoon period and characterized the weather of Okinawa in April, which was a more suitable time for the invasion.¹³ In any case, Turner requested that the possibility of landings along the east coast be restudied. At the same time, he suggested that the value of a feint landing be determined and, if valid, should be incorporated in the plan finally adopted for ICEBERG.

After a lengthy discussion of the problems inherent in the proposed plan, the conferees concluded that a landing on the western beaches on 1 March was fraught with considerable risk. The alternatives were either a 30-day delay

of the operation or a landing on the southeast coast on the date originally scheduled for the assault. All other possible courses of action were re-examined. with the result that the Hagushi beaches were recommended again as the site for the landings. Final approval was withheld by Turner because he retained doubts as to the practicality of landing and supporting the proposed assault force of four divisions over the Hagushi beachhead. In spite of the objections of Admiral Turner, the Plan Fox estimate was distributed on 5 November. 14 When completed on 9 November, another detailed study upheld the original contention that Hagushi held the only beaches in southern Okinawa adequate to receive four divisions abreast and, subsequently, to handle sufficient logistical support for the operation.

In the face of these convincing arguments, Admiral Turner accepted the plan with the proviso that both Kerama Retto and Keise Shima were to be captured prior to the main landing. With minor exceptions, General Buckner concurred with these modifications, and the revised plan was forwarded to Turner on 11 November. The original target date of 1 March was changed twice within the next month, first to 15 March and finally to 1 April. The first change was made on 19 November in anticipation of bad weather at the target at the beginning of March. On 7 December, Admiral Nimitz advanced L-Day two more weeks when doubts arose as to whether the shipping assigned to General MacArthur's Lingayen Gulf opera-

¹³ HQUSAFPOA Study, sec XX, p. 1.

¹⁴ Smith, Personal Narrative, p. 13.

tions could be returned in time to permit its reemployment at Okinawa.¹⁵

Since the naval planning staff recommended a sustained seven- or eightbombardment of the assault beaches, the resulting expenditure of Navy supplies and ammunition would force the bombardment group to either withdraw from the area for resupply and refueling or to conduct these operations under dangerous conditions in the open sea offshore of the objective. Basically, it was this consideration that prompted Turner's insistence on the pre-L-Day capture of the entire Kerama group. At first, these islands appeared to be only worthy as targets for amphibious raids in which the raiding parties would retire after destroying enemy coastal artillery. Later plans for their capture grew out of Admiral Turner's proposal that, once taken, the Keramas provide a protected anchorage for the establishment of a small-boat pool and a seaplane base.

Because the Kerama assault was now to be a full-scale invasion instead of a raid, the assignment of a larger force was indicated and Major General Thomas E. Watson's 2d Marine Division was chosen initially. This unit, designated IIIAC Reserve, had been slated for early commitment in support of operations on Okinawa, and so the task of capturing the Keramas was given instead to the 77th Infantry Division while the Marine division was assigned tentatively to a feint landing off southeastern Okinawa.¹⁶

As the scope and importance of preliminary operations grew, the reserves which had been made available to General Buckner originally decreased in number, and it was found necessary to secure from CinCPOA release of the area reserve division (27th Infantry Division). This unit was then designated as the Tenth Army floating reserve and was replaced by the 81st Infantry Division which remained in New Caledonia under Admiral Nimitz' control.

The alternate plan for the operation, Plan Baker, was approved on 3 January 1945. It envisioned first the capture of

¹⁵ USAFMidPac G-5 Hist, pp. 183, 201. "The deferment of the target date to April 1 was most fortunate from the logistic angle. Under CinCPOA procedures, all maintenance supplies for Okinawa were to be shipped from the West Coast to the control point at Ulithi (3d and subsequent echelons were staged through Eniwetok) for call forward as required. Requisitions for these supplies had to be in the hands of West Coast supply agencies 60 days prior to sailing date of the shipment. Due to the sailing time required, requisitions for the first maintenance shipment to support a 1 March target date had to be on the West Coast by 20 November. With no firm tactical plan until after the conference with Admiral Turner on 9 November, and lacking a firm troop basis, the determination of supply requirements had to be based on very rough estimates. The 30-day delay in target date enabled supply agencies to make a more careful estimate of the supply requirements of the assault force. This delay also enabled critical supplies and augmentation personnel, required for the assault, to be shipped to mounting points of the divisions (some had to be shipped by air) prior to mounting date." BGen David H. Blakelock, USA ltr to CMC, dtd 3Oct54, hereafter Blakelock ltr.

¹⁰ Tenth Army AR, chap 3, pp. 11-12. The original concept of the operation anticipated that the 2d Marine Division would come out of army reserve, pass through the 1st Division, and take the Katchin Peninsula to the southeast of the latter's zone. 1st MarDiv SAR, chap III, OperAnx, p. 1.

Kerama Retto, followed by a sweep of the Eastern Islands by General Watson's Marines. Both of these actions were to be conducted prior to the assault of Okinawa itself. A mixed Marine and Army corps artillery group was to support both the XXIV and III Amphibious Corps assault of the east coast.

On L-Day, General Geiger's Marines would land between Chinen Point and Minatoga, secure the high ground behind the beaches, and, following the Army landing two days later, tie-in with XXIV Corps at Yonabaru. After effecting this juncture, both corps were to make a rapid advance across the island during which time the Marines were to take the airfield on Oroku Peninsula and the Army was to capture the unfinished field at Yonabaru. Included in the alternate plan were provisions for the capture of Ie Shima, feints against Chimu Wan on L plus 3 or 4, and, overall, the maintenance of flexibility of action in the commitment of Army reserves to either of the corps zones or for the protection of XXIV Corps' northern flank.

Although the principal advantages of Plan Baker were that the approach to the east coast of Okinawa was more direct and the weather here was vastly superior to that of the west coast, they were outweighed by the disadvantages. These included: (1) the difficulty of providing optimum naval gunfire support because of the interposition of the Eastern Islands and off-shore islets, (2) the paucity of good beaches, (3) the length of time it would take to uncover airfields, located, for the most part, on the west coast, and, (4) because of Plan Baker landing zone assignments, the possibility that Japanese forces might be able to concentrate considerable strength against IIIAC troops before they could even contact the XXIV Corps. General Smith was convinced at this time that "in the advent of bad weather on the west coast, landings would have been delayed rather than resort to the east coast landing as provided in the alternate plan." ¹⁷

General Geiger became involved in the planning for ICEBERG in November 1944, when he was directed to report to General Buckner for planning purposes. Upon receipt of this order, the IIIAC commander immediately reported by dispatch. Shortly thereafter, IIIAC headquarters received a copy of the tentative Plan Fox together with all available intelligence on the prospective target, and a request that Geiger prepare a tentative corps operation plan.

When the IIIAC plan was completed, and at the request of Buckner, Geiger, accompanied by his chief of staff, Colonel Merwin H. Silverthorn, 18 his G-2, Lieutenant Colonel Sidney S. Wade, his G-3, Colonel Walter A. Wachtler, his G-4, Colonel Francis B. Loomis, Jr., and other members of his staff, departed Guadalcanal for Pearl Harbor, arriving at Schofield Barracks on 9 December. After personally contacting their opposite numbers on the Tenth Army staff, the IIIAC staff officers prepared to present their plan to General Buckner.

Geiger planned to employ the 1st and 6th Marine Divisions in the assault, with General del Valle's division on the right or south flank. The choice of these

¹⁷ Smith, Personal Narrative, p. 30.

¹⁸ Silverthorn was promoted to the rank of brigadier general on 19 December while still in Hawaii.

divisions was logical since they were both located in the Solomons and there would be no problem in establishing The 2d Division, based on Saipan, would be the floating reserve of the army, according to the IIIAC plan. The question then arose regarding what steps would be taken if the Japanese were encountered in strength as IIIAC advanced eastward across Okinawa, for there was no doubt that an additional division would have to be inserted in the line before the east coast was reached. General Smith took this question up with the Tenth Army commander, who agreed that IIIAC would have first call on the 2d Marine Division.19

General Watson's division was scheduled to make the feint landings on the southeast coast of Okinawa on L-Day and L plus 1, and it was not contemplated that Geiger would need it before the third day of the operation. The IIIAC staff presented their plan orally to General Buckner on 19 December, when it was approved. According to General Smith, who was present on this occasion, Geiger's staff members "did a very creditable job. . . ." 20

SCHEME OF MANEUVER 21

Basically, the scheme of maneuver ashore was designed to attain early use

of the airfields so that land-based air supremacy over the target could be gained and held. An additional dividend derived from the capture of the airfields would be their use as staging bases for continuing mass air raids on both Japan and those areas within flying range of Okinawa under enemy control. As in the case of earlier amphibious landings in the Pacific, certain preliminary softening-up steps had to be taken before the main assault was launched.

Kerama Retto was to be seized by the 77th Infantry Division (Reinforced) on 26 March 1945, or six days before L-Day. Following the first day of operations in the Kerama Retto and beginning the night of the 26th, Marines of the FMF Amphibious Reconnaissance Battalion were to reconnoiter the reef islets of the island group. First they were to investigate Keise Shima for the presence of enemy troops, and in the following days and nights prior to L-Day, they were to land on Aware Shima, Mae Shima, and Kuro Shima. To support the landing on Okinawa, a field artillery group of XXIV Corps Artillery was to land and be emplaced on Keise Shima prior to L-Day. While these operations were underway, Okinawa would receive increased air and naval gunfire bombardment which mount in intensity until the first assault waves neared the beaches. At this time. the fire would lift from the beach area and continue inland.

The Army and Marine divisions were to land on the Hagushi beaches, General Geiger's corps on the left. The mouth of the Bishi Gawa marked the beginning of the corps boundary, which

¹⁹ Smith, Personal Narrative, p. 28.

²⁰ Ibid.

²¹ Unless otherwise noted the material in this section is derived from: Tenth Army TntvO-Plan 1-45; IIIAC OPlan 1-45, dtd 1Feb45, hereafter IIIAC OPlan 1-45; 1st MarDiv OPlan 1-45, ICEBERG, dtd 10Feb45, hereafter 1st MarDiv OPlan 1-45; 6th MarDiv OPlan 1-45, dtd 10Feb45, hereafter 6th MarDiv OPlan 1-45.

roughly followed the course of the river to a point just north of Kadena; here, the line headed almost due east to bisect the island. (See Map 4.)

Once landed north of Hagushi town, the Marine assault divisions were to move rapidly inland, coordinating their advance with that of XXIV Corps. On the Marine left flank was the 6th Division: the 22d Marines on the left and the 4th Marines, less its 2d Battalion in division reserve, on the right. The 29th Marines, the third infantry regiment of the 6th Division, was corps reserve and was to be ready to land on any of the beaches. It was also to be prepared to revert one battalion landing team to the 6th Division on order. General Shepherd's initial mission was the capture of Yontan airfield while protecting the northern flank of the Tenth Army.

General del Valle's division, landing to the right of the 6th, was to assist in the capture of Yontan by quickly seizing the high ground northeast of China. The attack was then to continue, with major emphasis placed on maintaining contact with General Hodge's corps and assisting his advance. The 1st Marine Division scheme of maneuver placed the 5th and 7th Marines in the assault, 7th on the left, and the 1st Marines in division reserve.

Adjoining the 1st Marine Division was to be the 7th Infantry Division, with one regiment in division reserve but under the operational control of XXIV Corps. The other Army assault division was to be 96th, which was to land with two regiments abreast and a third in corps reserve.

Artillery support for the Marines was to come from IIIAC Corps Artillery and those artillery units organic to the divisions. General Geiger's guns were to land on his order to support the attack and, once ashore, corps artillery would coordinate all supporting arms in the Marine sector. XXIV Corps Artillery, less the group on Keise Shima, would land on General Hodge's order and support the attack with long-range interdiction, counterbattery, and harassing fires.²²

Following the initial landing, operations were designed to isolate the Phase I objective, which consisted of that part of the island lying south of a general line drawn across the Ishikawa Isthmus, through Chimu, and including the Eastern Islands. In order to prevent enemy reinforcement from the north and to fulfill its assignment in Phase I, IIIAC was to gain control of the isthmus as swiftly as possible. To seal off the Japanese in the south, General Hodge's troops were to drive across the island, his right flank units holding a line that ran through Futema to Kuba Saki. Once the central portion of the island had been captured and secured, the direction of attack would be faced to the south and continued until all of the objectives of the first phase had been achieved.

Phase II, the seizure of northern Okinawa and the capture of Ie Shima, was to be executed with Tenth Army troops locally available when Buckner was satisfied that Phase I had been accomplished. The first major military objec-

 $^{^{22}}$ XXIV Corps FldOrd 45, dtd 8Feb45, pp. 4-8.

tive in the north was Motobu Peninsula, which was to be taken by means of simultaneously launched attacks from sea and land. Once the peninsula had been gained, a shore-to-shore assault would be made against Ie Shima. The end of Phase II would be signalled when the rest of northern Okinawa had been captured.

While higher echelon air planning for ICEBERG detailed both strategic and tactical missions, the Tenth Army was more immediately concerned with the latter. Carrier-based tactical aviation, aboard the TF 52 escort carrier group (TG 52.1, Rear Admiral Calvin T. Durgin), was to provide the invasion force with air support until General Mulcahy's squadrons were established ashore and could take over. At this time, TAF would also be responsible for overall air defense.

When this responsibility was assumed. TAF operations would be based on the following order of priority: (1) attainment of air superiority by annihilation of enemy aircraft in the air and on the ground, and destruction of enemy air installations; (2) interdiction and destruction of enemy troop and supply movements immediately within or heading towards the target area; and (3) execution of combined airground attacks on specific frontline objectives. The importance of the first priority lay in Tenth Army recognition of the vet-existing Japanese air strength and the threat it posed to the invasion force.

As soon as Air Defense Command fighter squadrons were established ashore on captured airfields, they were to begin fulfilling their assigned missions. From these fields, ADC was to provide air defense to ground units on the island and naval forces in its environs. Combat air patrols, close air support, and other related flight missions were considered the means by which the defense was to be maintained. Although it was a function of ADC. close air support is not normally a part of air defense; it is more closely associated with a ground offensive concept. Despite this fact, however, Okinawa's terrain and the nature of the Japanese defenses were to provide Marine aviators of the Air Defense Command with ample opportunities to display close air support techniques born of experience accumulated in earlier Pacific campaigns.

LOGISTIC SUPPORT PLANNING 23

Fortunately for those preparing ICE-BERG, much in the logistical plans for the cancelled Formosa operation could

²³ Unless otherwise noted the material in this section is derived from: ICEBERG Study; CTF 51 OPlan Al-45, dtd 16Feb45, hereafter CTF 51 OPlan A1-45; CTF 51 General Action Report, Capture of Okinawa Gunto, Phases I and II, 17Feb-17May45, dtd 25Jul45, hereafter CTF 51 AR; CinCPOA OPlan 14-44; Tenth Army TntvOPlan 1-45; Tenth Army AR; USAFMidPac G-5 Hist; IIIAC, AR, Ryukyus Operation, Phases I and II (Okinawa), dtd 1Jul45, hereafter IIIAC AR; Tactical Air Force, Tenth Army, OPlan 1-45, dtd 10Feb45, hereafter TAF OPLAN 1-45; TAF AR; IsCom OPlan No. 1, LEGUMINOUS [code name assigned to island of Okinawa], dtd hereafter IsComOPlan 1Feb45. IsCom, Okinawa, AR, 13Dec44-30Jun45, dtd 30Jun45, hereafter IsComAR; War Reports; 1st MarDiv SAR; 6th MarDiv SAR, Ph I & II.

be salvaged and adapted for the invasion of Okinawa with but few changes. Without competent logistics planning of the highest order, and utilization of a resupply and shipping support schedule designed to function with clockwork precision, the target date for the Okinawa operation could not have been met. This would have caused all related planned strategy to have been either nullified or advanced to a later date.

The logistics plan for Okinawa "was the most elaborate one of its kind developed during World War II, involving prearranged movement of both assault and cargo shipping over vast ocean distances." The plan required establishment of a 6,000-mile-long supply line, stretching across the Pacific, with 11 different ports-of-call, to support the mounting of 182,821 troops encumbered with some 746,850 measurement tons of cargo loaded into 434 assault transports and landing ships.

A great limitation imposed upon preinvasion logistical planning was the shortage of shipping and the delay in the return from the Philippines of the vessels which were to be used for Okinawa. Seeking a solution to lift and timetable problems was not the only concern of the Tenth Army logistics staff, "for the mere loading of more ships led only to congestion at the receiving end unless the development of unloading facilities kept pace." ²⁷

It had been decided that the Hagushi beaches were sufficiently large to handle the supply tonnage required by the assault echelon of two corps and their support troops; however, it was impossible to prophesy exactly how soon after the landings the beachhead would be secured and the advance continued inland, or how soon thereafter base development could begin and the supplies for this aspect of Phase I would be required and available. Nor was it possible to forecast the possibility that Phase II would be completed before the accomplishment of Phase I. Nonetheless, estimates of troop progress had to be made in order to prepare a logistics plan at all.

The main features of the ICEBERG logistics plan required an initial supply level to be taken to Okinawa by the assault troops who were mounted at such distantly scattered points as Leyte, Guadalcanal, Espiritu Santo, Banika, Pavuvu, Saipan, Eniwetok, Oahu, and the west coast of the United States. Upon completion of the assault phase of the landing, a staggered series of supply shipments would replenish the Tenth Army in accordance with a schedule established earlier. This timetable had been based on the estimated time required to conduct combat operations ashore and, in turn, on how quickly the beach and port capacity could be expanded.

²⁴ Robert W. Coakley and Richard M. Leighton, "Global Logistics and Strategy, 1943-1945—U. S. Army in World War II" (unpublished MS, OCMH), pt VI, "Shift to a One-Front War," chap XXIV, p. 26.

²⁵ Guadalcanal, Espiritu Santo, New Georgia, Makin, Kwajalein, Saipan, Ulithi, Manus, Milne Bay, Finschhafen, and Hollandia.

²⁶ Measurement ton is defined as a unit of carrying capacity of a ship, usually equal to 40 cubic feet; it is sometimes designated a freight ton.

²⁷ Coakley and Leighton, op. cit., pt V, "The War Against Japan, 1943-1944," chap XVIII, p. 3.

Beginning on 20 February 1945, ICE-BERG replenishments were to leave the west coast every 10 days for regulating points at Ulithi, Eniwetok, and Saipan, the first shipments to arrive at each place on L minus 5 (27 March). The supplies would remain at these points until they were called-up by General Buckner. It was planned to continue these automatic resupply shipments for a period of 210 days beyond L-Day. The Tenth Army was also to have emergency reserves located at Saipan, Tinian, and Guam.

The prediction of supply requirements depended upon completed tactical plans, a firm troop basis, and other necessary items of information which either were nonexistent or had not yet been made available to the logistics planners. Adding to the logistics dilemma was the factor of time, for it look 120 days for supplies to be requisitioned, procured, and shipped from the Pacific Coast of the United States to the objective.

To facilitate the preparation and shipment of resupply items in accordance with the scheduling of the various invasion echelons, Army commanders established a standard unit of supply, or "block requisitions," tailored specifically to the organization of each of the support and assault elements. The composition of the individual block requisition was determined by estimating the logistic support required by a particular unit for a given number of days regardless of the combat situation.

In contrast to this approach, Marine supply agencies, drawing on their experience, felt that the combat situation as envisioned in the planning stages should govern the nature of the supplies requisitioned, and the number, types, and frequency of shipments. Tenth Army considered the Marine system to be more flexible than the Army's because the requisitioning agencies were better able to make the several automatic resupply shipments conform to their view of how the campaign would progress.

Each service was responsible for initial support of its own elements in the Okinawa task force, with the exception of troops mounting in the South and Southwest Pacific. Area commanders there would be charged with logistical support of units assigned to ICEBERG. After the landing had been accomplished, and when directed by Admiral Turner, Island Command would take over as the Tenth Army central support agency charged with funneling supplies to all of the assault forces.

Early in January ²⁸ it became obvious that ICEBERG had been allocated insufficient shipping to accomplish the tactical mission, to support base development, and to lift to the target those air units which were to be committed early in the campaign. An inadequate transport quota for engineer units, whose services would be needed in the

²⁸ Actually, questions regarding the allocation of shipping had appeared earlier, for on 24 November 1944, Colonel Francis B. Loomis, Jr., the G-4 of IIIAC, reported in at the Tenth Army headquarters for a short tour of temporary duty. General Geiger apparently was concerned about the shipping problem and believed it necessary to have a G-4 representative with the army. Smith, *Personal Narrative*, p. 9.

early development of airfields, roads, and waterfront facilities, was improved slightly by scheduling the immediate return of assault LSTs to Saipan after the initial landings to shuttle eight naval construction battalions (Seabees) to the target. In the same manner, other LSTs would be sent to Leyte to pick up any XXIV Corps equipment not carried in assault shipping.²⁹

Of the overall inadequate shipping situation and its effect on the combat divisions, the former G-4 of the Tenth Army recalled that, if needed, ICE-BERG was to get all shipping available in the Pacific, because:

the amount of assault shipping assigned for the operation was far below that required to properly lift the assault elements of the Tenth Army. This resulted in [the Tenth Army being given] authority to modify Combat Loading Doctrine so that the most essential equipment and supplies could accompany the assault echelon. Additional items that should have been in the assault echelon were loaded in a subsequent shipping echelon.³⁰

The overall assault lift was augmented by other means also. Vessels to be used for the Luzon and Iwo Jima landings were made available later for Okinawa through adherence to a stringently monitored and thoroughly regulated shipping schedule. Additional space for Tenth Army troops was gained by reducing the tonnage requirements of IIIAC, substantially at the expense of the 2d Marine Division. It was rea-

soned that since the division was not going to be committed immediately, it could acquire whatever additional shipping it needed within a short time following the initial assault. Further lift capacity was gained by loading landing ships to their rated limits, by the addition to the invasion flotilla of newly constructed attack transports (APAs) with greater cargo-carrying characteristics, and by an increased allocation of landing ships, tank, (LSTs) and landing ships, medium (LSMs).

The shipping allocation for the garrison forces was governed by the estimated capacity of Okinawan beach and port unloading facilities. Past experience, however, resolved the size of the lift necessary to transport an assault echelon of three reinforced Marine divisions, three reinforced Army divisions, a Marine amphibious corps headquarters and corps troops, and an Army corps headquarters and corps troops. Thus, the required assault tonnage was a firm figure from the beginning and was deducted from that allotted to the ICEBERG forces overall. The remainder was assigned as the lift for Tenth Army support troops, which included air, naval, and airfield construction units.

After the Marianas and Palau operations, it was found that one transport group (12 APAs and 3 cargo ships, attack (AKAs)), made up of three transport divisions, had sufficient lift capacity for a combat-loaded reinforced infantry division. For the ICEBERG lift, however, a new shipping echelon, the transport squadron (transron) was formed to carry a proportionate share of assault forces, corps troops, and ele-

²⁹ Blakelock ltr.

³⁰ BGen David H. Blakelock, USA, ltr to Asst G-3, HQMC, dtd 6Nov65, hereafter Blakelock ltr 1965.

ments from corps and army headquarters. The transron was nothing but the old transport group augmented by three APAs and three AKAs.

Each transron was to be accompanied by one APH, which was a troop transport specially rigged as a hospital and equipped to treat casualties and then evacuate them from the battle zone.³¹ There were to be six hospital ships (AHs) assigned to ICEBERG; one was to be on station L minus 5 with the Kerama Retto invasion group, three were assigned to the main attack forces and were to arrive off Hagushi on L plus 1, while the other two were scheduled to reach Okinawa three days later.

Improved casualty evacuation was planned for this invasion by assigning four hospital landing ships (LST(H)s) to each of the two naval attack forces in the major assault. Assigned to each vessel was a naval medical officer who functioned as an evacuation control officer and, as such, was responsible for screening the wounded as they arrived, giving treatment and classifying them with reference to their estimated recovery time, and transferring the casualties in accordance with the provisions of a system related to their recovery classification. Accordingly, hospital ships would evacuate those men wounded seriously enough to require hospitalization for two months or more. Casualties requiring treatment for a minimum of two and a maximum of eight weeks would be evacuated in APHs during the initial assault phase and, after that, would receive further treatment in hospitals established on Okinawa. Those men who could be returned to duty within two weeks after being wounded would be treated and held in the hospital transports or landing ships until they had fully recovered or until the land-based hospitals had been established.

The LST(H)s were to remain on station until released by Admiral Turner, at which time the medical officers aboard would land and assign casualties directly to the ships from aid stations set up on the beaches. When General Buckner assumed command ashore, he would become responsible for the establishment and administration of medical services on the island, and for air evacuation of casualties, when airfields became operational.

The equipment and supplies to be taken to Okinawa by the corps and the divisions had been specifically designated by Tenth Army order. After cargo space in assigned shipping had been allocated to this material, any other available space would be filled by additional items which the corps and division commanders had decided the troops could carry. Logistical planning on the division level was influenced by the supposition that the beaches would be heavily defended and that the inland advance stubbornly resisted. As a result, only "hot cargo," predetermined blocks of high-priority supplies, was to be landed on L-Day. Included in a block of cargo

³¹ The APH should not be confused with the better-known hospital ship (AH), which is unarmed and protected only by international recognition of the provisions of the Geneva Convention.

were one CinCPOA unit of fire ³² for all weapons and rations and water for one day. Moreover, all organic division motor transport would be taken to the target in available shipping space because the prospect of prolonged operations over a relatively large land mass envisioned wide-spread use of vehicles.³³

To assist in Marine logistical planning and preparations, Fleet Marine Force, Pacific, established the 2d Field Service Command on Guadalcanal. Here relatively close liaison could be maintained with Marine ICEBERG elements mounting from the Solomons. This service command was empowered to coordinate the efforts of the supply agencies of both the 1st and 6th Marine Divisions and to deal with Army and Navy sources of supply directly. In the same manner, the Marianas-based 1st Field Service Command assisted the 2d Marine Division. Re-equipment of General del Valle's division on Pavuvu was relatively simple since its primary supply source, the 4th Base Depot, under the 2d Field Service Command, was on the other major island in the Russells, Banika. General Shepherd's division experienced some difficulties, however, because its supply source was a transfer rather than a stocking agency and had to obtain its requisitioned items from the 4th Base Depot. As a result of the cumbersome and time-consuming administrative procedures involved in processing requisitions through the several echelons in the area, the 6th Division experienced many delays in the delivery of much of its needed equipment and supplies.34 Both assault divisions, however, embarked for the target with but few shortages, none of which affected combat readiness and efficiency.

By the time that the TAF logistics section had been activated, AirFMFPac had already issued warning orders and was in the process of preparing subordinate units for the impending campaign. The basis for logistic support of Marine aviation units was different, in certain ways, from that of Marine ground elements. While items peculiar to the Marine Corps were drawn by both ground and air units from the same sources, all technical aviation materiel was received through Navy supply channels or, in some cases, from the Army. Since this was the case, the TAF logistics staff established liaison with representatives of Commander, Aircraft, Pacific Fleet (ComAirPac), the agency responsible for fulfilling the fuel and installation requirements at the Okinawa air fields the TAF units were to occupy. The supply section of Commander, Naval Air Bases, Okinawa (ComNABS) was made

³² CinCPOA Unit of Fire Table, dtd 6Dec44, included in *Tenth Army TntvOPlan 1-45*, Anx 13, App B, was based on the successful criteria established by use during the Central Pacific landings. Allocation of ammunition for various ordnance was, for example: 100 rounds for each M-1; 1,500 rounds for .30 caliber and 600 rounds for .50 caliber machine guns; 275 rounds for 60mm and 81mm mortars; 250 rounds for 105mm howitzers; 150 rounds for 155mm howitzers.

^{33 1}st MarDiv SAR, pp. 1-2.

³⁴ 6th MarDiv SAR, Okinawa Op, Ph III, dtd 30Jun45, pp. 5-6, hereafter 6th MarDiv SAR, Ph III, and including the SARs of the following units: 4th, 15th, 22d, and 29th Marines, hereafter (unit) SAR, Ph III.

the ComAirPac type command logistics representative for these matters.

All other supply requirements were to be handled by the supply section of the Navy's Pacific service command. Liaison was also established with Army Air Forces logistics representatives to determine the nature and extent of support required by Army elements in General Mulcahy's command. Arrangements were then made to obtain special combat clothing and equipment for the AAF personnel to be assigned to TAF. Based upon the latter's recommendations, automatic resupply shipments for the Army squadrons were adjusted to coincide with the schedule established for the Marines.

The organization and general administration of the supply system on Okinawa was to be an Island Command function, in which it would receive and distribute Tenth Army supplies. The Marine groups in TAF, however, would support their own squadrons and would draw Marine Corps supplies from the 2d Wing or other designated Marine sources. Air base commanders would provide aviation fuel and lubricants to squadrons operating from their strips; all technical aviation supplies were to be requisitioned through ComNABS, Okinawa.

Service units organic to the AAF fighter and bombardment groups would support the flying squadrons of each. All supplies other than the technical items peculiar to AAF planes would be requisitioned from sources designated by the Island Commander. Until an Air Service Command Depot was established on Okinawa, the one at Guam would supply the remainder.

BASE DEVELOPMENT AND MILITARY GOVERNMENT PLANNING 35

A second logistic mission given to ICEBERG, separate yet related to the assault effort, was the immediate development of Okinawa as an advanced air and fleet base. In order to support all of the aircraft assigned to the invasion, eight airfields and one seaplane base were to be built almost immediately and during the later phases of the operation this number would be increased. Also, two ports were to be developed one, Nakagusuku Wan, by the Navy and the other, Naha harbor, by the Army. Since Okinawa was to serve merely as a staging base for final operations against Japan, it was not contemplated that the installations on the island were to be of permanent construction. Ie Shima was included in the base development program as the island was to hold four airfields and to garrison ground and antiaircraft artillery defense troops.

Base development would proceed right on the heels of the assault troops as two of Okinawa's airfields were to be seized, improved, and made operational by L plus 5, while two more fields were to be available by L plus 20. The preparation of Okinawa as a mounting and staging point was to be undertaken concurrently. First priority was given the early development and activation of airfields; next in order of importance was the construction of bulk fuel storage facilities; and the third most important mat-

³⁵ Unless otherwise noted the material in this section is derived from: ICEBERG Study; USAFMidPac G-5 Hist; War Reports; Tenth Army AR; IsCom OPlan No. 1; IsCom AR.

ter was the development of waterfront installations. Reflecting the urgency of these tasks, every effort was made to schedule the shipments of supplies required to support base improvement so that they would arrive at the island when they were needed. Accordingly, garrison troops and the materials which they were to employ were to arrive in 17 successive echelons. The timing of their arrival was governed not only by the preplanned work schedule but also by the projected unloading capacity of the captured beaches.

To establish this schedule, a series of echelonment conferences were held between the staffs of the Tenth Army and the different type commanders who were furnishing troops for the operation. In any large amphibious operation, it is neither possible nor feasible, because of shipping limitations, to transport to the target in the assault convoy both those troops required to undertake the campaign to its end and the troops, equipment, and supplies required to develop the captured base. Even if all required shipping had been made available for an operation of the size of Okinawa, it would have been patently undesirable to schedule the simultaneous arrival at the target of both assault and garrison troops. Until the assault forces had landed, unloaded their shipping, and gained enough room on the beaches for the landing of the garrison elements and equipment, the shipping in which garrison troops were embarked would have had to lie off Okinawa, where it would have been vulnerable to enemy submarines and aircraft. For these reasons, it was imperative that echelonment plans covering the movement of thousands of

assault, service, and construction troops had to be precise.

In addition to its other functions, Island Command was also to establish a military government on Okinawa. Since this was to be the first Pacific operation in which large numbers of enemy civilians would be encountered by combat troops, it was expected that the island would serve as a valuable testing ground of civil affairs and military government procedures which would be applied later when Japan itself was occupied.

In 1943, the JCS gave the Navy basic responsibility for establishing military government on certain outlying islands of the Japanese Empire, once they had been captured. Included in this group were the Ryukyus. Because the Tenth Army would be in overall control of the Okinawa land campaign. Admiral Nimitz believed that General Buckner should be responsible for military government on the island. Accordingly, once the War Department concurred in this transfer of authority, CinCPOA was able to get the 1943 JCS order reversed.

Because of its European commitments, the Army was unable to furnish all of the civil affairs personnel needed to round out the entire Tenth Army military government component. Therefore, the Navy supplied Brigadier General William E. Crist's command with naval officer and enlisted personnel so that Military Government would have well-balanced teams.

Direct naval participation in military government planning for Okinawa began in July 1944, when work was begun in New York City by the research staff of the Chief of Naval Operations' military government section. The pooled

efforts of the staff resulted in the *Civil Affairs Handbook for the Ryukyu Islands*, a publication which proved to be of inestimable value to Tenth Army civil affairs administrators during both the ICEBERG planning phase and the rehabilitation period after Okinawa had been secured.³⁶

The ICEBERG joint staff study originally anticipated that, within the Okinawan population to come under Tenth Army control, a small element would be "antipathetic" and would have to be "placed under detainment pending screening and probable internment." No figures were available to determine how many mainland Japanese civilians on Okinawa might possibly be captured, but preparations had to be made for the construction of an internment camp whose facilities were flexible enough to provide for upwards of 10,000 island natives and Japanese civilian internees. It was expected that by L plus 40 this number would skyrocket to an approximate total of 306,000 captured civilians. whose food, clothing, and housing would have to come from captured stocks of salvagable material, since there was no room aboard assault ships for supplies of this nature. By the time ICEBERG had reached the garrison phase, 12 military government camps were to be each unit staffed operation. and equipped to handle 2,500-10,000 civilians.

Assigned to General Crist's jointly staffed military government section were such varied Army and Navy units as a military police battalion, a truck company, 20 Navy dispensaries, and 6 Navy hospital units. In addition to these and some purely administrative elements, 350 officer and 890 enlisted civil affairs personnel were organized into four types of teams, each of which had been tailored for specific functions. One of the teams was assigned to each of the assault divisions and, after landing, was to conduct preliminary reconnaissance missions relating to military government as the attack advanced. Teams in another group, attached to the two corps and all divisions also, were to take charge of civil affairs behind the front lines as civilians were encountered by the combat forces. A third type of team was made up of refugee camp administrators, while in the fourth category there were six teams, each of which was to take charge of one of the six military government districts into which Okinawa was to be divided.

The Chief Military Government Officer was to be directly subordinate to the Island Commander and would function as his deputy. The importance of this close relationship and the emphasis placed on intensive civil affairs planning was justified later during the campaign, when, by 30 April, there were approximately 125,000 civilians under military government jurisdiction on Okinawa. This figure climbed steadily following this date, reached 147,829 by 31 May, 172,670 by 15 June, and totaled 261,115 on 30 June.³⁷

³⁶ Deputy Commander for MilGovt ltr to ComNOB, Okinawa, and Chief MilGovt Officer, Ryukyus, dtd 1Jul45, Subj: Rpt of MilGovt Activities for Period from 1Apr45 to 1Jul46, hereafter MilGovt AR.

³⁷ Tenth Army AR, chap 11, sec XXVII, p. 4.

INTELLIGENCE PLANNING 38

In October 1944, the statement that "information as to enemy defensive installations on Okinawa Jima meager," 39 was indisputable. Despite the early lack of information concerning the island, the various intelligence gathering and processing agencies in the Pacific, as well as those in the United States, began to sift through available material and soon were able to clarify the enemy situation for ICEBERG forces. In keeping with the established principle of coordinated planning, the corporate activities of all intelligence agencies in the various Pacific commands quickly resulted in the production of urgently needed basic intelligence.

Currently valid military information of the Japanese situation was difficult to obtain because of the location of Okinawa within the Empire's well-protected, strategic, inner defense line. For the most part, captured documents, interrogations of prisoners as well as of former island inhabitants, and old Japanese publications provided the basis for the intelligence estimates initially issued. In addition, the Navy was able to make use of both captured and previously available hydrographic charts

for navigational studies of the waters surrounding Okinawa.

For a terrain study, a determination of the location and nature of enemy defenses, and an estimate of enemy strength, most of the data at hand was inadequate and an aerial photographic mission over the target had to be laid on. In conjunction with other information of the enemy received right up to L-Day, the thorough interpretation and evaluation of these photographs enabled Tenth Army to issue detailed intelligence studies which contained an accurate estimate of the Japanese situation.

Aerial photos were required also for use in the production of a map of the target. It was difficult to obtain adequate photographic coverage at first because of the distance of Okinawa from the closest Allied air base, some 1,200 nautical miles. This factor limited the conduct of such missions to either carrier aircraft, whose ships could carry them close to the target, or B-29s. Other obstacles to the amassing of a complete intelligence picture of Okinawa were the notoriously poor weather over the target, the vastness of the land mass to be photographed, and the schedule of carrier strikes against the target-few of which were timed to coincide with immediate Tenth Army intelligence requirements.

On 29 September 1944, the first ICE-BERG photographic mission was flown by B-29s. While they covered all of Okinawa, and the outlying islands to a degree, the results of this flight were

³⁸ Unless otherwise noted, the material in this section is derived from: ICEBERG Study; CTF 51 OPlan A1-45; CTF 51 AR; Tenth Army TntvOPlan 1-45; Tenth Army AR; IIIAC OPlan 1-45; IIIAC AR; 1st MarDiv OPlan 1-45; 1st MarDiv SAR; 6th MarDiv SAR, Ph I & II.

³⁰ ICEBERG Study, App A (Enemy Strength and Capabilities), p. 19.

⁴⁰ Admiral Turner's intelligence staff discovered the existence in the United States of an American civilian who, having spent many years in Japan and Okinawa, was able to

divulge much valuable information. "He worked with this section and later worked with both the Army and the Navy at the objective." CTF 51 AR, pt V, sec A, p. 1.

limited by clouds which obscured about half of the area photographed, mainly the northern portion of the major island. Because of this inadequate photo coverage, the first map produced and distributed had many blank portions in which there was little or no topographic detailing. Modifications of this first map were made later in the campaign, when captured Japanese maps provided more thorough contouring information.

During the first fast-carrier strikes on Okinawa Gunto of 10 October 1944, large scale vertical and oblique aerial photographs were acquired, giving 90 percent coverage of the area. From 29 September 1944 to 28 March 1945, a total of 224 photo-reconnaissance sorties were flown over the target. Information gained from these photographs was collated and analyzed, and the resultant intelligence summaries were distributed to Tenth Army units.

In the week preceding L-Day, escort carrier-based photographic aircraft flew daily missions over the island. Careful interpretation of the photos thus obtained permitted bomb damage assessments and, at the same time, comparison of these photos with ones taken earlier enabled the interpreters to locate many enemy installations previously concealed by effective camouflage. From a close study of successive sorties, it was possible to determine each displacement of the enemy's defensive positions, to hazard guesses of his relative strength, and to compile a preliminary target information list for distribution to artillery units.41

After L-Day and while the fighting was still in progress, the island was completely rephotographed, the results of which enabled a more accurate map to be printed and distributed.⁴² A scale of 1:25,000 was used for the basic map originally issued from which maps of the initial zones of action, scaled at 1:10,000, were produced for the use of the lower echelon assault units. At the same time, smaller scale maps were reproduced for use as road maps in traffic control planning.

The Tenth Army made rubber relief maps on a scale of 1:10,000, which were issued to General Geiger's troops in sufficient quantity to permit distribution down to and including assault battalions. The mapping sections of IIIAC, and the 1st and 6th Marine Divisions worked together to produce plastic terrain models of the corps zone of action. Made to a scale of 1:5,000 and constructed with a 2:1 vertical exaggeration, these models facilitated the briefing of commanders and their troops for the prospective operation. Wholesale distribution of these relief models was made soon after the troops embarked for the target, at which time some 600 copies of a 1:5,000 map of the landing beaches, specially prepared by the 1st

⁴¹ IIIAC Artillery Action Report, Phase I, Nansei Shoto, 1Apr-30Jun45, dtd 25Jul45, p. 7, hereafter IIIAC Arty AR.

⁴² "... the absence of an adequate one over twenty five thousand map during the planning phase, and even during the early phases of the operation, served greatly in influencing everything the landing force did. It was often a critical impediment. As a matter of fact, the area in which the 6th Division operated as early as L-plus 4 had large blank segments on the map." CMC [Gen. Lemuel C. Shepherd, Jr.] Memo to G-3, dtd 18Jan55, hereafter Shepherd memo I.

Marine Division, were issued to its assault units.

To supplement aerial photographs. the USS Swordfish, a specially equipped submarine, was dispatched to Okinawa from Pearl Harbor on 22 December 1944 with the mission of photographing Okinawa's beaches and Japanese defensive installations on the island coasts. After making her last known radio transmission on 3 January 1945, the submarine was never heard from again and was reported missing. As a result, no beach photographs were taken before L-Day for, as succinctly stated in the TF 51 AR, "no information from submarine reconnaissance was available." 43

In October 1944, enemy strength on Okinawa was set at 48,600. It was estimated that two well-trained and experienced infantry divisions, and a tank regiment, comprised the major defense force on the island. At this time, it was recognized that an additional threat to the landings was posed by the size of the civilian population located in southern Okinawa. This manpower potential of more than 300,000 individuals would swell the enemy strength figure if they were used to form a home guard or militia, or to conduct guerrilla activities. In January 1945, the Tenth Army estimate assumed that the Japanese reinforcement capability could increase the regular force figure to 66,000 by L-Day, at which time enemy defense forces on Okinawa would be two and a half infantry divisions. If the enemy exerted his maximum reinforcement capability, he could then oppose the landing with four infantry divisions constituting the principal combat elements of the defense. Total Japanese strength would then be 87,000 men.

All possible Japanese courses of action were considered, and troop dispositions for each course were analyzed in light of what was known of current Japanese tactical doctrine and its evolution to date. All indications pointed to the fact that the enemy would most likely organize the southern third of Okinawa for a defense in depth while the bulk of his troops were withheld as a mobile reserve. This course of action would present a potentially more dangerous situation to the landing force than would the more commonly experienced alternative of a determined defense of the beaches.

An interpretation of aerial photographs in February revealed that the enemy force on Okinawa comprised two infantry divisions and an independent mixed brigade, service and support troop reinforcements for the infantry, all totaling an estimated 56,000-58,000 men. It also appeared that, while the far northern sector was defended by a single battalion only, the main force was disposed in the south in the projected XXIV Corps area. In the III Amphibious Corps zone of action, it was estimated that two infantry regiments defended. Conceivably, these six or seven thousand men could be reinforced by local auxiliaries.

While the small garrison in the north was given the capability of mounting counterattacks against the invader left flank, it was expected that the most

⁴³ Theodore Roscoe, United States Submarine Operations in World War II (Annapolis: United States Naval Institute, 1949), pp. 446-447; CTF 51 AR, pt V, sec A, p. 1.

violent enemy reaction would come from the heavily defended south, on the XXIV Corps' right flank, where the Japanese mobile reserve would be maintained in considerable strength. It was anticipated that, as soon as the Japanese had appraised the landing force's dispositions, a counteroffensive in force would be mounted by the enemy reserve.

The estimate of Japanese strength was again revised in mid-February, this time downwards to 37,500–39,500, when information was received that a full division had been withdrawn from Okinawa. In view of this reduction, and supplemented by indications that the enemy was concentrating in the Nakagusuku Bay area, it was presumed that the two Marine divisions would be opposed in their zones by no more than one infantry regiment deployed in position, and that the total number of Japanese troops in the overall sector would be more than 10,000.

This numbers guessing game continued when, a month later, the estimate of Japanese defense forces was revised upwards to 64,000. It appeared that the enemy had been able to reinforce the garrison with an understrength infantry division as well as with some miscellaneous units of unknown origin, in all about 20,000 men. It was believed that an additional force of 4,000-6,000 men had arrived in March, having been lifted by shipping which successfully evaded the Allied blockade. The Tenth Army assumed that, if the March enemy reinforcements were the advance elements of another division, it was reasonable to assume further that by 1 April the landing force would be opposed by at least 75,000 men. In the week preceding L-Day, while the assault elements sortied for the target, still another estimate of enemy strength in the IIIAC zone was issued. In this supplementary revision, it was stated that the principal Japanese opposition now would come from two reinforced infantry regiments with a strength of 16,000 men.

Air and naval capabilities assigned to the Japanese remained relatively unchanged all during the planning phases of ICEBERG. At all times it was expected that the enemy would be capable of mounting heavy and repeated air attacks against invasion shipping. It was expected that this vigorous air effort would include continued employment and intensification of the suicide bombing tactics which first had appeared during the invasion of Leyte in October 1944. The Japanese were credited with an air strength of approximately 3,000 planes which were based within range and capable of blunting the Okinawa landing. Along with this air capability, the enemy was believed able to mount an airborne counterattack, for "as air action is practically the only assistance he can give the Okinawa garrison from outside [the island], he may expend considerable aircraft and endeavor to land several thousand troops within our beachhead." 44

It was known that the Japanese had suicide motor torpedo boat units at Okinawa and it was assumed that midget submarines were based there also. Added to the possible tactical employment of these suicide organizations was the potential use of suicide swimmers

[&]quot;Tenth Army TntvOPlan 1-45, anx 3, sec V, p. 14.

whose mission was also disruption of the invasion fleet at anchor off the objective. Although the Japanese Navy was a mere shadow of its former self, it still retained operational forces strong enough to pose a threat to the landing's success. For that reason, it was deemed necessary to maintain a strong surface cover at the objective.

While the southern part of Okinawa was ideally suited for the tactical use of tanks, the enemy was not given an armored capability. This was because the relation of estimated tank strength to the total estimated garrison strength was too low, and it was not felt that this support arm would offer any great opposition.

Three months after Admiral Nimitz had received the JCS directive for Okinawa's invasion. General Buckner issued the initial operation order setting the ICEBERG juggernaut's wheels into motion. During the course of this planning period, each Tenth Army general and special staff section prepared that portion of the operation order for which it was responsible while maintaining liaison with the subordinate units which were preparing to put words into action. Although most of the ICEBERG assault, support, and garrison forces did not issue their own operation orders until January 1945, warning orders had already alerted them to the impending invasion.

Assault Preparations

TRAINING AND REHEARSALS 1

The Pacific-wide dispersion of troops and shipping assigned to ICEBERG prevented the Tenth Army from conducting either training or rehearsals as a cohesive unit. Because of the vast distances separating General Buckner and his corps and division commanders, the latter were invested with the responsibility for training their respective organizations along the lines of Tenth Army directives. With these orders as a guide, all Marine units committed to the operation were trained under the supervision of FMFPac.

Assault preparations of ICEBERG Army divisions were hindered by the limited time available for their rehabilitation, reorganization, and training. This was especially true in the case of XXIV Corps units already in combat in the Philippines. Many of the garrison and service units which were to be attached to the various assault forces were also handicapped by the time factor because they, too, were either fighting or heavily committed in support of operations in the Philippines. In order that Tenth Army staff planners could better evaluate the combat readiness of all organizations within the command. each of General Buckner's commanders submitted a monthly training status report to ICEBERG headquarters on Oahu.² Since the reports lacked what an inspection at first-hand could provide, Buckner and some of his principal staff officers made a series of flying trips to each of the corps and divisions. These personal visits at the end of January 1945 "did much to weld the far-flung

¹ Unless otherwise noted, the material in this section is derived from: CTF 51 AR; Tenth Army AR; TAF AR; XXIV Corps AR, Ryukyus, 1Apr-30Jun45, n.d., hereafter XXIV Corps AR; IIIAC AR; IIIAC Arty AR; IsCom AR; MilGovt AR; 1st MarDiv SAR; 2d MarDiv AR, Phase I, Nansei Shoto, dtd 15Apr45, hereafter 2d MarDiv AR; 6th MarDiv SAR, Ph I & II; 7th InfDiv OpRpt, Ryukyus Campaign, dtd 30Jul45, hereafter 7th InfDiv OpRpt; 27th InfDiv OpRpt, Phase I, Nansei Shoto, 1 Jan-30Jun45, dtd 19Jul45, hereafter 27th InfDiv OpRpt; 77th InfDiv OpRpt, Phase I (in 3 parts-Kerama Retto, Keise Shima; Ie Shima; Okinawa), n.d., hereafter 77th InfDiv OpRpt and appropriate part; 96th InfDiv AR, Ryukyus Campaign, dtd 28Jul45, hereafter 96th InfDiv AR.

² The voluminous training status reports were in reality check-off lists for newly formed divisions. When the Marine Deputy Chief of Staff of the Tenth Army learned that the IIIAC assault divisions, whose troops had recently been in combat and were in an advanced state of training, had to submit these reports, he pointed out that preparation "of these reports merely harassed the divisions and served no useful purpose." Once General Buckner "saw the training being engaged in by the 1st and 6th Marine Divisions . . . the word was passed to [Brigadier General] Silverthorn to forget about the submission of the Status Reports." Smith, Personal Narrative, p. 43.

units of the Tenth Army into a unified whole." 3

One determinant forcing the postponement of the Formosa-South China invasion in favor of the Okinawa assault had been the shortage of service and support troops, a shortage that still existed when the Tenth Army began its final training and rehearsal phases.4 Many of these specialist units were slated to reinforce corps and divisions for the assault and then to augment Island Command during the initial base development. Because they were too deeply involved otherwise, often with primary missions related to the buildup for the operation, the support troops could not train with the assault units they were to reinforce. The time borrowed for training would seriously disrupt the mounting and staging efforts

for ICEBERG. Nevertheless, support unit commanders carried out adequate individual weapons' qualification and physical conditioning programs which met Tenth Army training requirements. Although they were released to General Buckner's control only a few days before mounting for the target, a number of garrison organizations were able to conduct limited training with the combat outfit to which they were attached.

The major assault components of the Tenth Army were battle-experienced for the most part, but they needed to undertake an intensive training schedule in order to bring veterans and newly absorbed replacements alike to peak combat efficiency. To accomplish this task, Army and Marine Corps units in the South Pacific, and the 2d Marine Division on Saipan, conducted extensive programs which fulfilled the training requirements stipulated by General Buckner's directives. General Hodge's XXIV Corps, however, was engaged in operations on Leyte, and his divisions were not released to Tenth Army by General MacArthur until 10 February 1945, just two months before L-Day.

After the extended period of bitter fighting in the Philippines, however, the combat units slated for ICEBERG were understrength. General Hodge's problems were further aggravated when his infantry divisions were required to fur-

³ Blakelock ltr. Of Buckner's visit to his Marine units in the Solomons, General Geiger wrote: "General Buckner and five of his staff spent about three days with us the latter part of January. You know how difficult it is to make a very favorable impression in the mud down here, especially in cleanliness of equipment; but I believe he and his staff were satisfied with what they saw. They spent a day with each division observing training. We took them over to the 1st Division in a PBY-5A." MajGen Roy S. Geiger ltr to LtGen Alexander A. Vandegrift, dtd 2Feb45 (Vandegrift Personal Correspondence File, HistBr, HQMC).

^{&#}x27;General Oliver P. Smith recalled that in order to obtain at least a minimum of additional service troops, the Tenth Army "had to comb the entire Pacific Ocean Area and resort to considerable improvisation. For example, a veteran tank battalion was broken up to make Quartermaster Truck Companies. I happened to talk to the battalion commander of this tank battalion, who was heartbroken over the matter. . . ." Smith, Personal Narrative, p. 12.

⁵ In 1944 when the JCS approved the recommended invasion of Leyte, the XXIV Corps was fully combat loaded, already at sea, and en route for the invasion of Yap. As a result of the decision to land at Leyte, the Yap landing was cancelled and the XXIV Corps was reassigned to General MacArthur, who ordered it to invade Leyte on 20 October 1944.

ASSAULT PREPARATIONS 85

nish the Leyte Base Command 6 with large working parties as soon as the troops returned from mopping-up operations at the front. The servicing, crating, and loading of organic division equipment siphoned off the services of other infantrymen as well as making it impossible to impose a major training program on any of the divisions. Finally, as one command reported, the "deterioration of the physical and mental condition of combat personnel after 110 days of continuous contact with the enemy made it plain that rigorous field training in the wet and muddy terrain would prove more detrimental than beneficial." 7

Besides undertaking the many other incidental duties preparatory to mounting for Okinawa from Leyte, some Army units had to construct their own camps and make their own billeting arrangements as soon as they arrived in the rear area from the front lines. What little time was available to the Southern Landing Force before L-Day divided between training in small-unit tactics and practice for breaching and scaling operations, in anticipation of the conditions to be found at Okinawa beaches. Because of the large influx of raw replacements into the divisions, great emphasis was placed on developing the teamwork of riflemen and their supporting weapons.

Of the three divisions in XXIV Corps, the 96th was the most fortunate in that

some of its new troops arrived during mopping-up stages on Leyte. At that time, the replacements were given an opportunity to take an "active part in combat and reconnaissance patrols, gaining valuable battle indoctrination through physical contact and skirmishes with small isolated groups of Japanese." 8

According to the Tenth Army Marine Deputy Chief of Staff, General Smith:

The conditions of the Army divisions on Leyte gave General Buckner considerable concern. This was not the fault of the divisions; they were excellent divisions. However, they had been in action on Leyte for three months and two of the divisions were still engaged in active operations. The divisions were understrength and adequate replacements were not in sight. There were [numerous men suffering from] dysentery and skin infections. Living conditions were very bad. A considerable number of combat troops had been diverted to Luzon and converted into service troops. There was some doubt as to whether reequipment could be effected in time.9

The fighting record of the XXIV Corps on Okinawa indicates how well it overcame great obstacles in preparing for its ordeal. Once they had reconstituted their combat organizations, trained their fresh replacements, and attended to the many details incident to mounting for the target, the veteran units of this corps were able to give good accounts of themselves against the enemy.

In the South Pacific and the Marianas, Tenth Army units were not as heavily committed as the units of the Southern Landing Force, and completed a more comprehensive training pro-

⁶ This logistical organization suffered from a chronic shortage of service troops which threatened the dual mission of the command of supporting both the Luzon and Okinawa invasions.

⁷ 7th InfDiv OpRpt, p. 28.

⁸ 96th InfDiv AR, chap V, p. 1.

^o Smith, Personal Narrative, p. 47.

gram. The 27th Infantry Division, ICE-BERG floating reserve, arrived at Espiritu Santo in the New Hebrides from Saipan during September and October 1944. The division was undivided in its opinion that this base was a "hellhole," unfitted for the division's rehabilitation and training because of the island's torrid climate, its topography, and lush, tropical vegetation.¹⁰

Upon receipt of advance information that it was to take part in the Okinawa assault, the 27th instituted an accelerated combat training program which was calculated to qualify it, by 30 January 1945, for a period of prolonged operations against the enemy. Launched on 23 October, the level of the program advanced progressively from individual schooling to combined company and battalion exercises and, finally, to a twoweek stretch of regimental combat team (RCT) 11 maneuvers. During this staging period, in which 2,700 replacements arrived and were assigned, the division stressed training for offensive and defensive night operations.

Most Marines in IIIAC assault divisions had recently been in combat, yet their training programs were stringent and comprehensive. Like all other veteran ICEBERG forces, the Marine divisions were confronted with the need to obtain, integrate, and train replace-

ments. Marine training overall emphasized the development of a tank-infantry-artillery team and focused attention on tactical innovations such as the use of the armored amphibian's 75mm howitzer for supplementary artillery support. While other Tenth Army units were required to undertake amphibious training, General Geiger's troops did not have to, since General Buckner considered his Marine divisions eminently qualified in this aspect of warfare.

Following the Peleliu campaign, General del Valle's 1st Marine Division had returned to Pavuvu for rest and rehabilitation. The division was first based on the island in April 1944, arriving there after completion of the New Britain operation. At that time, and with some difficulty, the Guadalcanal and Cape Gloucester veterans converted the overrun coconut groves into some semblance of a habitable cantonment. Because of its small size, Pavuvu was not particularly suited for training as large a unit as a division; its terrain limited the widespread construction of machine gun and mortar firing ranges.12 All artillery firing had to be conducted on Guadalcanal.

¹⁰ Capt Edmund G. Love, *The 27th Infantry Division in World War II* (Washington: Infantry Journal Press, 1949), p. 521, hereafter Love, *27th Inf Div Hist*.

¹¹ An RCT in an amphibious operation was an infantry regiment reinforced by supporting arms, *i.e.*, artillery, tanks, engineers, etc., which made up a balanced team for specific missions and whose services were required for initial operations ashore.

¹² During the division training phase, physical conditioning hikes were made on the shore road which encircled only that part of the island occupied by the division. Both sides of the road were used as units followed one another, the group on the inside track marching in a clockwise direction, while the outer group hiked counterclockwise—both groups passing each other several times as they crowded the limited road net. At mealtime, the unmistakable smell of New Zealand-grown sheep being cooked filled the air, and the Marines, as if one, would curse, "Mutton again, dammit."

ASSAULT PREPARATIONS 87

After its return from the Palaus, the ranks of the 1st held some 246 officers and 5,600 enlisted Marines who had already served overseas nearly months. Within that time, the division had made three assault landings and it was now to make a fourth. If the division was to go ashore at full strength, it appeared, at first, that it would be necessary for the veterans of Guadalcanal, Cape Gloucester, and Peleliu to fight at Okinawa too. A potentially serious morale problem was alleviated when the division received four replacement drafts by 1 January. These drafts, plus a steady flow of individual replacements, brought officer strength to slightly above the authorized figure and exceeded the authorized enlisted strength figure by more than 10 percent. As a consequence, all eligible enlisted Marines were able to return to the States.

At the same time, an extensive leave program was established for officers who, though eligible, could not be spared for rotation. Fifty-three of them were permitted to take 30 days leave in the United States, after which they were to return to Pavuvu. "In addition, six went to Australia and one to New Zealand. Some fifty key enlisted men [eligible for rotation] also elected to take leave in Australia in order that they could continue to serve in the First Marine Division." 13 By the time the division embarked for Okinawa, approximately one-third of its Marines had been in two invasions, one-third had faced the enemy once, and the remainder were men who had seen no combat whatsoever. The majority of the latter were replacements who had arrived at Pavuvu while the 1st was at Peleliu.

As soon as the training cycle of General del Valle's infantry units reached regimental level and outgrew the Pavuvu's facilities, each RCT rotated to Guadalcanal, about 65 miles to the southeast, for two weeks of more intensive combined-arms training. Special emphasis was given to preparing the division for warfare of a type and on a scale differing in almost every respect from that which it experienced in the tropical jungles of Guadalcanal and New Britain, and on the coral ridges of equatorial Peleliu. As an integral part of a much larger force, this division was to invade, for the first time, a land mass "which contained extensive road nets, large inhabited areas, cities and villages, large numbers of enemy civilians, and types of terrain" 14 not found in the South Pacific. Besides being schooled to fight under the conditions anticipated at Okinawa, the troops were trained to defend against paratroop attack and indoctrinated in the techniques of dealing with hostile civilians.

In commenting on the personnel situation of his regiment during its training period, the former commanding officer of the 11th Marines stated:

The heavy casualties suffered at Peleliu, plus the rotation without immediate replacement of all officers and men with 30 months' service in the Pacific after that battle, posed a severe problem. Only one battalion commander remained of the four who went to Peleliu. There were only eight field officers in the regiment including myself and the [naval gunfire] officer. Fourteen captains with 24 months' Pacific

 $^{^{13}}$ 1st MarDiv SAR, chap III (Personnel Anx), pp. 2-3.

^{14 1}st MarDiv SAR, chap IV, p. 1.

service were allowed a month's leave plus travel time in the United States, and they left Pavuvu at the end of November and were not available for the training maneuver at first. I recall that the 4th Battalion (LtCol L. F. Chapman, Jr.) had only 18 officers present including himself. He had no captains whatever. The other battalions and [regimental headquarters] were in very similar shape. The 3d Battalion had to be completely reorganized due to heavy casualties on Peleliu and was the only one with two field [grade] officers. But it had only about 20 officers of all ranks present. 15

General Shepherd's 6th Marine Division was activated on Guadalcanal in September 1944, and was formed essentially around the 1st Provisional Marine Brigade. This unit had taken part in the Guam invasion and had been withdrawn from that island late in August. The infantry components of this new division were, with a few exceptions, veterans of the Pacific fighting. The 4th Marines was made up of the disbanded Marine raider battalions, whose troops fought on Guadalcanal, Georgia, and Bougainville; the infantry regiment as a whole had landed on Emirau and Guam. The 22d Marines had participated in the Eniwetok and Guam campaigns, and the 1st Battalion, 29th Marines had augmented the 2d Marine Division for the Saipan assault. After its relief on Saipan, 1/29 was sent to Guadalcanal to await the arrival from the United States of its two sister battalions, and eventual assignment to the 6th Division.

At the time of the 6th Marine Division activation, the division was some 1,800 men understrength and, as was

the case with other IIIAC units, in very few instances did the classification of the replacements received by General Shepherd correspond to his Paralleling other instances, needs. where the composition of statesideformed replacement drafts did not satisfy critical shortages in specific specialist fields, the 15th Marines was assigned and forced to retrain antiaircraft artillerymen from disbanded defense battalions whose previous experience and training was not considered the same as that needed by field artillervmen.

Most of the men in the 6th Division had fought in at least one campaign, while others were Pacific combat veterans who were now beginning a second tour of overseas duty. The division was based on Guadalcanal, where kunai grass and steaming tropical jungle provided an excellent environment in which General Shepherd's men could fulfill a rugged training schedule. The program began on 1 October and proceeded from small-unit exercises through large-scale combined-arms problems employing battalion landing teams (BLTs) 16 and RCTs; all training culminated in an eight-day division exercise in January 1945. Anticipating how the division was to be employed on Okinawa, General Shepherd emphasized the execution of large-unit maneuvers, swift movement, and rapid troop deployment.

The IIIAC Artillery faced the same replacement retraining problems that plagued the 15th Marines. When the 6th 155mm Howitzer Battalion and the

 $^{^{15}}$ MajGen Wilburt S. Brown ltr to CMC, dtd 10Oct54, hereafter $Brown\ ltr$.

¹⁰ The BLT was reinforced for the assault in a manner similar to that of an RCT, but on a lesser scale.

Headquarters Battery, 2d Provisional Field Artillery Group, were formed in October and November 1944, their cadres were withdrawn from existing units of corps artillery. The latter was further drained when 500 combat veterans, mostly valuable noncommissioned officers, were rotated home in November. There were few experienced artillerymen in the group replacing them.

At the same time that rehearsals were being conducted for the coming operations. Brigadier General David I. Nimmer's Corps Artillery battalions were forced to conduct training sessions (retraining classes in the case of radar technicians and antiaircraft artillerymen coming from disbanded defense battalions) in order to ensure that all firing battery personnel would be completely familiar with the weapons to which they were newly assigned. Another matter adversely affecting the artillery training program was the delay, until 15 November and 10 December respectively, in the return of the 3d 155mm Howitzer and the 8th 155mm Gun Battalions from the Palaus operation. General Nimmer's organizational and personnel problems were complicated further by the fact that approximately 10 percent of his unit strength joined after active training ended in February, while 78 communicators and 92 field artillerymen did not join until after Corps Artillery had embarked for Okinawa.

VMO-7, the Marine observation squadron assigned to Corps Artillery, did not arrive before General Nimmer's units mounted out, but joined them later at the target. Three days before em-

barkation, the commanding officer of the 2d Provisional Field Artillery Group joined. Despite these hitches to IIIAC Corps Artillery pre-combat preparations, General Nimmer considered all of his embarked artillery units ready, although "both individual and unit proficiency were not up to the standards that could have been obtained under more favorable circumstances." ¹⁷

As soon as General Geiger's staff began planning for the Marine Corps role in ICEBERG, the commanders of the IIIAC Corps Artillery and the 11th and 15th Marines established liaison with one another in order to coordinate their unit training programs. These senior Marine artillery officers "resolved that in this operation we would take advantage of all previous experience, good and bad, and give a superior performance. Accordingly, great care was given to . . . the ability to rapidly mass fires of all available guns at any critical point." 18

Artillery training was directed toward attaining this capability. General Nimmer's staff devised and wrote the standard operating procedures to be used by all Marine artillery units assigned to ICEBERG. These procedures established the techniques to be used for requesting and the subsequent delivery of reinforcing fires. During the training period, firing batteries constantly put the new doctrine into practice.

With the exception of the 12th Marines, the 2d Marine Division artillery regiment, all other Marine artillery units in the Tenth Army conducted a

¹⁷ IIIAC Arty AR, p. 10.

¹⁸ Col Frederick P. Henderson ltr to CMC, dtd 11Mar55, hereafter *Henderson ltr*.

combined problem on Guadalcanal, 11-13 January. A majority of the firing missions were spotted by aerial observers. Conditions anticipated on Okinawa were simulated as closely as possible. although the large military population and the consequent proinstallations fusion of various Guadalcanal necessarily limited the size of the artillery ranges available for the big guns. By the end of the combined problem, when a firing mission was called in, the Marines "were able to have all artillery present, laid and ready to fire in an average of five minutes from the time it was reported." 19

General Watson's 2d Marine Division. reserve for IIIAC and its third major element, was in garrison on Saipan where a division-wide training program was effectively integrated with mopping-up operations against forces remaining at large on the island. More than 8,000 Marine replacements received valuable on-the-job experience routing Japanese holdouts during the first months of the division training program which began 15 September. Saipan's rapid build-up as a supply center and an air base restricted the training efforts of the division, however, and maneuver room and impact areas were soon at a premium.

In the course of his inspection trip to Tenth Army units, General Buckner visited the 2d Marine Division. On the morning of 3 February, he trooped the line of the 8th Marines and then inspected the regimental quarters and galleys. It seemed to General Smith that the men of the 2d Division looked very fit, and that they had made a tremendous impression on the Tenth Army commander. Buckner was particularly impressed with the battalion commanders, and told his deputy chief of staff that "he had never before had the privilege of meeting such an alert group. . . ." 20

A lack of suitable beaches on Saipan confined final division rehearsals to simulated landings only. Because of the indefinite nature of its employment once it had made the feint landings on L-Day and L plus 1, the 2d Division had to select an arbitrary landing scheme of two RCTs abreast for the rehearsal pattern. Bad weather prevented LVT launchings on two days, neither air nor naval gunfire support was available, and, finally, on 19 March—the last day of the exercises—only the naval portion of TG 51.2 (Demonstration Group) was able to participate in the demonstration rehearsal.

On Espiritu Santo, the Tenth Army's other relatively isolated unit—the 27th Infantry Division—conducted rehearsals from 20 to 25 March while its transport squadron was being loaded. This division was in the same position as General Watson's in that it faced a profusion of potential missions. The rehearsals of both reserve divisions were

¹⁰ Henderson ltr. After the 11th Marines arrived on Guadalcanal, 15 December 1944, it joined the 15th Marines to train with IIIAC Artillery for seven straight weeks with only one break, Christmas Day. In this joint training effort, great stress was placed on such artillery tactics as proper conduct of fire, with the battalions registering, firing missions, and displacing several times a day "to overcome the improvised jungle methods heretofore used by the division in previous campaigns." Brown ltr.

²⁰ Smith, Personal Narrative, p. 52.

ASSAULT PREPARATIONS 91

based, therefore, on a number of hypothetical landing assignments.

Satisfactory practice landings were made by all of the other Tenth Army asault divisions. IIIAC rehearsals took place off the Cape Esperance-Doma Cove beaches on Guadalcanal from 2 through 7 March. Although reefs do not exist here, a transfer line was simulated 200 vards from the shore in an attempt to duplicate actual landing conditions in the corps zone on Okinawa. During the six days of rehearsals, Rear Admiral Reifsnider's staff officers made certain that assault wave control was emphasized and that the training of communications elements was intensified at all command levels.

Because naval gunfire and air-support units assigned to ICEBERG were committed elsewhere at this time, the token prelanding bombardment furnished by vessels in the area, and the air support supplied by F6Fs (Hellcats) and TBMs (Avengers), flying in from Henderson Field and nearby carriers, only approximated the tremendous volume of fire to be laid on the Hagushi beaches. Practice landings were made by IIIAC units on 3 March, followed the next day by a critique aboard the TF 53 flagship, USS Panamint. Other preliminary landings on the 5th preceded the landing of the entire IIIAC assault echelon on 6 March. Corps and division command posts were set up ashore, a primary communications net was established, and some equipment was unloaded. On 7 March, the reserve regiments—the 1st Marines for the 1st Division and the 29th Marines for the IIIACclimbed down the nets into invasion craft, which were formed into boat waves, and then landed on the beaches.

General Geiger's corps artillery units did not participate in these final rehearsal exercises except to land battalion, corps, and group headquarters reconnaissance parties. The shortage of time prevented the landing of any of the artillery pieces which were to go ashore at the target.

Nearly 3,000 miles away from Guadalcanal, in the Philippines, assault elements of XXIV Corps conducted rehearsals in Leyte Gulf from the 15th to the 19th of March under the watchful eyes of Admiral Hall and his attack force staff officers. Because the missions assigned XXIV Corps divisions varied so widely, the nature and conduct of their rehearsals tended to reflect this variance.

The 77th Infantry Division was to make the initial ICEBERG assault, the landing on Kerama Retto. In order to familiarize the troops with conditions at their impending target, practice landings were made in southeastern Leyte's Hinunangan Bay on islands that closely resembled some of those in the Keramas. For two days, 14 and 15 March, adverse weather conditions and heavy swells prevented any landings at all, but adherence to any firm rehearsal schedule was not considered necessary since the mission of the 77th involved several landings independent of each other.

Poor weather on the 15th forced the cancellation of a planned rehearsal for the Ie Shima invasion, while only the division reserve (307th Infantry) made any practice landings on the 16th. Although General Bruce was satisfied with the rehearsals since "all elements"

scheduled for a specific mission satisfactorily executed a close approximation of their mission," ²¹ Admiral Kiland was not so confident. The Western Islands Attack Group Commander felt that "considering the complexity of the operation and the relative inexperience of naval personnel involved, the curtailment of these exercises by weather conditions made the training provided entirely inadequate." ²²

On 16 March, the 7th and 96th Divisions landed under perfect weather conditions and on the 18th held unit critiques, in which certain basic discrepancies and difficulties discovered in the first exercise were ironed out. The following day, the two divisions landed again. A high-level critique was held on the 21st for the major Army and Navy commanders on Admiral Hall's flagship. USS Teton. Also present were Admiral Turner and General Buckner. At this time, all of the XXIV Corps rehearsals were evaluated, and efforts were made to ensure that the actual landing would be better coordinated.

As the normal duties of most of the flying squadrons assigned to TAF constituted their combat training, and since they would not begin operations at Okinawa until after the landing, when the airfields were ready, they were not required to conduct rehearsals for ICE-BERG. TAF ground personnel scheduled to travel to the target with the assault echelon, participated in the landing rehearsals that were held at

Guadalcanal and Leyte. Their troop training, for the most part, was conducted aboard ship en route to the staging areas, and consisted of familiarization lectures about the enemy, his tactics, and his equipment.

Like the other Okinawa-bound Tenth Army units mounting from Pearl Harbor, Island Command troops conducted individual and unit training programs which consisted of specialist as well as combat subjects. The Island Command assault echelon was composed chiefly of headquarters personnel who were to initiate the base development plan as soon as practicable after the landing. Within this echelon also were shore party, ordnance, ammunition. supply, signal, quartermaster, truck, and water transportation units, whose support services would be required immediately after the initial assault.

At Fort Ord, California, officers to staff military government teams began assembling in late December 1944. A number of these officers had already received approximately three months of military government training at either Princeton or Columbia Universities. In California and at the staging areas where they joined the assault forces, these Army and Navy officers received instructions pertinent to the ICEBERG military government plan. Many in the Navy enlisted component in the military government section had never received any specialized civil affairs training before they arrived at Fort Ord, where they were assembled just in time to embark with the teams to which they were assigned.23

²¹ 77th InfDiv OpRpt, Kerama Retto, Keise Shima, p. 20.

²² CTG 51.5 AR, Capture of Okinawa Gunto, Phases 1 and 2, 9Mar-2Apr45, dtd 26May45, chap II, p. 2, hereafter CTG 51.1 AR.

²³ MilGovt AR, p. 3.

ASSAULT PREPARATIONS 93

By 1945, the roll-up of enemy positions in the Pacific had progressed to the point where some Tenth Army units were able to mount and stage on the threshold of Japan. XXIV Corps prepared for Okinawa in the Leyte Gulf area, only 1,000 miles from the Ryukyus, while in the Marianas, just slightly farther away from the target, other ICEBERG forces made ready for the attack. Northern Attack Force units, however, had a considerably longer journey to the Ryukyus as they prepared in the Solomons.

MOUNTING AND STAGING THE ASSAULT 24

Each attack force of the Joint Expeditionary Force was organized differently for loading, movement, and unloading at the target. The nine transport divisions in the three transrons of Admiral Hall's Southern Attack Force were reorganized and expanded to number 11 transport divisions (transdivs). Assigned to these two additional transdivs were those ships slated to lift XXIV Corps troops at Leyte and those which were to load Tenth Army and Island Command forces waiting on Oahu. The Northern Attack Force, which was to carry IIIAC troops, was not so augmented. General Geiger was so impressed with how well the reorganization of Admiral Hall's transport force had eased movement control and increased the efficiency of loading and unloading operations, that he requested the formation of a similar corps shipping group for future IIIAC operations.²⁵

The commanding generals of the 1st and 6th Marine Divisions were made responsible for the loading and embarkation of their respective organic and attached units, while IIIAC itself supervised the loading of corps troops. In addition, General Geiger was responsible for embarking Marine Air Group 33 (MAG-33) of TAF, which was based on Espiritu Santo, 555 miles southeast of Guadalcanal.

Although some Northern Attack Force vessels were partially combatloaded before the rehearsal period, all required additional time off the Guadalcanal. Banika, and Pavuvu beaches to take on vital cargo and to top-off water and fuel tanks. The Northern Tractor Flotilla was the first increment of TF 53 to leave the Solomons for the staging area at Ulithi. Departing on 12 March, the holds and above decks of the landing ships in the convoy were solidly packed with amphibious vehicles, tanks, artillery, and various other combat gear. For this invasion, IIIAC wanted to avoid subjecting assault troops to the crowded conditions and debilitating effects of prolonged confinement aboard LSTs and LSMs.

While APAs were hardly luxurious, their accommodations were far better than those of the landing ships. To ease the first leg of the journey to Okinawa,

²⁴ Unless otherwise noted, the material in this section is derived from: CTF 51 AR; Tenth Army AR; TAF AR; IIIAC AR; XXIV Corps AR; 1st MarDiv SAR; 2d MarDiv AR; 6th MarDiv SAR; 7th InfDiv OpRpt; 27th InfDiv OpRpt; 77th InfDiv OpRpt, Kerama Retto, Keise Shima; 96th InfDiv AR.

²⁵ CNO, Amphibious Operations—Capture of Okinawa, 27Mar-21Jun45 (OpNav 34-P-0700), dtd 22Jan46, chap 7, p. 20, hereafter *CNO Record*.

many assault wave Marines were embarked on the faster attack transports which, together with the rest of the Northern Attack Force transport groups, left from the mounting area on 15 March to join the ICEBERG force gathering at Ulithi.

The immense lagoon at Ulithi Atoll was the westernmost American fleet anchorage, staging base, and repair depot in the Pacific. Midway between the Marianas and the Palaus, Ulithi was captured without opposition in September 1944, and was developed immediately to support naval operations in the western Pacific as well as to serve as an advance base for the Philippines invasion. Once occupied and built up, the islets of the atoll served also as limited recreation areas where personnel of all services could regain their landlegs and participate in a somewhat restricted physical conditioning program.

On 21 March, both the transport group and the tractor flotilla of TF 53 arrived at Ulithi, anchored, and on the following day, APA-borne troops were transferred to the landing ships which were to carry them the remaining 1,400 miles to Okinawa. Once the transfer was completed, small boats began ferrying recreation parties ashore. Here the rigors of shipboard confinement were forgotten by a combination of organized athletics and an issue of not-too-cool cokes and beer.

For many of the troops, this stopover on the long voyage towards the unknown was made exciting by the fascinating sight of the constantly shifting fleet groupment whose makeup changed from day-to-day and hour-to-hour as carriers, battleships, cruisers, and smaller combat vessels departed for strikes against the enemy or returned from completed missions. In the midst of this activity, the scattered elements of the Expeditionary Troops filtered in to join those forces which had arrived earlier.

Despite the relaxing effect of sun, sand, and surf at Ulithi, the nightly alerts to the presence of Japanese snooper planes was a continual reminder that a war still existed. This grim fact was brought home to many men in the invasion force on the gloomy, fog-bound Saturday afternoon of 24 March when the battered carrier Franklin limped into the anchorage shepherded by the USS Santa Fe.

On the next day, a brilliantly sunlit Sunday, the bruised and battered Franklin could be seen more clearly as she lay at anchor. Her top rigging, aerials, and radar towers were gone or twisted completely out of shape. Her flight deck was buckled and undulating. These were the external damages wrought by the internal explosions of bombs that had penetrated to lower decks when Japanese suicide planes furiously attacked the carrier on 19 March, during TF 38 strikes against enemy shipping at Kure and Kobe. As the most heavily damaged carrier to be saved in the war, the Franklin was able to make the 12,000-mile trip to New York for repairs under her own power, stopping only at Pearl Harbor on the way.

The Northern Tractor Flotilla sortied from the Ulithi anchorage for Okinawa on 25 March and, two days later, the remainder of the assault echelon set forth in its wake. Saipan was the scene, on the same dates, of the Demonstration Group departure.

Loading operations of the 2d Marine Division were eased by the fact that its lift, Transron 15, had laid over briefly at Saipan in February while en route to Iwo Jima. At that time, division transport quartermasters (TQMs) obtained ships' characteristics data which proved more accurate than the information provided earlier by FMFPac. As a result, the TQMs were better able to plan for a more efficient use of cargo and personnel space.

In addition to the responsibility for loading his reinforced division, General Watson was given the duty of coordinating the loading of all ICEBERG Marine assault and first echelon forces elsewhere in the Marianas and at Roi in the Marshalls.²⁶

In preparing for Okinawa, the only real problem confronting General Mulcahy's Marine air units was the coordinated loading of ground and flight elements. According to the logistical planning, planes and pilots were to be lifted to the target on board escort carriers, while ground crews and nonflying units were to make the trip in assault and first echelon shipping. As the organizations comprising the Tactical Air Force were widely dispersed, their loading and embarkation was supervised, of necessity, by local commanders of the areas where the air groups and squadrons were based.

Mounting from Oahu in the TAF

assault echelon were the headquarters squadrons of the 2d Marine Aircraft Wing and MAG-43, and Air Warning Squadrons (AWSs) 7 and 8. Headquarters Squadrons 2 and 43 became the headquarters commands of TAF and General Wallace's Air Defense Command, respectively. The TAF transport quartermaster coordinated the mounting out of the Oahu-based units with his opposite numbers on the staffs of the Tenth Army and the 2d MAW. The Marines from AWS-8 and the forward echelons of Mulcahy's and Wallace's headquarters commands left Pearl Harbor on 22 February, while AWS-7 departed Pearl the same month in two increments, one on the 10th and the second on the 21st.

Colonel John C. Munn's MAG-31 embarked from Roi and Namur in the Marshall Islands. The group service squadron and ground personnel of Marine Fighter Squadrons 224, 311, and 441 boarded transport and cargo vessels which, in turn, joined the ICE-BERG convoy forming at Saipan. Flight personnel and their planes went aboard the escort carriers *Breton* on the night of 22–23 March, *Sitkoh Bay* on 24 March and were staged through Ulithi where they were joined by Marine Night Fighter Squadron 542.

MAG-33 (Colonel Ward E. Dickey) mounted from Espiritu Santo in the New Hebrides. While IIIAC was responsible for the embarkation of the MAG, the group itself supervised the loading of its ground and service elements which joined the Northern Attack Force off Guadalcanal. The pilots of VMF-312, -322, and -323 flew their F4Us (Corsairs) to Manus via

²⁶ Units involved were: MAG-31 at Roi; 1st SepEngrBn and 16th AAA Bn at Tinian; Corps EvacHosp No. 2 and 2d AAA Bn at Guam; and 7th FldDep, 1st Prov MP Bn, and LFASCU-1 at Saipan.

Guadalcanal and Green Island. There they boarded the escort carriers White Plains and Hollandia. Already on board the latter was VMF(N)-543 which had boarded the vessel at Pearl Harbor on 11 March. Its ground personnel had departed from the same port three weeks earlier.

Outside of the TAF chain of command, but closely related to its combat functions, were Landing Force Air Support Control Units 1, 2, and 3. Two weeks after returning to its Saipan base from the Iwo Jima operation, LFASCU-1 loaded aboard ship for an immediate return engagement with the enemy at Okinawa. The other two LFASCUs were based at Ewa, T. H., where they trained for ICEBERG, and mounted for the invasion in February 1945, later staging for the target through Leyte.

As it had no need for an intermediate staging area, the XXIV Corps departed for Okinawa directly from Leyte. General Bruce's 77th Infantry Division. which was to open the Ryukyus operation with the assault on Kerama Retto. finished loading its landing ships on 18 March and its transports on the 20th. each echelon leaving for the target on the day following. The 7th and 96th Divisions conducted their own loading under the supervision of XXIV Corps TQMs, who spotted Southern Landing Force shipping at the most satisfactory point on the landing beaches. Southern Tractor Flotilla Leyte during the morning hours of 24 March; the transport groups followed three days later.

By the evening of 27 March, all ICE-BERG assault elements were at sea,

converging on Okinawa. Soldiers and Marines aboard the transports and landing vessels had already made themselves as comfortable as possible under the crowded conditions and had settled down to shipboard routine. Officers and key NCOs reviewed their unit operation plans, examined maps and terrain models of the landing area, and held daily briefing sessions with their men. At the same time they squared away their combat gear for the invasion, most of the men of Hebrew and Christian faiths also prepared themselves for religious observances of Passover or Good Friday and Easter, all three holidays falling within a few days of each other in 1945.

NEUTRALIZING THE ENEMY 27

After the first carrier strike of 10 October 1944, Naha's fire- and explosion-gutted ruins furnished the Japanese defenders with visual evidence of the effectiveness of American naval air power and served as an ominous portent of the future. One observer, a Japanese soldier, complained in his diary that, "the enemy is brazenly planning to completely destroy every last ship, cut our supply lines, and attack us." ²⁸

Okinawa was not visited again by Vice Admiral John S. McCain's Fast Carrier Force (TF 38) until 3 and 4

²⁷ Unless otherwise noted, the material in this section is derived from: CinCPac WarDs Jan-Mar45; CTF 52 AR; Tenth Army AR; War Reports; Okinawa Operations Record; Morison, Victory in the Pacific.

²⁸ "Diary of a radioman, 5th Harbor Base Unit," in CinCPac-CinCPOA Bul 147-45, Translations and Interrogations No. 32, dtd 16Jun45, p. 50.

97

January 1945, when, in conjunction with a heavy attack on Formosa, the Ryukyu and Sakashima Islands were also struck. Commenting on this raid, a Japanese replacement confided in his diary that "seeing enemy planes for the first time since coming to Okinawa somehow or other gave me the feeling of being in a combat zone." 29 The return of the Navy planes on 22 January reinforced his first impression and further shook his seeming complacency. as that day's diary entry implied resentment. "While some fly around overhead and strafe, the big bastards fly over the airfield and drop bombs. The ferocity of the bombing is terrific. It really makes me furious. It is past 1500 and the raid is still on. At 1800 the last two planes brought the raid to a close. What the hell kind of bastards are they? Bomb from 0600 to 1800!" 30

During January, TF 38 struck Formosa and the Ryukyus twice, and made some uninvited calls on South China coastal ports, all while covering the Luzon landings. After its last attack, the force retired to Ulithi where reinforcing carriers were waiting to join. On 27 January, the same day that Admiral Nimitz arrived at his new advance headquarters on Guam,³¹ the command of the Pacific fleet's striking

force was changed and Admirals Spruance and Mitscher relieved Halsey and McCain. When Mitscher's carriers departed Ulithi on 10 February, it was in the guise of Task Force 58, which was destined to continue the work that TF 38 had begun.

As a diversion for the 19 February Marine landing on Iwo Jima, and to reduce the Japanese capability for launching air attacks against the expeditionary force, Mitscher's Fast Carrier Force struck at the Tokyo area on 16-17 February and again on the 25th. In between these attacks, Mitscher's planes and ships supported the Iwo assault from D-Day until the 23d, at which time they sortied for the 25 February Tokyo strike. As TF 58 retired to Ulithi on 1 March, planes of Task Units 58.1, 58.2, and 58.3 photographed Okinawa, Kerama Retto. Minami Daito, and Amami O Shima, and bombed and strafed targets of opportunity. These three units returned to Ulithi on the 5th.

At the same time that the fast carriers were making their forays, American submarines and naval patrol bombers ranged the western Pacific taking a steadily increasing toll of Japanese shipping. The bottom of the China Sea was littered with the broken hulls and loads of enemy transports and cargo ships which never reached their destinations. Almost complete isolation of the Okinawa garrison was accomplished by mid-February 1945 through the combined efforts of Navy air and submarine forces. It soon became apparent to General Ushijima that his Ryukyus command stood alone since "communications between the mainland

²⁹ "Diary of an unidentified superior private, 273d IIB," in *Ibid.*, p. 70.

³⁰ Ibid.

³¹ Because Pearl Harbor was too far from the war area, the recently promoted Fleet Admiral Nimitz transferred his flag to Guam on 2 January in order to direct the Pacific war effort from a vantage point closer to the scene of the fighting.

of Japan and Formosa had been practically severed." 32

The neutralization and isolation of Okinawa was furthered by the continuous series of strategic air strikes on the Japanese industrial network by Army Air Forces bombers. which mounted attacks from bases in China, India, the Philippines, the Marianas, and the Palaus. Massive raids on the factories of the main islands as well as on outlying sources of raw materials hindered Japan's ability and will to continue the war. Giant super-fortresses also rose from airfields in the southern Marianas in steadily increasing numbers to hit Tokyo, Osaka, Nagoya, and Kobe, widening the fire-swept circle around the expanse of previously devastated areas. During the interludes between carrier-plane attacks on the Ryukyus, B-29 appearances over Okinawa became so commonplace that the Japanese defenders referred to their visits as "regular runs." 33

With the approach of L-Day, the tempo of covering operations was accelerated throughout the Pacific. For its final strike on Japan prior to the Okinawa landing. TF 58 steamed out of the Ulithi anchorage on 14 March. Four days later, carrier-launched planes interdicted Kyushu's heavily-laden airfields, and attacked installations on Shikoku and Honshu islands on the 19th. The task force did not escape unscathed this time, however, for the enemy was ready and retaliated with heavy counterstrikes during which the Japanese pilots displayed reckless abandon and a wanton disregard for their lives. Five carriers and other ships in the task force were hit hard. A temporary task group composed of the damaged carriers Wasp. Franklin, and Enterprise, the cruiser Santa Fe, and Destroyer Squadron 52 returned to Ulithi for necessary repairs. The ships remaining in TF 58, the carriers, the battleship force, and the protective screen, were reorganized into three task groups of relatively equal strength on 22 March. With this force, Admiral Mitscher then began the final run on Okinawa for the beginning of the preinvasion bombardments.

PREINVASION PREPARATIONS AND THE KERAMA RETTO LANDING 34

The first elements of the ICEBERG force to appear at the target were the doughty sweepers of Mine Group One, which began operations off Kerama Retto and the southeastern coast of Okinawa on 24 March, just two days before the 77th Infantry Division was to land in the Keramas. After the minecraft cleared a channel outside the 100-fathom curve off the Minatoga beaches, part of Admiral Mitscher's battleship force, temporarily organized as TF 59, steamed through the swept area and bombarded Okinawa while TF 58 planes covered and neutralized enemy shore

³² Okinawa Operations Record, p. 62.

³³ "Diary of an unidentified superior private, 273d IIB," op. cit., p. 49.

³⁴ Unless otherwise noted, the material in this section is derived from: CinCPOA OPlan 14-44; CTF 51 OPlan A1-45; CTF 51 AR; CTF 52 AR; CTG 51.1 AR; Tenth Army AR; 77th InfDiv OpRpt; PhibReconBn, FMFPac, AR, Phase I and II, Nansei Shoto Operation, n.d., hereafter PhibReconBn AR; War Reports; Morison, Victory in the Pacific.

ASSAULT PREPARATIONS

installations. By late afternoon, as TF 59 withdrew to rejoin the carrier force, the mine vessels finished that day's planned program of preliminary sweeps.

During these operations, the Amphibious Support Force, with elements of the Gunfire and Covering Force (Admiral Deyo serving as Officer in Tactical Command), had completed the run from Ulithi and deployed into approach formation. Two fire support units left TF 54 to begin their respective assignments—one unit to cover the sweep conducted between Tonachi Shima and Kerama Retto, and the other to cover the mine sweepers off Okinawa and to begin bombarding the demonstration beaches.

An important TF 52 element was the Underwater Demolition Flotilla, consisting of 10 underwater demolition teams (UDTs) organized into two groups, Able and Baker. On the afternoon of 24 March, the high speed destroyer transports (APDs) of Group Able and destroyers of TF 54 formed for the next day's UDT and NGF operations at Kerama. The remainder of Admiral Deyo's force was concentrated and ready to repulse all Japanese surface or air attacks.³⁵

A carefully planned feature of the ICEBERG operation was this concen-

tration of naval strength. With ample sea room and sufficient fighting power to eliminate any or all of the remnants of the Japanese Navy, TF 58 lay to the east of the Ryukyus in the Pacific Ocean. In the East China Sea, to the west of Okinawa, the majority of the combat ships of the Amphibious Support Force was concentrated, ready to stop any attempt to reinforce or evacuate the garrison. At night, the ships assigned to the bombardment of Okinawa's southeastern coast retired together so that their mission could be resumed without delay the following morning. In the event of any surface action, each of these task groups was able to operate and support itself independently.

As vaster areas surrounding Okinawa were swept clear of mines, destroyers and gunboats began patrol operations and made the beleaguered enemy's isolation a certainty. Shipborne radar picket stations, disposed from 15 to 100 miles offshore, encircled the island to protect the invasion force from the constant threat of surprise enemy attacks. Aboard the destroyers and destrover minesweepers serving picket vessels were fighter-director teams which controlled the combat air patrols (CAPs) of carrier planes which orbited overhead during the hours of daylight. When Japanese flights were detected on picket radar screens, the CAP was vectored out to intercept and destroy the enemy. The bulk of the heavy losses incurred by the Navy during the battle for Okinawa was borne by the vessels comprising the radar picket fleet. The value of their services in protecting the vulnerable transport

³⁵ The command relationship between Admirals Blandy (CTF 52) and Deyo (CTF 54) requires clarification. Blandy, as a Senior Officer Present Afloat (SOPA), was responsible for the execution of all operations at the target while Deyo, although Blandy's senior, was responsible for the TF 54 movement and approach to the target (and for any TF 52 ships moving with TF 54), for the conduct of surface actions should there be any, and for the night deployments. CNO Record, chap 1, pp. 33–34.

and service areas is measured by the large number of Japanese planes shot down before they had reached their objectives.

Although the destructive TF 58 raids on Kyushu had temporarily disrupted enemy plans for air attacks from the home islands, the Japanese managed to mount an increasing number of raids from fields in the Formosa area. Once it became apparent that Okinawa was to be invaded and that Okinawa waters held lucrative targets, forward elements of the 8th Air Division rose from their fields in the Sakashimas to make their first Kamikaze attack on ships standing off Kerama Retto at dawn on 26 March.³⁶

Beginning with this first, hour-long enemy air raid, the loss of lives and damage to ships mounted as Japanese bombers and suiciders made sneak attacks on the amphibious force in the dawn and dusk twilight hours.37 As part of its planned schedule of preliminary operations supporting ICEBERG, Vice Admiral Sir H. Bernard Rawling's British Carrier Force (TF 57) struck Sakashima Gunto on the 26th and 27th. Since the carriers had blocked the use of Sakashima and Kyushu, the Japanese had to use Okinawa-based planes to attack the American invasion forces. The employment in three suicidal forays available aircraft, including of

trainers, liaison craft, and planes of a *Special Attack Unit* which managed to fly in from Kyushu, led to the complete elimination of the air strength of the Okinawa garrison by 29 March.³⁸

Claims of enemy airmen who survived to return to home bases were grossly exaggerated, but their destructiveness was extensive. A summary of damages to American forces for the period 26 to 31 March reveals that six ships, including Admiral Spruance's flagship *Indianapolis*, were crashed by suicide-bent enemy pilots. Near misses accounted for damage to 10 other vessels, while floating mines sank 2 ships and an encounter with a Japanese torpedo boat gave another American ship minor damage.

Despite costly harassment from Japanese air attacks, Admiral Blandy's force proceeded with its primary task of preparing the target for the assault. Four Group Able UDTs cleared beach approaches in Kerama Retto on 26 March and began blowing Keise Shima reefs the next day. Because Okinawa's offshore waters had not been completely cleared of mines, the reconnaissance and demolition work scheduled for the 28th was delayed a day. Elements of Group Able scouted the demonstration beaches on the 29th, while Group Baker teams reconnoitered the Hagushi beaches.


During this reconnaissance of the west coast landing area, Group Baker swimmers discovered approximately 2,900 wooden posts embedded in the reef near its seaward edge and stretching for some distance on either side of the Bishi Gawa. These posts, which were on the average six inches in

³⁶ Okinawa Operations Record, "Record of the 8th AirDiv," Chart 1.

³⁷ More correctly known as morning and evening nautical twilights, these are the brief periods preceding sunrise and following sunset when general outlines may be visible, although the horizon cannot be distinguished, and approaching aircraft are virtually invisible.

³⁸ Okinawa Operations Record, pp. 65-66.

ASSAULT PREPARATIONS 101



LANDING CRAFT form up for the run to Kerama Retto beaches on 26 March 1945. Viewed from USS Minneapolis. (USN 80-G-316830)



155MM GUNS of the 420th Field Artillery Group are set up on Keise Shima to shell enemy main defenses prior to the Tenth Army assault landing. (USA SC205503)

diameter and from four to eight feet in height, were generally aligned five feet apart in rows of three or four. Although some of these obstacles were loose, a few were set in concrete and the rest wedged into the coral. On 30 March they were blown up with hand-placed charges. All but 200 posts were destroyed by L-Day and it was believed that the landing would not be hindered by those that remained.³⁹

Accompanying the UDTs during the beach reconnaissance and initial demolitions operations were assault troop observers, who acted as liaison and reconnaissance personnel.40 Their primary function was to brief the UDTs on the schemes of maneuver and location of the landing areas of their respective assault units, to make certain that specific beaches were cleared, and to obtain current intelligence concerning the beaches and surrounding terrain. As soon as these preinvasion operations had been completed (29 and 30 March), the observers were returned by ship to join their parent organizations in the approaching attack groups. In general, the intelligence reports submitted by the observers favored a successful landing across the entire Tenth Army front.

Because the waters surrounding Okinawa had been heavily mined,41 the

scheduled NGF bombardment did not begin until 25 March (L minus 7) when TF 54 fire support vessels were able to close to ranges of maximum effectiveness. Carrier air was able to pound Okinawa repeatedly, however, and was met by only ineffectual and desultory fire from enemy antiaircraft defenses. In the course of the 3.095 sorties that the TF 52 Combat Air Support Control Unit (CASCU) directed against Okinawa prior to L-Day, special attention was given to the destruction of submarine pens, airfields, suicide boat installations. bridges over the roads leading into the landing area, and gun positions. After the pilots were debriefed, each day's strike results were evaluated by the CASCU on board Admiral Blandy's flagship, USS Estes, and considered together with damage estimates of ships' guns. The schedule of air missions and the NGF plans were revised and coordinated, and plans for the next day's sorties and shoots were then issued.

Initial target lists compiled by the Tenth Army artillery section and TF 54 intelligence section were constantly revised as analyses, based on aerial observation and photo reconnaissance, were received. As new evaluations were made of the destruction of enemy positions and installations, and new targets tabulated, cards listing the corrected data were delivered to the target information centers (TICs) of IIIAC and XXIV Corps. From the time that the bombardment of Okinawa began until L-Day, General Nimmer's TIC received copies of all dispatches sent from the objective by CTF 54. From these reports, all information relative to the discovery, attack, damage, and destruc-

³⁹ CTF 52 AR, pt V, sec G, p. 3.

⁴⁰ The allocation of Tenth Army observers to the UDTs was based on the assignment of one officer for each battalion in the assault, one for each RCT, division, and corps, and one for the army. *Tenth Army TntvOPlan* 1-45, Anx 4, App A, p. 1.

⁴¹ TF 52 estimated that its minecraft swept and reswept over 3,000 square miles in the six days before L-Day. In this period, 257 mines were destroyed.

tion of targets in the IIIAC landing zone was excerpted and used to bring the target map and target file up-todate.⁴²

Although Admiral Blandy's bombardment force expended 27,226 rounds of 5-inch or larger-caliber ammunition on Okinawa, extensive damage was done only to surface installations, especially those in the vicinity of the airfields. As the ground forces were to discover later, the Japanese sustained little destruction of well dug-in defenses, and few losses among the men who manned them. On the day before the landing, as a result of his evaluation of the effect of air and NGF bombardment, CTF 52 could report that "the preparation was sufficient for a successful landing." 43 Admiral Blandy also stated that "we did not conclude from [the enemy's silence] that all defense installations had been destroyed. . . . "44

A prerequisite which Admiral Turner felt would guarantee the success of ICE-BERG was the seizure of Kerama Retto and Keise Shima prior to L-Day. Because of the advantages to be gained by all ICEBERG assault and support elements, the taking of these islands was made an essential feature of the Tenth Army operation plan. Naval units, particularly, would benefit since the

Keramas provided a sheltered fleet anchorage in the objective area where emergency repairs, refueling, and rearming operations could be accomplished. Once the envisioned seaplane base was established, Navy patrol bombers could range from Korea to Indochina in search and rescue missions and antisubmarine warfare operations. With the emplacement of XXIV Corps Artillery guns on Keise Shima and their registry on Okinawa, preliminaries for the main assault would be complete.

Even if the Keramas had had no value as an advanced logistics base, they would have been taken. The suspected presence of suicide sea raiding squadrons in the island chain was confirmed when the 77th Infantry Division landed. and captured and destroyed 350 of the squadrons' suicide boats. Their threat to the Okinawa landing was undeniable, for these small craft were to speed from their hideouts in the Keramas' small islands to the American anchorages. Here, "The objective of the attack will be transports, loaded with essential supplies and material and personnel . . .," ordered General Ushijima. "The attack will be carried out by concentrating maximum strength immediately upon the enemy's landing." 45 The surprise thrust into the Keramas frustrated the Japanese plan and undoubtedly eased initial ICEBERG operations at the Hagushi beaches. At the time that the 77th was poised to strike the Keramas, the islands were defended by approximately 975 Japanese troops, of whom only the some 300 boat operators

⁴² "At H-Hour on D-Day it is estimated that the TIC files showed about 500 active targets suitable for attack by artillery, naval gunfire, and support aircraft, all located in the III Phib Corps zone of action for Phase One of the operations." LtCol John G. Bouker ltr to CMC, dtd 9Jan48, Subj: Operations of III Amphibious Corps Target Information Center on Okinawa, hereafter Bouker ltr.

⁴³ CTF 52 AR, pt V, sec C, p. 5.

⁴⁴ Ibid.

⁴⁵ "Thirty-second Army OperO No. 115, dtd 23Mar45," in Tenth Army Trans No. 231, dtd 6Jul45.

of the sea raiding squadrons had any combat value. The rest of the defense was comprised of about 600 Korean laborers and nearly 100 base troops.

On 26 March, the day following the sweep of Kerama waters by the minecraft and reconnaissance of its beaches by UDT personnel, Admiral Kiland's Western Islands Attack Group moved into position for the assault. A battleship, two large cruisers, and four destroyers had been assigned to provide NGF support for the landing, but only the 5-inch guns of the destroyers were used extensively. The capital ships were not called on to fire but remained on standby. As LSTs disgorged their cargo of armored amphibians and troop-laden assault tractors for the run to the beaches, carrier planes orbited transport area to ward off Japanese suicide planes which were beginning to filter through the outer fighter screen. Aircraft bombed the beaches as the assault waves were guided toward the target by LCIs assigned to give close-in support.46 (See Map 5.)

At 0801, the first of the four assault battalions of the 77th hit its target and in a little over an hour's time the other three had attacked their own objectives. Before noon, General Bruce saw that the rapid progress of his landing teams ashore would permit yet another landing that day, so he directed the 2d Battalion, 307th Infantry, a reserve unit, to take Yakabi Shima. Since this island's

defenders offered little resistance, it was secured by 1341. By the end of the day the 77th had done quite well, having seized three Kerama islands outright and established a firm foothold on two others.

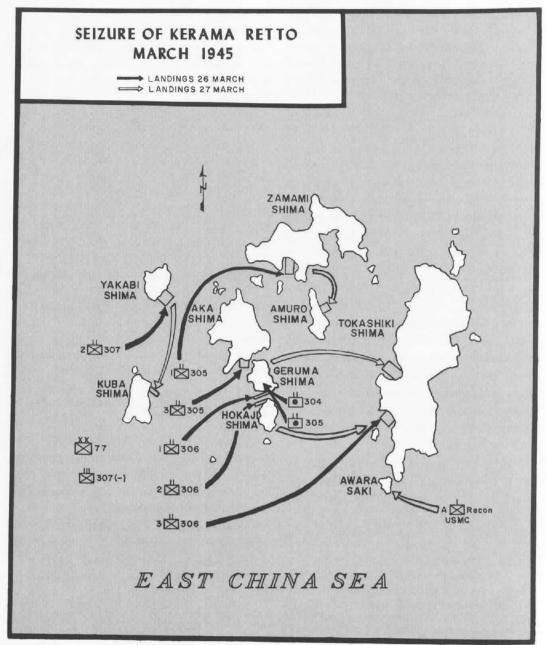
Within a six-day period, 26-31 March, at a cost of 31 killed and 81 wounded, the 77th Infantry Division completely fulfilled its mission as the vanguard of ICEBERG Expeditionary Troops. In the process of removing the threat posed by the Japanese to operations in the Kerama anchorage, General Bruce's troops killed 530 of the enemy, captured 121 more, and rounded up some 1,195 civilians. All of the enemy were not disposed of, however, for scattered Japanese soldiers remained hidden in the hills of the various Kerama islands and even occasionally communicated with units on Okinawa.47

Marine participation in pre-L-Day activities was confined to the operations of Major James L. Jones' FMF Amphibious Reconnaissance Battalion. For the Keramas invasion, it was split into two tactical groups, one under the battalion commander and the other under his executive officer. Only two companies of the battalion were available for anticipated missions, since Company B had been assigned to the V Amphibious Corps for the Iwo Jima landing and did not return to its parent organization until after L-Day.

On the night of 26-27 March, while the 77th consolidated its conquests and prepared for the next day's battles, Major Jones' men landed on and reconnoitered the reef islets comprising

⁴⁶ The Support Craft Flotilla was composed of two mortar, three rocket, and four gunboat divisions. The 42 LCIs and 54 LSMs in this unit were organized into teams of various types and assigned to a specific beach and landing. PhibGru 7 AR, dtd 26May45.

⁴⁷ Okinawa Operations Record, p. 66.



MAP 5

T. L. RUSSELL

Keise Shima.⁴⁸ When reconnaissance of the small group revealed no trace of the enemy, the Marines reboarded their APDs with information of reef, beach, and terrain conditions. Their findings were then forwarded to the 77th Division intelligence officer for evaluation and distribution to the units which were to land on Keise Shima.

During the night of 27-28 March. scouts from Company A landed on Aware Saki, a small island off the southern tip of Tokashiki Shima, Again there was no evidence of the enemy. The only encounter with the Japanese occurred on 29 March, during early morning landings on Mae and Kuro Shima, two small islands which lie between the Kerama Retto and Keise Shima. At 0630, a suicide boat, apparently manned by only one soldier, was observed heading at high speed for Mae Shima's beach from Tokashiki Shima. The one-man regatta was brought to a speedy and spectacular end as the explosive-laden craft disintegrated under a hail of machine gun fire. A reconnaissance of Kure Shima shortly thereafter indicated no troops or civilians, nor any installations.

In order to remove some of the

obstacles to the landing of XXIV Corps Artillery units on Keise Shima on 31 March, UDTs blasted a path through the off-shore coral reefs early that morning, and this completed the work they had begun on the 27th. Then, after 2/306 landed unopposed and determined that no enemy had slipped back to Keise after the Marine reconnaissance. men and equipment of the 420th Field Artillery Group went ashore and immediately set up to fire. By 1935, the group's 155mm guns ("Long Toms") began registering on preselected targets in southern Okinawa. There, the Japanese later reported, they "incessantly obstructed our movements by laying an abundant quantity of fire inside our positions, the fire being directed mainly to cut off our communications." 49 Also landing on Keise were part of a team from an Army air warning squadron and an AAA (automatic weapons) platoon which, when ashore and set up, became part of the area antiaircraft defense system.

Already beset by American carrier-based strikes and by ships' gunfire which blasted Okinawa in a precise and businesslike manner, the Japanese felt that the artillery fire from Keise was overdoing it a bit. A special attack unit was formed to raid the island artillery emplacements, and the 5th Artillery Command's 15cm guns were ordered to conduct counterbattery fire in an attempt to destroy the American Long Toms. Neither measure attained success, and the Thirty-second Army was never able to enforce its order to "stop

⁴⁸ Keise Shima or Keisan Sho (sho, in Japanese, is shoal or reef) is five miles WNW of Naha and consists of three sand-and pebble-islands; Kuefu Shima, Naganna Shima, and Kamiyama Shima, the last-named being two low sandy islands separated by a 100-yard-wide strait. For simplicity, and in keeping with the usage established by action reports and previously written histories of the Okinawa campaign, this small island grouping will be referred to as Keise Shima in this account also.

⁴⁰ Okinawa Operations Record, pp. 66-67.

the use of enemy artillery on Keise Shima." 50

Before L-Day, the floating naval base in the Kerama Retto was functioning at a high pitch. From watery take-off lanes, seaplanes rose to harass enemy submarines and shipping in the China Sea. Kamikaze-damaged vessels were salvaged and repaired on an around-theclock schedule, while the rearming, refueling, and revictualling of healthy ships kept pace. Without this frontline logistical facility, "many more ships and personnel of the service force than were available in the Okinawa area would have been required at sea to make replenishment an accomplished fact for all fleet forces." 51

In contrast to the conspicuous prelanding operations of ICEBERG forces in the target area, the Thirty-second Army was able to surround its tactical dispositions with a greater degree of secrecy. Not until after the landing on Okinawa and relentless probing by the assault forces did the Tenth Army learn what the strength of the enemy was and his positions where were. Before L-Day, American knowledge of enemy dispositions was sketchy, and as late as L minus 1 (31 March), the G-3 of the

6th Marine Division was told that "the Hagushi beaches were held in great strength." 52

The factor which tipped the scales in favor of an unopposed Allied landing on Hagushi beaches was Ushijima's decision to defend the southeast coast of Okinawa in strength. When the 2d Marine Division made its feint landings on D-Day and D plus 1, the Japanese commander's staff believed its earlier estimate that "powerful elements might attempt a landing [on the Minatoga beaches]" was fully justified.⁵³ Consequently, a substantial portion of the artillery and infantry strength of the Thirty-second Army was immobilized in face of a threat in the southeast that never materialized.

Although Ushijima's command had prepared for an American landing elsewhere, from the Japanese point of view the Hagushi beaches remained the most obvious target. Even while propaganda reports—mostly untrue—of successful Kamikaze attacks against the invasion fleet bolstered Japanese morale, the commander of a scratch force formed from airfield personnel on the island warned his men not "to draw the hasty conclusion that we had been able to destroy the enemy's plan of landing on Okinawa Jima." ⁵⁴ The commander of

^{50 &}quot;32d Army OperO A #127, dtd 6Apr45," in CICAS Trans No. 266. Although this order directed the CO of the shipping engineers to organize a raiding unit and attack Keise on the night of 6 April 1945, no contemporary records show that this operation was carried through.

⁵¹ RAdm Worrall R. Carter, Beans, Bullets, and Black Oil (Washington: GPO, 1953), p. 353, hereafter Carter, Beans, Bullets, and Black Oil.

⁵² Capt Edward F. Townley, Jr., ltr to Asst G-3, HQMC, dtd 4Dec65.

⁵³ Okinawa Operations Record, p. 67.

No. 1, dtd 30Mar45," in CinCPac-CinCPOA Bul 107-45, Translations and Interrogations No. 28 dtd 14May45.

the 1st Specially Established Regiment, Lieutenant Colonel Tokio Aoyangai, proved himself clairvoyant, for in less than 24 hours after his message had been distributed, the Northern and Southern Attack Forces were moving into their transport areas ready to launch the assault.

The First Days Ashore

SEIZURE OF THE BEACHHEAD 1

Optimum weather conditions for an amphibious landing prevailed at the target on L-Day when the Central Pacific Task Forces launched the attack against Okinawa on 1 April 1945, Easter Sunday. The coming of dawn revealed cloudy to clear skies and a calm sea with but a negligible surf at the shore. Moderate easterly to northeasterly winds were blowing offshore, just enough to carry the smoke away from the beaches. To the many veteran jungle fighters among the invading troops. the 75-degree temperature seemed comfortably cool.


At the target, the major naval lift and support elements moved into their assigned areas off the Hagushi beaches. Once in position, the ships prepared to debark troops. Off the Minatoga beaches on the other side of the island, the same preparations were conducted concurrently by the shipping that carried the 2d Marine Division.

Admiral Turner unleashed his forces at 0406 with the traditional order, "Land the Landing Force," 2 and Okinawa's ordeal began with a percussive overture of naval gunfire. (See Map 6.) The enemy reacted to the landing shortly after dawn as he mounted scattered air attacks on the convoys. In the continuing belief that the main effort was directed at the Minatoga area, the few Japanese aircraft not destroyed by American carrier air or ships' antiaircraft guns disregarded the more lucrative targets off Hagushi and concentrated on Demonstration shipping. Kamikazes struck the transport Hinsdale and LST 884 as troops, mostly from the 3d Battalion, 2d Marines 3 and its reinforcing elements, were disembarking for the feint run into the beaches. Reported killed were 8 Marines; 37 were wounded, and 8 were

¹ Unless otherwise noted, the material in this section is derived from: CTF 51 AR; Tenth Army AR; XXIV Corps AR; IIIAC AR; 1st MarDiv SAR: 1st MarDiv G-3 Jnl. 28Feb-13Jul45, hereafter 1st MarDiv G-3 Jnl, with appropriate date; 1st Mar SAR, Nansei Shoto, dtd 25Jul45, hereafter 1st Mar SAR; 5th Mar S-3 Jnl, 15Jan-26Jul45, hereafter 5th Mar S-3 Jnl, with appropriate date; 7th Mar SAR, Phase I and II, dtd 1May45, and Phase III, dtd 11Jul45, hereafter 7th Mar SAR; 6th MarDiv SAR, Ph Iⅈ 6th MarDiv Unit Jnl, Phase I and II, 1-22Apr45, hereafter 6th Mar-Div Jnl, Ph I&II, with appropriate date. The action reports of the major component units of the 6th Marine Division are included as annexes to the division SAR and will be cited separately as 4th Mar SAR, Ph Iⅈ 1/4 SAR, Ph Iⅈ 6th TkBn SAR, Ph Iⅈ etc.

² CTF 53 AR, pt III, p. 12.

³ Throughout this campaign narrative, the designation "3d Battalion, 1st Marines" will be used interchangeably with "3/1" or "BLT 3/1," the latter number depending upon which regimental unit is involved. Also, 4th Marines or 5th Marines is synonymous with RCT 4 or RCT 5. Reinforcing troops which make an infantry regiment an RCT are considered to be included in the RCT designation. A BLT's reinforcement is likewise to be included in the BLT designation.



MAIN BATTERIES of USS Tennessee hurl tons of high explosives at Okinawa as assault amtracs head for the beachhead. (USN 80-G-319325)



AERIAL VIEW of the Hagushi anchorage and Yontan airfield on L plus 2, looking southeast from Zampa Misaki. (USN 80-G-339242)

THE FIRST DAYS ASHORE

listed as missing in action.⁴ It is somewhat ironic that units not even scheduled to land on Okinawa on L-Day sustained the first troop casualties.

Air support arrived over the target in force at 0650 5 and the assault forces began to debark ten minutes later. The transport areas became the scenes of purposeful activity as troops climbed down landing nets into waiting landing craft, while armored amphibians, and amphibian tractors preloaded troops and equipment, spewed forth from the open jaws of LSTs. At the same time, tank-carrying LCMs (landing craft, mechanized) floated from the flooded well decks of LSDs (landing ships, dock). Other tanks, rigged with T-6 flotation equipment, debarked from LSTs to form up into waves and make their own way onto the beaches.6

In reply to the murderous pounding of the Hagushi beaches by 10 battleships, 9 cruisers, 23 destroyers, and 177 gunboats, the Japanese returned only desultory and light artillery and mortar fire. Even though the assault waves formed up in assembly areas within range of this fire, neither troops nor invasion craft were hit. During the early morning hours, the two battalions of the 420th Field Artillery Group on Keise Shima received heavy enemy counterbattery fire, which stopped American unloading operations on the reef for four hours but caused no damage.

Lying off each Okinawa invasion beach were control vessels marking the lines of departure (LD). Landing vehicles quickly formed into waves behind the LD and at 0800, when the signal pennants fluttering from the masts of the control vessels were hauled down, the first wave, composed of LVT(A)s (landing vehicle, tracked (armored)), moved forward to the beaches in an orderly manner behind a line of support craft. Following on schedule, hundreds of troop-carrying LVTs, disposed in five to seven waves, crossed the lines of departure at regular intervals and moved determinedly towards the shore.

Despite the ferocity of the prelanding bombardment, enemy artillery and mortars continued scattered but ineffectual fire on the invasion waves as they made the 4,000-yard run to the beach. On approaching the shoreline, the LVT(A)s fired upon suspected targets, while naval gunfire lifted from the beach area to hit inland targets. Carrier fighters that had been orbiting lazily over the two flanks of the beachhead began diving over the landing area and neutralized it with repeated strafing, bombing, and napalming runs.

As the assault waves hit the beaches, smoke was laid down on the hills east of Yontan to prevent enemy observation of the landing zone. On the other side of the island, Demonstration Group

⁴ 2d MarDiv AR, Anx A-N. In the same attack, ships' crews sustained casualties of 1 killed, 34 wounded and 10 missing.

⁵ More than 500 planes of the Fifth Fleet were engaged in troop support missions between 0700 and 1000 on L-Day.

⁶ Medium tanks fitted with T-6 flotation devices were able to proceed to the beach under their own power, utilizing their tracks for propulsion. The equipment consisted of flotation tanks welded to the outside of the armored vehicle, an improvised steering device, electrical bilge pumps, and electrically detonated charges to jettison the flotation tanks when they were no longer required and once the beach was reached. 6th TkBn SAR, Ph I&II, pp. 39-41.

landing craft raced toward the Minatoga beaches only to reverse their course and retire to the transport area behind a smoke screen as the fourth wave crossed the line of departure.

Neither the reef fringing the beaches nor enemy mortar fire on the beaches themselves interfered with the successful XXIV Corps landing south of the Bishi Gawa. The eight Army assault battalions were landed by six successive waves of LVTs and moved forward without opposition.

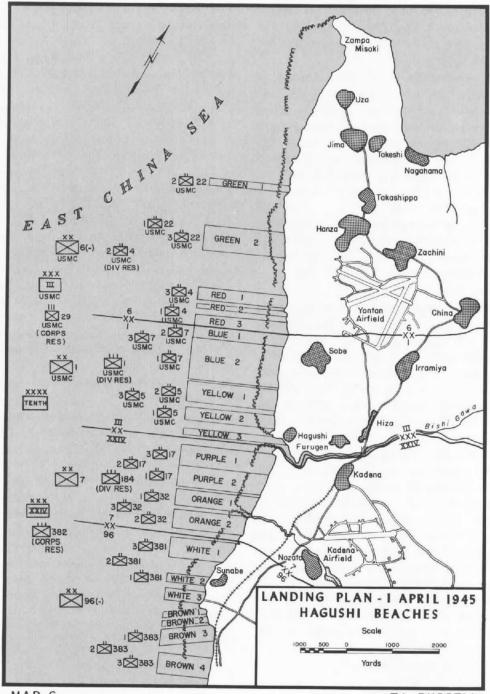
The sea wall, which had caused some concern to XXIV Corps planners, had been breached by naval gunfire. In anticipation of the early build-up ashore, engineers, landing in the first waves, blasted additional beach exits in those portions of the wall which remained standing. Upon landing. the LVT(A)s poured through these breaches, hard on the heels of the infantry, and moved to protect the flanks, while amphibious trucks (DUKWs). preloaded with 4.2-inch mortars, and tanks rolled inland.

Off the Marine landing zone, north of the Bishi Gawa, the reef was raggedly fissured and became smoother only as it neared the beach. A rising tide floated the landing vehicles over a large portion of the reef and the boulders which fringed it. On the northern flank of the 1st Marine Division, however, the large circular section of the reef off the Blue Beaches presented difficulties to the tractors attempting to cross at that point, and delayed their arrival at the beach.

During the approach of IIIAC assault waves to assigned beaches, several instances occurred when inexperienced wave guide officers failed to follow correct compass courses or when they did not guide by clearly recognizable terrain features on the shore. Some troops were thus landed out of position. For example, Lieutenant Colonel Bruno A. Hochmuth's 3d Battalion, 4th Marines—assigned to Red Beach 1—was landed on the right half of Green 2 in the zone of the 22d Marines (Colonel Merlin F. Schneider), and on the rocky coast line between Green 2 and Red 1. (See Map 6.)

Elements of Colonel Edward W. Snedeker's 7th Marines were landed in relatively insignificant numbers on the beach of the 4th Marines (Colonel Alan Shapley). On the extreme right flank of the 1st Marine Division, however, the fourth wave of RCT-5 was diverted across the corps boundary and landed on the right flank of the 7th Infantry Division. The Marine wave consisted principally of Lieutenant Charles W. Shelburne's 1/5 reserve— Company B—and part of the battalion command post group. By 0930, a sufficient number of LVTs had been sent to pick up all but one lieutenant and two squads, who did not rejoin their parent unit until L plus 3.7 The fifth and sixth waves of the 5th Marines landed on

^{7 1/5} SAR, Ph I&II, dtd 29Apr45, p. 5, and Ph III, dtd 9Jul45, hereafter 1/5 SAR. Relating to this mixup in landing beaches, the 1st Division Shore Party Officer wrote, "there is a point here which should not be missed. 1st MarDiv beaches were designated Blue and Yellow and 7th Div's were Purple and Orange from left to right as you came in from the sea. Some of the ships mounting out the 7th Div did not have Purple and Orange bunting and substituted Blue and Yellow." Col Robert G. Ballance ltr to CMC, dtd 22Mar55, hereafter Ballance ltr.



MAP 6 T.L. RUSSELL

their assigned beaches after the guide officers of these waves corrected the faulty course heading followed by the fourth wave.

Despite these unexpected deviations from the landing plan, all the LVT(A)s spearheading the IIIAC attack reached the beach by 0830 and all eight assault battalions were ashore by 0900. The beaches had not been mined and opposition to the landing consisted only of sporadic mortar and small arms fire. This resulted in but few casualties and caused no damage to the LVTs. "With utter consternation and bewilderment and with a great deal of relief the assault wave landed against practically no opposition." 8

As the assault troops surged up the terraced slopes behind the beaches and sped inland, the center of invasion activity shifted from the line of departure to the transfer line at the edge of the reef. There, small boat, LVT, and DUKW control was established to unload support troops and artillery units on call. Supporting units continued to pour ashore during the morning as the attack progressed against only slight resistance. At the transfer line, reserve infantry elements shifted from ships' LVTs boats into the which landed assault troops earlier. Flotationequipped tanks made the beaches under their own power, others were landed at high tide from LCMs, and the remainder were discharged directly onto the reef from LSMs and LSTs. DUKWs brought the 75mm and 105mm howitzers of the light field artillery battalions directly ashore.

All tanks in the 1st Division assault wave, landing from LCMs and LCTs, were on the beach by noon. One exception was a tank that foundered in a reef pothole. The captain of LST 628, carrying the six T-6 flotation-equipped tanks of the 1st Tank Battalion (Lieutenant Colonel Arthur J. Stuart), disregarded the operation plan and refused to allow them to launch until H plus 60 minutes.9 At that time, he set them in the water 10 miles off the landing beaches. These tanks finally reached shore after being afloat for more than five hours, but two of them were hung up on the reef because of the ebbing tide. Because the carrying Lieutenant Colonel Stuart's reserve tanks had great difficulty in grounding on the reef on L-Day, the first tracked vehicle off the ramp of one was lost in an unseen pothole. Of the four LSMs employed, two finally landed their cargo late on L-Day, another at noon on L plus 1, and the last on 3 April.

Tanks were landed early in the 6th Division zone, where each of the three companies of the 6th Tank Battalion (Lieutenant Colonel Robert L. Denig, Jr.) employed a different landing procedure. Tanks equipped with flotation gear swam to the reef, easily negotiated the rugged coral, continued on to the beaches, where they jettisoned their pontoons and became operational by H plus 29 minutes. The company in LCMs

^{* 4}th Mar SAR, Ph I&II, pp. 6-7.

^o In his action report, the LST captain stated that he did not hold a complete copy of the basic Fifth Fleet plan. He also commented that the plans held aboard his ship were distributed so late that there was insufficient time for "'adequate planning, preparation and training.'" Dir, Naval Hist ltr I.

came in at high tide (0930) and landed without incident. The third company successfully landed directly from the LSMs grounded on the reef but forded the deep water between the grounding point and the shore with difficulty.¹⁰

Soon after landing, the accelerated pace of the 6th Division assault to the north overextended Colonel Schneider's 22d Marines. Troops were taken from his left battalion, 2/22 (Lieutenant Colonel Horatio W. Woodhouse, Jr.), to guard the exposed flank. This, in turn, weakened the 22d attack echelon and gave it a larger front than it could adequately cover. Consequently, a considerable gap developed between the 2d Battalion and the 3d Battalion (Lieutenant Colonel Malcolm "O" Donohoo), advancing on the right. In less than 20 minutes after the landing. Colonel Schneider ordered his reserve, 1/22 (Major Thomas J. Myers), ashore. Upon landing, the 1st Battalion (less Company C. remaining affoat as regimental reserve) was committed in the center of the regimental zone.

Still meeting no opposition while it continued the rapid move inland, by 1000 the 22d Marines found its left flank unit stretched dangerously thin. As he pressed the division attack to exploit initial success, General Shepherd anticipated Schneider's request for reinforcements to cover the exposed flank, and asked corps to release one BLT of the 29th Marines.

During the unopposed 22d Marines advance on Hanza, the 4th Marines moved on Yontan airfield against light to moderate resistance. Isolated enemy

Only intermittent sniper fire coming from beyond the field opposed the 4th Marines as it swept across the air facility and secured its objective by 1300. The airfield was found to be essentially intact, but all buildings had been stripped and the antiaircraft emplacements contained only dummy guns.

As this rush carried Colonel Shapley's regiment beyond adjacent units, a wide gap developed between its left flank and the right of the 22d Marines, then in the vicinity of Hanza. Shapley's regiment jumped off again at 1330 against only light resistance on its left. Tanks were called in to reduce several cave positions in this area. After these positions were neutralized, the attack continued slowly through rugged, wooded terrain. In order to maintain contact with the 7th Marines and to rectify the overextended condition of the 4th, 2/4 was released from division reserve at 1500 and immediately committed on the regiment's left to establish contact with the 22d Marines.

Because the division left flank was still dangerously exposed, General Shepherd regained 1/29 (Lieutenant Colonel Jean W. Moreau) from corps. Released by IIIAC at 1300, the battalion landed at 1500 and, with its left flank anchored on Green Beach 1, completed tying in with 22d Marines at 1700.

The 1st Marine Division, to the south of the 6th, met with the same sur-

^{10 6}th TkBn SAR, Ph I&II, pp. 15-16, 39-41.

pockets, built around light machine guns, slowed the regiment only slightly as it penetrated several hundred yards inland and made contact on its right with the 7th Marines at the division boundary. By midmorning, the 4th reached the airfield and found it unguarded.

prising lack of resistance. By 0945 on the division left, Colonel Snedeker's 7th Marines had advanced through the village of Sobe, a first priority objective, and the 5th Marines (Colonel John H. Griebel) was 1,000 yards inland standing up. With the beaches clear, and in order to avoid losing any troops as a result of anticipated enemy air attacks against the congested transport area, the division reserve was then ordered ashore. Colonel Kenneth B. Chappell's 1st Marines embarked two BLTs, and the third was to land as soon as transportation became available.

Reserve battalions of both assault regiments were picked up by LVTs at the transfer line and shuttled to the beach before noon. The 3d Battalion, 7th Marines (Lieutenant Colonel Edward H. Hurst), landed in the center of the regimental zone of action and then moved to the rear of Lieutenant Colonel Spencer S. Berger's 2/7, the left flank unit. At 1400, 3/5 was positioned 400 yards behind 1/5 on the division right boundary. When the 5th Marines reserve was moved up behind the assault battalions, the commanding officer of 3/5, Major John A. Gustafson, went forward to reconnoiter. An hour later, at 1500, his group was fired on by a small bypassed enemy pocket Gustafson was wounded and evacuated. His executive officer, Major Martin C. Roth, took over temporarily until 4 April, when Lieutenant Colonel John C. Miller, Jr., assumed command. 11

Thus disposed in depth with its reserve elements echeloned to guard the flanks, the 1st Division continued its steady advance over the rolling checkerboard terrain. In addition to having developed the numerous caves that honeycombed the many hillsides in the zone, the Japanese had begun to organize other positions throughout the area and the Marines encountered innumerable field fortifications in varying stages of development. These defenses, however, were only held by small, scattered groups of service troops and home guards. According to a postwar Japanese source, these troops comprised "... a hastily organized motley unit ... facing extreme hardship in trying to achieve an orderly formation." 12

The principal bridge over the Bishi Gawa below Hiza was undamaged and standing,¹³ and local defense forces had made little or no effort to destroy the narrow bridges that spanned lesser streams. What proved a greater hindrance to the advance than the desultory enemy attempts at halting it was what one observer described as "an excellent network of very poor roads." ¹⁴

By 1530, the majority of IIIAC supporting troops and artillery was ashore. One howitzer of Colonel Robert B. Luckey's 15th Marines and three of the 11th Marines (Colonel Wilburt S. Brown) were lost when the DUKWs carrying them foundered on the reef, but the remaining divisional artillery of IIIAC was landed successfully. Even

¹¹ 3d Bn, 5th Mar SAR, 1-21Apr45, dtd 30Apr45, and 22Apr-22Jun45, dtd 10Jul45, hereafter 3/5 SAR.

¹² Okinawa Operations Record, p. 69.

¹³ In commenting on this section, Brigadier General Robert G. Ballance, the shore party officer of the 1st Marine Division, noted that the "bridge was a stone arch affair, dating back around 1200 A.D." Ballance ltr.

^{14 1}st MarDiv SAR, pt VII, pp. 1-2.

though the artillery arrived early, a combination of the rapid infantry advance and the resulting strain on communications made it difficult for forward observers to register their battalions. Corps artillery reconnaissance parties began landing at 1300, and found that "selection of position areas from map and photo study proved suitable in every case." 15

The advance was halted between 1600 and 1700, and the attacking infantry dug in, established contact all along the IIIAC line, and carried out extensive patrolling to the front. To maintain the impetus of the attack of his division on L-Day, General Shepherd had committed his entire reserve early. The 6th Marine Division remained in good shape and was well disposed to resume the advance on the 2d. Both the 4th and 22d Marines still maintained a company in reserve, while the corps reserve (29th Marines, less 1/29) was located northwest of Yontan airfield, in the vicinity of Hanza, after its landing at 1535.

General del Valle's division was unable to close the gap on the corps boundary before dark and halted some 600 yards to the rear of the 7th Infantry Division on the right. A company was taken from the reserve battalion of the 5th Marines and put into a

blocking position to close the open flank. Two 1st Marines battalions, 1/1 and 2/1 (commanded by Lieutenant Colonels James C. Murray, Jr., and James C. Magee, Jr., respectively), landed at 1757. Lieutenant Colonel Stephen V. Sabol's 3d Battalion was on the transfer line at 1800 but, unable to obtain LVTs, remained in the boats all night. The 1st Battalion was attached to the 5th Marines for administrative control and moved inland to Furugen, while 2/1, similarly attached to the 7th Marines, dug in east of Sobe by 1845.¹⁷

Artillery support for the Marine infantry was readily available by nightfall. The 15th Marines had established its fire direction center (FDC) by 1700, and its batteries were registered by 1830. All of Colonel Brown's artillery battalions were prepared to fire night defensive missions, though two of the 11th Marines battalions did not complete their registration because of the late arrival of spotter planes. Since enemy action was confined to unsuccessful attempts at infiltration of the lines and to intermittent mortar and machine gun fire in the 4th Marines sector, there were relatively few requirements for artillery support that first night on Okinawa.

ICEBERG's L-Day had been successful beyond all expectations. In conjunction with the extended initial advance of IIIAC, XXIV Corps had captured Kadena airfield by 1000, driven inland to an average depth of 3,500 yards, and advanced south along the east coast to the vicinity of Chatan. On 1 April, the

¹⁵ Henderson ltr. The same source stated: "The [Japanese] failure to fight for the beach-head never gave us a chance to see how well the artillery would have performed in the assault phase. I am convinced however that it would have been the best field artillery support of the war."

¹⁰ LtCol John D. Muncie ltr to CMC, dtd 27Mar47.

¹⁷ Col Russell E. Honsowetz ltr to CMC, dtd 9Oct54, hereafter *Honsowetz ltr*.

Tenth Army had landed an estimated 50,000 troops in less than eight hours and established a beachhead that was 15,000 yards wide and varied from 4,000-5,000 yards in depth. (See Map 7.) For the entire day's operations by four assault divisions, casualties were reported to Admiral Turner as 28 killed, 104 wounded, and 27 missing.

PROGRESS INLAND

Following a relatively quiet night. which was punctuated only by sporadic sniper, machine gun, and mortar fire, Tenth Army units resumed the attack on L plus 1 at 0730. Perfect weather again prevailed, as the early morning was cool and a bright sun soon dispelled the ground fog and haze to provide unlimited visibility. While no artillery preparation preceded the jump off on the second day, all guns were available on call for support fires, and registration of all battalions, including those of the 11th Marines, had been completed. Carrier planes were on station at 0600 before the attack began.

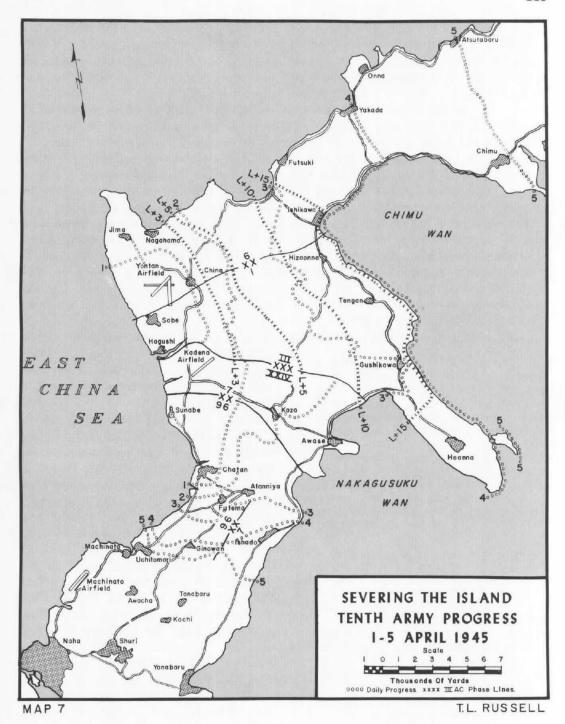
With the resumption of the advance, the 6th Marine Division continued to the east, while its left flank unit, 1/29, began clearing operations to Zampa Misaki. Admiral Turner wanted the point captured as a site for a radar station. He also wanted the Black Beaches uncovered so that unloading operations could begin. Throughout the day, the 22d Marines and 1/29 advanced rapidly against light resistance. By 1025, the latter unit had seized Zampa Misaki and found that the beaches there were unsuitable for use by IIIAC.

Major Anthony Walker's 6th Reconnaissance Company was then ordered to reconnoiter the beaches on the north coast of Zampa and the villages of Nagahama and Maeta Saki. Walker's scouts accomplished this mission before noon without opposition, and while doing so, encountered 50 civilians, who were taken into custody and transferred to stockades. The Nagahama beach was reported satisfactory for landing supplies.

On the 6th Division right, the 4th Marines advanced through rugged terrain, meeting intermittent enemy reaction. As the day wore on, however, pockets of stiff resistance were increasingly encountered, and at 1100, 3/4 came up against strong enemy positions, consisting of mutually supporting caves on both sides of a steep ravine. When the leading platoon entered the draw, it was met by a hail of small arms fire so heavy that the Marines could not bring out their 12 wounded until four hours later. "Every means of painlessly destroying strongpoint was unsuccessfully tried and it was finally taken by a typical 'Banzai' charge with one platoon entering the mouth of the draw and one platoon coming down one side of the two noses that formed the pocket." 18

The speed of the second day's advance again caused the assault units to become overextended. About midmorning, Colonel Shapley reported that there was a gap between his regiment and the 7th Marines, which he believed to be some 1,000 yards south of the division bound-

^{18 4}th Mar SAR, Ph I&II, p. 8.



ary, 19 and an adjustment was requested by Shepherd. The 7th was ordered to cover the gap, a movement that placed it ahead of 1/4. In sideslipping back to its own zone, 1/4 met with stiff opposition from strongly entrenched enemy forces similar to those that had held up 3/4. With the aid of a platoon of tanks, this position was finally reduced. The two battalions killed some 250 Japanese in the course of the day's operations before the 4th Marines attack ceased at 1830, some 1,000 yards ahead of the L plus 3 line.

During the day, Major Paul F. Sackett's 6th Engineer Battalion repaired the strips on Yontan and placed one taxiway in good enough condition to permit a VMO-6 spotter plane to land at 1500. By 4 April, all three Yontan

runways were ready for emergency landings.

Spearheaded by extensive advance patrolling, the 1st Marine Division moved out on L plus 1 unopposed except for the slight interference presented by local defense units, which were part of a force officially designated the 1st Specially Established Regiment. Activated by the Thirty-second Army on L minus 4, it was composed of 3,473 airfield service troops and Boeitai, less than half of whom were armed with rifles. In addition, the equipment of this regiment consisted of 55 light machine guns, and 18 grenade launchers. The heaviest weapons of this unit were 10 heavy machine guns and 5 20mm dual-purpose machine cannon. For the most part, the troops were completely untrained, and even the regular Army service troops had not been given such basic infantry training as firing a machine gun.

When Ushijima pulled his combat troops south, the 1st Specially Established Regiment had been assigned the mission of servicing final air traffic on the Yontan and Kadena fields. The regiment was to destroy those fields on order after the Americans had landed and then to retire to positions from which it could deny their use to the invaders. The 1st Battalion was located in the 6th Division zone; the 2d and part of the 3d Battalion in the 1st Marine Division area; the remainder of the 3d Battalion faced the 7th Infantry Division; and the 5th Company of the 12th Independent Infantry Battalion was assembled in regimental reserve at Hanza. Uniquely enough, upon interrogation of some troops captured from these organ-

^{19 &}quot;Lack of readily identifiable terrain features made it impossible to quickly identify the boundaries of zones of action in the rapid advance. Maps at this time were also poor and difficult to follow. Hill 165 [3,600 yards west of Yontan airfield] and certain towns, however, were unmistakable. [The] 7th Marines ZA was approximately 2,000 yards wide. While there was some slippage to the right all along the front, I know that 2/7 on the left and 1/7 on the right substantially covered their [zone of action]. My opinion is that the left flank of the 7th was not over 400 yards from the division boundary at any time. The slant distance from the actual right flank of the 4th Marines and the left flank of the 7th Marines may have been greater as the attacks of the two regiments were not at an even rate." BGen Edward W. Snedeker ltr to CMC, dtd 180ct54, hereafter Snedeker ltr I. "The maps were not accurate. The 7th felt that they were on the boundary and so did the 4th. Who was right was never determined." Honsowetz ltr. "There was a gap, but it never was determined how much or in what area. In any case it was not a serious gap for a maneuvering assault." Snedeker ltr 1965.

izations, it was found that not one knew that he was in this paper organization, and only one had ever heard of it. Without exception, the prisoners gave as their unit the service or home guard element with which they had served at the airfields.

Despite their motley makeup, their commanding officer, Lieutenant Colonel Tokio Aoyanagi, determined to employ them in slowing the advance of the invaders. At 1400 on L-Day, he issued an order directing all of his battalions to hold every strongpoint, to carry out night raids, to destroy all bridges, and to construct tank obstacles. The colonel pleaded for "each and every one [to] carry out his duty with the conviction of certain victory." ²⁰

His men were poorly armed and mostly leaderless. Moreover, they lacked communications. When the escape routes to the organized forces in the south were cut off, therefore, this haphazardly organized group collapsed. The greater portion of these troops apparently fled to the northern hills, while a few, undoubtedly, escaped to the south; 26 were captured and 663 killed by the 1st Marine Division alone. Most of those who remained in the combat area quickly divorced themselves from the military, but other operated as snipers or guerrillas dressed in civilian attire.

Reliable intelligence was meager and hard to come by owing to the lack of contact with the enemy regular forces. As tactical operations developed rapidly against light opposition, hundreds of dazed civilians filtered through the lines and into the paths of the assault forces. When the Marines met these Okinawans, they interrogated, screened, and sent natives back to division stockades. Attempts to obtain information of the enemy from the older inhabitants were stymied because of the difficulties imposed in translating the Okinawan dialect. Younger natives of high school age, who had been forced to learn Japanese by the Nipponese overlords, proved to be a lucrative source of information, however.

Even though most civilians were cooperative with the Americans, they could provide very little information of immediate tactical importance. Nonetheless, the Okinawans confirmed the picture of the Japanese withdrawal to the south, clarified the presence or absence of units suspected of being in the area, aided in establishing an order of battle, and revealed the general and specific areas to which the rest of the civilian population had fled.

Military government personnel soon discovered that local inhabitants had moved with all their belongings to caves dug near their homes to escape from the path of war. Although interpreters roving the area in trucks mounted with loudspeakers assured the natives that they would be saved and induced them to leave their refuges voluntarily, other Okinawans continued to believe Japanese propaganda and viewed the American "devils" as barbarians and cutthroats. In many cases, particularly in isolated regions, it was necessary for language and civil affairs personnel "to enter the caves and verbally pry the

²⁰ "1st Specially Established Regiment OperO A2, dtd 1Apr45," in CinCPac-CinCPOA Bul 107-45, Translations and Interrogations No. 28, dtd 14May45, pp. 12-13.

dwellers loose." ²¹ Sometimes this resulted in troops coming upon a tragic scene of self-destruction, where a father, fearing for the lives of his family and himself at the hands of the invaders, had killed his wife and children and then had committed suicide. Fortunately, there were no instances of mass suicide as there had been on Saipan or in the Keramas.²²

Specifically organized patrols were dispatched to round up civilians and transfer them to stockades in areas prein military designated government plans. These patrols were often accompanied by language officers searching for documents, but most of the material found was of no military value. When a rewarding find was made, pertinent information was orally translated to the regimental S-2, who took down matters of local significance. The paper was then sent to the division G-2 language section.

The 1st Division learned from documents captured in its zone that the Japanese authorities had actively conscripted Okinawan males between the ages of 17 and 45 since the bombings of 10 October 1944. After their induction, these men were placed into three types of organizations; regular Thirty-Second Army units, specially organized engineer units, and labor forces. In order to neutralize the effects that might result from the presence of such a large hostile group in its midst, the Tenth Army de-

creed that all able-bodied males between the ages of 15 and 45 years were to be detained for further screening together with bona fide prisoners of war.²³

Special agents from Army Counterintelligence Corps detachments assigned the division assisted the Marines in interrogating and screening each male Okinawan detainee. Eventually, after their clearance by the American agents, cooperative and intelligent natives were enlisted to aid in the interrogations. Specially qualified Okinawans were moved to liberated villages and districts to serve as informants for the Island Command.

Even more of a problem than the inability of the Marines to come to grips with the enemy or their difficulty in obtaining usable intelligence was the dislocation of the logistical plan and the subsequent strain on supporting units that resulted from the unopposed and rapid troop advance. The logistics annex of the operation plan had been based on the premise that the landings would be stubbornly contested, and unloading priorities were assigned accordingly. When the uncontested landing permitted the immediate debarkation of troops who had not been scheduled ashore until 2 or 3 April, landing craft originally allocated to move cargo were diverted for this troop movement. As a result, the unloading of supplies was delayed on L-Day.

Because the road net ranged in degree from primitive to nonexistent and in

²¹ 1st MarDiv SAR, pt VIII, p. 2.

²² For examples of Japanese-induced mass hysteria among civilians see: Appleman, et. al., Okinawa Battle, p. 58; Maj Carl W. Hoffman, Saipan: The Beginning of the End (Washington: HistDiv, HQMC, 1950), p. 245.

²³ "The wisdom of these precautions was illustrated by several incidents which confirmed our suspicions. Many a Kimono hid a uniform, and a number of civilians were found to be armed." 1st MarDiv SAR, pt VIII, p. 7.

THE FIRST DAYS ASHORE

order to prevent traffic congestion, LVTs were not sent too far inland. The front lines were supplied, therefore, by individual jeeps, jeep trailers, weasels, and carrying parties, or a combination of all four. As forward assault elements moved farther inland, the motor transport requirement became critical and a realignment of unloading priorities was necessary. As a consequence, the unloading of trucks from AKAs and APAs was given the highest priority.

By the night of L plus 1, all of the units supported by the 11th Marines had moved beyond artillery range, and Colonel Brown's regiment had to displace forward. The movement of 1/11 (Lieutenant Colonel Richard W. Wallace), in particular, was long overdue. Artillery displacements were not yet possible, however, since organic regimental transportation had not landed and no other prime movers were available. Two battalions were moved forward on L plus 2 by shuttle movements and an increased transportation capability, which resulted when more trucks came ashore and were made available. The other two battalions moved up on the 4th. Although it had been planned to have the bulk of Corps Artillery on the island by the end of L plus 1, and all by the end of L plus 2, it was not until 10 April that General Nimmer's force was completely unloaded. "This melee resulted from the drastic change in unloading priorities." 24 Fortunately, unloading operations were improved by L plus 2.

Engineer battalions organic to the Marine divisions were generally re-

lieved of mine removal tasks by the unfinished state of Japanese defenses, but there was no letup in their workload. Owing to the accelerated movement forward, the "narrow and impassable stretches of roads [and] lack of roads leading into areas in which operations against the enemy were being conducted, the engineers were called upon more than any other supporting unit." 25 A priority mission assigned to the engineers was the rehabilitation of the airfields after they had been captured. Their early seizure permitted work to begin almost immediately, and after the engineers had reconditioned Yontan airfield beyond merely emergency requirements, the first fourengine transports arrived from Guam on 8 April to begin evacuating the wounded.26

The only real problem facing General del Valle's units during the second day ashore, and one that tended to check a more rapid advance, was "the difficulty of supply created by the speed with which our units were moving and by lack of good roads into the increasing rough terrain." ²⁷ In viewing the lack of any formidable resistance to either one of his assault divisions, General Geiger gave both of them permission to advance beyond the L plus 5 line without further orders from him.

²⁴ Henderson ltr.

²⁵ 4th Mar SAR, Ph I&II, p. 29.

²⁶ Blakelock ltr. This source continues: "These planes were required to make the return flight to Guam without refueling at Okinawa due to the shortage of AvGas ashore to refuel the planes. Okinawa had five flights daily from Guam on a nonfueling basis until 12 April, when 500 gal/plane was furnished for the return flight."

^{27 1}st MarDiv SAR, chap VII, OpAnx, p. 4.



BEWILDERED CIVILIANS wait to be taken to military government camps in the wake of the swift American advance across the island. (USMC 117288)



TWO MARINES of the 6th Division safeguard a young Okinawan until he can be reunited with his family. (USMC 118933)

By 1500 of L plus 1, the progress of the 5th Marines had caused its zone of action to become wider, and in order to secure the division right flank and maintain contact with the 7th Infantry Division, the 1st and 2d Battalions of the 1st Marines were echeloned one behind the other on the corps boundary. Upon landing that morning, 3/1 moved inland to a point east of Sobe and remained there in division reserve.

As the 1st Marine Division had not yet located the center of the enemy defenses or determined his strength, "the weakness of the resistance... [remained] a source of astonishment" to General del Valle. During the day, attempts at infiltration and the occasional ambushing of patrols by small hostile groups had little effect on the tactical situation. When the troops dug in at 1600, the division position was stabilized for the night on a line generally conforming to the L plus 5 line in the 7th Marines zone, while the 5th was slightly short of it.

To search out enemy positions, the 1st Reconnaissance Company (1st Lieutenant Robert J. Powell) was ordered to scout the division zone on 3 April, taking a route that followed along the corps boundary to the base of the Katchin Peninsula on the east coast. On this same day, the assault regiments were to continue the attack with an advance to the L plus 10 line. Because there had been only slight activity on the 1st Division front during L plus 1, the 11th Marines fired only five missions. While night defensive fires were

planned for the second night ashore, they were not called for.

On this day in the XXIV Corps zone, the Army divisions also were able to exploit unexpectedly light resistance. The 7th Infantry Division had reached the east coast at Tobaru overlooking Katsuren Wan (Bay), effectively cutting the island in half and severing the enemy line of communications. Units of the 96th Division had advanced to the east and south, and succeeded in penetrating irregularly defended positions, some of which consisted merely of road mines and booby-trapped obstacles. At the end of L plus 1, General Bradley's front lines extended from the vicinity of Futema on the west coast to approximately one mile west of Unjo in the east.

By the close of 2 April, all assault division command posts had been established ashore, and the beachhead and the bulk of the high ground behind the landing beaches firmly secured. Enemy observation of Tenth Army movement and dispositions was thus limited, and any land-based threat to unloading operations removed.

Commenting on the conduct of Marine operations for the two days, General Buckner signalled General Geiger:

I congratulate you and your command on a splendidly executed landing and substantial gains in enemy territory. I have full confidence that your fighting Marines will meet every requirement of this campaign with characteristic courage, spirit, and efficiency.²⁹

During the night of 2-3 April, enemy activity was confined to sporadic sniper,

²⁸ LtGen Pedro A. del Valle ltr to CMC, dtd 29Sep54, hereafter del Valle ltr.

^{29 6}th MarDiv Jnl, Ph I&II, 3Apr45.

machine gun, mortar, and artillery fire, and intermittent infiltration attempts by individuals and small groups. Undeterred by this harassment, General Geiger's corps jumped off at 0730 on the 3d and again found slight opposition to the attack.

The 6th Marine Division resumed the offense in the same lineup with which it had ended the previous day. (See Map 7.) Both the 4th and 22d Marines advanced an average of more than 7,000 yards through difficult and heavily broken terrain to seize the dominating Yontan hill mass and the division objective beyond. While the 22d Marines moved forward, 1/29 patrols covered the entire Zampa Misaki without discovering any enemy troops on the peninsula. There was no repetition of the fierce clashes experienced by the 4th Marines preceding the two Throughout the day, the division was supported by tanks, which operated along the hazardous narrow trails existing on the precipitous ridge tops to the front.

By midmorning, the axis of advance of the 6th Division began to swing to the north as the towns of Kurawa and Terabaru were gained. Scattered rearguard action from withdrawing enemy troops was the only resistance encountered by the 22d Marines advancing on Nakadomori. In order to develop the situation on the division front and to determine the nature of Japanese defenses in the Ishikawa Isthmus. General Shepherd ordered his reconnaissance company to scout the coastal road from Kurawa to Nakadomori, and, at that point, to cross the isthmus to Ishikawa. Supported and transported

by a reinforced platoon from the 6th Tank Battalion, the tank-infantry reconnaissance force completed the assignment and returned to its lines before nightfall. In the course of the patrol, the Marines made no enemy contacts and were fired upon only once from the vicinity of Ishikawa.

While 1/4, the right battalion, had relatively easy going most of the day, 3/4 on the left lagged behind because of the increasingly difficult terrain. When the division attack ceased at 1700, General Shepherd's troops were tied in with the 1st Division nearly a mile northeast of Kubo.

Following its sweep of Zampa Misaki, Lieutenant Colonel Moreau's 1/29 occupied new reserve positions east of Yontan airfield from which it could support either division assault regiment. At 2000, when IIIAC warned of an imminent enemy airborne attack, Moreau was reinforced with a tank company, which was deployed to defend the airfield by 2300; no Japanese paratroops or airborne infantry landed that night.

The only notable enemy activity experienced by the 1st Division during the hours of darkness, 2-3 April, occurred in the 7th Marines sector where the Japanese attempted extensive infiltration. In the fire fight that ensued, 7 Marines were killed and 7 wounded, while approximately 20-25 of the would-be infiltrators perished.

This brief flurry was not an indication of an imminent major engagement, for when del Valle's three combat teams pushed forward on 3 April they met only light opposition on the left and virtually none on the right. "Our everwidening zone of action prohibited the

'hand-in-hand' advance of some small island operations and our units were able to maintain contact and clear their areas only by patrolling to the flanks and front." 30 With the resumption of the advance, motorized units of the 1st Reconnaissance Company began a series of patrols which were to encompass almost all of the division zone of action. In the morning, the Ikebaru-Napunja area was reconnoitered, after which the company was ordered to proceed down the Katchin Peninsula. Completing this mission by 1300, Lieutenant Powell's scouts were ordered up the east coast to Hizaonna and to return to division lines before dark. During the entire trip the only sign of enemy activity was a lightly held tank trap.

All units of the division were ordered to halt at 1700 on ground most favorable for defense. On the left, the 7th Marines had pushed forward against moderate opposition over increasingly difficult terrain. As the regimental commander later stated:

The movement from the west coast landing beaches of Okinawa across the island to the east coast was most difficult because of the rugged terrain crossed. It was physically exhausting for personnel who had been on transports for a long time. It also presented initially an almost impossible supply problem in the Seventh's zone of action because of the lack of roads.³¹

Despite these hardships, Snedeker's troops gained 2,700 yards of enemy territory and dug in for the night after overrunning a strongpoint from which heavy mortar, 20mm, and small arms

fire had been received. Shortly thereafter, Colonel Snedeker received permission to exploit what appeared to be an apparent enemy weakness and to continue the attack after the rest of the division had ended it for the day. He then ordered his reserve battalion to pass between 1/7 and 2/7 and advance towards the village of Hizaonna, on the high ground overlooking the east coast.³²

The major fighting in this advance 81mm mortar when the occurred platoon was unable to keep up with the rest of 3/7. Company K, following the mortars, became separated from the main body upon reaching a road fork near Inubi after night had fallen. When he became aware of the situation. Lieutenant Colonel Hurst radioed the company to remain where it was and to dig in after its repeated attempts to rejoin the battalion were defeated by darkness and unfamiliar terrain. An estimated platoon-sized enemy group then engaged the Marines in a heavy fire fight, which continued through the night as

³⁰ 1st MarDiv SAR, chap VII, OpAnx, p. 5.
³¹ Col Edward W. Snedeker ltr to CMC, dtd
27Mar47, hereafter Snedeker ltr 1947.

^{32 1}st MarDiv G-3 Inl, 3Apr45; Col Edward H. Hurst, interview with HistBr, G-3 Div, HQMC, dtd 3Mar55. "The forced march of over three niles of the Third Battalion, Seventh Marines to Hizaonna, late on 3 April is noteworthy. Orders for the march were not issued until about 1430 on that date. Information received from the Division Reconnaissance Company indicated no substantial enemy strength on the east coast in the Seventh's zone. What might be encountered from the front line to the east coast was unknown. The march was made over rugged unfamiliar terrain, with the probable expectancy of meeting enemy forces at any time, and it resulted in advance elements, including the battalion CO reaching Hizaonna at 1830, 3 April. Hizaonna was at that time well beyond our front lines. . . " Snedeker ltr 1947.

the Japanese effectively employed mortars, machine guns, and grenades against the isolated unit. By noon on 4 April, a rescue team from 3/7 was able to bring the situation under control and the company was withdrawn after having sustained 3 killed and 24 wounded.³³

With its right flank anchored on Nakagusuku Wan, 1/1 held a line sealing off two-thirds of the Katchin Peninsula. The Battalion. 2d Marines, meeting negligible resistance from armed civilians, occupied the high ground immediately west of Gushikawa, where the eastern shore could be covered by fire. During the day's gains, "supply had been almost nonexistent and the troops were without water and still depending on the food they landed with." 34

The advance of the 5th Marines gained momentum throughout the day, the troops having met only a four-man enemy patrol. The 1st Battalion reached Agina, where 3/5 was committed on the right to contact 2/1. One thousand yards away, on the left of the regiment 2/5 occupied the village of Tengan and then advanced to the east coast of Okinawa.³⁵

By the end of L plus 2, the 1st Marine Division had driven to the coast, advancing 3,000-5,000 yards, and thus placed its lines 8-13 days ahead of the ICEBERG schedule. The 6th Division, meanwhile, had moved through difficult and heavily broken terrain honeycombed with numerous caves to gain 3,500-7,000 yards of enemy ground in its zone.

At dark on 3 April, the 6th Division left flank was anchored at the base of the Ishikawa Isthmus, thereby placing the Tenth Army 12 days ahead of schedule in this area. During this same day, the XXIV Corps had reached the eastern coast in force and its units had begun reorganizing and regrouping for the attack to the south. The 7th Infantry Division had secured the Awashi Peninsula, and pivoting southward in a coordinated move with the 96th Division, secured an additional 3,000 yards before the end of the day. In the vicinity of Kuba-saki, the 32d Infantry came up against its first real opposition on Okinawa, when it made contact with an enemy force estimated at 385 men. The regiment overran the enemy position and finally took Kuba-saki. After completing the wheel to the right, the 96th Division reorganized its front lines. putting its units in position for the southerly drive.

While observation planes, OYs (Consolidated-Vultee Sentinels), operated from Yontan airfield during the day, the 6th Engineer Battalion and the 58th Seabees continued working on the field. An F6F (Grumman Hellcat) from the carrier Hancock made an emergency landing at 1110, and the pilot reported that, in his opinion, the runway could

³³ Hurst interview, op. cit.; 1st MarDiv Interviews, Co K, 7th Mar. This last source consists of a series of interviews conducted by Sergeants Kenneth A. Shutts and Paul Trilling, historians assigned to the 1st Marine Division for the Okinawa operation. These interviews form a valuable record of the important actions of the campaign at the small-unit level.

³⁴ 1st Mar SAR, p. 6.

³⁵ "This was accomplished by 1700 on 3 April. 2/5, commanded by LtCol W. E. Benedict, had marched approximately eight miles over hilly country since 0800 when they left their 2 April position near Ishimine." Col John H. Griebel ltr to CMC, dtd 180ct54.

THE FIRST DAYS ASHORE

satisfactorily accommodate all types of carrier planes. The other runways were expected to be operational for fightertype aircraft by noon on the 4th.

Because of the very favorable situation that had developed during the day, General Buckner removed all restrictions he had placed on movement past the L plus 10 line and ordered IIIAC to seize the L plus 25 line at the earliest possible time. Geiger then ordered the 6th Marine Division to continue the attack on 4 April and to take the L plus 15 line, prepared to continue the advance to the L plus 20 line. General del Valle's division was ordered to advance to the L plus 20 line. (See Map 7.)

The continuing cool and clear weather on 4 April again served as a welcome change from the torrid humidity of the Philippines and the Solomons. Following a quiet night, broken only by the fighting in the Inubi area, the IIIAC jumped off on schedule at 0730 on L plus 3.

As the 6th Division pushed forward, no enemy hindered the 4th and 22d Marines advance to the L plus 15 line. General Geiger's reserve, the 29th Marines (Colonel Victor F. Bleasdale), less its 1st Battalion, had reverted to division control earlier, and Shepherd assigned it as his reserve. When it became apparent that the day's objectives would be reached by noon, the assault regiments were ordered to continue beyond the L plus 15 line to additionally assigned division objectives.

With all three battalions in the assault, the 22d Marines reached their Phase I objective at 1250. Organized as a fast tank-infantry column, Lieutenant Colonel Woodhouse's 2/22 sped up the

west coastal road. All the while, he sent patrols inland along the route to maintain contact with 1/22 patrol columns in the interior of the regimental attack zone. On the right, the 3d Battalion reached Ishikawa before noon, having gradually pinched out the 4th Marines when that regiment reached the coast at about the same time. Colonel Shapley was then ordered to reconsolidate his unit in the Ishikawa area, and to prepare to support either division flank unit in the attack northward. In the course of the morning operations, exceedingly rough terrain, and the logistical support problems it posed, created greater obstacles to the advance than did the enemy.

At 1300, the attack up the Ishikawa Isthmus was resumed, with RCT-22 and 1/29 attached 36 taking over the entire division front from the west to the east coast. Advance was rapid in the afternoon as patrols met only scattered resistance until 1730, when a Japanese strongpoint, built around several heavy machine guns, fired upon a 3/22 patrol north of Yaka. Night defenses were not taken up until after this obstacle was reduced by units of Donohoo's 3/22 and Moreau's 1/29, the latter having assumed the 1/22 sector when Major Myers' unit was placed in regimental reserve.

When the 6th halted for the day, its Marines had advanced over 7,500 yards and held a line that stretched across the isthmus from a point just south of Yakada on the west coast to Yaka on

³⁶ After being relieved of its Yontan airfield defense mission, 1/29 moved to Nakadomari in the morning and was attached to the 22d Marines at 1155, when it moved up to the lines.

the east. In this day's fighting, the increasingly rugged terrain forecast the difficulties to be faced during the march northward. Supply lines were strained almost to their limit as they were extended across numerous ravines and steep valleys in the mountainous interior. Despite this, the troops were fed and logistical replenishment continued as the division prepared to continue the advance the next day.

With the exception of the few enemy positions encountered in its push to the east coast, the 1st Marine Division still did not have a clear picture of what Japanese defenses lay ahead on 4 April. As on the day before, the attack jumped off without artillery preparation. Rapid progress with little resistance was the general order, except on the left where the 7th Marines was still busy with the enemy in the vicinity of Inubi. The 2d Battalion reached the east coast by 1130 and, shortly thereafter, made firm contact with the 4th Marines. On the extreme right of the regiment, light but stubborn enemy fire enfiladed the 1/7 right flank, and delayed its arrival at the coast until 1700. Because of the rapid advance of the regiment over a roadless terrain, Colonel Snedeker requested supply airdrops during the day. The first drop was made at Hizaonna at 1400, about the same time that General del Valle's new CP was opening at a point between Ikebaru and Napunja.

After dark, when the 7th Marines was consolidating its positions on the L plus 15 line, the enemy began numerous attempts at infiltrating American lines. Although 45 Japanese were killed as they probed the regimental positions, it was difficult to obtain any information

regarding the units represented by these men, who employed rifles, grenades, bayonets, and sharply pointed bamboo spears, which the Marines promptly dubbed "idiot sticks." ³⁷

In the center of the division line, the 5th Marines reached the shores of Kimmu Wan by early afternoon, when the battalions consolidated their positions and established firm contact with all flanking units. The same day, the 1st Marines occupied Katchin Peninsula in orderly fashion by noon and set up its defenses. Once these two regiments were in position on the L plus 15 line, they initiated patrolling to the rear to eliminate bypassed positions, a task in which the reconnaissance company and the division reserve (3/1) also participated.

That evening, 3/1 was ordered to take over the defense of Yontan airfield from the 29th Marines on 5 April. Tentative plans were formulated to release the 7th Marines to IIIAC in order to assist the 6th Division in its drive north. The next day, the 7th Marines (less Hurst's 3/7, which was attached to the 5th Marines) went into IIIAC reserve with orders to occupy and defend the village of Ishikawa, pending further tactical developments.³⁸

In the course of its four-day drive across Okinawa, the 1st Marine Division found only negligible resistance, and this from Japanese units of undetermined strength employing delaying or rearguard tactics. The question remained: Where was the enemy? The division had killed 79 Japanese, cap-

³⁷ 1st MarDiv SAR, chap. VII, p. 6.

³⁸ "A History of the 7th Marines on Okinawa Shima," p. 7, encl A to Snedeker ltr 1947, hereafter 7th Mar Hist.

tured 2 prisoners of war (POWs), and encountered 500-600 civilians, who were quickly interned.

To the south of the 1st Division, the tactical situation in the XXIV Corps undergoing zone had been radical change. (See Map 7.) Army assault divisions had aggressively exploited the initial lack of enemy resistance. During the same time. they were hampered less by supply difficulties than the Marine divisions had been. Once General Hodge's divisions had wheeled to the right on 3 April for the drive southward, the lines were reorganized and preparations made for fresh assault units to effect passage of the lines the next day. The corps was now ready for the Phase I southern drive.

The 7th Division pushed forward on 4 April only to meet stiffening resistance from hostile artillery-supported infantry at Hill 165.39 After a day's fighting, the division drove the Japanese from this dominant piece of terrain and continued forward to net approximately 1,000 yards for the day. Meanwhile, in the 96th Division zone. Army infantry battalions were held up by reinforced enemy company strongpoints several times during the day. Heavy Japanese machine gun, mortar, and artillery fire impeded the advance, but by the night of 4 April, the XXIV Corps had seized the L plus 10 line, which had been originally designated the southernmost limit of the Tenth Army beachhead.

An increasing volume of enemy defensive fires was placed on the Army divisions as they moved out for their fifth day of ground action. On the XXIV Corps left flank, resistance came mainly from small, scattered enemy groups in the hills and ridges bordering the east coast. In the 96th Division zone to the right, both assault regiments became heavily engaged with Japanese outpost strongpoints during L plus 4. About noon, an enemy counterattack was broken up by tank-artillery supported infantry action just when the right flank regiment of the 96th, the 383d Infantry, drove unsuccessfully against the first of a series of prepared ridge posiguarding the approaches Kakazu. Four tanks were lost during the day's fighting, one to a mine and the others to enemy antitank fire. Compared to the long advances of the previous four days of ground action, the 96th Division was able to take only 400 yards on L plus 4.

THE SWING NORTH 40

Although the Japanese forces in the south offered an increasingly stiff defense as their positions were uncovered, the exact whereabouts of the main enemy strength in the northern part of the island remained as clouded as was his order of battle. Even though Phase I of the ICEBERG plan did not specify any action beyond isolation of the area

³⁰ The reader should keep in mind the fact that elevation was expressed in meters on the basic 1:25,000 map used for Okinawa. When Hill 165's metric height is converted to feet, 544, it becomes a sizable hill.

⁴⁰Unless otherwise noted, the material in this section is derived from: CTF 51 AR; Tenth Army AR; IIIAC AR; 1st MarDiv SAR; 1st MarDiv G-3 Jnl; 1st Mar SAR; 6th MarDiv SAR, Ph I&II; 6th MarDiv Jnl, Ph I&II; 4th Mar SAR, Ph I&II; 22d Mar SAR, Ph I&II; 29th Mar SAR, Ph I&II.

above the Ishikawa Isthmus for the IIIAC, General Buckner believed that it would be profitable to exploit initial Marine successes. As a result, on 5 April he ordered IIIAC to reconnoiter Yabuchi Shima, to conduct a vigorous reconnaissance northwards to the Motobu Peninsula, and to initiate preparations for the early completion of Phase II. (See Map II, Map Section.)

At the same time that the 6th Division conducted its reconnaissance up the isthmus, the 1st Division entered a period devoted primarily to defensive activity. Supplies were brought up from the rear, positions were improved and camouflaged, and all units began heavy patrolling to the rear. At noon on L plus 4, a 1st Marines patrol waded across the reef to Yabuchi Shima from the Katchin Peninsula, captured five Boeitai, and reported the presence of some 350 civilians.

The nearly perfect weather which had prevailed since L-Day, deteriorated with light rain over scattered areas in the early evening of the 5th. Although there was no evidence that it was organized, enemy activity behind the lines increased during the day but only from small separated groups apparently operating independently of each other. Of this period, a regimental commander noted:

There [were] almost daily patrol contacts with well-armed enemy groups. . . . Some of these groups were wandering aimlessly about while others occupied well defended, organized, and concealed positions. These patrol operations were extremely valuable in giving to the officers and men of the regiment added confidence in each other and helped all to reach a peak of physical perfection . . . independent

patrols... often under fire, added greatly to the ability of the leaders of small units.⁴¹

Because it was necessary to move supplies forward to support the advance, the 6th Division delayed H-Hour on the 5th until 0900. At that time, armor-supported infantry columns were dispatched on deep reconnaissances up both sides of the isthmus, the 6th Reconnaissance Company on the left (west) flank and Company F, 4th Marines on the right. The latter advanced 14 miles before turning back in the late afternoon. During the day, the patrol had been delayed three times by undefended roadblocks but met no opposition until the tanks entered Chimu, where two of the enemy encountered were killed and a Japanese fuel truck was destroyed. The drive up the other side of the island was unopposed, but the tanks could not bypass a destroyed bridge at Onna. The reconnaissance company, forced to continue on to Nakama by foot, returned to the lines that evening.

While 6th Division mobile covering forces searched out routes of advance, the assault battalions rapidly moved forward, detaching companies as necessary to reduce bypassed enemy pockets of resistance inland. Although the terrain had become more difficult to negotiate and the enemy increasingly active, the division gained another 7,000 yards. The 22d Marines held the general line Atsutabaru-Chimu, with the 4th Marines (less 1/4 bivouacked at Ishikawa) 12 located in assembly areas just behind the front line, prepared to pass through early the next day. At 1000 on

⁴¹ Snedeker ltr 1947.

^{42 1/4} SAR, Ph I&II, p. 7.

THE FIRST DAYS ASHORE 133



HEAVY UNDERGROWTH on the Ishikawa Isthmus hinders the progress of a 4th Marines patrol advancing to the north of Okinawa. (USMC 116527)



GRINNING TROOPS of the 29th Marines in M-7s heading for Chuta in their drive towards Motobu Peninsula. (USMC 117507)

the 5th, the 29th Marines were released to parent control by IIIAC and moved to an assembly area in the vicinity of Onna.

As the 6th Division began its dash up the isthmus on 6 April, the 7th Marines in corps reserve patrolled the division zone south of the Nakadomari-Ishikawa line ⁴³ while the 6th Reconnaissance Company mopped up enemy remnants from this boundary north to the Yakada-Yaka line. After its lines had been passed by the 29th Marines on the left and the 4th Marines on the right, the 22d reverted to division reserve and began patrolling back to the area of responsibility of the reconnaissance company.

Because there were only a few roads inland, Colonel Shapley planned to move rapidly up the main road along the shore, detaching patrols from the advance guard to reconnoiter to their source all roads and trails into the mountainous and generally uninhabited interior. In order to maintain control during the anticipated rapid advance, the regimental march CP moved out in a jeep convoy at the head of the main body. By 1300, 2/4 had been used up by the detachment of small patrols, and the 3d Battalion then passed through in accordance with the prearranged plan of leapfrogging the battalions. When the regiment halted for the day at 1600, it had advanced seven miles, encountering only scattered enemy stragglers. The supply operations of the 4th Marines on L plus 5 were hampered more than

usual by the fact that three bridges along the route had been bombed out earlier by friendly air.

The 4th Marines resumed operations the next morning deployed in the same manner in which it had halted the night before—3/4, 1/4, and 2/4 in that order. The advance on L plus 6 was virtually a repeat of the previous day as the regiment continued the push up the east coast, the lead battalion dissipating its strength with the dispatch of patrols into the interior. As a result, the 1st Battalion (Major Bernard W. Green) passed the 3d at noon and led the way to the regimental objective, opposed only by the difficult terrain, poor roads, and fumbling enemy defense measures.

Nearly all such efforts failed, however, for in very few instances was the 6th Division drive slowed. Enemy defensive engineering efforts were almost amateurish, for abatis, with neither mines nor booby traps attached or wired in place, were pushed aside easily by tank-dozers or bulldozers. Even basic defensive combat engineering principles were violated by the Japanese, who did not distribute their mines in roads and defiles in depth. They even failed to cover with either infantry fire or wire what they had placed. On the whole, the mines were little more than a nuisance and caused but few casualties.44 Bridges were often incompletely destroyed by Japanese demolitions, and Marine engineers were able to save valuable time by utilizing the remaining structural members as foundations for new spans in hasty bridge construction.

⁴³ Effective at 0600 on 7 April, the rear boundary of the 6th Division was readjusted to exclude the area south of this line. IIIAC OperO 2-45, dtd 6Apr45.

^{44 6}th EngrBn SAR, Ph I&II, chap VIII, p. 3.

THE FIRST DAYS ASHORE 135

When the 6th Division drive towards the north began, each assault regiment was assigned one company of the 6th Engineer Battalion in direct support. A platoon from each of these companies was attached to advance guards to clear roadblocks, remove mines, and build bypasses for combat vehicles around demolished bridges. The remainder of each company followed up the advance, repairing and replacing bridges and widening narrow thoroughfares wherever possible to accommodate two-way traffic. Following closely in the wake of the assault regiments, the third company of the engineer battalion further improved roads and bridges.

At the end of the Ishikawa Isthmus, where the mountains came down to the sea, engineer services were in even greater demand as they were required to widen roads that were little more than trails.45 The infantry advance was slowed by the terrain as well as by the near-physical exhaustion of the patrolling Marines, who had been going up and down the thickly covered broken ground. Despite this tortuous journey. the 4th Marines had made another seven miles by the late afternoon of 7 April. Then, just north of Ora, the 1st Battalion set up a perimeter defense with its flanks secured on the coast. Colonel Shapley's CP and weapons company were located in the village itself, while 3/4 and 2/4 were deployed in defensive perimeters at 1,000-yard intervals down the road.

On the west coast, the 29th Marines had seized its next objective on 7

April, again with little difficulty. Advance armored reconnaissance elements reached Nago at noon to find the town leveled by naval gunfire, air, and artillery. Before dark, the regiment had cleared the ruins and organized positions on its outskirts.

As the advance northwards continued, the difficult road situation had made it imperative to locate forward unloading beaches from which the 6th Division could be supplied. (See Map II, Map Section.) When Nago was uncovered, it was found suitable for this purpose, and IIIAC requested the dispatch to this point of Marine maintenance shipping from the Hagushi anchorage. On 9 April, cargo was discharged for the first time at Nago, relieving the traffic congestion on the supply route up the coast from Hagushi.⁴⁶

When planning for ICEBERG, General Shepherd had determined that Major Walker's company would be employed only in the reconnaissance mission for which it was best fitted and trained. In effect, the unit was intended to serve as the commanding general's mobile information agency. Pursuant to this decision, the reconnaissance company, supported and transported by tanks, was dispatched up the west coast road ahead of the 29th Marines in an effort to ascertain the character of Japanese strength on Motobu. After the company scouted Nago, it swung up the coastal road to Awa, and then, after retracing its steps to Nago, crossed the base of the peninsula in a northeasterly

⁴⁵ Ibid., pp. 3-4.

⁴⁶ Blakelock ltr 1965.

direction to Nakaoshi.⁴⁷ Before returning to Nago for the night, the patrol uncovered much more enemy activity than had been previously revealed in the division zone of action and had met several enemy groups that were either destroyed or scattered.

From the very beginning of the drive to the base of the Motobu Peninsula, the 15th Marines was employed so that each assault regiment had one artillery battalion in direct support and one in general support. The rapidity of the 6th Division advance during this phase of the campaign forced the artillery regiment to displace frequently, averaging one move a day for each battalion and the regimental headquarters. To keep up with the fast moving infantry, the artillerymen were forced to strip their combat equipment to a bare minimum: they substituted radio for wire communications and by leapfrogging units, managed to keep at least one artillery battalion in direct support of each assault infantry regiment throughout the advance up the isthmus.48

Augmenting the 15th Marines, 6th Division artillery support was reinforced by the 2d Provisional Field Artillery Group (Lieutenant Colonel Custis Burton, Jr.) which displaced to positions north of Nakadomari on the eve

of the drive up the Ishikawa Isthmus. Four days later, when resistance on Motobu Peninsula began to stiffen, the 15th Marines was reinforced further by the attachment of the 1st Armored Amphibian Battalion as artillery. The following day, the corps artillery supporting the advance was moved to Besena Misaki, a promontory at the southern extremity of Nago Wan, where it remained throughout the period of Marine operations in the north.⁴⁹

MOTOBU UNCOVERED

Owing to the lack of intelligence about the location of the enemy, and a Tenth Army order to avoid unwarranted destruction of civilian installations unless there was a clear indication or confirmation of enemy presence, naval gunfire support was not used extensively in the drive up the Ishikawa Isthmus. After 5 April, however, all IIIAC naval fire support was diverted to the 6th Division zone of action. As the Marines moved north, these ships kept pace, firing up the numerous ravines leading down to the beach. Each assault battalion was furnished a call-fire ship during the day, and each regiment was furnished a ship to fire illumination at night.50

The Tenth Army gained land-based air support when TAF squadrons from MAG-31 and -33 arrived ashore on 7

⁴⁷ It was later revealed that, as the 6th Reconnaissance Company moved westward toward Awa, the Japanese were close on the company's northern flank, observing its movement, and holding fire. CMC [Gen Lemuel C. Shepherd. Jr.] memo to Head, HistBr, G-3 Div, HQMC, dtd 2Mar55, hereafter Shepherd memo II; LtCol Anthony Walker ltr to CMC, dtd 3Jun55.

^{48 15}th Mar SAR, Ph I&II, chap VII, n.p.

⁴⁰ IIIAC Arty AR, pp. 20-21. At this time, LtCol Burton's group consisted of only the Headquarters Battery and the 7th 155mm Gun Battalion, as the remainder of the IIIAC Artillery gun and howitzer battalions had passed to XXIV Corps control on 7 April. Ibid., p. 19.

⁵⁰ *Ibid.*, p. 39.

THE FIRST DAYS ASHORE



JAPANESE 105MM GUN captured in the heart of Mount Yae Take had previously commanded the entire coastal road along southern Motobu Peninsula. (USMC 122207)



SUICIDE BOATS found at Unten Ko on 10 April by Marines of 2/29. Note warning that boats had been booby trapped. (USMC 127905)

and 9 April.⁵¹ The 6th Division did not need them immediately during the first two weeks in the north, however, for the division advance had been rapid and suitable targets scarce. Daylight combat air patrols were flown almost as soon as the squadrons landed, but strikes in support of ground operations did not begin until L plus 12, and then they were directed at Japanese targets in the XXIV Corps zone in the south. As enemy resistance stiffened on Motobu Peninsula. Marine air was called upon to destroy emplacements, observation posts, and troop concentrations.52

After the division had gained the base of the Motobu Peninsula and had begun extending reconnaissance operations to the west on 8 April, aerial observation and photo studies confirmed the fact that the enemy had chosen to make his final stand in the rugged mountains of the peninsula. In order to reduce this Japanese bastion, and at the same time maintain flank security and continue the drive to the northernmost tip of Okinawa, General Shepherd needed to reorient the axis of operations and redeploy his forces. Consequently, the 22d Marines was taken out of division reserve and set up on a line across the island from Nakaoshi to Ora to cover the right and rear of the 29th Marines attacking to the west. Assembled near Ora, also, was the 4th Marines, which was positioned to support either the 29th Marines on Motobu or the 22d in the north.

During the next five days, the 4th and 22d Marines combed the interior and patrolled in the north, while the 29th probed westward to uncover the enemy defense.53 On L plus 7, 2/29 moved northeast from Nago to occupy the small village of Gagusuku. The 1st Battalion, initially in reserve, was ordered to send one company to secure the village of Yamadadobaru, a mission accomplished by Company C at 0900. An hour later, the battalion as a whole was ordered to the aid of Company H, 3/29,54 which had encountered heavy resistance in the vicinity of Narashido. By 1500, 1/29 had converged on this point and, despite heavy enemy machine gun and rifle fire, had reduced two strongpoints, after

⁵¹ TAF WarD, Apr45.

⁵² 6th MarDiv SAR, Ph I&II, chap VII, p. 14. The 6th Division received its first TAF support missions of the campaign on L plus 16. TAF Periodic Rpt No. 2, dtd 20Apr45, p. 3.

had a platoon of war dogs attached. These dogs gave an excellent account of themselves. Twenty-nine alerts were noted by the regimental S-3 section. All [alerts] enabled the Marine patrol involved to avoid a Japanese ambush. In one instance a patrol leader chose to ignore the dogs and was badly wounded." LtCol Angus M. Fraser ltr to CMC, dtd 24Mar55, hereafter Fraser ltr. 2/29 SAR, Ph I&II, p. 4.

^{54 &}quot;Prior to a reorganization of Marine divisions in the spring of 1944, each infantry battalion had five companies: headquarters, weapons, and three rifle companies. When the weapons companies (D, H, and M) were absorbed [by their respective battalions], the rifle companies retained their original alphabetical designations, so that the three battalions of a regiment had companies lettered: 1st Bn, A, B, and C; 2d Bn, E, F, and G; 3d Bn, I, K, and L. The 2d and 3d Bns of the 29th Mar, formed after this reorganization took place, were lettered straight through in sequence after 1/29. Therefore, the rifle companies of the 29th Mar were A, B, and C in the 1st Bn, D, E, and F in the 2d Bn, and G, H, and I in the 3d Bn." Nichols and Shaw, Okinawa Victory, p. 94n.

which Lieutenant Colonel Moreau's men dug in for the night.

Intending to locate the main enemy force on Motobu, the 29th Marines moved out on 9 April in three columns; the 3d Battalion (Lieutenant Colonel Erma A. Wright) on the left flank, the 2d Battalion (Lieutenant Colonel William G. Robb) on the right flank, and Moreau's 1st Battalion up the mountainous center of the peninsula. All three columns encountered opposition almost immediately. This was an indication that the division may have at last hit the major enemy resistance in the north, and it was located in the area from Itomi west to Toguchi.

In the 3/29 zone on the left, roads were found to be virtually impassable as a result of effective enemy use of roadblocks, mines, and demolitions. The 6th Engineer Battalion reported that from Nago westward on the Motobu Peninsula the enemy had been even more destructive. They had demolished every bridge and blasted numerous tank traps in the roads. The Japanese had been careful to place these obstacles at points where no tank bypass could be constructed. Traps that had been made in the narrow coastal roads were put at the foot of cliffs where back fill was unavailable. Those in the valleys were always located where the road passed through rice paddies. When the crater was in a cliff road, trucks had to travel long distances to obtain fill for the hole.55

In the center, 1/29 was to occupy and defend Itomi before nightfall; about 600 yards short of the objective, however, the battalion was met by a strong

enemy force and compelled to dig in for the night in place. The north coast was patrolled as far as Nakasoni by Robb's 2d Battalion, which destroyed supply dumps and vehicles and dispersed small enemy groups. The battalion also scouted Yagachi Shima with negative results.

The next day, L plus 9, Robb's men seized Unten and its harbor, where the Japanese had established a midget submarine and torpedo boat base. The base had been abandoned and large amounts of equipment and supplies were left behind by approximately 150 Japanese naval personnel, who were reported to have fled inland to the mountains. Toguchi, on the other side of the peninsula, was captured by 3/29, which sent patrols inland to Manna. On 10 April, 1/29 pushed forward through Itomi, and on the high ground north of the town it uncovered numerous well-prepared positions from which the enemy had fled.

During the first two days of the drive to clear Motobu Peninsula, frequent enemy contacts were made in the difficult terrain northwest and southwest of Itomi. Night counterattacks increased in intensity; one particularly strong attack, supported by artillery, mortars, machine guns, and 20mm dual-purpose cannon, struck the 1/29 defense perimeter on the night of 10-11 April and was not broken up until dawn.

Patrols from 2/29 were sent out on 11 April to make contact with 1/29 near Itomi. They met little opposition but substantiated previous intelligence estimates locating the main Japanese battle position in an area between Itomi and Toguchi. As a result of this verification, 2/29 (less Company F) was recalled from the north coast and ordered to set

^{55 6}th EngrBn SAR, Ph I&II, pt VII, p. 4.

up defensive installations and tie them in with 1/29 on the high ground near Itomi. Company F continued patrolling. During the day, 1/29 patrols scouted just to the north and northeast of Itomi and met only light resistance. On the other hand, 3/29, moving inland to contact the 1st Battalion, ran into heavily defended enemy positions at Manna and was forced to withdraw under fire to Toguchi.

In compliance with Admiral Turner's expressed desire that Bise Saki was to be captured early for use as a radar site, the 6th Reconnaissance Company was ordered to explore the cape area on 12 April, and to seize and hold the point unless opposed by overwhelming force. As anticipated, resistance was light, and the area was captured and held. That evening, Company F, 29th Marines, reinforced the division scouts. Overall command of this provisional force was then assumed by the reconnaissance company commander. 56

In order to fix more definitely the hostile battle position, the 29th Marines continued probing operations. On the 12th, the 1st and 2d Battalions were disposed in positions near Itomi, and 3/29 was located in the vicinity of Toguchi. (See Map 8.) Company G was sent north to contact the reinforced division reconnaissance company and to meet 2/29 at Imadomari. Company H was ordered east to meet 1/29 at Manna, and Company I was ordered to patrol to the high ground south and east of Toguchi and to remain there overnight. As these last two companies pro-

ceeded on their missions, they came under intense fire that prevented the completion of their assignments unless they were to risk sustaining unacceptable casualties. Under cover of prompt call fires from the destroyer *Preston*, LVT(A) fire, and an 81mm mortar barrage, Company I was withdrawn while Company H served as rear guard. Both companies had organized a perimeter defense at Toguchi by midafternoon when the battalion CP received considerable artillery and mortar fire. The day's action cost the battalion 9 killed and 34 wounded.⁵⁷

Because of this significant enemy reaction in the Toguchi area, Company G, upon its arrival at Imadomari at 1415, was recalled by the battalion. When Company H had been hit in the morning, 3/22 was alerted for possible commitment, and in the afternoon it was ordered to assemble in division reserve at Awa. Battalion headquarters and Companies I and K completed the motorized move after 1700, and L arrived at 0900 the following morning.

By the night of 12 April, General Shepherd's division was confronted with a fourfold task: to continue occupation and defense of the Bise area; to secure the line Kawada Wan-Shana Wan and prevent enemy movement through that area; to seize, occupy, and defend Hedo Misaki, the northernmost tip of Okinawa; and to destroy the Japanese forces on Motobu Peninsula.⁵⁸ On 10 April, 1/22 had established a perimeter defense at Shana Wan from which it

^{56 6}th MarDiv Jnl, Ph I&II, 12Apr45.

⁵⁷ 3/29 SAR, Ph I&II, p. 4.

⁵⁸ IIIAC OperO 4-45, dtd 12 Apr45.

conducted vigorous patrolling eastward to the coast and north towards Hedo Misaki. By the 12th, battalion patrols had contacted the 4th Marines on the east coast; 3/4 was ordered to move to Kawada the next day.

During the period 8-12 April, the 4th Marines, located near Ora, patrolled all areas within a 3,000-yard radius of the regimental bivouac. On the 10th, Company K was sent north along the east coast on extended patrol after which it was to rejoin its battalion at Kawada. While in the field, the company relied on LVTs for daily support and evacuation. In a week's time, the patrol had travelled 28 miles up the coast.

Assigned the capture and defense of Hedo Misaki, Woodhouse's 2/22 moved rapidly up the west coast on 13 April in a tank- and truck-mounted infantry column, "beating down scattered and ineffective resistance." ⁵⁹ At 2110, the 2/22 commander reported that a patrol had entered Hedo by way of the coastal road and that the entry had been opposed only by 10 Boeitai. ⁶⁰ As soon as the rest of the battalion arrived, a base was set up and patrols were sent out to make contact with the 4th Marines advancing up the east coast.

At the end of the second week on Okinawa, on Friday, 13 April (12 April in the States), ICEBERG forces learned of the death that day of President Franklin D. Roosevelt. Memorial serv-

ices were held on board American vessels and behind Tenth Army lines; those who could attend these services did so if the fighting permitted. One senior officer of the 1st Marine Division said later:

It was amazing and very striking how the men reacted. We held services, but services did not seem enough. The men were peculiarly sober and quiet all that day and the next. Plainly each of them was carrying an intimate sorrow of the deepest kind, for they paid it their highest tribute, the tribute of being unwilling to talk about it, of leaving how they felt unsaid. 61

THE BATTLE FOR YAE TAKE

While three of its four assigned missions in the north were being accomplished by extensive patrolling against little or no opposition, the 6th Marine Division found that destroying the firmly entrenched bulk of the enemy was becoming an increasingly difficult problem. Company I had apparently touched a sensitive nerve during its probings near Toguchi, judging by the immediate enemy reaction. This assumption was confirmed on the night of 12–13 April, when the 29th Marines encountered some English-speaking Okinawans, who had at one time lived in Hawaii.

The Marines were told that there was a concentration of 1,000 Japanese on the high ground overlooking the Manna-Toguchi road south of the Manna River. The civilians said further that the enemy force was commanded by a Colonel Udo, and that it contained an artillery unit under a Captain Kiruyama.⁶² Previous

⁵⁰ Cass, 6th MarDivHist, p. 57. General Buckner wanted this area captured early to gain a radar and fighter-director site. CTF 51 AR, pt III, p. 37.

^{60 6}th MarDiv Jnl, Ph I&II, 13Apr45.

⁶¹ Quoted in McMillan, The Old Breed, p. 368.

^{62 6}th MarDiv Jnl, Ph I&II, 13Apr45.

reports of enemy order of battle were corroborated by the operations of strong combat patrols; the 6th Division now firmly fixed the Japanese defenses in an area some six by eight miles surrounding the rugged and dominating Mount Yae Take. 63 (See Map 8.)

The ground around this towering 1,200-foot-high peak prohibited extensive manuevering and completely favored the defense. Yae Take was the peninsula's key terrain feature and its heights commanded the nearby landscape, the outlying islands, and all of Nago Wan. The steep and broken approaches to the mountain would deny an attacker any armor support. Infantry was sure to find the going difficult over the nearly impassable terrain. The Japanese defenses had been intelligently selected and thoroughly organized over an obviously long period. All natural or likely avenues of approach were heavily mined and covered by fire.

It was soon concluded that approximately 1,500 men were defending the area and that the garrison, named the *Udo Force* after its commander, was built around elements of the 44th Independent Mixed Brigade. Included in this group were infantry, machine gun units, light and medium artillery, Okinawan conscripts, and naval personnel from Unten Ko. In addition to 75mm and 150mm artillery pieces, there were two 6-inch naval guns capable of bearing on the coastal road for 10 miles south of

Motobu, on Ie Shima, and all of Nago $Wan.^{64}$

General Shepherd's estimate of the situation indicated that reduction of the Yae Take redoubt was beyond the capabilities of a single reinforced infantry regiment. In face of this conclusion, the 4th Marines (less 3/4) was ordered to move from the east coast to Yofuke. The 29th Marines was ordered to continue developing the enemy positions by vigorous patrolling on 13 April and to deploy for an early morning attack on the next day.⁶⁵

Complying with General Shepherd's orders, Colonel Bleasdale again attempted to clear the Itomi-Toguchi road 66 and join his 1st and 3d Battalions. As elements of 1/29 moved out of Itomi towards Manna, they were ambushed and hit hard again by the 20mm cannon fire coming from the commanding heights. Probing north from Awa, 3/22 patrols also came under fire. Before these patrols could withdraw under the cover of their battalion 81mm mortars, an hour-long fire fight ensued. Adding to the general harassment from the enemy, artillery fire was placed on 3/22 positions in the afternoon.

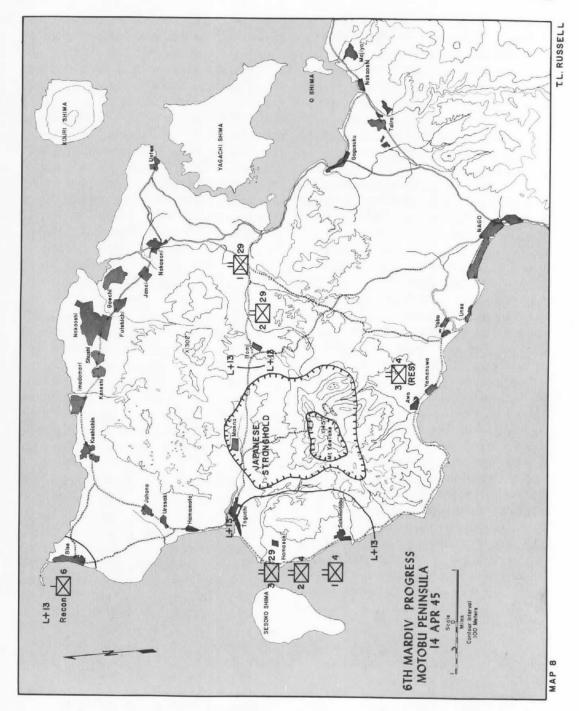
At this same time, Japanese counterbattery fire was delivered against the

⁶³ Since "take" translated is mountain, *Mount* Yae Take is redundant, but was commonly used by participants of the battle.

e4 "The 77th Infantry Division on Ie Shima was pleased when 'Mt. Yae Take' was captured with its two 6-inch naval guns." LtGen Andrew D. Bruce ltr to Asst G-3, HQMC, dtd 28Oct65, hereafter Bruce ltr 1965. At the time that the battle for Yae Take was shaping up, the 77th was fully involved with landing operations on Ie Shima.

^{65 6}th MarDiv Jnl, Ph I&II, 13Apr45.

⁶⁶ MajGen Lemuel C. Shepherd, Jr., memo for the OIC, HistDiv, HQMC, dtd 3Oct47.



emplaced artillery of 2/15 (Major Nat M. Pace). This heavy bombardment inflicted 32 casualties, including two battery commanders and the executive officer of a third battery, and destroyed the battalion ammunition dump and two 105mm howitzers.⁶⁷ Air strikes were called in on the suspected sources of the fire and 3/22 dispatched patrols in an attempt to locate the enemy mortar batteries. Fires and exploding ammunition made the Marine artillery position untenable, so Pace's men withdrew to alternate positions.⁶⁸

Earlier in the day, the 4th Marines (less 3/4) began its move to Yofuke with Hayden's 2d Battalion in the lead. The west coast was gained after a difficult hike over primitive roads, but Hayden was ordered to continue the march to a point on the southwest corner of the peninsula just below Toguchi, and the battalion arrived there at 1700. Green's 1st Battalion arrived at Yofuke at 1630 and, while digging in for the night, was ordered to move to a position just west of Awa. This displacement was accomplished just prior to darkness by shuttling the battalion by truck, a company at a time. When nightfall came, the 4th Marines was disposed with the 1st and 2d Battalions in perimeter defense, a little less than three miles apart on the southwest coast of Motobu; the 3d Battalion was 20 miles away on the east coast; and regimental headquarters was set up at Yofuke with the Weapons Company.69

Based on his original estimate of the situation, General Shepherd planned a coordinated attack for 14 April when the 4th Marines, with 3/29 attached. would advance inland to the east. At the same time, the 29th Marines (less 3/29) would drive to the west and southwest from the center of the peninsula. In effect, this was a situation where two assault regiments attacked a target from directly opposing positions. The danger of overlapping supporting fires was lessened, in this case, by the intervention of the high Yae Take mass. Nevertheless, success of this rare maneuver required close and careful coordination of all supporting arms. (See Map 8.)

In the 4th Marines zone of action, Colonel Shapley's troops were ordered initially to seize a 700-foot-high ridge about 1,200 yards inland and dominating the west coast and its road. It was immediately behind this ridge that Company I of 3/29 had been mauled on the 12th. Intermittent machine gun fire had been received from this area since that time.

The attack jumped off at 0830 on the 14th with 3/29 on the left, 2/4 on the right, and 1/4 initially in regimental reserve. Preceded by an intense artillery, aerial, and naval bombardment, the Marines advanced against surprisingly light resistance. Disregarding scattered Japanese machine gun, mortar, and light artillery fire, the Marines gained the ridge before noon with the left flank of 3/29 anchored to a very steep slope.⁷⁰

⁶⁷ 15th Mar SAR, Ph 1&II, chap X, n.p.; LtCol Nat M. Pace ltr to CMC, dtd 22Mar55.

⁶⁸ Ibid.

⁶⁰ Maj Orville V. Bergren ltr to CMC, dtd 6Feb48, hereafter Bergren ltr.

⁷⁰ 4th Mar SAR, Ph I&II, p. 12; 2/4 SAR, Ph I&II, p. 7; 3/29 SAR, Ph I&II, p. 4.

In order to protect his open right flank, Colonel Shapley moved 1/4 up to an assembly area to the right rear of 2/4. Company C was ordered to take a dominating ridge 1,000 yards to the right front of the 2d Battalion. By noon the company made contact with small enemy groups and soon thereafter began receiving mortar and machine gun fire. Company A was then committed on the left of Company C and the advance was continued.

At the same time, 2/4 and 3/29 resumed the attack to seize the next objective, another ridge 1,000 yards to the front. As the troops headed into the low ground approaching the height, enemy resistance began to stiffen appreciably even though the advance was again preceded by heavy naval gunfire and artillery barrages, and two air strikes. The ground, ideally suited for defense, consisted of broken terrain covered with scrub conifers and tangled underbrush, and the Japanese exploited this advantage to the utmost.

The enemy defense was comprised of small, concealed groups which formed covering screens to the main positions. The Japanese employed every possible stratagem to delay and disorganize the advance, and to mislead the attackers as to the location of the main battle position. Enemy soldiers would lie in a concealed position with their weapons zeroed in on a portion of the trail over which the Marines would have to pass. After allowing a sizable force to pass without interference, the enemy would open up on what they considered a choice target. When a company commander passed the ambush point with

his headquarters section, the machine guns opened up, killing him and several other nearby Marines. There were many officer casualties. It was in this manner that the commander of 1/4 was killed in an area where there had been no firing for over half an hour. No one else was hurt, though Major Green's operations and intelligence officers were standing on either side of him. Lieutenant Colonel Fred D. Beans, regimental executive officer, assumed command of the battalion.

Although the hills and ravines were apparently swarming with Japanese, it was difficult to close with them. "It was like fighting a phantom enemy," stated one Marine officer.71 The small enemy groups, usually armed with a heavy Hotchkiss machine gun and several light Nambu machine guns, frequently changed positions in the dense undergrowth. When fired upon, Marines raked the area from where the volleys had come. After laboriously working their way to the suspected enemy position, the Marines came upon only an occasional bloodstain on the ground; they found neither live nor dead Japanese.

Company G of 2/4 made the first strong contact with the enemy at 1350 when it came under rifle, machine gun, mortar, and artillery fire. Less than five minutes later, Company E began receiving similar treatment. After being spotted, a Japanese artillery piece was silenced by naval gunfire and artillery

[&]quot;Maj Orville V. Bergren, "School Solutions on Motobu," *Marine Corps Gazette*, v. 29, no. 12 (Dec45), p. 3, hereafter Bergren, "School Solutions."

brought to bear on it.⁷² Despite heavy casualties in Company G and stubborn enemy delaying tactics, Hayden's battalion drove the covering forces back and took the ridge with a frontal attack combined with an envelopment from the right. By 1630, the attack had halted with both 3/29 and 2/4 on the regimental objective and 1/4 on the high ground to the right. Contact was then established all along the line.

East of Yae Take, the 29th Marines jumped off from Itomi in a column of battalions to clear the Itomi-Toguchi road and to eliminate the strongpoints that patrols had discovered the previous four days. (See Map 8.) As the attack developed, it became apparent that an advance in a westerly direction would be both difficult and costly. The axis of the attack was reoriented, therefore, to the southwest in order to take advantage of the high ground. With Lieutenant Colonel Moreau's 1st Battalion leading, the 29th Marines advanced 800 yards up steep slopes against determined enemy resistance. By late afternoon, 1/29 had become pinned down by overwhelming fire from the high ground to its front. The 2d Battalion was committed on the left flank to strengthen the defense and the troops dug in for the night.

When it was relieved during the day by 1/22, 3/4 made a motor march from its east coast position to relieve 3/22 in division reserve. The latter then returned to its patrol base at Majiya.

The following day, L plus 14, Colonel William J. Whaling assumed command of the 29th Marines from Colonel Bleasdale, and the regimental CP displaced to Itomi. 73 During the day, the regiment consolidated its position and organized defensive positions on the high ground. (See Map 9.) Constant pressure in the rear of Yae Take was maintained by vigorous patrolling which assisted the 4th Marines on the other side of the mountain. At 1600, heavy 20mm cannon fire began raining down on the battalion command posts 74 and, about the same time. enemy forces unsuccessfully attempted to infiltrate 2/29 lines under the cover of grenade, rifle, and mortar fire. By 1700, 2/29 had tied in with the 1st Battalion, and shortly after was able to stem the forces of the attack, but not before 35 Marines had become casualties.75 Artillery and mortar fire, and naval gunfire from the main and secondary batteries of the Colorado were placed on the suspected 20mm cannon emplacements and silenced them for a time.76

When the 4th Marines began its attack at 0700 on the 15th, it was in the same formation in which it had halted the previous night. The advance was resisted by small scattered groups such as those that opposed the Marines the day before. At noon, as the regiment approached the half-way mark to that day's objective, Japanese resistance be-

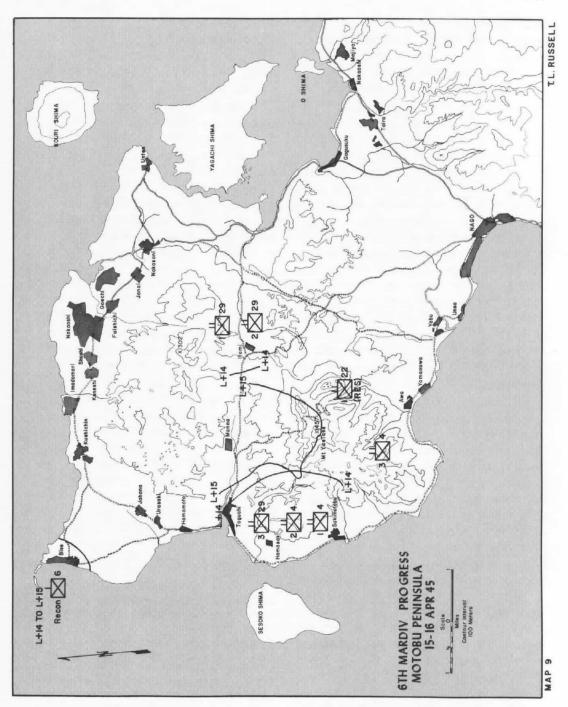
⁷² The piece, however, was not destroyed as the Japanese had employed their familiar tactic of firing three or four rounds from a position at the mouth of a cave, and then withdrawing the weapon back into the tunnel, where counterbattery fire could not reach it. 2/4 SAR, Ph I&II, p. 5.

⁷³ Col William J. Whaling ltr to CMC, dtd 16Dec47, hereafter Whaling ltr.

^{74 29}th Mar SAR, Ph I&II, p. 2.

⁷⁵ Ibid.

⁷⁶ CO, USS Colorado (BB-45) Rpt, ser 002, dtd 6Jun45, p. 29 (OAB, NHD).



310-224 O - 69 - 11

came markedly stiffer. From caves and pillboxes emplaced in dominating terrain, the enemy poured down effective fire as the assaulting units climbed the steep mountainside. (See Map 9.)

As 3/29 pushed forward some 900 yards to the east and south, it engaged in numerous fire fights while it received intense machine gun, mortar, and artillery fire. An enemy strongpoint on Hill 210, 500 yards to the battalion right front, held up the advance. In addition to well-dug-in machine guns and mortars, the position also contained the mountain gun that had been pinpointed the day before. For the second day, attempts were made to destroy this devastating weapon with naval gunfire and artillery, as well as air strikes which employed 500-pound bombs and napalm. Despite these efforts, the piece continued functioning and causing considerable damage.

All along the line, bitter fighting ensued as 2/4 again bore the brunt of the rugged going in attempting to capture the high ground dominating the right flank. Although it jumped off with three companies abreast (less one platoon in battalion reserve), 2/4 was able to make only small gains against intense small arms fire. After a day's fighting, the battalion managed to place two companies on Hill 200, while the third one, despite severe casualties (65, including 3 company commanders), eventually advanced three-fourths of the way up a hill to the right of 200. In order to establish a better position, Company G withdrew partway down the hill where it tied in with Company F. On the right of the regimental line, a 200-yard gap between the 2d and 1st Battalions was

covered by fire. In the late afternoon, in the area immediately southwest of Yae Take, 1/4 finally seized a key hill mass from which it had been driven back earlier in the day.

When the attack ceased at 1630, the center and right battalions were on their objectives and 3/29 was slightly behind them, organizing ground favorable for defense. During the day, resupply operations and the evacuation of the mounting number of casualties over the tortuous terrain became more and more difficult, and the troops had become very tired. Nonetheless, many caves had been sealed and there were 1,120 enemy dead counted. Colonel Udo apparently foresaw defeat; that night he decided to resort to guerrilla operations and also to move his command to the mountain strongholds of northern Okinawa by way of Itomi.⁷⁷

The 4th Marines knew by this time that it was attacking a force of at least two companies which had organized the terrain to their best possible advantage. Moreover, it became apparent that the Japanese had oriented their defenses to face the anticipated direction of the attack. Owing to these circumstances, and since the advance was still toward friendly troops and artillery, it was decided to contain Udo's mountain force and envelop his defenses by a flanking

⁷⁷ Okinawa Operations Record, p. 138. "During the period 16-19 April while pressure was being applied to the Udo force on Mt. Yae Take a considerable number of the enemy either were directed to disband and directed to infiltrate through our lines or were cut off by our columns. They followed the natural line of drift, were engaged by our CP at Itomi, particularly at night. Many were killed at our perimeter defenses." Whaling ltr.

action from the south; this shifted the direction of the main Marine effort to the north. Implementing these decisions, 3/4 reverted to regimental control and was to be committed in the attack the next day, and 1/22 was ordered into division reserve at Awa.

On 16 April, the 6th Marine Division was deployed to wage a full-scale attack on the enemy from three sides. (See Map 9.) As the 29th Marines continued pressuring in from the east, the 4th Marines with 3/29 would complete the squeeze play from the west and southwest. A juncture between the 4th and 29th Marines would be effected when 1/22 sent strong patrols north into the gap between the two regiments. Each of these three principal assault elements was assigned an artillery battalion in direct support. The artillery was so deployed that the fires of two battalions of the 15th Marines, one company of the 1st Armored Amphibian Battalion, and a battery of the 7th 155mm Gun Battalion could be placed in any of the three zones of action.78

In the 4th Marines zone, 3/29 was to seize the high ground 500 yards to its front, including the redoubtable Hill 210. To the right of this battalion, 2/4 was to remain in position and support the attacks of Wright's 3/29 and Beans' 1/4 by fire, while units on the right flank of 1/4 wheeled to the north. The 3d Battalion, 4th Marines, was to attack to seize the division objective, establish contact with 1/4 on the left, and to protect the right flank until 1/22 drew abreast of the line. Weapons Company, 4th Marines, organized as an infantry

company, 79 was ordered to patrol thoroughly the right rear of Beans' and Wright's battalions, since 1/22 was not scheduled to start from Majiya until first light.

Because of resupply difficulties,⁸⁰ the attack did not resume until 0900 on the 16th. By 1200, 3/29 had seized its objective with a perfectly executed basic maneuver, a single envelopment. As the attack began, Company H, on the 3/29 right flank, faced Hill 210 frontally. Company G in the center was ordered to break contact with Company I on its left and to make an end-around play assaulting the enemy from the south. A Company H support platoon moved into the gap left by G and supported that company by fire, as did 2/4 from its commanding position on the right.

Supporting fires effectively neutralized the Japanese defenders and kept their heads down until Company G Marines had gained the top of 210 and swarmed over the forward slope. Grenades and demolitions blasted the shocked enemy from their caves and

⁷⁸ 15th Mar SAR, Ph I&II, chap VII, n.p.

¹⁹ 4th Mar SAR, Ph I&II, p. 14.

^{80 &}quot;Supply and evacuation soon became a difficult problem. The road net was far from adequate, and engineers were working feverishly to build new roads where necessary. However, the rugged terrain prevented them from catching up with the infantry, and usually the last 500 to 1,500 yards of the trip of the chow, ammunition, and water from the forward dumps to the front lines could be negotiated by no other means than manpower. For the next three days this was the case. Division sent up as many replacements from the division pool as could be spared. Battalion headquarters companies were used. Support platoons were used. Evacuation of wounded men was equally difficult if not more so." 4th Mar SAR, Ph I&II, p. 13.

they retreated hastily, pursued all the while by effective fire from both the assault and support units. In capturing this objective, the Marines had silenced the troublesome mountain gun and killed 147 of the enemy. The positions of Companies H and G were now inverted, with Company H in the center of the line and G on the right flank firmly holding Hill 210.

While 3/29 was securing its objective, 1/4 completed its pivot northwards and had established contact with 3/4. Well to the rear, Myers' 1/22 advanced to cover the open 4th Marines flank. With 3/29 and 2/4 solidly established as landlords of the high ground facing east, 1/4 and 3/4 looked north in positions at a right angle to the other two battalions. When the attack resumed a half-hour later, 3/29 and 2/4 remained in position providing fire support to the advancing 1/4 and 3/4. At this time, the formidable Mount Yae Take was in the 1/4 zone.

The 1st Battalion moved out with Company A on the left attacking frontally up one nose, and Company C working up a draw on the right. Progress up the steep slope was arduous and not helped by enemy small arms fire, light and scattered though it was. As Company A reached the crest, the Japanese met it with withering fire at very close range. In the face of the rifle, machine gun, grenade, and knee mortar ⁸¹ drumfire, the Marines withdrew below the summit, and in turn, employed their own 60mm mortars and grenades against the enemy entrenched on the

reverse (north) slope. The battle waged fiercely at close quarters as neither side was able to hold the height for long. At last the tide turned in the Marines' favor, helped mainly by supporting fires of 2/4 coming from the high ground overlooking the enemy.

The victory was not bought cheaply; even though the two companies possessed Yae Take, the situation was critical. Over 50 Marine casualties had been sustained in the assault and the ammunition supply was nearly spent. It also appeared that the Japanese were regrouping for a counterattack. Fortunately, effective 15th Marines artillery fire and the excellent mortar and machine gun support of 2/4 held the enemy in check until ammunition could be brought up.

Recalling this phase of the battle for Mount Yae Take, the operations officer of the 4th Marines wrote:

If the supply problem was difficult before, it was a killer now. That 1.200-foot hill looked like Pike's Peak to the tired, sweaty men who started packing up ammunition and water on their backs. Practically everyone in the 1st Bn headquarters company grabbed as much ammunition as he could carry. A man would walk by carrying a five-gallon water can on his shoulder and the battalion commander would throw a couple of bandoleers of ammunition over the other! . . . The Battalion commander, on his way up to the front lines to get a closer look at the situation, packed a water can on his way up. Stretchers also had to be carried up, and all hands coming down the hill were employed as stretcher bearers.82

Additional assistance in resupply and evacuation was afforded the 1st Bat-

⁸¹ "Knee mortar" was a misnomer Americans commonly applied to the Japanese grenade launcher.

⁸² Bergren, "School Solutions," p. 6.

talion when Company K, coming up from the rear in late afternoon to revert to the control of 3/4, took out the 1/4wounded and returned with water and ammunition. The resupply of the 1st Battalion occurred just in time, for at 1830, an hour after Yae Take had been seized, the enemy reacted with a fanatic Banzai charge across the battalion front. An estimated 75 Japanese made up the wildly attacking group, but again the supporting fires of artillery and 2/4stemmed the rush and virtually annihilated the force. As the Marines dug in for the night, Mount Yae Take was held securely.

Lieutenant Colonel Beans' battalion consolidated its holdings in the afternoon while receiving small arms and mortar fire. On the left, Company B was committed to tie in 3/4 with the 1st Battalion. Because its progress was slowed more by the terrain than the enemy, 1/22 on the right was unable to gain contact with either the 4th or the 29th and established a defense perimeter for the night.

While the 4th Marines was storming Yae Take, Colonel Whaling's regiment maintained unrelenting pressure against the enemy's rear positions. As the attack rolled forward, the Japanese resisted stubbornly from log-revetted bunkers and occasional concrete emplacements, and from machine gun, mortar, and artillery positions concealed in ravines and in caves on the heights.

In this phase of the 6th Division's northern campaign, the Japanese exhibited their well-known ability to exploit the terrain and gain maximum benefit from weapons emplaced in caves

and pits and concealed by natural camouflage. Of all the weapons that the enemy employed effectively, his use of the 20mm dual-purpose cannon was most noteworthy. Marine battalion CPs received a daily ration of fire from these weapons, and all roads and natural avenues of approach were covered. Any Marine attempt to move over these easier routes often proved disastrous.

Since there was no alternative, "the method of reducing the enemy positions followed a pattern of 'ridge-hopping'," 83 in which all supporting arms covered the attacking force as it enveloped hostile defenses and reduced them in detail. In some cases, the 29th discovered abandoned positions and weapons, suggesting that the Japanese determination to resist was considerably diminished when attacked on the flank. The action in the 29th Marines zone was characterized by simultaneous attacks which, in effect, consisted of a series of local patrol actions to seize critical positions, followed by mopping-up activity within the area.

A heavier-than-usual artillery preparation was laid down before the jump off on the morning of 17 April. (See Map 10.) At 0800, the 29th Marines began an advance to join up with the 4th Marines along the Itomi-Toguchi road. From here, the two regiments would then sweep northward abreast of each other. Moving out over difficult terrain against light resistance, 1/29 made slow progress, but by 1300 had secured its objective, the highest hill in its area.

The enemy positions which confronted 1/29 were on the crest and face of this

^{83 29}th Mar SAR, Ph I&II, pt VII, p. 5.

hill and presented a problem in precision naval gunnery to the *Tennessee*, whose line of supporting fire was almost parallel to the target. As troops rapidly advanced, the ship's main and secondary batteries delivered such an intense bombardment that the hill was taken without Marine casualties. On the way to the top, the infantry killed 8 Japanese and 32 more on the crest itself, but the huge craters produced by the *Tennessee's* guns contained in excess of 100 more enemy dead.⁸⁴

Within an hour after 2/29 had resumed its attack, some 50 enemy troops had been flushed out and were observed fleeing to the northwest. Shortly after. the battalion was able to move forward against negligible opposition, stopping only to destroy large enemy stores of equipment, ammunition, and supplies. Before noon, physical contact had been established with 1/22, which had reduced the positions met in its zone and had captured a considerable amount of enemy clothing and ammunition. After having made contact with the 4th Marines on its left, 1/22 was pinched out of the line and withdrew to Awa, where it set up defenses for the night.

The first missions flown by TAF squadrons in support of Marine ground forces during the Motobu campaign struck enemy targets early in the morning of the 17th. At 1000, eight VMF—322 aircraft attacked and destroyed

Manna. Upon completion of that mission, the flight was radioed by the ground commander that "the town was wiped out. One hundred per cent of bombs and rockets hit target area." ⁸⁵ VMF-312, -322, and -323 flew a total of 47 sorties during the day. In the afternoon, one mission of eight planes was cancelled when the assigned target was overrun by Marine infantry. ⁸⁶

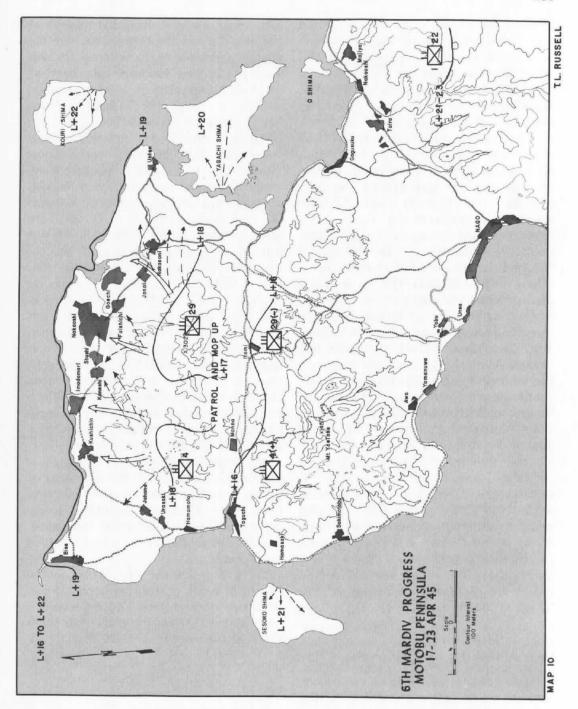
As it still faced a critical supply shortage on the 17th, the 4th Marines did not launch its attack until 1200, after replenishment. Then the advance toward the Itomi-Toguchi road was resumed with the 1st and 3d Battalions on the right. In reverse of the previous day's situation, 2/4 and 3/29 on the left faced east at a right angle to the front of the other two battalions in assault. They were, therefore, ordered to remain in place and to support the assault from present positions until the attacking units masked their fires.

The attacking element made rapid progress as their downhill path was blocked only by isolated enemy stragglers. Without too great an effort, the Marines overran elaborately fortified positions, intricate communications systems, and bivouac areas. The hastily departing enemy left behind a scene of undisciplined retreat—for bodies and military paraphernalia were strewn all over the area. Large stores of equipment, food, weapons, clothing were either captured or destroyed. As 1/4 swept across the 3/29 front, 2 8-inch naval guns, 5 artillery

⁸⁴ In appreciation of this naval gunfire support, General Shepherd sent to the Commander, Northern Attack Force, a message, which stated in part: "... the effectiveness of your gunfire support was measured by the large number of Japanese encountered. Dead ones." Quoted in VAdm Lawrence F. Reifsnider ltr to CMC, dtd 21Mar55.

⁸⁵ ADC Daily Intel Sum, 161800 to 171800, dtd 17Apr45, hereafter ADC IntelSum with date.

⁸⁶ Ibid.



pieces, 8 caves full of ammunition, and over 300 dead Japanese were found before the Company G position on Hill 210.87 Although the 1st Battalion met but few of the enemy during the day, Hochmuth's 3d Battalion killed 56 without losing a Marine.88

After their attack axes had shifted northward, the 4th and 29th Marines made contact with each other in late afternoon on the high ground overlooking the Itomi-Toguchi road. At that time, 2/29 was withdrawn from the line to clear out any bypassed enemy pockets in the regimental zone. By the end of 17 April, a review of that day's operations indicated that the enemy was unable to maintain his position and was, in fact, attempting to retreat in order to escape annihilation. There was little doubt that the 6th Marine Division had broken the back of enemy resistance on the peninsula, an assumption that was confirmed when an enemy map captured by the 4th Marines showed that the Yae Take position was the only organized Japanese defense on Motobu.

After four days of vigorous fighting, activities on the 18th were confined to reorganizing, resupplying, and consolidating the gains of the previous day, and patrolling the Itomi-Toguchi road. (See Map 10.) In an attempt to prevent the further escape of any of the enemy and to destroy his trenches and camouflaged emplacements in front of the lines, at 0750, four VMF-312 planes attacked targets with general purpose (GP) and napalm bombs, rockets, and then strafed the smoking positions. The

ground troops later reported that all of the hits were in the target area and the enemy trenches were completely destroyed. During the rest of the day, VMF-312 and -322 flew 12 additional sorties in support of General Shepherd's troops.⁸⁹

The now-bypassed 3/29 was detached the 4th Marines and moved around the base of the peninsula by truck to rejoin its parent organization at Itomi. In the same way, 1/22 rejoined its regiment at Majiya. In the 4th Marines area, the 1st Battalion went into reserve, bivouacking near Manna. Upon its reversion to regimental control, 3/29 took up blocking positions on the right flank, north of Itomi, to prevent any enemy escaping to the east. The 29th Marines left flank was pushed northward to straighten out the division lines. As 3/4 conducted local patrols, the 2d Battalion patrolled the area through which the 1st and 3d Battalions had attacked the previous day. Resupplying the assault regiments continued to be difficult for the enemy had thoroughly mined the area now held by the division and had denied the Marines use of the Itomi-Toguchi road by digging tank traps there. In addition, many trees had been felled across the road, which was pockmarked with numerous shell craters.

On L plus 18, the final drive to the northern coast of the peninsula began with the 4th and 29th Marines abreast. (See Map 10.) Preceding the 0800 jump off, four Corsairs from VMF-312 struck at a hillside containing gun emplacements and strongpoints that opposed the ground attack. Again napalm, GP

^{87 3/29} SAR, Ph I&II, p. 4.

⁸⁸ 1/4 SAR, Ph I&II, p. 6; 3/4 SAR, Ph I&II, p. 7.

⁸⁹ ADC IntelSum, 18Apr45.

bombs, rockets, and strafing attacks were employed to ease the infantry advance. When the Marines pushed forward against negligible resistance, they came across elaborate cave and trench systems filled with numerous enemy dead, undoubtedly the victims of the artillery, naval gunfire, and air bombardments. All organized resistance ended on Motobu Peninsula when the 4th and 29th Marines gained the north coast on 20 April. General Shepherd assigned garrison and patrol sectors to his units on Motobu; 90 at the same time, mopping-up operations continued in the rest of the IIIAC zone.


In the course of the fighting for the peninsula, the 6th Marine Division had sustained casualties amounting to 207 killed, 757 wounded, and 6 missing in action. The Marines counted over 2,000 Japanese dead, men who had forfeited their lives while defending their positions with a tenacity that was characteristic.

Of the 6th Division drive up the isthmus and into the peninsula, Brigadier General Oliver P. Smith noted:

The campaign in the north should dispel the belief held by some that Marines are beach-bound and are not capable of rapid movement. Troops moved rapidly over rugged terrain, repaired roads and blown bridges, successively opened new unloading points, and reached the northern tip of the island, some 55 miles from the original landing beaches, in 14 days. This was followed by a mountain campaign of 7 days' duration to clear the Motobu Peninsula.91

^{90 6}th MarDiv OperO 41-45, dtd 20Apr45.

⁹¹ Smith, Personal Narrative, p. 82.



USS ENTERPRISE is hit on 14 May 1945 by a Kamikaze which dove out of low cloud cover. (USN 80-G-331011)



TRACERS fill the sky as AAA gunners repulse a Japanese raid over Yontan Airfield. (USMC 118775)

Phase 1 Continued

PROGRESS OF LOGISTICAL SUPPORT 1

Shortly after the L-Day landings, Radio Tokyo predicted that the beachhead on Okinawa would be wiped out.2 From L-Day on, the impressive flow of troops and supplies ashore gave little support to this optimistic enemy forecast, however, as the Tenth Army hold on the island rapidly tightened. While the assault units fanned out to gain assigned initial objectives, battalion shore party commanders assumed control of their beach sectors. During L-Day, successively higher command echelons landed, and, by nightfall, divisions had assumed control of shore party operations.

A coral reef extending the length of the beaches was the only real obstacle to early unloading operations. During floodtide, a steady procession of DUKWs and LVTs shuttled cargo across the reef, and only within this 4-to-5 hour period of high tide could ships' landing craft make runs directly to a

few scattered places on the beaches. Low tide, however, exposed the coral outcroppings, and necessitated the establishment of offshore transfer points to maintain the flow of supplies to the beach. Barge cranes required at the transfer points to transship cargo were not available in appreciable numbers until L plus 2.

Increasingly intense Kamikaze raids posed a threat to the transport groups and caused delays in the buildup of supplies ashore. Additionally, the unexpected rapid infantry advances disrupted the unloading schedule. Meanwhile, shore party officers faced such other problems as the lack of suitable beach exits and the scarcity of engineering equipment to prepare them. Another critical matter of note was the shortage of transportation to clear the beaches of supplies. As the volume of cargo being landed increased, the number of trucks available for hauling to inland dumps decreased. According to the operation plans, organic assault division motor transport was to have supported the efforts of the shore parties initially. When frontline troops began to outdistance their support elements, the divisions were forced to withdraw their trucks

¹ Unless otherwise noted, the material in this section is derived from: CNO Record; CTF 51 AR; Tenth Army AR.

² IIIAC G-2 PeriodicRpt No. 2, dtd 3Apr45.

from the beaches to resupply forward assault units.3

The effort beginning on L-Day to bridge the reef barrier off the Hagushi beaches bore fruit by 4 April. In place opposite Yontan airfield on Red Beach 1 were ponton causeways that had been side-lifted to the target by LSTs. Earth fill ramps were constructed across the reef to Purple Beach 1 and the Orange Beaches near Kadena. Within the mouth of the Bishi Gawa, close to Yellow Beach 3, a small sand bar had been cleared of surface obstructions and enlarged. A loop access road was then cut through the beach cliff to the bar by engineers with Seabee assistance. As soon as these facilities were ready, cargo from landing craft as large as and including LCTs, could be unloaded directly over the two causeways and the improved sand bar.4

A total of 80 self-propelled barges, also side-carried to Okinawa, was in use constantly from the beginning of unload-

ing operations. The barges were employed in various ways, essentially at the discretion of the division commanders. One barge was assigned to each LST(H) as a landing float onto which the bow ramps of the landing ships were dropped to ease the transfer of casualties from small boats or amphibians. The majority of the barges served as floating supply dumps. These were particularly valuable for supplying critical items to the units ashore at night when cargo ships carrying needed supplies retired from the transport areas.

IIIAC mounted cranes on 12 of these self-propelled units and positioned them at the reef where netted cargo was transferred from boats to LVTs or DUKWs for the final run to inshore dumps. Referring to the demonstrated success of this method, one Marine shore party commander commented:

This was the [1st Marine Division's] innovation, first practiced successfully at Peleliu. Two of these barge-mounted cranes were loaned to [the] 6thMarDiv on [L plus 1] to facilitate their cargo handling, and XXIV Corps took up the method. That method accounted for the comparative lack of clutter on the 1st MarDiv beaches. That [the 1st Marine] Division had no beach dumps is a fact of prophetic import for future operations, for I believe establishment of such will invite their destruction in an assault landing. 5

Encouraged by the satisfactory tactical picture, Admiral Turner authorized the use of floodlights and night unloading on all beaches starting 2 April, and directed that ships' holds be cleared of all assault cargo immediately. On the same day, he ordered that the personnel

³ During logistics planning, it was assumed that, because of the immensity of the ICE-BERG operation and the number of forces and equipment involved, there would be a commensurately huge consumption of fuels and lubricants (Class III supplies) by both ground and aviation units. Therefore, supplies for the construction of bulk storage facilities, and offshore pipelines to connect with tankers, were loaded for early delivery. Because the initial advance was so rapid and the resultant consumption of motor fuel unexpectedly high, the construction of these bulk handling facilities was expedited. Beginning 19 April, gasoline and diesel fuel was pumped to dumps from beached large gasoline barges. Four days later, tankers began pumping Class III supplies ashore; by 26 April, bulk storage facilities for aviation fuel had been established at Yontan and Kadena airfields. Blakelock ltr 1965.

⁴ Ballance ltr.

⁵ Ibid.

PHASE I CONTINUED 159

and equipment of the aviation engineer battalions and the MAGs be expeditiously unloaded. On 3 April, General Geiger recommended to Turner that all priorities established for LSTs unloading over IIIAC beaches be suspended until every member of the airfield head-quarters, service, construction, and maintenance units had arrived ashore.

Planned unloading priorities were upset, however, by Tenth Army insistence on getting Yontan and Kadena airfields operational at the earliest possible time, and by General Buckner's authorization on L plus 2 for corps commanders to bring garrison troops ashore at their discretion. Those on board control vessels and shore party personnel soon viewed many situations wherein low priority units and equipment intermingled with the shoreward flow of essential assault materiel. This interruption of supposedly firm unloading schedules was due, in part, to the natural desires of ships' captains to unload their vessels and to clear the vulnerable Hagushi anchorage as quickly as possible. The inadequacy of the motor transport available to the shore parties and the radical change in the unloading priorities, however, forced many ships to stand off shore with half-empty holds while awaiting the return of boats which were, meanwhile, stacked up at the control vessels.

Further complicating the critical control problem were the efforts of individual landing boat coxswains who, disregarding their instructions, attempted to "get to the beaches at all costs." Commenting on this matter, one transport group commander said:

There seemed to exist on the part of most coxswains an almost fierce determination to be first ashore with their individual boats, regardless of the orderly assignment to unloading points, which it is the function of the control vessel to carry out. Coxswains simply would not follow orders to form and remain in cargo circles, but jockeyed for positions of advantage from which to come along side the control vessel. Many even attempted to ignore the control vessel and bypass it, proceeding directly to whatever beach they had a preference for.⁶

Despite this, the control of ship-toshore traffic was probably handled better at Okinawa than in previous Pacific operations, except those at Peleliu and Iwo Jima. After observing the assault landings in the Marianas, Admiral Turner was convinced that only "the most experienced personnel obtainable should be used in the Control Parties for assault landings." 7 Consequently, the key members of the control groups which operated in the Palaus and Bonins served on board the control vessels at Okinawa, where their collective experience helped make ICEBERG a more efficient operation.

Although the ship-to-shore cargo transfer procedures were soon ironed out, problems at the beaches still existed. Organization of the northern landing beaches, for example, progressed slowly. In a critical but friendly evaluation of Marine shore party operations, experienced British observers stated that:

There seemed to be little or no traffic control, no sign posting of roads or dumps, and no orderly lay-out of the beach areas. It has been said already that the speed of advance inland outran the landing of

^e CNO Record, chap 7, p. 55.

⁷ CTF 51 OpRpt FORAGER, dtd 25Aug44, Recommendations, p. 2.

vehicles. The rapid landing of [motor transport] therefore became an imperative need and there is no doubt . . . that the rate of landing could have been greatly accelerated by proper organization. For instance, although vehicles were able to wade ashore at low tide on Yellow 2, they were only using one exit. This had no beach roadway on it, although its gradient and surface were such that a tractor was frequently required to pull vehicles through it. This considerably retarded progress. (It was noted both here and at other beaches that where beach matting had been laid down, it had usually been cut up by tractors. Separate exits for wheels and tracks is not one of the Marine Shore Party rules!)

It is easy to be critical, but the general impression remains that unloading organization in this sector was insufficiently flexible to cope with the unexpected military situation. However, the Shore Party work in this Corps [IIIAC] must be judged by results, and the fact is that after L-plus 1 day, no serious criticism of the unloading progress was made by the Corps Commander.8

The planned and orderly transition of shore party control to progressively higher troop echelons continued as the beachhead expanded. On 3 April, the XXIV Corps commander took charge of the southern beaches, and, three days later, the commander of the III Amphibious Corps Service Group assumed control for the unloading of the Marine divisions. After a conference of re-

sponsible fleet and troop logistics officers on board Admiral Turner's flagship on 8 April, arrangements were made for Tenth Army to take over all shore party activities on the Hagushi beaches the following morning. Major General Fred C. Wallace, the Island Commander. was placed in charge and his 1st Engineer Special Brigade was directed to assume control of all beaches, with the exception of the one which had recently been opened at Nago. In order to operate a much-needed forward supply dump for the far-ranging infantry units of the 6th Marine Division, the IIIAC Service Group retained control of this northern landing point.

Many of the shore party troops in the IIIAC zone of action were from replacement drafts. They had trained with the divisions as infantrymen and accompanied the assault echelon to the target. Until needed to replace casualties in the combat units, these Marines fulfilled a vital function while assigned to shore party and ships' working parties.

Although the weather remained perfect until the afternoon of L plus 3, heavy rain and winds during that night and most of the following day hampered unloading activities. With the abatement of high winds on 6 April, a stepped-up

ice group especially established for the landing on Guam, a like unit was organized for ICE-BERG. Its mission was to operate all of the IIIAC shore installations and facilities required for debarkation, supply, and evacuation activities, and to provide local security in the service area. About 1 February 1945, the staffs of this service group and the Corps Shore Party assembled at Guadalcanal. Officers for these staffs came from IIIAC headquarters, FMFPac, and Tenth Army, and, on a temporary duty status, from the 1st and 6th Marine Divisions. IIIAC AR, chap 3, p. 21.

⁸ British Combined Operations Observers POA Rpt to Chief of Combined Operations Representative, British Joint Staff Mission, Subj: Operations for the Capture of the Okinawa Gunto, dtd 18Apr45, p. 16 (OAB, NHD), hereafter British Observers Rpt.

^o Based on the post-operation recommendations of Lieutenant Colonel Francis M. McAlister, the commander of the Marine corps serv-

PHASE I CONTINUED 161



YELLOW BEACH 3 on L plus 2. As soon as LCTs and LCVPs are unloaded, others arrive to take their place. (USMC 118214)



CAUSEWAYS relieve logistical problems as tons of supplies are transported inland. (USMC 118304)

unloading pace resulted in the emptying of 13 APAs and AKAs, and 60 LSTs. The day before, in the midst of the storm, 32 empty cargo and transport vessels left the target area. Between L-Day and 11 April, when the first substantial increment of garrison shipping arrived, unloading over the Hagushi beaches was confined primarily to assault shipping. By noon of 11 April, 532,291 measurement tons of cargo had been unloaded, an amount greater than had been put ashore during the entire course of the Marianas campaign. 10

SECURING THE EASTERN ISLANDS AND IE SHIMA 11

Since the rapid sweep of the Tenth Army had cleared the shoreline of Chimu Wan and a large section of the upper portion of Nagagusuku Wan by 5 April, Admiral Turner was anxious to utilize the beaches and berths on the east coast as soon as possible. Although minesweepers were clearing the extensive reaches of both anchorages, before unloading operations could be safely started the Japanese strength on the six small islands guarding the mouths of

the two bays had to be determined. To acquire this information, the FMFPac Amphibious Reconnaissance Battalion was attached to the Eastern Islands Attack and Fire Support Group and assigned the mission of scouting the islands. (See Map 11.)

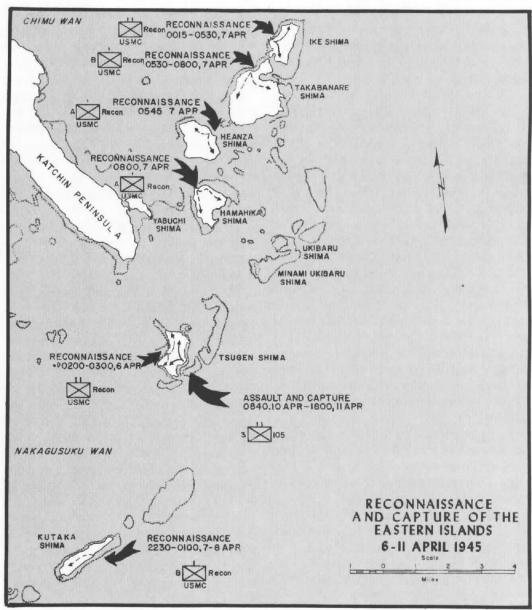
Tsugen Shima, the only island suspected of being heavily defended, was the first target of the battalion. Although Tsugen is relatively small, its position southeast of the Katchin Peninsula effectively controls the entrances to Nakagusuku Wan, Aerial observers reported that the village of Tsugen and the high ridge overlooking it contained extensively developed strongpoints. After midnight, early on 6 April, highspeed APDs carrying the battalion arrived off the objective, and Companies A and B embarked in rubber boats to land on the western coast of the island at 0200. Just a short way inland from the landing point, four civilians were encountered; two were made prisoner, but the other two escaped to alert the garrison.12

Enemy reaction came almost immediately. Company A began receiving machine gun fire from the vicinity of Tsugen, while Company B was similarly taken under fire from a trench system in the northwest part of the island. Japanese mortars soon found the range of the landing party, whereupon the Marines withdrew to the beach under an unceasing shower of shells. Since the battalion assignment was to uncover enemy opposition and not engage it Major Jones reembarked his unit at

^{10 &}quot;The first garrison shipping to arrive carried assault cargo that could not be lifted in the assault shipping" and, by 15 April, 577,040 measurement tons of cargo, mostly assault supplies, had been unloaded against an estimated beach capacity of 529,070 measurement tons. Blakelock ltr.

¹¹ Unless otherwise noted, the material in this section is derived from: CTF 52 AR; CTF 53 AR; 27th InfDiv OpRpt; 77th InfDivOpRpt, Ie Shima; PhibReconBn AR; LtCol Max Myers (ed.), Ours to Hold It High: The History of the 77th Infantry Division in World War II (Washington: Infantry Journal Press, 1947), hereafter Myers, 77th InfDiv Hist.

¹² Company B had rejoined the battalion on 3 April after its release at Iwo Jima by V Amphibious Corps.



MAP II

T.L. RUSSELL

0300. Although the Japanese claimed an easy victory over an "inferior" force, ¹³ the scouts had accomplished their mission. Company A lost two Marines killed and eight wounded.

On the evening of 6 April, Major Jones' men resumed their investigation of the rest of the islands in the offshore group. At 0015 on 7 April, the entire battalion landed on Ike Shima, the northernmost island. When no sign of enemy troops or installations and only one civilian was discovered there. Company B went on to Takabanare Shima. Landing at 0530, it discovered that 200 thoroughly frightened Okinawan civilians were the island's only inhabitants. At about the same time, two platoons of Company A went to Heanza Shima and, using their rubber boats, crossed over to Hamahika Shima. Daylight patrols confirmed the absence of enemy soldiers, but 1,500 more civilians were added to those already counted. These islands were occupied later in April by 3/5.14

After nightfall on 7 April, Company B reboarded its APD, which then circled Tsugen Shima to land the Marines on Kutaka Shima, opposite enemyheld Chinen Peninsula. As the company paddled in to shore, the heavy surf capsized three of the boats and one man drowned. The island had neither enemy troops, installations, nor civilians, and the scouts withdrew shortly after midnight.

While the reconnaissance battalion was searching the rest of the Eastern Islands on 7 April, UDT swimmers checked the proposed landing beach on

the east coast of Tsugen Shima preparatory to the assault there. The capture of the Eastern Islands had been assigned to the 27th Infantry Division as its part in Phase I of the Tenth Army preferred invasion plan. The information gained from the 6-7 April reconnaissance indicated that commitment of an entire division was not warranted, and only one regiment was assigned for the operation.¹⁵

As the main body of the Army division was landing over the Orange beaches near Kadena on 9 April, the ships of the 105th RCT were rendezvousing at Kerama Retto with the command ship of the Eastern Islands Attack and Fire Support Group. The assault unit selected for the landing on Tsugen was 3/105, while the other two battalions of the RCT were designated floating reserve to be called up from Kerama if needed. Although Tsugen had been pounded intermittently by air and naval gunfire since L-Day, the ships' guns again blasted the island on 10 April, the day of the landing. Initial resistance was light when the soldiers landed at 0839, but the enemy, strongly entrenched in the stone and rubble of Tsugen, soon engaged the invaders in a day-long fire fight. The battle continued throughout the night, during which time the Army battalion sustained many casualties from the incessant enemy mortar fire coming from the heights above the village.

At daylight on the 11th, the rifle companies of 3/105 made a concerted

¹³ Okinawa Operations Record, pp. 72-73.

^{14 1}st MarDiv G-3 Jnl, 17-23Apr45.

¹⁵ In response to General Hodge's request, on 8 April General Buckner ordered the remainder of the 27th Division landed on Okinawa to reinforce the XXIV Corps offensive.

PHASE I CONTINUED 165



MARINE RECONNAISSANCE personnel prepare rubber boats for landings on Eastern Islands. (USMC 120002)



DOMINATING Ie Shima is Iegusugu Yama, beyond which are the airfields—the primary objectives of the operation. (USN 80-G-315059)

against stubborn opposition attack which gradually died out. Organized resistance was eliminated by 1530, and the battalion was ordered to embark shortly thereafter to join the rest of the regiment at Kerama Retto. In a day and a half of fighting, the battalion lost 11 men, had 80 wounded, and 3 missing.16 An estimated 234 Japanese were killed and no prisoners were taken. The seizure of Tsugen Shima opened the approaches to Nakagusuku Wan, and ensured that XXIV Corps would receive supply shipments over the eastern as well as the western beaches. This operation also uncovered beaches in Chimu Wan which were developed by the Seabees and used for unloading the LSTs which brought construction supplies and equipment from the Marianas. This action relieved the load which had been placed on the Hagushi beaches, expedited base development, and hastened the building of additional unloading facilities.17

In its rapid advance leading to the capture of the Motobu Peninsula, the 6th Marine Division demonstrated that Okinawa north of the Ishikawa Isthmus could be taken by an attack overland. ICEBERG commanders were forced in turn to reappraise the original plans for Phases I and II. They found that naval requirements were now reduced to resupply and fire support operations, and that the ships which might have been needed for an amphibious assault of Motobu Peninsula-a possibility considered in all advance planning-were now available for the capture of Ie Shima. Losing no time, Admiral Turner

issued the attack order directing the seizure of the island and its vital airfield, and designated the Northern Attack Force commander, Admiral Reifsnider, as Commander, Ie Shima Attack Group.

Ie Shima was important because its size and physical features permitted extensive airfield development. Three and a half miles northwest of Motobu Peninsula, the island plateau mostly flat land, broken only by low hills and scattered clumps of trees. Located in the middle of the eastern part of the island was a rugged and extremely steep 600-foot-high limestone mountain, Iegusugu Yama, There were few obstacles to widespread construction of airdromes besides this promifeature. This terrain escaped the attention of neither Japanese nor American planners. The enemy had already laid out three runways, each a mile in length, on the central plateau, and the ICEBERG plan called for the expansion of these existing strips as well as the addition of others which would eventually accommodate entire wing of very-long-range fighter aircraft.

The landing force selected for the invasion was General Bruce's 77th Infantry Division. After the Keramas landing, this unit spent two weeks on board ship in a convoy which steamed in circles approximately 300 miles southeast of Okinawa. Without warning, on 2 April enemy aircraft dove out of clouds which had hidden their approach and crash-dived four ships (three of which were command ships), before antiaircraft fire could open up on the intruders. The entire regimental

^{16 27}th InfDiv OpRpt, p. 30.

¹⁷ Blakelock ltr 1965.

staff of the 305th Infantry was killed and wounded, and the total number of casualties listed in this one attack was 17 soldiers killed, 38 wounded, and 10 missing. Ten days after this disaster, the division was committed to land on 16 April, its second assault landing in less than a month. (See Map 12.)

Major Jones' Amphibious Reconnaissance Battalion was assigned to execute the first mission of the operation. His unit was directed to seize and occupy Minna Shima, a small crescent-shaped island lying 6,500 yards southeast of the main target. Two 105mm and one 155mm howitzer battalions from 77th Division artillery were to be emplaced there to provide supporting fires during the Ie Shima battle.

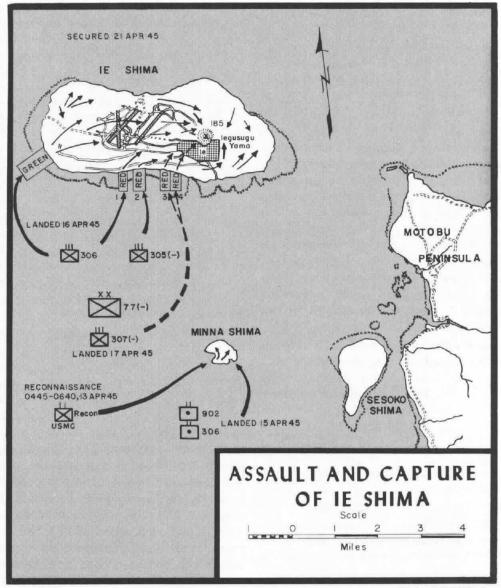
The Marine scouts landed at 0445 on 13 April and within two hours had swept the island. They discovered 30 civilians but found no enemy soldiers. The battalion remained on the island the rest of the 13th and, on the morning of the 14th, occupied positions from which it covered UDT preparations of the reef and beach for the landing of artillery. By noon of 14 April, Major Jones had reembarked his men on board the APDs. Three days later, the battalion was released from attachment to the 77th Division and attached to IIIAC.

As scheduled, the preliminary bombardment of Ie Shima began at dawn on 16 April and was stepped up at 0725 when missions in direct support of the landing were fired. Five minutes before S-Hour (as the landing time was designated for this operation), 16 fighter

planes made a strafing and napalm attack on the beaches while other fighters and bombers orbited over the island, ready to protect the attack group and support the ground assault.

Although there was little opposition to the landing, the troops experienced stiffening resistance by afternoon when enemy delaying groups, concealed in caves and fortified tombs, started to contest every yard of advance. For a period of six days, 77th Division ground forces struggled. Initially making only slight gains, in many cases, they fought handto-hand with defenders who contested every inch of ground. As the battle unfolded, it was found that Japanese defenses were centered about legusugu Yama and the small village of Ie, which lay at the foot of the southern slope of the mountain. A masterful camouflage job had been performed by the Ie Shima garrison, for nearly 7,000 people were concealed on the island. The mountain contained a maze of hidden firing positions; Ie itself had been converted into a veritable fortress. The ground approaching the mountain and the town was honeycombed with caves, tunnels, bunkers, and spider holes on which the Japanese had expended their great industry and defensive skills. The advance route to the core of enemy defenses was open land and uphill all the way, flanked by Japanese positions in the village and dominated by emplacements located in a reinforced concrete building on a steep rise facing the attacking troops. The infantry soon structure "Government named this House" and the terrain on which it stood "Bloody Ridge."

¹⁸ 77th InfDiv OpRpt, Ie Shima, p. 7.



MAP 12 T. L. RUSSELL

On 20 April, after a grim grenade and bayonet battle, the top of Bloody Ridge was finally gained and Government House taken. The island was declared secure on 21 April after the 77th Division had won a victory for which a heavy price was exacted; 239 Americans were killed, 879 wounded, and 19 missing.¹⁹ Japanese losses were 4,706 killed and 149 captured.

For the next four days, scattered Japanese and Okinawan soldiers were hunted down and, on the 25th, LSTs began shuttling units of the division to Okinawa, where their extra strength was needed in helping the XXIV Corps maintain pressure on enemy defenses in front of Shuri. Remaining in garrison on Ie Shima were the regimental head-quarters and the 1st Battalion of the 305th. This force was considered adequate to handle the rest of the cleanup operations in the island.

THE MARINES' "GUERRILLA WAR" ²⁰

The capture of Motobu Peninsula constituted the major portion of IIIAC

offensive operations in April. A lesser but continuing Marine task during the period was ridding the area of the pesky and omnipresent guerrillas. Irregulars attempted to harass, delay, and wear down American units by partisan tactics classically employed against patrols, convoys, or isolated detachments.

Once Yae Take fell and Marines advanced to the northernmost reaches of Okinawa, guerrilla activities increased in scope and intensity. Under the conditions offered by the rugged and primitive wilderness of the north, the lack of roads there, and a shortage of information, a modern force of superior strength and armament was unable to engage the guerrilla decisively in his own element.

In the southernmost area of the IIIAC zone, aside from picking off occasional stragglers. Marines were kept busy improving the road net, sealing burial vaults, and closing the honeycomb of caves. To the north, however, as advance elements of General Shepherd's fast-moving division approached Motobu Peninsula, and the lines of communication were extended progressively, guerrillas took advantage of the situation. During the night of 8-9 April, a group of marauders broke into the area of IIIAC Artillery, near Onna, and destroyed a trailer and a small power plant. Following this attack at dawn, other enemy groups attempted to north-south traffic disrupt through Onna by rolling crudely devised demolition charges down upon passing vehicles from the cliffs above.21

¹⁰ Tenth Army AR, Corrections by CG, 77th InfDiv, dtd 11Oct45. Amongst those killed during the 18 April fighting was Ernie Pyle, the renowned war correspondent. He was buried on Ie Shima in the 77th Division cemetery. The division erected a marker in his memory near the spot where he was shot by a Japanese machine gunner. Inscribed simply, the marker reads: "On this spot the 77th Infantry Division lost a buddy, Ernie Pyle, 18 April 1945." Myers, 77th InfDiv Hist, p. 265.

²⁰ Unless otherwise noted, the material contained in this section is derived from: IIIAC AR; IIIAC G-2 PeriodicRpts Nos 1-30, 1Apr-1May45; 1st MarDiv SAR; 1st MarDiv G-3 Jnl; 6th MarDiv SAR, Ph I&II; 6th MarDiv Jnl, Ph I&II.

²¹ Tenth Army G-2 Rpt No. 15, 10Apr45.



MARINE ROCKET LAUNCHERS in support of the drive south. (USMC 121342)



AWACHA POCKET, showing the gorge which was the scene of hard fighting by the $5 th \ Marines. \ (USMC\ 121104)$

In the south of the 6th Division zone, on 7 April the 7th Marines (less 3/7), in corps reserve at Ishikawa, was assigned to patrol tasks.²² The northern half of the regimental patrol sector was covered by Lieutenant Colonel John J. Gormley's 1/7, which had moved to Chimu, while Berger's 2d Battalion and certain designated regimental troops, in a perimeter defense around the bombed-out ruins of Ishikawa, had a related mission of patrolling north and inland from the village.²³

One 7th Marines task was warding off nightly infiltration attempts by individual or small groups of Japanese and Okinawan irregulars in search of food. Most of them were killed or wounded either entering the village or leaving it. The initial patrols in the region were without incident, but, as pressure was applied to Colonel Udo's force in the mountain fastnesses of Motobu Peninsula, the quiet that had prevailed in the supposed-rear zone was dispelled. On 12 April, a 2/7 patrol fell victim to a well-planned ambush on Ishikawa Take, the highest point on the isthmus. By the time that the entrapped Marines were able to pull out under cover of the fires of the regimental weapons company, 5 men had been killed and 30 wounded.

The next day, Lieutenant Colonel Berger sent two companies into the ambush zone and occupied it against only token resistance. In customary partisan fashion, the elusive guerrillas had departed the area, seemingly swallowed up by the heavy vegetation, deep gorges, and spiny ridges of the complex terrain.

After spending a quiet night on the twin peaks of the heights, the two companies, E and F, were withdrawn to approach the guerrilla lair from a different direction. While retiring, the Marines were fired upon from above by the reappearing enemy, and a number of men were hit. After circling to the far (west) side of the island and establishing a skirmish line, the two companies moved in on the commanding ground where the guerrillas were well dug-in and concealed. The irregulars were engaged, but "did not appear to be well organized." 24 Those of the enemy who escaped were hunted down by patrols.

This task proved to be painstaking and time-consuming, for the vegetation on the western slopes of Ishikawa Isthmus seriously hampered effective patrolling despite the fact that this section was the least precipitous in the neck of the island. Visibility off the trails frequently was limited to five feet, at most, by dense stands of bamboo and scrub conifer. Since flank security was impractical in this terrain, the war dogs accompanying the Marines proved a valuable asset in alerting their masters to enemy hidden in the undergrowth.25 Lack of roads and the difficult terrain here raised resupply problems which were solved by the organization of supply pack trains 26 to support 2/7

²² BGen Edward W. Snedeker ltr to CMC, dtd 10Mar55, hereafter Snedeker ltr II.

^{23 7}th Mar SAR, pp. 2-3.

²⁴ IIIAC G-2 PeriodicRpt No. 15, dtd 16Apr45.

²⁵ Capt Verle E. Ludwig memo for HistBr, G-3 Div, HQMC, dtd 28Oct54.

²⁶ Because of the difficulty of resupply under these conditions, a previous Tenth Army ban on the use of captured native horses was lifted.

patrols. Enemy resistance continued here for nearly two weeks, during which time Berger's Marines killed about 110 of the guerrilla force.²⁷

As the 6th Marine Division closed in on the main Japanese position in the Motobu heights, the tempo of guerrilla activity on the fringe of the battle increased proportionately. A daily occurrence at dusk was the harassing of artillery positions by irregulars, who caused the registration of night defensive fires to be delayed.28 When Major Pace's 1/15, in direct support of the 22d Marines, displaced to cover the infantry drive to the northernmost limit of the island, its perimeter was hit almost nightly by sporadic sniping and knee mortar fire. In addition, grenades. demolition charges, and even antipersonnel land mines were thrown into the defensive installations encircling the battalion area. The hills in the rear of the 1/15 position afforded the enemy excellent observation and apparently permitted him to coordinate his attacks on the Marines.29

From 14 through 16 April, as the battle for Yae Take was coming to a climax, fires mysteriously broke out in various west coast villages from the southern extremity of Nago Wan to the northern tip of the island. On 17 April at dawn, Nakaoshi was struck by an enemy hit-and-run attack that simultaneously swept over the 6th Engineer Battalion command post (CP), water point, and supply installations nearby. Civilian collaboration with Japanese

military forces appeared to be a factor in these incidents, when evidence of native sabotage was uncovered during an investigation of the series of fires on the west coast.

The security threat presented by Okinawan civilians appeared to be pervasive, for it arose within the 1st Marine Division zone also. As early as 9 April, Lieutenant Colonel Miller, the 3/5 commander, reported that many civilians were destroying their passes and appeared to be roaming about freely at night. It was reasonable to assume that they were contacting the Japanese at this time.³⁰

For better zonal security control, the 1st Marine Division began rounding up all civilians on 11 April and herding them into stockades built on Katchin Peninsula. The following day, all ablebodied Okinawan males were taken into custody in order to determine their military status. The prevailing tactical situation in the north, at this time, required that organized resistance be broken before Marine control over civilians could be established and combat troops spared for this duty.

From the beginning of the 6th Division drive north, an increasing number of Okinawans was encountered on the roads. Only a few men were of obvious military age and were detained. The others, stopped and questioned, were allowed to continue on with their affairs. At the height of operations in the north, 12–16 April, the division was unable to collect able-bodied males methodically in the manner of the 1st Division in central Okinawa. Civilians

^{27 7}th Mar SAR, p. 3.

^{28 4/15} SAR, Ph I&II, chap VII, n.p.

²⁰ 1/15 SAR, Ph I&II, chap III, n.p.

^{30 5}th Mar S-3 Jnl, 9Apr45.

of doubtful character and background, however, were seized. When hostilities on Motobu ceased, the 6th Division organized a civilian control center at Taira where, beginning 16 April, from 500 to 1,500 natives were interned daily until operations in the north were ended.

On 15 April, Hurst's 3/7 (attached earlier to the 5th Marines) reverted to parent control and began active patrolling from its base at Chuda on the west coast. General del Valle regained the 7th Marines the next day, and, as the 6th Division began meeting increased resistance, the boundary between the Marine divisions was readjusted along the Chuda-Madaira road.³¹

From 17 to 19 April, it appeared that, parallel to the steady reduction of their positions on Yae Take, the Japanese were shifting from a tactical policy of defense to one based on partisan warfare. After the 6th Division took the mountain redoubt, and following a reorganization of Marine units, General Shepherd's command moved to assigned garrison areas. Here it began patrolling vigorously to fix and destroy remaining pockets of enemy resistance. To assist the division in securing northern Okinawa, the Amphibious Reconnaissance

Battalion, part of IIIAC since 17 April, was attached with a mission of seizing and occupying the small islands lying off Motobu Peninsula.

In a period of two days, 21–22 April, the battalion reconnoitered the islands of Yagachi and Sesoko with negative results. Though no enemy forces were encountered, the Marines found a leper colony containing some 800 adults and 50 children on Yagachi Shima. Before they landed on Sesoko, the scouts met more than 100 natives moving by canoe from islands to the west in search of food, and "considerable difficulty was involved in coralling and controlling" them.³² On the 23d, Walker's 6th Reconnaissance Company scouted Kouri Shima and found no enemy.

While the battle for Yae Take raged, and even after it had ended, 6th Division rear area patrols began making contacts with enemy troops attempting to escape from the fighting on Motobu. On 22 April, near Nakaoshi, 1/22 patrols killed 35 enemy in a fire fight. On the next day, this battalion met a strong force, estimated at three rifle squads, three light machine gun squads, and one mortar squad, firmly entrenched in previously prepared positions, including caves and pillboxes, in the mountainous area east of Nago. Two Marine companies assaulted the Japanese killing 52, before an ammunition shortage forced the battalion to break off the action. It returned to the battle scene on 24 April, this time with 4/15 (Lieutenant Colonel Bruce T. Hemphill) in direct support, and the strongpoint was

³¹ Lieutenant Colonel Sabol's 3d Battalion, 1st Marines, passed to General Shepherd's control this same day. After moving north, 3/1 was attached to the 22d Marines and ordered to Kawada. From this point, the battalion assisted the 22d Marines in patrolling the vast regimental zone of responsibility, an area which covered 140 square miles and included a 95-mile coast line. On 16 April, 1/22 moved to the vicinity of Awa, where it became 6th Division reserve on Motobu Peninsula. 22d Mar SAR, Ph I&II, pp. 12, 14.

³² PhibReconBn AR, p. 12.

reduced.³³ The engagement ended towards evening with the deaths of a Japanese officer and two NCOs and the remainder of the group fleeing. The battalion continued patrolling the region on the next day and cleaned out the enemy pocket.³⁴

Intensified patrolling of the Ishikawa Isthmus began on 23 April after a small IIIAC military police group was extricated from an ambush by a 7th Marines detachment. The 2dBattalion. Marines, reinforced the 7th, and all available 1st Division war dogs were attached to that regiment. At the same time, stricter travel regulations within the IIIAC area were enforced, and the movement of a single vehicles in the corps zone during hours of darkness was forbidden.

In the 6th Division zone, while the Marines remained on Motobu Peninsula, the 4th Marines moved to its assigned area in the northern part of the island. At Kawada, 3/1 was relieved by Hochmuth's 3/4 and returned to parent control on the 23d. During the next two days, the rest of Colonel Shapley's regiment was disposed with Hayden's 2/4 at Ora, and Beans' 1/4, regimental troops, and the headquarters complement bivouacked in the vicinity of Genka, a small west coast village located about five miles north of the juncture between Motobu Peninsula and the rest of the island. From this point, Colonel Shapley's mission was to seek and exterminate stragglers in the southern half of what had been the 22d Marines area. Upon being relieved, 1/22 prepared to move to the west coast to a

point just south of Ichi, which had been the 3/22 patrol base since 16 April.

The mountainous interior of north was combed continually Marine patrols for *Udo Force* survivors and semi-independent guerrilla bands. The 6th Division learned from civilians in the area that small groups of Okinawan home guardsmen were in the hills of the northern part of the island and had been preparing to wage partisan warfare for nearly a year. As part of the preparations, they had reportedly established stockpiles of supplies in the interior. The civilians further stated that some of the guardsmen had returned to their homes and civilian pursuits. They also said that home defense units were being trained in the villages by Okinawan veterans who had served previously in China with Japanese forces.35

Until the afternoon of 27 April, however, patrol results were negative with the exception of an occasional flushing out of individuals or small groups. At this time, a 3/4 reconnaissance patrol sighted a 200-man enemy column moving through the northeastern corner of the Marine regimental zone toward the east coast. It was believed that these Japanese had survived the Motobu Peninsula fighting by infiltrating in groups of 20 to 40 from the combat area by way of Taira and that they were going to try to join up with the main enemy force in the south.

Steps were taken immediately to destroy the group. Two battalions of the 22d Marines were ordered to the south to block the column, while 3/4 moved

^{33 22}d Mar SAR, Ph I&II, p. 14.

³⁴ Ibid.

³⁵ IIIAC G-2 PeriodicRpt No. 28, dtd 29Apr45.

inland from Kawada. Further ringing the escape-minded enemy was Donohoo's 3/22, which proceeded toward the interior on a cross-island trail 1,000 yards north of, and parallel to, the 1/22 advance from Hentona. Since it was anticipated that the fugitives would be apprehended in the 22d Marines zone, 3/4 was attached to that regiment, Additionally, two artillery battalions were to support the pursuers.

The first contact was made just prior to noon on 28 April, when one of 3/4's companies engaged the escaping Japanese in a fire fight. At the end of the three-hour contest, 109 enemy soldiers were dead; 1 Marine was killed and 8 wounded.36 The other pursuing units were unable to reach the scene of the action because of the difficult terrain: 1/22 encountered small scattered groups as it advanced, while 3/22 was still underway when 3/4 radioed that it had destroyed the enemy. Thereupon, Colonel Schneider ordered his 3d Battalion to continue on to the east coast, and Colonel Shapley's 3/4 returned Kawada and parent control.37

Even though the guerrillas in the IIIAC area had forced the Marines to remain constantly on the alert, General Geiger was able to declare the end of organized resistance in the north on 20 April. Continuous patrolling remained the general order, however. As usual in counterguerrilla operations, the number

of combat troops employed was out of proportion to the size and number of guerrillas hunted. In most cases, it was a one-sided fight, for a substantial percentage of the partisan ranks were filled with the poorly trained and equipped Boeitai. The primary contribution of native Okinawans to the guerrilla effort was a knowledge of the land over which they fought; their offensive efforts were limited mainly to night forays against supply installations, disrupting communications systems and centrals, and attacking water points and hospitals. Although these destructive attempts usually ended in failure, they forced friendly units to maintain extensive security detachments, sometimes platoon or company strength.

As of the 20th, when Motobu Peninsula was reportedly cleared of enemy troops, the Tenth Army began to pay greater attention to the native population in occupied sections of the island. All civilians, irrespective of age or sex, found in the areas of combat units were to be interned. Furthermore, Okinawans were prohibited from moving about freely unless accompanied by an armed guard.³⁸ General Geiger established eight internment camps in the IIIAC zone, but the number of collection points in the Marine area was later re-

^{36 3/4} SAR, Ph I&II, p. 8.

³⁷ Regarding this small operation, General Smith commented that it "was an excellent example of alert patrolling; [a] rapid decision by the commander; and very effective execution of a difficult approach." Smith, *Personal Narrative*, p. 91.

³⁸ This order could not be complied with immediately by the 6th Marine Division because of the large numbers of civilians in its zone, and emphasis continued to be directed towards the detention of able-bodied men. Adding to the difficulties in this area was the fact that many of the civilians "were already in the category of displaced individuals, having fled to the north from Naha and other southern areas well in advance of the assault." IsCom AR, chap 8, sec XXIV, pp. 2–3.

duced to three; Katchin Peninsula, Chimu, and Taira.

Although tighter security controls prevailed in the corps zone, isolated incidents behind the battleline still occurred. In the last week of April, a 7th Marines patrol killed a Japanese corporal who was wearing a kimono over his uniform. Intelligence agencies found evidence of a Japanese-planned and sponsored program of espionage and sabotage for the rear areas. In the XXIV Corps zone, the following document was recovered:

Permit

Army line probational officer Inoye Kuchi and two others: The above mentioned are permitted to wear plain clothes for the purpose of penetrating and raiding enemy territory from April 25, 1945, until the accomplishment of their mission.³⁹

TAF OPERATIONS IN APRIL AND THE KAMIKAZE THREAT 40

Owing to the early and unopposed capture of Yontan and Kadena airfields, Tactical Air Force, Tenth Army, began land-based operations sooner than expected. On 2 April, General

Mulcahy and his staff went ashore and selected a CP site midway between the two fields. General Wallace's ADC headquarters was dug in nearby.

While TAF personnel were kept busy constructing camp and repair facilities, Marine engineers and Seabees began repairing the runways on Yontan and Kadena. The airfields were found to be lightly surfaced and badly damaged by naval gunfire and bombings. Hurried grading permitted the use of Yontan by 7 April, but the problems at Kadena were more extensive. Damage here was greater, and the source of coral for surfacing was at some distance from the field. Nevertheless, the strips on Kadena were ready for dry-weather use two days after those on Yontan and, by 1 May, they were all-weather operational.

Three weeks earlier, the ADC Air Defense Control Center (ADCC) had come ashore and, on 7 April, begun operating from three LVTs specially rigged to serve as the defense command CP and to function as both an ADCC and the Air Defense/Fighter Command operations center. On 19 April, the center moved to more spacious quarters in an abandoned farmhouse nearby.

hereafter USSBS, Air Campaigns; MilAnalysisDiv, USSBS, Japanese Air Power (GPO, Jul46), hereafter USSBS, Japanese Air Power; Craven and Cate, The Pacific; Hayashi and Coox, Kōgun; Capt Rikihei Inoguchi and Cdr Tadashi Nakajima, former IJN, with Roger Pineau, The Divine Wind: Japan's Kamikaze Force in World War II (Annapolis: USNI, 1958), hereafter Inoguchi, Nakajima, and Pineau, Divine Wind; Morison, Victory in the Pacific; Masatake Okumiya and Jiro Horikoshi, with Martin Caidin, Zero! (New York: E. P. Dutton & Co., Inc., 1956), hereafter Okumiya, Horikoshi, and Caidin, Zero!; Sherrod, Marine Air Hist.

³⁹ Translated in IIIAC G-2 PeriodicRpt No. 28, dtd 29Apr45.

⁴⁰ Unless otherwise noted, the material contained in this section is derived from: CinCPac WarD, Apr45; Fifth Flt AR, 1Apr-17May45, Ryukyus Op, dtd 10Jul45, hereafter Fifth Flt AR; CTF 51 AR; Tenth Army AR; 2d MAW WarD, Apr45; TAF AR; TAF Periodic Rpts, Apr45; ADC (MAG-43) WarD, Apr45; ADC IntelSums, Apr45; G-2 Sec, ADC, TAF, Historical Summary of the Organization and Activities of the ADC, Okinawa, n.d., hereafter ADC Hist; MAG-31 WarD, Apr45; MAG-33 WarD, Apr45; MilAnalysisDiv, USSBS, Air Campaigns of the Pacific War (GPO, Jul47),

When General Wallace opened his CP on Okinawa, the air defense commander became the land-based agent of CASCU, which continued operating on board Admiral Turner's flagship. Under ADC operational control were land-based aircraft, radar air warning and control installations, and antiaircraft artillery units. It was the air defense commander's primary mission to coordinate the combined efforts of these three disparate support activities so that they meshed with the operations of the overall air defense system of the expeditionary force. ICEBERG plans had stipulated that TAF would assume full responsibility for the air defense of Okinawa when the amphibious landings were completed, but, because of "the all-out efforts of Japanese aircraft and the success of their kamikaze suicide attacks directed against naval units. operational control of aircraft in the Ryukyus remained with the Navy until the area was secured." 41

General Wallace believed that the major tactical task of ADC was to meet the *Kamikaze* threat. From 7 April, when VMF-311 pilots scored the first TAF kill ⁴² of a suicider as they flew in to Yontan from their CVE lift, ADC efforts were directed toward confront-

ing and stopping the destructive enemy air attacks. The fighter squadrons of MAG-31 and -33 mounted combat air patrols from Yontan and Kadena fields on the first days that they arrived at these bases.

As the battle was joined on Okinawa the Tenth Army and General Ushijima's forces, the American fleet in surrounding waters was engaged in a desperate battle of its own. The Japanese air attacks on the Kerama Retto invasion group merely heralded even greater enemy attempts to destroy the radar pickets and support vessels safeguarding the troops on Okinawa. Many of these enemy aircraft were on either conventional bombing or reconnaissance missions; others in the aerial attacks were part of the Special Attack Force, the Kamikazes.

As the success of American operations in the Philippines became apparent and MacArthur's air strength reigned supreme, enemy naval air commanders saw that there was no prospect of any advantage to be gained in the sky while Japanese squadrons continued employing orthodox tactics. The Kamikaze effort evolved as a result of these considerations. Appearing first in the Philippines,⁴³ this was an organized and

⁴¹ Tenth Army AR, chap 11, sec VII, p. 5.

⁴² This event marked another "first" also, for it was the first time that Marine pilots had shot down an enemy plane with the package of four 20mm cannon newly installed in Corsairs in lieu of the six .50 caliber machine guns heretofore mounted in the planes. "All of the pilots expressed enthusiasm over the great destructive power of the new and heavier armament." IntelSec, DivAvn, HQMC (OpNav-37), Marine Air Intel Bul, May45, p. 2, hereafter AirIntel-Bul, with date.

⁴³ The authors of the official AAF history suggest that the first Kamikaze attack took place in April 1944 in the area of the Andaman Islands, when a Japanese pilot dived his plane into an American torpedo aimed at shipping in an enemy convoy. In official recognition of this act, the hapless aviator was posthumously decorated by Field Marshal Count Hisaichi Terauchi, the commander in chief of the Southern Area Army. Craven and Cate, The Pacific, p. 352. The point here is that the Kamikaze attacks in the Philippines were the first so organized of their type.

desperate attempt by suicide-bent Japanese naval aviators to deprive American shipping at Levte of aerial protection by crashing the flattops of the covering carrier force. The enemy anticipated that the success of their tactics would then guarantee a Japanese surface victory in the event of an all-out engagement with United States naval forces. Although Japanese commanders felt that suicide missions were a "temporary expedient" only, used "because we were incapable of combatting you by other means . . .," 44 initial success gave added impetus to their fuller employment.

Correctly anticipating that the next invasion attempts would be at Iwo Jima and, after that, Okinawa, Imperial General Headquarters withdrew the remnants of some Army and Navy air units from the Philippines in early January 1945 to strengthen the defense of the Home Islands and the Ryukyus. Upon completion of this transfer, designed to "produce a more unified [defense] strategy," 45 brigades and regiments of the Sixth Air Army and naval squadrons of the Fifth Air Fleet were combined into a single tactical command on 19 March under Admiral Soemu Toyoda, Commander in Chief, Combined Fleet. 46 At the outset, it was determined that operations of this combined force of about 1,815 planes ⁴⁷ were to be well planned and organized—a definite contrast to the sporadic, albeit somewhat successful, *Kamikaze* attacks at Leyte.

One of the first opportunities for the Japanese to mount coordinated suicide and conventional air attacks occurred during the TF 58 raids of 18-19 March 1945 on Japan. Although the carriers were damaged and there were some American casualties, the enemy lost 161 aircraft. Most of this damage, strangely enough, was not caused by Kamikazes. An important result of this raid was the destruction, while still on the ground on Kyushu, of many of the Japanese planes scheduled to be employed in the defense of the Ryukyus. This disaster forced the Fifth Air Fleet to reevaluate its plans. Moreover, a Tenth Army landing relatively unharassed by enemy air raids was guaranteed, for Tovoda's squadrons were unable to mount a major air offensive until after the beginning of April.48

Scattered conventional and Kamikaze flights from Japan and Formosa carried the attack to the Western Islands Attack Group of the ICEBERG force first; later these planes began swarming all

[&]quot;LtGen Torashiro Kawabe, IJA, quoted in USSBS, Japanese Air Power, p. 60.

⁴⁵ LtGen Michio Sugawara, IJA, quoted in Ibid., p. 66.

⁴⁶ MilHistSec, Japanese Research Div., HQ-USAFFE, Japanese Monograph No. 123, Homeland DefNavOps, pt II, Mar43-Aug45, dtd Jun49, p. 73, hereafter Homeland DefNavOps.

⁴⁷ RAdm Toshiyuki Yokoi, IJN, "Kamikazes and the Okinawa Campaign," USNI Proceedings, v. 80, no. 5 (May54), p. 508, hereafter Yokoi, Kamikazes.

⁴⁸ HistSec, G-2, GHQ, FEC, Japanese Studies in the World War II, Monograph No. 86, History of the Fifth Air Fleet, Operational Record 10Feb-19Aug45, n.d., p. 35 (OCMH, DA), hereafter Fifth AirFlt Hist.

over the transports and picket line off Okinawa. During the first few days of April, the toll of ships damaged and sunk grew at a steady rate while naval casualties mounted in consequence. By 6 April, Admiral Toyoda was prepared to launch from Kyushu the first of ten carefully planned Kamikaze attacks, which were to be flown over a period ending 22 June. A total of 1,465 sorties emanated from Kyushu to sink 26 American ships and damage 164 others.49 Not included in these loss figures are the victims of small-scale Kamikaze efforts by another 250 planes which rose from Formosa air bases. and the 185 additional sorties flown from Kyushu, independent of the mass attacks.50

The Japanese decision to turn to large-scale air operations was arrived at after Toyoda had studied both his and the *Thirty-second Army* situations and had found that "it would be futile to turn the tide of battle with present tactics." ⁵¹ He therefore dispatched the first and largest coordinated suicide attack—*Kikusui* Operation No. 1—⁵² against ICEBERG forces on 6 April.

Spearheading the Kamikazes were 14 planes sent to bomb and strafe Okinawa airfields before dawn in order to destroy Allied aircraft suspected of being there. Apart from their nuisance value, the raids did little damage to the runways and none to TAF planes, for the squadrons had not yet flown ashore. Following the first group of enemy hecklers were more than 100 fighters and bombers sent to engage TF 58 off Amami-O-Shima in order to draw American carrier-based planes away from the suiciders heading for Okinawa.

For a 36-hour period, 6-7 April, the Japanese flew 355 suicide sorties, which were accompanied by nearly an equal amount of conventional cover, reconnaissance, and bombing planes. As these aircraft bore in to crash, torpedo, and bomb the ships at anchor in Hagushi transport area, crewmen in exposed positions and troops on the beaches were subjected to a deadly rain of antiaircraft artillery shell fragments. Friendly fighters were not immune from the effect of the hundreds of guns firing from the beaches and ships; three American pilots were shot down when they followed Japanese planes too closely into the murderous barrage.

The main attack, which began about 1500 on 6 April, spread out all over the combat zone with the outer ring of radar pickets and patrol craft—lacking a protective smoke-screen cover—catching the full fury of the battle. Ships of all types, however, were fair game for

⁴⁹ USSBS, Campaigns, p. 328.

⁵⁰ USSBS, Japanese Air Power, p. 23.

⁵¹ Fifth AirFlt Hist, p. 41.

⁵² The attacks "were given the cover name Kikusui . . ." which ". . . literally means 'chrysanthemum water' and the characters making up the word were used in the crest of a 15th Century Japanese hero who took the side of the Emperor in a prolonged civil war against heavy odds." USSBS, Japanese Air Power, p. 66.

³¹⁰⁻²²⁴ O - 69 - 13

the Kamikazes.53 Before the Okinawa landing, the Japanese confined the direction of their suicide attack efforts to American carrier task forces. After 1 April, the attacks were mounted against convoys, and, just prior to the first Kikusui, the enemy began hitting all surface forces. After the time of the 6-7 April attack, the Japanese reserved the carrier forces for Kamikaze attention while their conventional bombers and fighter craft were directed to hit other American vessels and transports around Okinawa.54 In this first mass suicide attack, Admiral Turner's forces claimed to have shot down at least 135 Japanese planes, while the pilots from the Fast Carrier Task Force reported splashing approximately 245 bringing the total American claims of enemy losses to nearly 400 pilots and planes. Contemporary Japanese sources place the losses in *Kikusui* No. 1 at 335.55

As a sidelight to the air battle over and the land fighting on Okinawa, the Japanese mounted their only real surface threat to the success of the American invasion. Intending to attack Allied shipping at Okinawa, the 69,100-ton battleship Yamato and a covering group steamed out of the Tokuyama Naval Base, on Honshu, at 1500 on 6 April. Less than two hours later, the enemy vessels were sighted by two U. S. submarines in the screen lying off the east coast of Kyushu. Within 24 hours, TF 58 pilots had administered death blows to the Yamato and a part of her group, and had forced the remainder to scurry home.

Since TAF pilots had not yet begun operations from Okinawa when Kikusui No. 1 struck, the four Marine squadrons board the carriers Bennington on (VMF-112 and -123) and Bunker Hill (VMF-221 and -451) carried the ball for Marine aviation during the time that General Mulcahy's planes and pilots were still on board their carrier transports. Until late in April, as much as 60 percent of the ground support missions flown for Tenth Army units were carried out by Navy and Marine carrier pilots, while the primary concern of TAF flyers was to blunt the

⁵³ In the Kerama anchorage, an LST and two merchant cargo ships, the Logan Victory and the Hobbs Victory, were hit and eventually sank. The sinking of these two Victory ships was a serious matter and could have affected the course of the campaign critically. Because they had been loaded on the west coast with most of the 81mm mortar ammunition then available in the United States, these sinkings created a shortage of this type of ammunition in subsequent resupply shipments. In order to make up for the loss, at least partially, Army and Navy transport planes airlifted 117 tons of 81mm ammunition to Okinawa before the end of the campaign. To satisfy immediate needs, LSTs were loaded and dispatched to the target with stock taken from Marianas and South Pacific supply reserves. Blakelock ltr; Tenth Army AR, chap 11, sec IV, p. 12.

⁵⁴ Homeland DefNavOps, p. 113.

⁵⁵ Inoguchi, Nakajima, and Pineau, Divine Wind, pp. 225-226; Hattori, War History, v. IV, (table facing p. 132). Despite the extensive American and Japanese material available relating to their respective air losses in World War II, it is still difficult to reconcile this numbers conflict. For a discussion of this matter, see Shaw and Kane, Isolation of Rabaul, pt V, "Marine Air Against Rabaul," passim.

Kamikaze menace. To at least one TAF air group commander, "it seemed strange for planes off the carriers to come in for close-support missions, passing [Okinawa-based] Marine pilots flying out for CAP duty..." ⁵⁶

Almost as soon as Colonel Munn's MAG-31 squadrons touched down at Yontan, a 12-plane combat air patrol was organized and launched to remain airborne until dark. Prior to the time that TAF joined the fighting, CAPs had been flown by planes from both the Support Carrier Group and TF 58. Originally, a large CAP, varying from 48 planes in relatively quiet periods to 120 or more during critical times, was flown to protect the surface forces from air attacks. Basically, the aircraft were deployed "in a circle in depth" over the invasion and picket craft.⁵⁷

Generally, TAF planes were airborne from dawn to dusk on CAP flights, and they flew special early morning and twilight CAPs as well. On 14 April, the commander of the ICEBERG operation transferred the responsibility for flying night CAPs from TF 58 to TAF. In addition, TAF was to maintain another four planes constantly on patrol during the hours of darkness. This last mission was assigned alternately to the night fighters of VMF(N)-542 and -543Majors William C. commanded by Kellum and Clair "C" Chamberlain, respectively. In order to guard the radar picket ships—special objects of the Kamikaze attacks—General Wallace's fighter command was ordered on 14 April to maintain a continuous two-plane daylight CAP over each of the three picket ships that were stationed offshore northeast of TAF airfields. Each flight leader was to report directly to the captain of the ship he was guarding. In turn, the naval officer would control the flight and ensure that its planes were kept out of range of the ship's antiaircraft guns. Two days after this mission was first initiated, the number of ships protected by this CAP was increased by two.

By the time that TAF had been established ashore, the three Marine Landing Force Air Support Control Units, commanded overall by Colonel Vernon E. Megee, had landed also. Although they were shore-based representatives CASCU and outside of the TAF chain of command, by the very nature of their functions the LFASCUs worked closely with the Marine aviation units. Once air support operations began, coordinating agencies relayed all orders concerning aircraft missions directly to Mulcahy's command in smoothly functioning system. At Tenth Army headquarters, Megee's LFASCU-3 screened all requests for air support received from LFASCU-1 (Colonel Kenneth H. Weir) and -2 (Colonel Kenneth D. Kerby) which were working with IIIAC and XXIV Corps respectively. If a review of TAF and carrier aircraft commitments indicated that an air support request was consistent with priority requirements, the mission was approved. At that time, if Marine planes were assigned, LFASCU-3 relayed the

⁵⁰ A fuller story of the operations of Marine carrier squadrons is found in pt III, chap 2, infra., and Sherrod Marine Air Hist, pp. 357-368.

⁵⁷ CNO Record, chap 1, p. 47.

order for the mission directly to the TAF operations section.⁵⁸

Frontline control of the ground support missions flown by both land- and carrier-based aircraft was provided by Air Liaison Parties (ALPs) from the Joint Assault Signal Companies attached to each division. Ground unit requests for air support were reviewed first with respect to the capabilities and availability of the other supporting arms to fulfill a specific mission, and then passed on to the LFASCU at corps headquarters. If the request was approved here, the LFASCU would requisition the necessary number and types of planes, and stipulate the armament they needed for successful completion of the mission. In addition, the LFASCU provided strike direction and supervised the scheduling of all air support in unit fire support plans.59

Not all close air support missions were ground controlled in this campaign. Employed at Okinawa was an air coordinator, or airborne traffic director, who spotted and marked the ground target for the planes flying the mission. The coordinator would direct the flight to the best target heading, observe attack results, and correct subsequent runs if he decided that they were needed. At times when smoke and weather conditions over the target denied the airborne controller suitable visibility, the support mission would be

run nevertheless, but directed by the ALP.

It took time to establish land-based radar reporting, control, and homing stations on Okinawa and the outlying islands. In addition to the problems involved in getting the Air Warning Squadrons (AWSs) and their equipment ashore rapidly, initially it proved difficult to net the ground-to-ground communications systems with the overall ship-to-shore warning system. Prior to the establishment of the ADCC, the individual radar stations had reported directly to CASCU aboard the *Eldorado*. After 8 April, the day on which the control center first began to provide shorebased operational homing facilities. AWS early warning teams began reporting directly to the ADCC which, in turn, passed on to Navy control the reported enemy and friendly plots.

Early warning teams were also assigned temporarily to each assault division and corps headquarters. They then operated in coordination with the AAA units already assigned to the defense of corps and division sectors. Here, the teams monitored ships' radar telling circuits and local air warning and interfighter director nets, from which air raid warning information was obtained and passed on to the ground units. In addition to radar coverage, the air warning squadrons provided radio monitoring services, the results which figured prominently in and assisted the operation of the Air Defense Command.

The AWSs also worked very closely with and were, in fact, supervised by

⁵⁸ TAF AR, chap 6, sec III, p. 1.

⁵⁹ IIIAC Rpt, Air Support, encl H to CG, AirFMFPac ltr to CMC, Subj: Air Support, dtd 28Aug45.

⁶⁰ ADC Hist, p. 16.

the senior Marine AAA officer, Colonel Kenneth W. Benner, commanding the 1st Provisional Antiaircraft Group. He was responsible for coordinating the disposition and operation of his organic radar with that of the AWSs in order to ensure maximum surface and low-angle electronic surveillance for defense against enemy air attacks. 61

Because theirs was a vital role in the overall air defense of the ICEBERG forces, land-based AAA units, although attached to the assault corps, were directly under the operational control of General Wallace's ADCC. On 20 April, the antiaircraft units reverted to the Tenth Army which then assigned the 53d Antiaircraft Artillery Brigade the mission of coordinating all AAA activities. At the same time, the brigade became the TAF agency for providing the ground forces with early air raid warning services while continuing to fulfill its AAA defense mission.

Initially, the 1st Provisional Antiair-craft Artillery Group was assigned to support IIIAC during Phases I and II of the operation by providing AAA defense for corps units, installations, and beaches, and the captured airfields in the corps zone. ⁶² Additionally, the group was to provide anti-boat defense of corps beaches, supplement field artillery units in both direct and general support mission, and be prepared to fire seacoast artillery missions. ⁶³

The assault elements of the group

were the 2d (Lieutenant Colonel Max C. Chapman) and 16th (Lieutenant Colonel August F. Penzoll, Jr.) Antiaircraft Artillery Battalions, which supported the 6th and 1st Marine Divisions respectively. Scheduled to land on order at later dates, the 5th (Lieutenant Colonel Harry O. Smith, Jr.) and 8th (Lieutenant Colonel James S. O'Halloran) AAA Battalions were to reinforce the group and extend antiaircraft defenses already existing.

Because of the rapid progress of the infantry and the assignment of higher priority to items needed ashore immediately, the landing of the Marine AAA battalions was delayed. Group and battalion reconnaissance parties landed on L plus 2 to select sites, and beginning on 5 April, the units themselves were given an unloading priority. By 12 April, the battalions were in position ashore.

Initially, one heavy and two light AAA batteries of the 2d Battalion were assigned a defense sector on 6th Marine Division beaches; the 16th Battalion supported the 1st Division with two heavy and two light batteries. The remaining five 90mm gun batteries of the group defended Yontan airfield.⁶⁴

When the 53d Antiaircraft Artillery Brigade assumed control of Tenth Army AAA units, it found that the defenses in the IIIAC and XXIV Corps zones were unbalanced. On 27 April, the brigade adjusted the dispositions and,

⁶¹ Tenth Army TntvOplan 1-45, anx 9, p. 4.

^{62 1}st Prov AAA Gru Gen AR, Okinawa Shima Op, Ph I&II, 1-22Apr45, dtd 18May45, p. 1, hereafter 1st Prov AAA Gru AR.

⁶³ Ibid.

⁶⁴ LtCol Peter J. Speckman ltr to CG, FMF-Pac, Subj: AAA Observer's Rpt on Okinawa Shima Op, n.d., encl A to CG, FMF-Pac ltr to DistrList, dtd 28Jun45, p. 4, hereafter Speckman rpt.

in addition, extended AAA defenses across the island to the east coast in order to break up enemy raids coming from that direction. The 1st Provisional Group continued the Yontan area defense, but was made responsible for defense of the entire Yontan-Kadena sector also. To aid in this last mission, Colonel Benner's group was augmented by two Army AAA-Automatic Weapons battalions.⁶⁵

Lieutenant Colonel O'Halloran's 8th Antiaircraft Battalion landed at Nago Wan on 17 April to defend IIIAC units and supply dumps in that area. Its most immediate problem, in view of the tactical situation on the Motobu Peninsula, was achieving ground security. 66 For that reason, battalion .50-caliber heavy machine guns and some .30-caliber light machine guns obtained locally were assigned a primary mission of ground defense.

Enemy air attacks on shore installations were directed at Yontan and Kadena airfields mainly, and usually took place at night. The only firing opportunities afforded shore-based antiaircraft artillery during daylight occurred when Japanese aircraft, with the obvious intention of attacking the transport area, made their approaches from the landward side of the anchor-

age.⁶⁷ Usually, the illumination or visual sighting of an enemy plane, and sometimes even an American one, was the signal for a wave of wild uncontrolled firing both from shipboard and the island. "Carbines, rifles, and even .45 caliber pistols enthusiastically joined the fun on occasion." ⁶⁸ Under these conditions, casualties and materiel damage resulted from falling shell fragments and wild shots until the Tenth Army insisted upon the enforcement of greater fire discipline by all unit commanders.

From the beginning of ADCC operations, there was no satisfactory communications and control system linking the fighter command and the antiaircraft artillery units. When ADC was heavily engaged with enemy air attacks, liaison with AAA units weakened or broke down completely. At times, permission for the guns to fire on unidentified or enemy planes was withheld, even when the area was definitely under attack. On several occasions, air raid warning flashes were not relayed to the AAA command until after the infantry and shore party units had been informed.⁶⁹ Of necessity, an efficient control system was soon initiated. By the end of the month, Marine AAA units were credited with the destruction of 15 planes and 8 assists, 5 probably destroyed, and 6 damaged.70

⁶⁵ It should be noted that Marine AAA battalions were a composite type of unit, containing both heavy and light AA weapons. The Army groups consisted of heavy and light AAA battalions, the former containing only the 90mm gun batteries and the latter being comprised entirely of automatic weapons units.

⁶⁶ 8th AAA Bn AR, dtd 22Apr45, encl E to 1st Prov AAA Gru AR, p. 6, hereafter 8th AAA Bn AR.

⁶⁷ Speckman rpt, p. 1.

^{68 1}st Prov AAA Gru AR, p. 14.

^{69 53}d AA Brig After-Action Rpt, dtd 21Jun45, p. 48, hereafter 53d AA Brig AAR.

^{70 1}st Prov AAA Gru AAA ARs for 6-16Apr45, dtd 23Apr45, and 17-30Apr45, dtd 10May45.

It was noted that, during enemy air attacks, Japanese aviators showed an increasing knowledge of radar evasion measures, and frequently used "window" 71 in both conventional and Kamikaze attacks. In commenting on the enemy failure to mount air attacks on the ground forces, one observer stated that "it was difficult to understand why they had not resorted to formation bombing from low altitudes," 72 since low-angle radar detection of approaching aircraft was almost impossible. He concluded that the concentration on suicide attacks was too great; he might have added that the Japanese just did not have enough planes by this time to divert their air strength to missions other than the Kamikaze attacks.

While TAF fighter pilots added to the expanding bag of downed enemy planes, other types of air missions in support of the Tenth Army were performed at the same time by General Mulcahy's command. Upon its arrival, the Army Air Photo Reconnaissance Forces' 28th Squadron rephotographed the entire Okinawa Gunto area to obtain more accurate and complete coverage than had been available for the maps used on L-Day. The squadron also provided infantry commanders with enlarged aerial photographs of masked terrain features to their zones. As soon as Major Allan L. Feldmeier's VMTB-232 arrived on 22 April, it was given tasks other than its original mission of antisubmarine warfare.⁷³ During the remainder of the month, the squadron flew numerous artillery observation missions daily, bombed and strafed enemy lines and installations in southern Okinawa, and conducted heckling raids in the same areas almost nightly.

The second mass Kamikaze attack took place during 12–13 April. Although as frenzied and almost as destructive as the first attack, it was mounted by only 392 planes, on both conventional and suicide missions, 74 as opposed to the 699 total in the first attack. As in Kikusui No. 1, TF 58 pilots downed most of the enemy, but carrier-based Marine flyers were active also. Flying Leathernecks from the Bennington shot down 26, and Bunker Hill Marines downed 25. Okinawa-based TAF pilots accounted for 16 more.

During the interval between the first and second mass raids, the Japanese command had recognized the threat air attacks presented to their American land-based aircraft, so Kadena was bombed early on the 15th by planes that preceded the Kamikazes. TAF personnel and airplanes were endangered further when both of the fields occupied by Tenth Army squadrons were fired upon by an artillery piece, or pieces, nicknamed "Kadena Pete" in not-too-fond memory

^{71 &}quot;Window" is the name given to strips of cut metal foil, wire, or bars usually dropped from aircraft as a radar counter-measure.

⁷² Speckman rpt, p. 1.

⁷³ On their arrival, the squadron pilots were pleased to discover that their primary mission had been cancelled since their planes were not equipped with sound-ranging equipment and they themselves had not been trained in its use. This mission was then given to Kerama-based seaplanes. VMTB-232 WarD, Apr45; CTF 51 AR, pt V, sec E, p. 5.

⁷⁴ Hattori, loc. cit.

"'Pistol Pete' at Henderson Field on Guadalcanal." 75

TAF reports evaluating *Kikusui* No. 2 noted that the evasive tactics employed by the enemy "do not tend to indicate that the flyers were top-flight fighter pilots," and that "a definite lack of aggressiveness" seemed "to confirm the belief that the pilots were green." ⁷⁶

A third mass raid of 498 aircraft (196 suiciders) occurred 15–16 April. As the furious air battle carried over into the second day, TAF planes began to score heavily. The largest bag made by land-based aircraft to that date was accomplished by VMF–441 (Major Robert O. White) pilots, who had shot down 17 of the 270 Japanese pilots and planes allegedly splashed on these two days.⁷⁷

In this attack, a TAF pilot made the first sighting of the so-called "Baka"

bomb ⁷⁸ in its maiden appearance over Okinawa. This small, single-engined, wooden craft, powered by rockets, carried a one-man crew and over a ton and a half of explosives. Carried by a twinengined bomber to a point near the target, the *Baka* was released when its pilot had verified the weapon's target and position, oriented his own position, and started the rocket motors. Although the destructive powers of the *Baka* were real, its employment was erratic and it appeared too late in the war to be influential.

TAF operations for the rest of April tended to fall into a routine of CAPs and support missions. On 22 April, the dusk air patrol was vectored to a point over part of the radar picket line then being attacked by enemy aircraft. When the half-hour battle had ended. Marine pilots claimed 333/4. Japanese planes. Five days later, during the fourth mass Kamikaze attack (27-28 April), 115 suicide-bent Japanese pilots launched against friendly shipping and the steadfast radar pickets. On the second day of the attack, at about 1600, the airborne TAF CAP and an additional 36 Corsairs were vectored out 40 miles northwest of Okinawa to intercept an approaching Kamikaze formation. After dark, when the two-hour fight was over, the Marine fighters were credited with downing 35½ enemy planes. Upon

⁷⁵ Henderson ltr. General Henderson continues with a narration of the steps taken to discover and neutralize the artillery menace, which turned out to be not one but six 15cm guns cleverly hidden from aerial observation. "As I recall our attack, we first pounded all FA and AAA positions heavily with massed 155mm fire to immobilize the guns, so they couldn't be moved that night and also [to] cause maximum casualties and incidental damage. Then we went to work with the 8-inch howitzers and 155mm guns to get positive destruction of each piece. When darkness came, we put heavy interdiction fire on the positions to keep [the guns from being moved] during the night. The next morning at first light we found them still there and went to work polishing them off. Kadena Pete didn't bother us any more and the flyers and brass were all happy."

⁷⁶ G-2 Sec, ADC, Analysis of Ops of Okinawa Based Fighter Aircraft, 1-30Apr45, n.d., hereafter ADC AcftOpAnalysis with month.

 $^{^{77}}$ Hattori, op. cit., notes 182 planes were downed.

⁷⁸ This was a derisive term, meaning "foolish," given the weapon by Americans. The Japanese named it *Ohka* (cherry blossom), and put it into full production late in 1944. Inoguchi, Nakajima, and Pineau, *Divine Wind*, pp. 140, 141. See also USSBS, *Japanese Air Weapons And Tactics* (GPO, Jan47), pp. 20–22.

being congratulated by the Tenth Army commander on the accomplishments of his pilots, General Mulcahy sent a message to the ADC: "Not only brilliant work by fighter pilots but excellent command control and most efficient reservicing by ground personnel were admiration of and inspiration to all." ⁷⁹ By the end of April, TAF pilots had flown 3,521 CAP sorties and shot down or assisted in the downing of 143¾ enemy aircraft.

⁷⁰ MAG-31 WarD, Apr45.

The Defense Stiffens

APPROACH TO SHURI 1

In the days immediately following the facing movement of the XXIV Corps and the beginning of its drive to the south, increasingly stiff and bitter resistance gave proof that the prepared enemy defenses were being uncovered. The nature of the contacts with the Japanese also heralded the end of the relatively easy and fast-moving XXIV Corps advance. By the morning of 6 April, it was evident that the Japanese "lines were drawn for a full-scale battle." ² (See Map III, Map Section.)

What the 7th and 96th Divisions had encountered was a strong enemy position that extended the width of the island and roughly followed the line through Machinato, Kakazu, Kaniku. Minami-Uebaru, and Tsuwa. flanks anchored on the East China Sea and the Pacific Ocean, the Japanese barrier was the outermost of a series of defense rings centering about Shuri, headquarters of the Thirty-second Army. The veteran troops of the 62d Division were entrenched in this outpost sector, which was composed of well-prepared positions on high ground that was liberally studded with machine guns and mortars, and surrounded by barbed wire, antitank ditches, and minefields. Unknown to the Americans, the enemy was prepared to fight a "prolonged holding action" here.³

Limited gains through highly developed defenses in the Nakama-Kakazu-Ouki area were made on 7 April. In the 96th Division zone, Army troops advanced over broken ground and wooded ridges to reach the approaches of Kakazu. By 1600, after a furious struggle, one infantry battalion—supported by three air strikes, four artillery battalions, and the 14-inch rifles of the New York—managed to penetrate to a point within 500 yards of the northern limits of Kakazu.

To break through the increased resistance, General Hodge had concluded that additional artillery support was essential, and on 5 April he had requested that Tenth Army give him whatever battalions were available. Because III Amphibious Corps Artillery could not be employed with maximum effect in the north, General Buckner ordered most of the 155mm units of IIIAC Artillery to be attached to XXIV Corps. On L plus 6 and 7, the 8th and 9th 155mm Gun Battalions and the 1st, 3d, and 6th 155mm Howitzer Battalions were detached from IIIAC and displaced south to support the attack there.

The howitzer battalions were assigned to the 419th Field Artillery Group and paired off with Army artillery battalions to form three firing

¹ Unless otherwise noted, the material in this section is derived from: Tenth Army AR; XXIV Corps AR; XXIV Corps Arty AR; 7th InfDiv AR; 27th InfDiv OpRpt; 96th InfDiv AR.

² Okinawa Operations Record, p. 72.

³ Ibid.

THE DEFENSE STIFFENS 189

groupments, which were controlled by the Army battalion commanders. The Marine gun battalions, a IIIAC Artillery headquarters detachment, and the 749th Field Artillery Battalion (8-inch howitzers) were formed into a provisional group, named The Henderson Group after its commander, Lieutenant Colonel Frederick P. Henderson, IIIAC Artillery Operations Officer. 4 Brigadier General Josef R. Sheetz' XXIV Corps Artillery could now support the drive against the Shuri defenses with four 155mm gun battalions, one 8-inch and six 155mm howitzer battalions, and two 155mm gun battalions from the 420th Field Artillery Group.

During the night of 7-8 April, XXIV Corps units repulsed minor enemy infiltration attempts. The Japanese had planned that their first major counterattack against Tenth Army troops would coincide with the Kikusui attack on 6 April, but when aerial reconnaissance reported the presence of a more lucrative target for aircraft, a large American convoy steaming south of Okinawa, the Kamikaze and ground attacks were rescheduled for the night of 8 April. This attack was cancelled indefinitely when another large convoy was spotted off the west coast of Okinawa just prior to the jumpoff. Because the situation was not favorable in either case, cooler heads amongst the Thirty-second Army staff prevailed and were able to stave off the launching of an unsupported Army counterattack. It was only a question of time, however, before the advocates of an all-out offensive would have their day.⁵

When it could no longer be employed profitably in the north, the 11th Marines was also sent south to provide additional Marine artillery in answer to Hodge's request of 5 April. The three 105mm howitzer battalions of Colonel Brown's regiment displaced southward on 9 April to reinforce the direct support battalions of the 7th and 96th Divisions. This reinforcement was in addition to the IIIAC artillery dispatched earlier. The 2d and 3d Battalions of the 11th Marines were attached to the 96th Division, and the 4th assigned to the 7th Division. On 12 April, the remaining battalion of the 11th Marines, 1/11, (75mm pack howitzers) was attached to the 96th Division.6

Moving south at the same time as the Marine artillery were elements of the 27th Infantry Division (less RCT 105), which had landed at noon that day.

^{*}IIIAC Arty AR, pp. 20-21.

⁵ Okinawa Operations Record, pp. 70-76.

⁶ 11th Mar SAR, n.p. The 11th Marines commander noted later that when his 105mm battalions joined the Army divisions: "The two Division Artillery Commanding Generals . . . did not want the 75mm Pack Howitzer Battalion. The Army had very little respect for 75s then. . . . " Shortly after the 11th displaced to the south, Colonel Brown "again asked Brigadier General [Robert G.] Gard of the 96th Division Artillery to use 1/11. Then, as happened throughout the campaign, there was a surplus of 75mm ammunition, and Brigadier General Gard was finally convinced that the Battalion would be valuable for harassing and interdiction fires, thus saving on his scarce 105mm ammunition." After 1/11 finally went south, Colonel Brown joined the staff of General Sheetz as liaison officer and remained there until 20 April, when his battalions reverted to his command. MajGen Wilburt S. Brown ltr to CMC, dtd 26Feb55, hereafter Brown ltr II.

Released from Tenth Army reserve, the division moved to a bivouac area just east of Kadena airfield, where it awaited a combat assignment.

Heavy enemy opposition and torrential rains driven by strong winds hampered the efforts of XXIV Corps when it resumed the attack on the 10th. On the corps front overall, the 7th Division was able to advance approximately 400 yards in its zone, but an antitank ditch and a minefield near Ouki, and mutually supporting caves and pillboxes on the right flank, seriously limited the division attack.

The 96th Division, which had begun the battle for Kakazu Ridge on the previous day. continued its attack against this key feature in the enemy's Shuri defense system. On 9 April, the division had attempted to take the position with two battalions in a predawn surprise attack. Frequent Japanese counterattacks and withering fire caused heavy casualties and forced the soldiers to relinquish their gains at 1630 and withdraw to positions from which the attack was launched. Nothing was left to chance on L plus 9, as all three regiments attacked after an intense artillery and naval gunfire bombardment lasting 30 minutes was placed on previously located positions. Air cover was not available because of the continuing bad weather, which turned the ground into a quagmire and bogged down the tanks scheduled to support the advancing infantry. When the day's fighting ended, the division had made an average gain of 300 yards along the entire front.

As night fell and the fighting died down all along the XXIV Corps lines, the *Thirty-second Army* issued orders

for a counterattack to be mounted on 12 April. Encouraged by the overly optimistic reports of the success of Kikusui No. 1 during the 6-7 April raids, the Japanese planned the counterattack to coincide with the second mass Kamikaze raid. Although the suicide flights began to pour into the skies above Okinawa at 1300 on 12 April, it was not until more than nine hours later that the ground effort was launched. The mission of the enemy assault units was to inflict as much damage as possible in rear areas, where their close proximity to Tenth Army troops would protect them from the devastating fire of American naval guns and artillery.

Under the cover of a mortar barrage, Japanese troops attempted the penetration of American lines. They were thrown back as artillery and small arms fire caught them fixed in the light of star shells thrown up by gunfire support ships. The enemy made several more attempts, but XXIV Corps units repulsed each one. On the night of 13–14 April, two lesser attacks occurred, but these also were driven off. In the two days' action, XXIV Corps reported 1,584 Japanese troops killed and four captured.

A partial explanation for the failure of the counterattacks is found in the strength of American reaction to them. In addition, Japanese sources offer another approach:

When the Army chief of staff, after the opening of the offensive, visited the head-quarters of the 62d Division, he learned that the senior staff officer [of the *Thirty-second Army*], Colonel Yahara, after the

 $^{^{7}}$ Tenth Army G-2 Rpt Nos. 18-20, dtd 13-15Apr45.

THE DEFENSE STIFFENS 191

issuance of the Army order for the attack, personally communicated to the responsible operational officers of both the 24th and 62d Divisions that commitment of a few shock troops would suffice for the attack instead of employing a major force, since the attack was bound to fail.8

Colonel Yahara's opposition to the attack sprung from his belief that it was not in keeping with the defensive mission of the *Thirty-second Army* and that it would result in a sheer waste of manpower. He was right, for, in effect, the attack was very costly to the Japanese, who concluded that "the night assault resulted in a complete failure." 9

Although XXIV Corps estimated that its troops had destroyed 6,883 of the enemy by 14 April, 10 its order of battle maps still indicated that the 12th, 13th, and 14th Independent Infantry Battalions of the 62d Division's 63d Brigade opposed the corps advance. Although Tenth Army intelligence agencies knew that elements of four new battalions had been added to the enemy line after 12-13 April counterattack, the Americans were unable to explain the continued identification of those infantry units that had received enough casualties to be considered destroyed. Actually, the inability of the Tenth Army to maintain a current order of battle file stemmed directly from the replacement system of the Thirty-second Army. The Japanese gradually fed individuals and small groups coming from service and support assignments into forward units. At the same time, entire companies and battalions—as yet uncommitted—were absorbed temporarily, or permanently in some cases, into the existing defensive lineup, and were given the designation of the unit into which they had been incorporated.

The first reorganization of the 12th Independent Infantry Battalion on 23 March serves as an excellent example of this practice. At that time, its organic strength was 1,043; attached special guard, labor, and naval elements raised the total to 1,333. The battalion was armed with 49 light and 9 heavy machine guns, 42 grenade launchers, and 2 75mm guns. On 12 April, after more than a week of continuous fighting against the XXIV Corps, 12th Independent Infantry Battalion strength was listed by the Japanese as 1,257. Only 414 men remained of the original battalion and 61 from the unit attached originally, but the battalion had been strengthened by the addition of the 2d Battalion, 22d Regiment (less one rifle company) and the entire 1st Light Mortar Battalion. 11 Surprisingly enough, the battalion was more heavily armed than it had been before L-Day, for it now had 45 light and 13 heavy machine guns, 45 grenade launchers, 19 90mm mortars, and 3 75mm guns. 12

By the end of the second week of April, Tenth Army intelligence officers had obtained a fairly accurate picture of Japanese defense plans from captured enemy maps and documents. The Americans were forced to revise their L-Day estimate of enemy strength upward by 7,000 to a total of 72,000,

⁸ Okinawa Operations Record, p. 82.

⁹ Ibid

¹⁰ Tenth Army G-2 Rpt No. 10, dtd 14Apr45.

¹¹ IIIAC G-2 Rpt No. 38, JOB Suppl, dtd May45.

¹² "Organization of the 12th IIB, dtd 12Apr45," in 1st MarDiv G-2 PeriodicRpt No. 37, dtd 8May45, Trans No. 46.

which was "deemed a conservative minimum." ¹³ It was apparent that the bulk of the *Thirty-second Army* had not yet been met.

As the Tenth Army prepared for this encounter, it became evident that the ammunition supply chain could not keep up with the demand, and it was necessary to apply command restrictions on ammunition expenditure as early as 9 April. Concerning this shortage, the Marine Deputy Chief of Staff of the Tenth Army noted:

The artillery, in fact, was used too freely. For a considerable period, artillery ammunition was being unloaded over the beaches at the rate of 3,000 tons per day. . . . It was considered normal to fire a concentration of four or five battalions. A good bit of TOT [time on target] firing was done. 15

The nature of the Shuri defenses demanded the fullest employment possible of all available weapons. Artillery, especially, was needed to reduce prepared positions and denude them of their skillfully prepared camouflage, to seal off the firing ports, and to collapse the labyrinth of interconnecting tunnels

that housed and protected the defending troops. Since their operations were not subject in the same degree to the restrictions of inclement weather and enemy air attacks, as were air and naval gunfire, corps and divisional artillery, of necessity, served as the support workhorses for assaults.

Because General Hodge knew that a maximum effort would be needed if Thirty-second Army lines were to be penetrated, he scheduled a corps attack. three divisions abreast, for 19 April. Beginning 15 April, four days were spent in preparation for the attack. While guns and howitzers steadily hammered at enemy forward positions and troop concentration areas, artillery ammunition reserves were stockpiled both at the batteries and distribution points. In the pre-attack period, planes from TAF, and Task Forces 51, 52, and 58 flew a total of 905 sorties in direct support missions for XXIV Corps. The pilots dropped 482 tons of bombs and expended 3,400 rockets and over 700,000 rounds of .50 caliber and 20mm ammunition on Japanese installations.16 Added to this firepower was that coming from the strong force of TF 51 battleships, cruisers, and destroyers that remained offshore both day and night.17

Prior to the attack, the frontline units attempted to improve their positions with small local attacks, while patrols were sent forward in order to pinpoint enemy positions and weapons emplacements. When the 27th Division entered the line on 15 April, a general

¹³ JOB Sum for 8-14Apr45, in Tenth Army G-2 Rpt No. 22, dtd 17Apr45.

¹⁴ For amplification of this artillery ammunition shortage, see section entitled "Logistical Progress" in chap 7, infra.

¹⁵ Smith, Personal Narrative, p. 95. Time on target is an artillery technique in which several units fire on the same target and so time their fire that all projectiles hit the target simultaneously. The point here is not that five battalions firing one volley will expend more ammunition than one battalion firing five volleys, but that the five-battalion TOT is much more effective. BGen Frederick P. Henderson ltr to Asst G-3, HQMC, dtd 28Oct65, hereafter Henderson ltr 1965.

¹⁶ XXIV Corps Arty AR, Anx C, enc 2, p. 4.

¹⁷ CTF 51 AR, pt V, sec C, pp. 39-42.

THE DEFENSE STIFFENS 193

reshuffling of the XXIV Corps front took place. (See Map III, Map Section.) On that date, General Griner assumed responsibility for the corps right flank and, on the following day, regained his 105th Infantry, which had been released from army reserve following the capture of Tsugen Shima. All initial XXIV Corps assault deployments were completed two days before the jump-off.

The support provided by air, naval gunfire, and artillery prior to the 19 April attack might seem pallid in comparison with the destructive potential of the nuclear weapons of a later era. To the assault force leaders and their troops, however, the immensity of the preparatory and supporting fires was awesome. The firepower of 6 battleships, 6 cruisers, and 9 destroyers was assigned to direct support of the attacking corps, and 650 Navy and Marine aircraft were directed to hit enemy defenses, assembly areas, and supply points.

Beginning at 0600 on 19 April, 27 battalions of artillery, covering the five-mile front with a density greater than one weapon to every 30 yards, fired in their pre-attack bombardment every-thing from 75mm to 8-inch howitzers. Regarding this massing of battalions, one observer remarked:

Not many people realize that the . . . artillery in Tenth Army, plus the LVT(A)s [mounting 75mm howitzers] and NGF equivalent gave us a guns/mile of front ratio on Okinawa that was probably higher than any U. S. effort in World War II. We look with awe on the Russian doctrine of 300 guns/mile of front for an attack. But if you take our Okinawa figures, and apply a reasonable multiplication factor for our flexible fire direction sys-

tem that rapidly enabled us to mass all guns within range on a target, we equalled or exceeded the Russians in effective available fire support.¹⁸

Equally impressive was the air support provided the ground troops during this offensive. At one time alone during 19 April, "we had 375 aircraft on station, and . . . LFASCU-2, controlling seven simultaneous air strikes on a tenmile front, had literally reached the point of saturation." Commenting on this, the commander of the LFASCUs stated that "I do not believe that we have ever exceeded, or since equalled, this magnitude of close air support on any given day." ¹⁹

To the troops poised for the attack, it seemed incredible that anyone could survive in that terrible downpour of steel, yet it soon became apparent that almost all of the enemy did. The Japanese were hidden in caves and protected by solid limestone walls deep within the hill-ridge complex astride the XXIV Corps route of advance.

Initially, the assault infantry made moderate gains, but when the enemy remanned his positions, the attack slowed and then halted under the resumption of intense mortar, machine gun, and artillery fire. Generally, all along the line, advances were negligible to non-existent as enemy resistance stiffened. Kakazu Ridge, the formidable bastion opposing the 27th Division, proved to be as difficult to take at this time as it had been when the 96th Division made the attempt. The 27th mounted a battalion-size infantry attack, supported by a re-

¹⁸ Henderson ltr.

¹⁹ Gen Vernon E. Megee ltr to Asst G-3, HQMC, dtd 19Oct65.

inforced tank company, in an attempt to bypass the ridge through a cut between Kakazu and Nishibaru. Anticipating the probable use of this route, on the night of 18 April the Japanese had emplaced mortars, machine guns, antitank guns, and antiaircraft cannon to cover the Ginowan-Shuri road, which crossed through the cut. The enemy cut off the tank company from its covering infantry by planned protective fire.²⁰

The tanks were able to get behind the ridge to shoot up the village of Kakazu, but without infantry support, they were forced to withdraw to their own lines. Only 8 of the original 30 tanks in the foray made it back through the cut; the remaining 22 fell victim to the fire of antitank and antiaircraft guns, mines in Kakazu village, and satchel charges borne to the tanks by suicide-bent enemy soldiers.

By the end of the day, on the corps right flank, the 27th Division was halted at the western end of the Urasoe-Mura escarpment; the 96th Division, in the center, had pushed through Kaniku to gain positions on the forward slopes of Nishibaru Ridge; and the 7th Division, on the left, was held up by fanatic opposition and heavy fire, with the net result that it made no progress at all.

As the XXIV Corps ground out the second day of its offensive, the pattern of future fighting emerged—little yardage gained at a high cost in lives to both sides. Heavy casualties were sustained by all the attacking divisions, but the Japanese frontline units also were

punished and considerably reduced in size. Only the sheer courage and fanatic determination of the enemy and the strength of his natural defenses kept the XXIV Corps at bay. Action during the period 20–23 April consisted of heavily supported local attacks against key strongpoints.

When General Hodge renewed the XXIV Corps attack on 24 April, he was ready to throw the full weight of its power against the forces holding Shuri's outer defense ring. During the night of 23-24 April, however, unknown to the Americans and under cover of "the most intensive artillery fire yet experienced on the XXIV Corps front," 21 General Ushijima had withdrawn his defending units from the line that had held up the 7th and 96th Divisions for two weeks. All along the front, American forces now made sweeping and significant gains. and the heretofore-difficult Kakazu Ridge was taken with little effort.

After the 27th Division had entered the lines on the corps right flank in mid-April, 2/11 and 3/11 were reassigned from support of the 96th Division to reinforce the fires of 27th Division artillery. This change was made because "General Sheetz thought, even then, that the 1st Marine Division would be needed in the south, on the coast." ²² At this time, the 11th Marines commander, Colonel Brown, heavily reinforced his three 105mm battalions with regimental headquarters personnel so that as many men as possible could gain battle experience. ²³

²⁰ "62d Div Battle Lessons, Priority Dispatch No 19, dtd 20Apr45," in CinCPac-CinCPOA Bul 212-45, Translations and Interrogations No. 39, dtd 30Aug45, pp. 47-49.

²¹ Tenth Army G-2 Rpt No. 30, dtd 25Apr45.

²² Brown ltr II.

²³ Ibid.

Firing battery crewmen were not the only Marines in the 11th to gain on-the-job training in the south, for regimental communications personnel were kept exceptionally busy. Although radio was depended upon primarily, wiremen laid telephone wires from Army fire direction centers to the Marine units supporting XXIV Corps after frequent interference in 11th Marines radio circuits had made reliance on wire communications necessary.

Owing to a shortage of trained wiremen in the Army battalions, these same Marines in addition had to lay and maintain all lateral wire communications for three Army divisional artillery headquarters. This communication system permitted the rapid massing of all XXIV Corps and attached artillery fire whenever all other means of communication broke down 24 Forward observer teams of the 11th Marines also gained valuable experience when they went forward to the XXIV Corps infantry units their artillery battalions were supporting. The knowledge gained by the teams supporting the 27th Division was especially useful later when the 1st Marine Division relieved the 27th in the same general area.

Indications that greater Marine participation in the Shuri battle would be forthcoming occurred on 21 April when Tenth Army ordered General Geiger to make the 1st Tank Battalion available for attachment to the 27th Division. Although the IIIAC commander had no

compunction about his Marines fighting in the south, he was not happy at the prospect of their being committed piecemeal. If Marine assistance was needed in the south, it was Geiger's opinion that the entire 1st Marine Division should be committed. Although a warning order for the tank battalion displacement had been dispatched to the 1st Division, the actual movement orders were never issued and the matter was apparently dropped by Tenth Army. Tenth Army.

General Buckner acknowledged the need for a substantial infusion of fresh troops into the main battleline, and directed General Geiger, on 24 April, to designate one IIIAC division as Tenth Army reserve. One regiment of that division was to be ready to assemble and move south on 12 hours' notice. General Geiger selected the 1st Marine Division, and General del Valle placed the 1st Marines on alert status.²⁸

At this point, the question arises why the 2d Marine Division, in Tenth Army reserve, was not committed in action on Okinawa when it was apparent that it was needed. On 9 April, Admiral Nimitz authorized General Watson's division to return and debark at Saipan; on the 14th, the division was released from Tenth Army reserve and reverted to IIIAC control, although it remained on Saipan. Both at this time, and in later critiques of the fighting on Okinawa, there was a strong body of senior offi-

²⁴ *Ibid*. General Brown added that "the 11th Marines used well over 1,000 miles of wire from April 29th to June 22d, having as a peak as much as 262 miles in operation at one time."

²⁵ Smith, Personal Narrative, p. 88.

²⁶ Ibid.

²⁷ Ibid.; IIIAC G-3 Jnl, 1Apr-30Jun45, 22Apr45 entry, hereafter IIIAC G-3 Jnl with date of entry cited.

²⁸ IIIAC AR, p. 4.

cers who felt that there was no sound reason why the 2d Marine Division could not have been employed to make an amphibious assault on the southeastern coast of Okinawa. Possibly, a second landing could have succeeded in cracking the Shuri barrier where the attack of the XXIV Corps in mid-April failed.

General Vandegrift suggested that the 2d Division be employed when he visited Okinawa on 21 April with Brigadier General Gerald C. Thomas, Admiral Nimitz, and Nimitz' chief of staff, Rear Admiral Forrest P. Sherman. When, during a meeting at Geiger's CP, Buckner stated that he was going to commit IIIAC divisions in the south shortly, Vandegrift:

did not object to the Marines being committed to the main fight—they were on Okinawa for this purpose. But I did question Buckner's tactical plan. Instead of trying to slug it out with the enemy, Geiger, Thomas, and I argued for an amphibious landing in the rear or anyway on the flank of the enemy by Buckner's reserve, the 2d Marine Division on Saipan.

Forrest Sherman, among others, objected to a landing on the far east coast as impractical. We replied that the bay of our choice was the alternate landing area for the original operation, so apparently Buckner had thought it quite practical. Having been shot down on this point, Sherman claimed it would take too long to load out the 2d Division from Saipan. We promised him it could be underway in six hours.

Despite these and other arguments Sherman refused to back us, nor did Buckner seem impressed. I learned later that General Bruce, commanding the 77th Army Division which had fought so well on Guam, proposed a similar plan as did Kelly Turner, whose transports were being hurt by the kamikaze tactic.²⁹

Although General Bruce had also pressed for a second landing, for his troops had all but captured Ie Shima. Buckner refused because his G-4 had told him that food but not ammunition could be supplied for this project. In addition, the site of the proposed 77th Division landing was so far south of the main Tenth Army line at that time, neither XXIV Corps artillery nor troops could support it. Besides, at the time that the 77th was available, it was needed in the line as the 7th, 27th, and 96th Divisions were in bad shape because of casualties and fatigue. Nor did Buckner want to use the 2d Marine Division for a second landing, for it was scheduled to invade Kikai Shima. north of Okinawa, in July.

The Tenth Army commander was evidently convinced that the greater need was for fresh troops on the Shuri front and that a landing on the south-eastern beaches was logistically infeasible. Despite the arguments presented by General Vandegrift in favor of such a tactic, he was not supported by either Nimitz or Sherman, and Buckner remained unmoved in his decision.

He faced the basic alternatives of a two-corps frontal attack against Shuri or an envelopment of the enemy forces facing his troops. Having decided against the landing in the enemy rear, his next step was to commit IIIAC in the south.

²⁹ Alexander A. Vandegrift and Robert B. Asprey, Once a Marine (New York: W. W. Norton and Company, Inc., 1964), p. 290, hereafter Vandegrift and Asprey, Once A Marine.

THE DEFENSE STIFFENS 197

The Marines were available to the Tenth Army commander as a result of change in the ICEBERG plan of operations. On 26 April, General Buckner was informed that Phase III of the plan. the projected invasion of Miyako Shima in the Sakashima Group east of Taiwan, was cancelled. This high-level decision by the JCS freed IIIAC from the Mivako operation and permitted Buckner to insert that corps into the southern Okinawa line.30 The next day, the army commander declared his intent to attach the 1st Division to XXIV Corps at an early date in order to relieve the understrength and badly battered 27th Division for garrison duty under Island Command.³¹ Also on 27 April, the 77th Infantry Division completed its move from Ie Shima to Okinawa, and its leading elements moved into position to relieve the 96th the next day.

Matters concerning the future employment of IIIAC units were discussed at a conference held at Tenth Army headquarters on 28 April. Colonel Walter A. Wachtler, General Geiger's G-3, was informed that the 1st Marine Division was to be attached to XXIV Corps on the last day of April. General del Valle's troops would begin moving south to relieve the 27th Division on

that same day. Upon its relief, the 27th was to move north to relieve the 6th Marine Division, which would then move to an assembly area near Chibana to await further orders for the movement south. It was planned that, on or about 7 May, the IIIAC was to take over the zone held at that time by the 1st Marine Division and, simultaneously, Tenth Army would then assume tactical control of the two-corps front. A coordinated army attack would be made soon thereafter.³²

1ST MARINE DIVISION JOINS XXIV CORPS 33

While the XXIV Corps made preparations to relieve two of its frontline divisions, the attack to the south continued. The enemy reacted savagely to the grinding advance of the 96th Division, throwing counterattacks, repeated artillery and mortar barrages, and never-ending infiltration attempts in the soldiers' path. The division objective was the Maeda Escarpment. Retention of this position was vital to Thirtysecond Army defense plans, because the terrain offered a commanding view of all of the Japanese positions as far as the Shuri foothills, and at the same time guaranteed continued enemy ob-

³⁰ Of this assault, the FMFPac commander informed the Commandant of the Marine Corps that it was his "opinion that the target is unnecessary—practically in a [Japanese] rear area and its capture will cost more than Iwo Jima." LtGen Holland M. Smith ltr to CMC, dtd 27Mar45 (Vandegrift Personal Correspondence File, HistBr, HQMC).

^{31 1}st MarDiv G-3 Jnl, 27Apr45.

³² IIIAC AR, p. 44.

³³ Unless otherwise indicated, the material in this section is derived from: Tenth Army AR; XXIV Corps AR; TAF AR; TAF PeriodicRpts, Apr-May45; ADC Daily IntelSums, Apr-May45; 1st MarDiv SAR; 7th InfDiv AR; 27th InfDiv OpRpt; 77th InfDiv OpRpt, Okinawa; 96th InfDiv AR; 1st Mar SAR; 5th Mar SAR, 22Apr-23Jun45, n.d., hereafter 5th Mar SAR; 7th Mar SAR.

servation into American lines.³⁴ The region surrounding Maeda, therefore, became the focus of ferocious fighting when the enemy attempted to retain the dominating ground of the second Shuri defensive ring. On 29 April, units of the 77th Division began relief of the 96th Division and immediately took up the attack. The soldiers of the 77th were very tired from the fighting they had just experienced on Ie Shima, and the division was far understrength because of casualty losses. As a result, it could make but slight gains against the highly developed defenses.

The 27th Division lines on the 29th had been pushed through Kuwan and Miyagusuku during a daylong drive, which exposed deeply dug-in, heavily mined Japanese positions. These extended throughout the rugged hills and ridges that bordered the east and southeast sides of Machinato airfield. At 0600 on the following day, the 1st Marine Division was attached to XXIV Corps. Immediately thereafter, march serials of the 1st Marines and 1st Tank Battalion began moving to the 27th Division area in the south. The Army division, meanwhile, continued its attack south of Machinato airfield. At 1000, the first of the Marine units began moving into 27th Division lines even as it halted its forward progress and disengaged its advance patrols, which had been caught in a heavy fire fight.

On the extreme right of the corps line, beginning at Kuwan, 1/1 took up positions, which made a half-circle around the south of Machinato and joined up with 3/1 just to the northeast

of Nakanishi. No orders were issued for the resumption of the attack in this area, so the Marines spent the rest of 30 April digging in, improving existing defenses, and registering defensive fires.³⁵ (See Map III, Map Section.)

The commander of 3/1 had been informed by the commander of the relieved Army battalion that some Japanese were still holed-up in Miyagusuku. Marines, dispatched to mop up, moved towards the village, whereupon enemy artillery and mortar fire began falling on them. Under this cover, Japanese troops began infiltrating back into Miyagusuku in some strength. After being pinned down in the village ruins by the concentrated fire, the Marines were forced to withdraw; they set up north of the village for the night. At dusk, the 3/1 reserve was committed on the left of the line, where it tied in with the one yet-unrelieved unit of the 27th Division.36

The 77th Division completed the relief of the 96th at the same time the 1st Marines took over the right of the 27th Division lines. At noon, General Bruce assumed command of the zone from General Bradley and, throughout the day, 77th Division troops attempted to improve their positions on the escarpment. Despite heavy supporting fires, the sheer fury and fanatic determination of the defenders forced the attackers back to defensive positions of the previous night.

³⁴ Okinawa Operations Record, p. 91.

as 1st Bn, 1st Mar SAR, 23Feb-21Jun45, n.d.,
 p. 3, hereafter 1/1 SAR.

³⁶ 3d Bn, 1st Mar SAR, Phase I and II of the Nansei Shoto Operations, dtd 10Jul45, p. 9, hereafter 3/1 SAR.

THE DEFENSE STIFFENS 199

By midafternoon of 1 May, two of the 1st Division assault regiments, the 1st Marines on the right and the 5th Marines on the left, had relieved the 27th Division; General del Valle assumed command of the former Army zone at 1400. (See Map 13.) Although this action marked the official entry of the 1st Division into the southern front, the 11th Marines had been in the vanguard when it supported the 7th, 27th, and 96th Divisions throughout most of the fighting in April.³⁷ The artillery battalions of the 27th Division remained in position to continue supporting the 1st and 77th Divisions in their attack to the south.38

Even before completing relief of the 27th Division on 1 May, General del Valle's Marines saw clearly the results of combat in southern Okinawa, and soon learned of the tenacity of the defenders. When the 5th Marines relieved the remaining Army regiments during the afternoon of the 1st, they learned how hard these units had been hit. Each 2/5 infantry company replaced one depleted battalion of the 105th, and 3/5 took over the area held by the 106th. At 1400, while consolidating their posi-

tions south of Awacha, 2/5 Marines observed about a platoon of Army tanks moving south in the town. As soon as the tanks had emerged from the town, they were hit by 47mm AT fire within 20 yards of the Marine line.³⁹ Perhaps even more disturbing to the Marines was the news that their unit identification and the location of their front had already been noted on an enemy map captured just that day.⁴⁰

General del Valle's men continued their defensive activities on their first day in the south. By 1700, all lines had been tied in, and 1/5 had taken up positions in a reserve area. As the frontline Marines dug in, preparations were made for a fully supported division attack scheduled for the following day, with the north bank of the Asa Kawa (River) as the objective. The corps commander instructed General Valle to exert constant pressure against the enemy and to support the 77th Division attack with fire and maneuver.41 Because it flanked the Army division, the 5th Marines was assigned this task.

In order to prevent an American penetration after the 27th Division had taken Gusukuma, the Japanese had been forced to reform their west coast battleline. It now was held by a major portion of the 62d Division, which was positioned along a line that ran generally from Jichaku and Uchima through the ridges north of Dakeshi to Awacha. In addition, there were "powerful elements of the Division scattered and re-

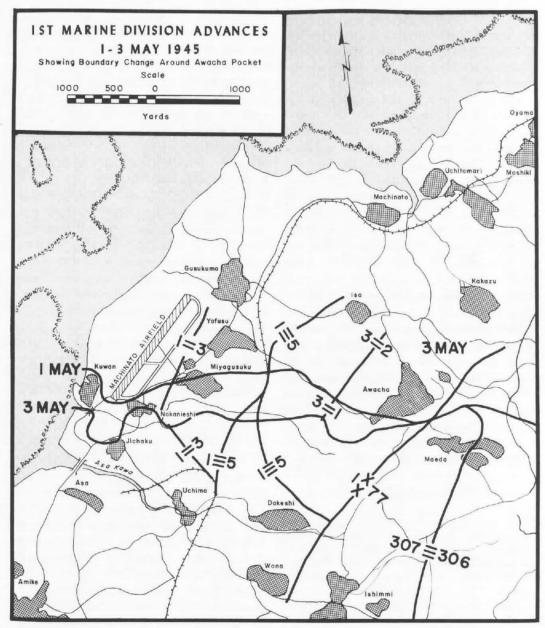
³⁷ "On 29 April, Headquarters, 11th Marines assumed command of its scattered battalions in the zone of and reinforcing the 27th Division, the two battalions with the 7th and 96th Divisions displacing into that area. All four battalions of the 11th Marines were commended by the Army divisions with which they served." Brown ltr II, copies of commendations appended.

³⁸ One battalion, the 249th Field Artillery, accompanied the 27th Division when it went north and furnished support during infantry mop-up activities. This unit returned south on 29 May to reinforce the fires of IHAC Artillery.

³⁹ 2d Bn, 5th Mar SAR, Okinawa, 1Apr-22Jun45, n.d., pp. 2-3, hereafter 2/5 SAR.

^{40 1}st MarDiv G-3 Jnl, 1May45.

⁴¹ Ibid.



MAP 13 T. L. RUSSELL

THE DEFENSE STIFFENS

maining in the cave positions within the [American] lines still offering resistance." ⁴² It was these forces with which the 1st Marines would have to contend.

The 1st of May brought cloudy and cooler weather, and sporadic showers heralded the Okinawa rainy period, which, in itself, serves as a harbinger of the approaching typhoon season (July-November). During the previous night, all 1st Marines battalions had received intermittent mortar and artillery fire. The day was devoted by 1/1 to patrolling its front and attempting to readjust its lines. A reconnaissance patrol discovered that a deep L-shaped ravine cut across the entire battalion front and that it formed a natural barrier to the next logical objective. The Marines also found that the retreating enemy had blown out the fill where the main north-south highway crossed this chasm. Added to the enemy artillery and antitank guns registered on the area, this obstacle obviously would prohibit an armor-supported infantry penetration.

A patrol sent from one of the Marine rifle companies to the west of the ravine to scout out other approaches was taken under extremely heavy fire that came from the steep cliffs along the far side of the declivity. It was apparent that the enemy, from positions on the high ground to the south and southeast of the Asa Kawa, had excellent observation of the battalion approach route and that the Marines were going to have a difficult time reaching and crossing the river.

On the left of the regiment, meanwhile, 3/1 prepared for a second attempt to secure Mivagusuku, this time with the support of seven tanks from the 1st Tank Battalion, four of them mounting flamethrowers. The flat traiectory tank cannon fire blasted the houses and walls still standing, and 300 gallons of flaming napalm set the entire pyre aflame.43 At 1045, when the fires had died down, a small patrol passed through without enemy opposition. Approximately two and a half hours later, the rest of the battalion followed. and, as it cleared Mivagusuku, there was a step-up in the intermittent Japanese mortar and artillery fire that had been falling since before dawn. Added to this fire was that of enemy riflemen and machine gunners. Increased casualties and the difficulties encountered in evacuating them forced the assault companies to withdraw under a smoke screen and mortar barrage once the battalion commander had given permission for such a move. By 1900, the battalion returned to the positions it had occupied on 30 April.

⁴² Okinawa Operations Record, p. 97.

⁴³ 1st TkBn Summaries of Tank Action, 15Apr-23Jun45, hereafter 1st TkBn Sum, with dates of action. According to the 3/1 SAR, p. 10, the tanks supporting this action were Army mediums, but the 1st Tank Battalion lists them as belonging to its own Company A. The flame tanks came from Company B, 713th Tank Battalion, which was attached first to the 1st Marine Division and later to IIIAC. This battalion was one of the first Army armored units to be equipped with and trained in the use of an improved tank-mounted flame thrower, which replaced the 75mm gun in the medium tank. Appleman, et. al., Okinawa Battle, p. 256.

The 1st Division attack to the Asa on 2 May began in driving rain which seriously limited visibility and reduced the amount of effective air support supplied that day. The two frontline Army divisions in XXIV Corps attacked enemyheld ridge positions containing pillboxes and mutually supporting small arms and automatic weapons emplacements. Added to these barriers and the destructiveness of Japanese artillery fire was the foe's determined and ferocious refusal to yield any ground.

When the 5th Marines jumped off at 0900, following artillery, naval gunfire, and some air preparation, 2/5 on the extreme left came under flanking fire from positions in front of the 307th's lines. Within an hour, the 2d Battalion was pinned down, and, by 1100, heavy casualties forced its withdrawal under a smoke cover to its original positions. As soon as the 3d Battalion crossed its line of departure, it too came under the frontal and flanking fire that had driven 2/5 back. "The advance was untenable and had to be withdrawn to initial positions." 44 Because the 5th Marines was unable to advance, Company L of 3/1 (on the battalion left) was stopped in its attempt to move beyond Miyagusuku with Company K. The latter, however, was not pinned down and was able to progress beyond the edge of the ruins that were once a village. At 1446, the 1st Marines commander, Colonel Chappell, was ordered to change the axis of the regimental attack from due south to the southeast. General del Valle had

reasoned that the new attack direction, which would hit the flank of many of the positions holding up the 5th Marines, would enable both Company L and his left regiment to continue the advance.

After new attack orders had been issued, battalion boundaries adjusted, and a 10-minute artillery barrage laid, the 1st Marines attack was resumed at 1630 against very heavy fire. By dark. 3/1 had fought its way to a small series of hills approximately 300 yards south of Miyagusuku. Pouring rain, machine gun fire, and grenades began falling on the leading elements of the assault as the troops gained this ground. Here they began digging in at 2000 for the night. Almost immediately, the enemy began the first in a series of infiltration attempts which were to mark the hours of darkness. The violence of the handto-hand clashes on the hill held by Company K was reflected in a comment the next morning by one of the Marines, who said that this had been the grimmest night he had spent so far on Okinawa.45

On the extreme right of the division, 1/1 ran into equally heavy resistance in its effort to cross the ravine facing it. Although one company had already passed through Nakanishi, and was in position by 1000 to plunge into the ravine where it angled north towards Miyagusuku, the slowness of the attack to the left of the 1st Marines presaged caution, and the 1/1 commander was told to be wary of exposing his troops to enflade fire.

[&]quot;LtCol Martin C. Roth ltr to CMC, dtd 18Mar55.

^{45 3/1} SAR, p. 13.

THE DEFENSE STIFFENS 203

Despite all precautionary measures, including the blasting of enemy positions by self-propelled assault guns at the beginning of the attack, Japanese fire continued to pour from the caves and heights overlooking the defile to catch the advancing troops. Disregarding this fusilade and the casualties resulting from it, Company B managed to gain a defiladed position just short of the initial objective. At this point, however, the Marines were cut off both front and rear by enemy fire. At 1300, orders for a general withdrawal were issued, and the company disengaged and pulled back to high ground under the cover of smoke.

At 1630, when the attack was resumed in the new direction, the 1st Battalion attacked straight across the ravine in order to ensure flank protection before making the southeasterly move. The impetus of the drive carried Company A to the outskirts of Jichaku, where it dug in. By the end of a quiet but wet night, the assault units had established a firm line where the division awaited the joining of RCT-7.

The 7th Marines had displaced south on the morning of the attack, its battalions moving to the vicinity of Uchitomari. On the following day, 3 May, the regimental CP displaced forward to a point about 200 yards north of Gusukuma, while the 1st and 2d Battalions took up beach defense positions in the vicinity of Machinato airfield. The 3d Battalion was attached to the 5th Marines to assist the advance of that regiment.

Continuing the attack on 3 May, the division assigned intermediate and final

objectives to the 1st Marines. The first began at the railroad spur bridge crossing the Asa River between Asa and Uchima, and extended northeast, generally following the spur initially and then the main line itself, to a point just east of Miyagusuku. The second began at the same bridge, but ran generally east along the high ground between Dakeshi and Wana to the division boundary. The line between the attacking regiments, bent back to reflect the assignment given the 1st Marines, gave to the 5th the thankless task of clearing out the confused terrain that soon would be called Awacha Pocket.

Although the 5th Marines gained about 500-600 yards in its zone, the 1st became heavily engaged in fire fights all along the line and was restricted to limited gains. Forward elements of 1/1 ran into difficulty in every direction; Company F,46 attacking Jichaku, was held up by a stubborn defense, and Company A was cut up in its attempt to reduce the ravine position that had stymied the battalion on the previous day. Neither company was able to move forward and both were forced to withdraw under the cover of smoke late in the morning, carrying with them the large number of casualties they had sustained. Because it appeared that the attack would not succeed without armor support, plans were made to use tanks after the road south of Kuwan had been cleared of mines. After dark, an engi-

⁴⁰ Because both Companies B and C were badly shot up on the previous day, Company F was attached to 1/1 prior to the redirected attack that had begun at 1630 on 2 May.

neer mine-clearing team, protected by infantry began reconnoitering the proposed armor attack route.⁴⁷

Company L, on the left of the 1st Marines line, was unable to move until 3/5 had seized a high hill to the left front of the company. After it took the hill, the battalion was driven off at 1555 by a heavy enemy artillery concentration. Company L was ordered to retake the objective, and, following a 10-minute 81mm mortar barrage, gained the hilltop 20 minutes later. Here, the company was pinned down by Japanese fire coming from high ground to the front and on its flanks. When Company K was unable to close in on L and had to fall back, Company I was committed on the right of K to close a gap that had developed along the battalion boundary. The regiment then assigned Company G of 2/1 to back-up the 1,200-yard front of 3/1.

To escape the furious machine gun and mortar fire that had followed it after it was driven off the hill on the right of 3/1, 3/5 was forced to fall back another 100 yards; its advances on 3 May were limited to 200-300 yards. Passing through 2/5 that morning to begin its attack with two companies in the assault, the 1st Battalion, 5th

Marines, was able to gain some 500-600 yards, but was forced in late afternoon to bend its lines back to tie in with 3/5. Immediately upon being relieved, 2/5 swung over to its left to take over part of the 307th Infantry lines on the outskirts of Awacha. (See Map 13.)

Once its 2d Battalion was relieved by 2/5, the 307th Infantry moved it to the left and, with all three of its battalions on line, mopped up the top of the escarpment—and the upper part of its reverse slope—during the day. By nightfall, the Army regiment held positions commanding the Japanese defensive alignment all the way back to the Shuri foothills. Despite having been pushed back, the enemy still determinedly refused the Americans further gains and fanatically resisted from reverse-slope caves. sometimes counterattacking in company and platoon strength to regain critical terrain.

The ferocity of Japanese resistance continued unabated all along the XXIV Corps line, for as veteran units were annihilated, they were quickly rebuilt with fresh rear area troops, or replaced with new infantry elements. General Hodge's dire prediction at the beginning of the 19 April attack that "it is going to be really tough . . . and that I see no way to get [the Japanese] out except blast them out yard by yard. . . ." 48 was being all too grimly substantiated.

⁴⁷ This team removed all mines in the road until it came to a spot where a shell crater, flanked by rice paddies, would effectively block tank traffic. Upon returning to its lines, the troops were nearly cut off by a large enemy unit that had attempted to work its way around the rear of the patrol. After a brisk fire fight in which there were some Marine casualties, the patrol regained its lines. 1st Mar SAR, p. 10.

⁴⁸ CG, XXIV Corps ltr to CGAFPOA, dtd 17Apr45, quoted in Appleman et. al., Okinawa Battle, p. 185.

THE JAPANESE COUNTERATTACK 49

During the grueling see-saw battle in the south, both sides suffered heavily. The slow but perceptible American gains were costly, but the Japanese paid the higher price. The 62d Division bore the brunt of the April attack and by the end of the month its combat strength was less than half of what it had been originally. Although many Thirtu-second Army officers viewed the Japanese cause on Okinawa as hopeless, they were buoved up by the fact "that after thirty consecutive days of systematic fighting the main body of [our] fighting forces should remain intact. . . . " 50 Not yet bloodied in the fight for Shuri were most of the units of the 24th Division, 44th IMB, and 5th Artillery Command. An attitude favoring the offense permeated General Ushijima's command, whose members considered that commitment of these fresh troops in one major effort would effectively blunt the American drive.

Prior to the landings on the west coast, the expectation of an American amphibious assault at Minatoga had caused the *Thirty-second Army* commander to deploy a considerable portion of his strength in that area. But, by the

end of April, the steady attrition of the forces manning the Shuri outer defense ring caused General Ushijima to reappraise his situation and reexamine his mission. Since he had been ordered to prolong the battle as long as possible and inflict heavy casualties on the invaders, Ushijima decided to utilize the units immobilized in the southeast to reinforce the Shuri positions.

Implementing this decision, the 24th Division and the 44th IMB were ordered to begin a movement north on 22 April. The 24th, recovering control of its 22d Regiment from the 62d Division, was to occupy defensive positions in a line from Gaia on the east coast to Maeda at the eastern end of the Urasoe-Mura escarpment. The depleted battalions of the hard-hit 62d Division were to concentrate in the area from Maeda to the west coast near Gusukuma. Taking up blocking positions behind the 62d on the high ground to the south and east of the Asa River, the 44th IMB was to cover Naha and the ridges and draws flanking to the west of Shuri.

To protect the area south of the Naha-Yonabaru valley, and to forestall further American landings on the west coast, both Admiral Ota's force and a provisional guard group, formed to guard the Chinen Peninsula, were kept in place. The Chinen units were not to make a last-ditch stand, but were to make a fighting withdrawal to Shuri if the southeastern beaches were invaded.

In less than a week, by 27 April, the new enemy defensive setup had been established. But even small local Japanese counterattacks failed, despite the reconstitution of the frontlines and the infusion of fresh troops. Steadily,

[&]quot;Unless otherwise noted, the material in this section is derived from: Tenth Army AR; XXIV Corps AR; 1st MarDiv SAR; 7th Inf-Div AR; 77th InfDiv OpRpt, Okinawa; 1st Mar SAR; 5th Mar SAR; Okinawa Operations Record; IntelMono; Shimada Interrogation; Yahara Interrogation; Hayashi and Coox, Kōgun.

⁵⁰ Okinawa Operations Record, 92-93.

XXIV Corps units encroached upon enemy positions and forced their defenders back. In the *Thirty-second Army* headquarters deep below Shuri Castle, General Cho led other firebrands in an attempt to convince the army commander that conditions were favorable for an all-out, army-sized counterattack, employing the relatively intact 24th Division as the spearhead.

Colonel Yahara was a lone dissenter to the plan. His belief that the Japanese attack would end in abject failure and certain defeat was based on several factors. He noted that the Americans, positioned on commanding ground, were materially and numerically superior. Fatalistically prophesying an inevitable Japanese defeat no matter what, the colonel reasoned that the army should "maintain to the bitter end the principle of a strategic holding action." 51 Any other course of action would doom the army, be detrimental to its mission, and open the way for an otherwise earlier invasion of the Japanese homeland.

Despite Colonel Yahara's impassioned and reasoned arguments, General Cho, backed by other proponents of the offensive—the division and brigade commanders—swayed Ushijima to their way of thinking, and, in the end, prevailed. In scope and desired objectives, the attack plan was exceedingly ambitious; it called for nothing less than the destruction of XXIV Corps and capture of Futema and its environs.⁵²

(See Map IV, Map Section.)

The counterattack was to begin at 0500 (Y-Hour) on 4 May (X-Day). The Japanese believed it would be successful because they knew a relief of the American lines was then taking place.53 At Y-Hour, the 89th Regiment (on the right) would begin a penetration of the 7th Division front to gain its objective, the Minami-Uebaru foothills, by sunset. In the center, the 22d Regiment was to hold its positions near Kochi and Onaga, where it would support the assaulting units with fire. When the 89th Regiment formed an east-west line at Tanabaru. the initial objective, the 22d would move out, destroying any American unit remaining to its front, and follow up in rear center of the division main effort to be made by the 32d Regiment. At Y-Hour, the 32d would drive forward to seize 77th Division positions southeast of Maeda, and then continue on to gain the heights west of Tanabaru by sunset also.

Armored support of the attack was to be supplied by the 27th Tank Regiment, after it had moved from positions near Ishimmi to penetrate the 77th Division lines west of Kochi. Here, the tanks would take up new positions to assist the 22d and 32d Regiments. The day before the attack, the 44th IMB was to move to the area northwest of Shuri, where the brigade would provide leftflank security until the initial objective was taken. Immediately thereafter, the 44th would swing north to Oyama and the coast just beyond, to isolate the 1st Marine Division from the battle. This task would be supported by the hereto-

⁵¹ Okinawa Operations Record, pp. 76-77.

⁵² Mistakenly, the Japanese believed that Tenth Army headquarters was located at Futema; actually, this is where the 96th Division CP was sited.

⁵³ Hayashi, Kogun, p. 142.

fore-uncommitted 62d Division. To make certain that the Marines would be cut off, the Japanese planners had reinforced the 44th IMB with a considerable number of armored, artillery, and antitank elements. On the night of 3-4 May, the guns, mortars, and howitzers of the 5th Artillery Command were to move out of their hidden positions into the open to provide the Japanese attack with full gunfire support. The Thirtysecond Army also called upon Admiral Ota to participate in the massive counterattack, for he was directed to form from his naval command four infantry battalions to be used as army reserve in exploiting the breakthrough.

The Japanese attack plan provided also for hitting the open flanks of the XXIV Corps. Embarking from Naha on the night of 3-4 May, a makeshift navy of landing barges, small craft, and native canoes was to land a major portion of the 26th Shipping Engineer Regiment behind 1st Marine Division lines at Oyama. Concurrently, elements of the 26th, 28th, and 29th Sea Raiding Squadrons were to wade the reef on the Marine flank, go ashore in the vicinity of Kuwan, and more inland to support the counterlanding of the 26th. Committed to the west coast attack was a total of approximately 700 men.

Another envelopment was to be attempted on the east coast where about 500 men from the 23d Shipping Engineer Regiment and the 27th Sea Raiding Squadron would land behind the 7th Division at Tsuwa. The mission of both regiments was to infiltrate American rear areas in small groups and to destroy equipment and harass CPs with grenades and demolitions. No concerted

attacks were to be made unless assault groups numbered more than 100 men. If all went according to plan, the two counterlanding elements would join up near the center of the island to assist the 24th Division advance.⁵⁴

A never-changing assumption in ICE-BERG intelligence estimates was an enemy capability to mount a large-scale counterattack. As of the evening of 3 May, however, an analysis of recent enemy tactics indicated that he was more likely to continue fighting a series of delaying actions from successive positions, defending each one "until the troops on the position are nearly annihilated." 55 Since the American order of battle of enemy elements facing XXIV Corps was then current, and each enemy move and countermove had been viewed with respect to the related tactical situation, indications of an imminent major attack were not perceptible. Local counterattacks and stiffened resistance were merely attributed to the infusion of new strength into Japanese lines. XXIV Corps troops were not caught offguard, however, when the attack was finally mounted.

Preceding the two-day struggle—called by Colonel Yahara "the decisive action of the campaign" ⁵⁶—the fifth mass *Kamikaze* attack struck at dusk on 3 May. Tokyo had notified the *Fifth Air Fleet* on 30 April of the impending

⁵⁴ "POW Interrogation No. 38, Superior Pvt, Hq, 2d Co., 26th ShpgEngrRegt (CO's orderly)," in 1st MarDiv G-2 Periodic Rpt No. 39, dtd 10May45.

⁵⁵ Tenth Army G-2 Rpt Nos. 33 and 39, dtd 28Apr and 4May45 respectively.

⁵⁶ Yahara Interrogation.

Thirty-second Army attack.⁵⁷ The Japanese air command then issued orders for a mass suicide raid to be launched on 3 May, prior to the beginning of the ground assault. *Kikusui* No. 5 targets were to be American supply areas, airfields, and the ever-suffering radar pickets.⁵⁸

Although they were to have played only a secondary role in the overall attack, the Kamikaze pilots were more destructive and successful in what they did than was the Japanese infantry. In two hours, however, 36 of the 125 suiciders in this raid were shot down according to the claims of antiaircraft gunners ashore and afloat, and those of carrierand land-based American pilots.59 Japanese sources note that a total of 159 planes of all types participated in the 3-4 May raid.60

Although a barrier of antiaircraft fire kept the conventional bombers at such heights over the airfields and the anchorage that they could cause only superficial damage, the suiciders bore in to inflict wide-spread havoc on the radar pickets. A destroyer and an LSM were sunk; two minclayers and a support landing craft (LCS) were damaged. Enemy bombers again appeared over the island shortly after midnight to hit Tenth Army rear area installations, but as before, accurate AAA fire kept them high over their potential targets and caused the bombing to be

erratic. A string of bombs fell near Sobe, however, and crashed through the overheads of IIIAC Evacuation Hospital No. 3, destroying two dug-in surgery wards, killing 13 and wounding 36 patients and medical personnel. Each adardirected TAF night fighters were unable to close with the enemy bombers because American electronic early-warning equipment was disrupted by "window" that had been dropped by four Japanese reconnaissance aircraft.

Beginning on 4 May at 0600, and for four hours thereafter, the Kamikazes pushed a murderous onslaught against the radar pickets to coincide with the Thirty-second Army ground effort. By the time that the morning forays and the one later at dusk against the escort carrier group were over, the number of naval casualties and ships damaged and sunk was sobering. There were 91 Americans killed, 280 wounded, and 283 missing on the 4th,64 and on the picket line, two destroyers and two LSMs were sunk; two other destroyers, a minesweeper, a light minelayer, and an LCS were damaged. 65 A turret on the cruiser Birmingham was hit by a suicider in the morning attack, and another enemy pilot succeeded in crashing the flight deck of the carrier Sangamon in the afternoon, causing an explosion which damaged both elevators and destroyed 21 planes.

⁵⁷ Fifth AirFlt Hist, p. 68.

⁵⁸ Ibid.

⁵⁹ CTF 51 AR, pt III, pp. 75-76; TAF pilots downed 3 planes to bring their claimed total to 145¼ kills. TAF Periodic Rpt No. 4, 3May45.

⁶⁰ Hattori, op. cit., table facing p. 132.

⁶¹ CTF 51 AR, pt III, pp. 75-76.

⁶² Tenth Army G-2 PeriodicRpt No. 40, dtd 5May45.

⁶³ Fifth AirFlt Hist, p. 72. Japanese use of "window" enabled many of their night sorties to reach Okinawa relatively unscathed.

 $^{^{\}rm 64}$ CTF 51 AR, pt III, pp. 77-79; pt V, sec H, pp. 7-10.

⁶⁵ For a closer view of the radar pickets' sufferings, see Morison, *Victory in the Pacific*, pp. 251-256.

Enemy air did not go unpunished on the 4th, for American pilots claimed to have destroyed a total of 95 Japanese aircraft. ADC flyers had their second most successful day, next to 12 April, for their claims totalled 60¾ kills, bringing TAF claims overall to 206 in less than a month of operations. 66

The Navy was not concerned solely with helping to beat off the aerial attacks, for Admiral Turner alerted his surface force to the possible threat accruing from suiciders in the enemy Sea Raiding Squadrons. He cautioned his "flycatcher" 67 screen of cruisers, destroyers, and gunboats on both coasts to be especially watchful. It was this screen that discovered the shipping engineer regiments attempting to slip behind American lines and assisted the ground forces in combating the counterlandings by illuminating and shelling them. When daylight of 4 May revealed the extent of the Japanese ground effort, the two battleships, five cruisers, and eight destroyers assigned as daytime gunfire support for XXIV Corps joined with artillery and air to blunt the Japanese infantry advance and silence its weapons support.

The Japanese ground offensive began shortly after dark on 3 May with a

steadily accelerating rate of artillery fire placed mainly on the frontlines of the 7th and 77th Divisions. As American guns replied in kind, the normal battlefield sounds became an almost unbearable cacophony. In a comparatively less noisier sector near Machinato airfield, LVT(A) crews on guard opened up on unidentified individuals they heard on the beach, and shortly thereafter, support chaft were seen firing at targets in the water just offshore. Less than an hour after this outbreak of firing, the 1st Marines reported enemy barges heading in for shore at Kuwan. 69

The landing took place here, instead of at Oyama as originally planned, because the landing craft carrying the bulk of the attack force had trouble negotiating the route through the reefs and lost their way. This error was further compounded by the fact that the troops went ashore at the exact point where Company B, 1/1, had anchored its night defense position.

The stealthy enemy approach went undetected by beach sentries and became known only when a clamorous babble signalled the opening of the Japanese attack. This alert resulted in an immediate response from the Marines; they opened up immediately at the overcrowded barges with fire from machine guns and mortars, previously sited to cover the reef. A combination of burning barges, flares, and tracers soon gave the battle scene an infernal glow. This illumination over the reef

⁶⁶ TAF PeriodicRpt No. 5, 4May45.

⁶⁷ The supporting force assigned craft nightly to a anti-small boat screen. The heavier fire support ships were designated to control the screen, to illuminate points of activity on request, and to harass suspected boat locations. These ships were nicknamed "flycatchers" as the result of their success one night following Admiral Turner's admonition to "be particularly alert as this looks like a fine night to catch flies." CTF 51 AR, pt V, sec C, pp. 6, 16.

⁶⁸ 3d ArmdAmphBn SAR, Nansei Shoto Operation, dtd 1Jul45, pp. 12-13.

^{69 1}st MarDiv G-3 Jnl, 4May45.

⁷⁰ "POW Interrogation No. 38, Superior Pvt, Hq, 2d Co, 26th ShpgEngRegt," op. cit.

revealed Japanese heads bobbing in the water and provided the Marine riflemen and machine gunners with targets which they raked unmercifully, blunting the raid. The 1st Marines commander immediately reinforced the threatened area, and LVT(A)s from the 3d Armored Amphibian Battalion took up blocking positions on the reef above Kuwan.

By 0245, those survivors of the ill-fated landing attempts who had gained the beach were being pounded steadily by all available weapons. Despite the immediate Marine reaction to the attempted Japanese envelopment from the sea, some enemy troops managed to infiltrate to the rear of 1/1 before the fighting began on the beach. These raiders were engaged by Company F, 2/1, in an intense fire fight, which ended with 75 enemy dead lying where they had fallen around the Marine positions.⁷²

Because he was left with but one rifle company as his regimental reserve, Colonel Chappell requested the attachment of a 7th Marines battalion to his regiment. Division approved the request and ordered 2/7 to move south to report to 1/1 for orders. Preceding the rest of his battalion, Lieutenant Colonel Berger and his staff arrived at the 1/1 CP at 0500 to find all in order and the Japanese threat contained. With the exception of scattered enemy remnants holed up in Kuwan, most of the 300-400 Japanese who had attempted the landing were dead, and were seen either lying on the beach or floating aimlessly in the

water amidst the flotsam of the early-morning battle. Lieutenant Colonel Berger's battalion, assigned to mop up the counterlanding area, began relieving the right flank elements of 1/1 at 0645 so that the 1st Battalion could continue the attack to the south.⁷³

Other enemy landings were attempted before dawn behind 1st Division lines farther up the west coast. Most of these Japanese efforts were doomed to failure either when the combined fire of naval vessels, LVT(A)s, infantry, and service troops caught the boats in the water or when, by light of day, the few Japanese able to reach shore were hunted down and killed. An estimated 65 enemy landed near Isa in the vicinity of the division CP; some who hid in the cane fields survived until dawn, only to be tracked down by 1st Reconnaissance Company scouts accompanied by war dogs and their handlers.

On the east coast, the counterlanding met with the same lack of success, for the "flycatchers" and 7th Division troops cut the shipping engineers to pieces, killing an estimated 400.⁷⁴ Thus, the *Thirty-second Army* gambit failed; there was little indication that the rest of Ushijima's counterattack plan could be fulfilled.

Japanese artillery fire continued through the night of 3-4 May, reaching a deafening thunder at 0430, when a half-hour cannonade was fired in preparation for the 24th Division attack. Added to the bursting fragments of the high-caliber shells were those of many

⁷¹ 1/1 SAR, p. 8.

⁷² 2d Bn, 1st Mar Narrative Rpt-ICEBERG, 23Feb-22Jun45, n.d., p. 4, hereafter 2/1 SAR.

⁷⁸ 2d Bn, 7th Mar SAR, 2May-22Jun45, dtd 2Jul45, p. 4, hereafter 2/7 SAR.

⁷⁴ Tenth Army POW Interrogation Rpt No. 10, Sgt Hiroshi Tamae, Hq, 23d ShpgEngRegt.

thousands of mortar projectiles which fell on the frontlines when the attackers attempted to breach XXIV Corps defenses. The Japanese assault units suffered heavily as they moved through their own fire to gain the American lines. The attack was blunted, however, under a blanket of steel laid down by naval gunfire, air, and 16 battalions of divisional artillery, backed up by 12 battalions of 155mm guns and 155mm and 8-inch howitzers from XXIV Corps artillery.

Beginning at daybreak, the first of 134 planes to fly support for XXIV Corps made its initial bombing run. By 1900, 77 tons of bombs, 450 rockets, and 22,000 rounds of machine gun and cannon ammunition had been expended on Japanese troop concentrations and artillery positions. The Even in the face of the *Kamikaze* attacks, gunfire support vessels, from battleships to patrol and landing craft, ranged the coastal waters delivering observed and called fires on enemy targets.

The heavy smoke that *Thirty-second* Army had ordered laid on American lines obscured from the Shuri heights the enemy's view of the progress of the battle. Despite the fact that it was a bald-faced lie, good news, telling of "the success of the offensive carried out by the 24th Division," ⁷⁷ poured into the

army command post at the opening of the attack.

The initial impetus of the attack on the Tenth Army left flank by the 89th Regiment was blunted by 7th Division troops, who had begun mopping up isolated pockets by noon. In the center, the 22d Regiment, unable to maintain attack momentum by following up what were to have been "successful" advances by right flank units, spent the day locked in a violent fire fight with 7th Division infantry in the Kochi-Onaga region.

The major drive of the 24th Division. mounted by the 32d Regiment, was towards the Urasoe-Mura escarpment, where the 44th IMB was to exploit and pour through the break it made to hit the rear of the 1st Marine Division. A day-long series of enemy attacks in strength all along the line fell far short of General Ushijima's goals, and darkness found Tenth Army units still in firm control of the escarpment. An inescapable conclusion was that the Japanese push had failed. Not only had XXIV Corps troops securely retained their original positions, but in some cases, even in the face of withering enemy fire and stubborn Japanese resistance, the Americans had attacked and captured some enemy territory.

The 1st Marine Division attack on 4 May was delayed twice, from 0800 to 0900 and then to 1000, owing to the need for its units to be reorganized and resupplied. As soon as the assault battalions of the 1st and 5th Marines resumed their advance, heavy and well-placed fire from the 62d Division pinned down the left flank company of 1/1 east

⁷⁵ XXIV Corps Arty AR, p. 8; Anx C, encl No. 2, p. 8.

 $^{^{78}\} CTF$ 51 AR, pt V, sec C, p. 53.

⁷⁷ Okinawa Operations Record, p. 98. Students of the Pacific War will note that, in general, Japanese battle commanders consistently were unable or refused to report their failures or the prospect of an imminent defeat until long after these were all but accomplished facts.

of Jichaku, and caused heavy casualties. The left flank of 3/1 received machine gun fire from both its front and from its flanks, and was unable to advance. By 1700, however, except for a short stretch of enemy territory extending from the gap in the left center of 3/1 lines to the eastern edge of Jichaku, the leading elements of the 1st Marines were only a few hundred yards away from the final regimental objective, the north bank of the Asa Kawa. In midafternoon, division attached 3/7 to the 5th Marines, and Colonel Griebel moved the battalion into blocking positions behind his 3d Battalion.

As darkness fell on the evening of 4 May, its gloom was no greater than that already pervading Thirty-second Army headquarters. As the shambles of the thwarted counterattack were surveyed by the staff, it was quite apparent that the effort was a failure. The commander of the 24th Division, General Amamiya, nonetheless, ordered the 32d Regiment to try again after dark what it had failed to accomplish earlier that day. Following an extremely heavy artillery and mortar barrage, the regiment hit the frontlines of the 77th Division at 0200 on 5 May in an attempt to penetrate the 306th Infantry positions. Despite the blunting of its initial attack by American artillery, the 32d returned at dawn, this time with armored support. The assaulting force received the same reception it had been given earlier; six tanks were destroyed and the remnants of the regiment forced to withdraw. In the course of these attacks, 3/32 had suffered crippling casualties

and the 1st and 2d Battalions of the regiment had been wiped out.⁷⁸

The survivors of the several counterattacks were hunted down by Tenth Army troops at the same time the frontline divisions consolidated their positions and prepared to resume the advance. Only in the 1st Marine Division zone was the pattern of enemy opposition consistent with that occurring before the counterattack of the 4th. Desperation arising from the failure of the major 24th Division effort further spurred the shaken troops of the 62d Division to make a more steadfast stand Marine against advances. Japanese strength was concentrated on the left of the 1st Division zone, where lastditch attempts were made to guard the vital western approaches to Shuri. Attacking platoons were hit from all sides by fire emanating from caves, pillboxes, and fortified tombs.

Overcoming this opposition difficulty, General del Valle's troops made substantial gains during the day. On the left flank, the 5th Marines registered encouraging progress, advancing up to 600 yards in some parts of its zone. Following close behind the 1st Marines, the 7th filled the gap on the right flank which resulted from the eastward swing of the division. In the course of the day's action, the 1st Marine Division succeeded in reaching the Asa Kawa; and by evening, frontline units began digging in on the commanding ground overlooking the river

⁷⁸ Okinawa Operations Record, "Record of the 24th Division," pp. 174, 177, states: "The 2d Battalion was completely enveloped by the enemy and its escape became impossible."

awaiting new enemy counterattacks which never materialized.

Casualty figures following these two days of battle revealed that the 7th and 77th Divisions, which had felt the full fury of the counterattack, lost a total of 714 soldiers killed, wounded, and missing in action.79 The 1st Marine Division, which had continued its southerly drive in the same period, suffered totalling corresponding losses Marines.80 Reflecting the fury with which the enemy had fought and the punishment that he had sustained, the Japanese losses were at least 6,227 men,81 all dead and almost all of them irreplaceable veteran infantry troops.

Checked by the tremendous firepower of the Tenth Army, each Japanese division in the attack had been chopped down to approximately 20 or 25 percent of its original strength, and enemy artillery strength was halved. In addition to these losses, Ushijima lost 59 artillery pieces destroyed in American air-naval gunfire-artillery bombardments. As a result, never again in the Okinawa campaign did Tenth Army troops receive such intensively destructive Japanese artillery fire as that which had preceded

the doomed enemy counterattacks. The net result of this two-day Japanese effort was that the *Thirty-second Army* was compelled to abandon the offensive on the evening of the 5th and to return to its old positions.⁸²

In the end, the decisive defeat of the Japanese counterattack bore out the dire predictions of Colonel Yahara. The senior operations officer also won a tearful promise from his army commander that his, Yahara's, counsel would be followed in the future. The defensive pattern then in effect in the 62d Division zone was to be duplicated across the entire army front. Additionally, the 24th Division and the 5th Artillery Command were to reorganize; their tactics would be revised to consist of holding actions in previously prepared and strongly fortified positions. This revision would force the Americans to advance in the face of withering fire, gaining little. The final judgment on the worth of the Japanese counterattack was given by its strongest proponent, General Cho. "After this ill-starred action," Ushijima's chief of staff was reported by a reliable observer as having "abandoned all hope of a successful outcome of the operation and declared that only time intervened between defeat and the 32d Army." 83

⁷⁰ Appleman, et. al., Okinawa Battle, p. 302.

^{80 1}st MarDiv WarD, May45.

⁸¹ This is the number of enemy dead that was counted in front of XXIV Corps lines. It may be considered a minimum figure, since the Japanese undoubtedly evacuated some of their dead and some of the wounded who died later.

⁸² Hayashi and Coox, $K\bar{o}gun$, pp. 142–143.

⁸³ Shimada Interrogation.

Forging Ahead

IIIAC ON THE LINES 1

On 5 May, Tenth Army ordered the attack to the south continued on the 7th with two corps abreast; IIIAC on the right, XXIV Corps on the left.2 (See Map IV, Map Section.) With two corps now poised for the assault, Tenth Army assumed direct command of the southern front. The day before the attack, 6 May, General Geiger's CP opened at a new location near Futema, where the operation order was received. Effective at 0600 on the 7th, the 1st Division would revert to IIIAC control and the latter would then take over the zone of action for which General del Valle had been responsible previously.3 The 7 May attack was a prelude to a second and major assault to be launched on 11 May. (See Map 14.) The objective of the first attack was to gain favorable jump-off positions for the second one, which was to be directed against the Shuri defenses. Before IIIAC units could get into position for the scheduled 7 May attack, the Marines had to get across the Asa River estuary.

General Geiger ordered the 1st Division to attack south on the 7th, with the main effort on its left. The 6th Division was to relieve the 1st on the right of the corps zone with one regimental combat team before 1600 on 8 May. Both Marine divisions spent 6 May readying for the next day's work; General Shepherd's division moved to assembly areas preparatory to its commitment, and the 1st maintained pressure on the enemy. During the course of this day, as $2/7^4$ stood fast along the Asa River estuary line, other elements of the division were unable to budge virtually a stonewall defense. Despite accurate counterbattery fire, enemy artillery activity increased noticeably. Two tanks working in front of the 5th Marines lines were knocked out by well-placed Japanese antitank fire as they blasted enemy cave positions at close range.

The 1st Marines attack zone was narrowed considerably when new regimental boundaries were established. A concentration of the force of the Marine attack against enemy positions in the western approaches to Dakeshi hill defenses was necessary because the 1st Marines line cut back sharply from the Asa Gawa to the 5th Marines positions north of the Awacha Pocket. This situation subjected attacking units of the 1st Marines to punishing frontal and

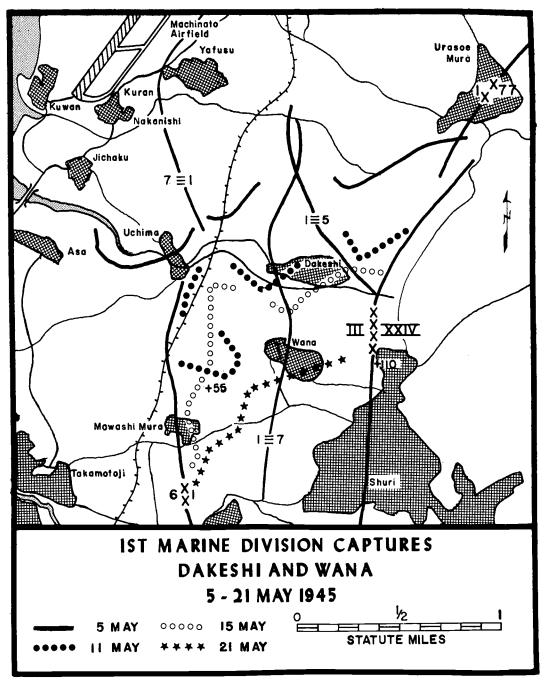
^{&#}x27;Unless otherwise noted, the material in this section is derived from: Tenth Army AR; XXIV Corps AR; IIIAC AR; 1st MarDiv SAR; 6th MarDiv SAR, Ph III; 7th InfDiv AR; 77th InfDiv OpRpt, Okinawa; 96th InfDiv AR; 1st Mar SAR; 5th Mar SAR; 7th Mar SAR; 22d Mar SAR, Ph III.

² Tenth Army OpOrd 7-45, dtd 5May45, in Tenth Army AR.

³ IIIAC AR, p. 46.

^{&#}x27;The 7th Marines took over the division right (coastal) flank at 0730 on the 6th, at which time 2/7 relieved 1/1.

215



MAP 14 T.L. RUSSELL

flanking fire from a well-organized maze of hills and ridges protecting Dakeshi.

In a downpour which lasted two days, 3/1 attacked on 6 May. Its attempts to breach the Dakeshi defenses were unavailing and easily fended off by 62d Division troops. Similarly, the efforts of 2/1 were stymied. Fierce enemy fire held up the attacking Marines and forced elements that had been able to gain even a little ground to withdraw.

Despite an intense four-battalion artillery preparation,⁵ and air and naval gunfire bombardment, the 5th Marines could penetrate only slightly into the Awacha Pocket, then held by 23d Independent Infantry and 14th Independent Machine Gun Battalions.⁶

On the left, 2/5 moved its lines forward about 200 yards to tie in with the 307th Infantry, after which the Marines coordinated their advance with that of the soldiers. When 2/5 resumed the assault, it called for mortar and artillery fire on enemy reverse slope positions impending the advance of the units on the regimental right flank.

At 0600 on 7 May, General Geiger assumed IIIAC command responsibility for the 1st Marine Division zone and regained control of his corps artillery battalions which had been attached to XXIV Corps up to this time. General

Nimmer then reorganized his command into three groups: the IIIAC artillery battalions comprised the first; XXIV Corps Artillery made up the second; and the third group consisted of the 27th Infantry Division Artillery (104th, 105th, and 106th Field Artillery Battalions), which had remained in position when the rest of the division headed north to relieve the 6th Marine Division. The purpose behind Nimmer's action was to provide IIIAC divisions with maximum effective tactical support.

Commanded by Lieutenant Colonel Custis Burton, Jr., the 2d Provisional Field Artillery Group (3d and 6th 155mm Howitzer Battalions and XXIV Corps 145th Field Artillery Battalion) was given the mission of providing general support to the 1st Division and reinforcing the fires of the 11th Marines. Similarly, the 27th Division Artillery under Brigadier General William B. Bradford, USA, was to support the 6th Marine Division and the 15th Marines.8 Lieutenant Colonel Ernest P. Foley commanded the third group-named after him—consisting of the 7th, 8th, and 9th 155mm Gun Battalions, which were to deliver long-range reinforcing. counterbattery, interdiction, and harassing fires in support of IIIAC generally.

The Marine 1st 155mm Howitzer Battalion remained under XXIV Corps

⁵ This was just one of the many examples of interservice artillery missions fired in support of the southern drive. In this particular case, the fires of 2/11 (1st Marine Division) were reinforced by those of the 104th Field Artillery Battalion (27th Infantry Division), 3d 155mm Howitzer Battalion (IIIAC Artillery), and the 145th Field Artillery Battalion (XXIV Corps Artillery). 11th Mar SAR, S-3 Periodic Rpt for 7May45.

⁶ Okinawa Operations Record, p. 107.

⁷ 1st MarDiv G-3 Jnl, 7May45.

[&]quot;If the wording of the orders didn't spell this out—this is what happened in practice.... The heavier calibers (2d Provisional Field Artillery Group) were put in support of the 1st MarDiv because [the latter's] 105s and 75s couldn't blast out the Jap caves and bunkers on the Shuri Hill mass." Henderson ltr 1965.

Artillery control until 23 May, when it reverted to its parent unit, IIIAC Corps Artillery. During the period that Marine artillery units had supported XXIV Corps (7 April to 6 May), they fired 53,988 rounds in a total of 2,344 missions.9

As the 1st Marine Division once again came under IIIAC control, it could look back on the six difficult days of combat it had been with XXIV Corps. During this period, the division sustained 1,409 battle casualties, including 199 men who were either killed or subsequently died of wounds in the fighting to gain the northern bank of Asa Kawa and the outer reaches of the Dakeshi defense system.¹⁰

The attack of the 1st Marines, scheduled to begin at 0900 on 7 May, was held up because muddy terrain prevented supporting armor from arriving on time. In the meanwhile, Colonel Arthur T. Mason, the 1st Marines new commander, 11 ordered his 3d Battalion to support the attack of 2/1 on Hill 60 a height commanding the battalion front -by bringing all available fire to bear on the reverse slope positions of this enemy-held hill. The supporting fires continued until 1400. when tanks arrived at the front to assist in the attack.

As mortars and assault guns pounded the top and reverse slope of the hill, and artillery fire covered the foot of the objective, the coordinated tank-infantry assault was launched against determined, fanatic, and well dug-in Japanese

troops. In less than half an hour, Company E, spearheading the attack, swept to the hilltop in a practical application of "the effect of properly massed supporting fires in front of the assault troops." 12 A hand-grenade duel ensued when the enemy defenders emerged from their caves after the fires supporting the attack were lifted. Almost immediately, the volume of Japanese fire of all types "grew noticeably stronger and progressively more intense so that it was evident that the enemy was receiving large reinforcements." 13 view of this potential threat, the position was adjudged untenable by the battalion commander, who withdrew his company to their lines of the previous night.

It had become apparent by the morning of 7 May that the deep draw cutting across the front of 1/5 and to the right of 2/5 positions contained the bulk of the enemy's Awacha defenses. At 0900, General del Valle and Colonel Griebel conferred with the commanders and staffs of the two assault battalions, and discussed the methods by which the Japanese positions rimming the draw and studding its steep slopes were to be reduced. It was decided that an extensive air, artillery, and rocket preparation would precede the infantry jumpoff scheduled for 1200; a reinforced tank company was moved up in time to support the assault.

⁹ IIIAC Arty AR, pp. 22-26.

¹⁰ XXIV Corps AR, p. 29.

¹¹ Colonel Mason relieved Colonel Chappell on 6 May.

^{12 2/1} SAR, p. 5.

¹³ Ibid. It was at this time that General Ushijima attached the 3d Battalion, 2d Infantry Unit to the 62d Division "in order to relieve the crisis of the troops fighting in the vicinity of Dakeshi." Okinawa Operations Record, p. 106.

The fighting that afternoon marked by tactics which "General Buckner, with an apt sense of metaphor, called . . . the 'blowtorch and corkscrew' method. Liquid flame was the blowtorch; explosives, the corkscrew." 14 Marine flamethrower and demolition teams burnt out and sealed many of the enemy cave installations in their zone. By 1700, the time the battalions dug in for the night, 1/5 had gained 300-400yards in the center, but 2/5 and 3/5could do little more than attempt to straighten their lines. Even though 62d Division troops holding this area gave way slightly during the day, it was obvious that Awacha Pocket was not going to be taken quickly or easily.

News of the collapse of Nazi Germany and the announcement of V-E Day on 8 May, the day of the Allied victory in Europe, drew little response of any sort from either side on Okinawa. Most of the cold, rain-soaked Americans and Japanese in the frontlines were concerned only with that very small but vital part of the war where their own lives were at stake. Still, V-E Day did not go unnoticed. The Americans conducted Thanksgiving services on board many of the ships off Okinawa. In addition, the voices of naval guns and artillery pieces helped in the celebration. At exactly noon, every available fire support ship directed a full-gun salvo at the enemy; 15 in addition, three battalions from IIIAC Artillery massed fires on a suspected Japanese CP.¹⁶ The results of the noontime shoot were not

ascertained, but, in the words of one observer, "It made one hell of a big noise." 17

Heavy, driving, and cold rains on the 8th continued to immobilize Tenth Army troops. The attack was bogged down in the 1st Marine Division zone; but in the area directly in front of the lines, numerous caves and pillboxes were destroyed in a general mop-up. The 1st and 5th Marines each received a battery of 75mm pack howitzers that were manhandled up to the front in an unsuccessful attempt to place direct fire on enemy dispositions. 18

General Shepherd's 22d Marines, selected to lead his 6th Division drive in the south, moved out from Chibana on 8 May, and by 1530 the same day its 1st and 3d Battalions had relieved the 7th Marines along the Asa Kawa. 19 At 1600, the 6th Division commander assumed

¹⁴ Appleman, et. al., Okinawa Battle, p. 256.

¹⁵ CTF 51 AR, pt III, p. 84.

¹⁶ IIIAC Arty AR, p. 23.

¹⁷ CTF 51 AR, pt V, sec C, p. 21.

^{18 1}st MarDiv SAR, pt VII, p. 3. "One battery was sent to the 1st Marines, another to the 5th Marines (over artillery protest). Since neither the organic M-7's of the infantry nor the tanks would function satisfactorily [in the mud], it was obvious that the truck-drawn pack howitzers could not. Neither battalion accomplished anything. The battery with the 5th Marines was never used. Both batteries were returned on 11 May, but their parent battalion was emasculated throughout the period of their absence. 1/11 was then built up to a strength of 24 guns by adding LVT(A)'s. 75mm ammunition was plentiful, as contrasted with the heavier calibers, so 1/11 (reinforced) was used to fire interdiction, harassing, and 'appeasement' missions across the front. Later, two more batteries of LVT(A)'s were formed as artillery to thicken the fires of 2/11 and 3/11." Brown ltr II.

¹⁹ The 7th Marines moved to an assembly area just east of Nakama where it became 1st Division reserve.

responsibility for his zone in the corps front. Once in position opposite the Asa Kawa estuary, the 6th spent 9 May in patrolling and reconnoitering before the crossing was attempted. A patrol from 3/22 (on the division right) inspected a ruined bridge crossing the river and later reported that it was not passable to either foot or vehicular traffic, that the water in the estuary was four feet deep at high tide in its most shallow portion, and that the river bed had a thick mud cover. Other patrols, also from 3/22, were sent out at noon to discover possible crossing sites and to determine enemy strength and dispositions. These patrols drew fire from positions across the river, but noted that other caves and pillboxes farther south appeared to be unmanned. The Marines also reported that the soft stream bed could not support a tank ford.

To the left of 3/22 was the 2d Battalion in positions near Uchima. Its only enemy contact during the day took place when a patrol that crossed the river drew heavy enemy fire. Before withdrawing, the Marines rescued both the pilot and observer of an artillery spotting plane that had been shot down in enemy territory. As a result of the information collected by the patrols, both the division and regiment were better able to plan for an effective exploitation of a beachhead following the crossing of the Asa River.

The 6th Engineer Battalion moved light bridging material up to the 22d Marines line in daylight, and under the cover of darkness began constructing a footbridge near the site of a ruined bridge. At 0300, 10 May, 3/22 was to

cross the river with 1/22 in support, and then attack the high ground overlooking the south bank of the Asa at dawn. The 2d Battalion was to provide fire support from a strongpoint set up on high ground southwest of Uchima. This river crossing was only a part of the all-out army attack scheduled for 11 May. Envisioned in the objectives of the plan were the envelopment and destruction of enemy forces occupying the Shuri bastion, and finally, the total annihilation of General Ushijima's command.²⁰

General del Valle's division made fairly substantial gains on 9 May, even in the face of miserable weather conditions which prevented the attack from being launched until 1200. When armor support became available and was able to move forward over the muddy terrain, the troops advanced 200–300 yards and generally straightened the division line. Until this attack, Colonel Mason had kept 1/1 in reserve, where the battalion took in 116 replacements for the 259 casualties it had sustained in the period between 30 April and 6 May.

On 9 May, the immediate objective of 1/1 was to penetrate and destroy enemy defenses on Hill 60. Just before the attack began, the assault battalion moved behind 2/1, which was to exploit the successful penetration by seizing and consolidating the captured positions; 3/1 was to support all of this action with fire.

Because there was no contact with the 5th Marines on the left, a general shift was made into its zone to wipe out the

²⁰ Tenth Army OpO 8-45 was placed into effect on 9 May. *Tenth Army AR*, chap 7, sec III, p. 19.

sources of enemy fire that were taking a heavy toll of troops in 1/1. As a result of a combination of heavy casualties and exhaustion occurring in the ranks of 1/1, its attack almost bogged down, but was revitalized at 1600, when the Marines swept forward over the difficult final 150 yards to gain the initial objective line.²¹

Following a thorough air, artillery, naval gunfire, and mortar preparation, the 5th Marines attacked the mouth of Awacha Draw at noon on the 9th, with 3/5 and 3/7 in the assault; 1/5 and 2/5furnished fire support from positions facing the draw. Initially, the attack moved rapidly and the first objectivethe same ridgeline that had faced 1/1was soon reached, but fire in large volume on 3/7 from the left of its exposed flank held up the attack. At 1515, 1/7, which had moved up from Gusukuma that morning, was committed in the line to fill the gap that had appeared between 3/7 and 1/5.22

To overcome the determined stand of Awacha's defenders, and spurred on by the need to continue the division attack to gain the objectives assigned by Tenth Army, General del Valle issued a new operation order late in the afternoon of the 9th. Assigned a limited zone on the left of the division front, the 5th Marines (less 3/5) was to reduce the Awacha Pocket beginning with an attack the next morning. New boundaries were given the 1st and 7th Marines (with 3/5 attached) which placed them in jump-off positions across the division front for the planned 11 May attack.23 Colonel Snedeker assumed responsibility for the new 7th Marines zone at 1855, relieving the 5th, and placed 3/5, 3/7, and 1/7 on line for the 10 May attack. (See Map 14.)

As an aftermath to the unsuccessful 4-5 May counterattack, the Japanese attempted to readjust and reinforce their lines against expected American reprisals and a continuation of the Tenth Army onslaught. To gain the time and breathing space needed to rebuild the 62d Division somewhat, General Ushijima gradually withdrew the division from the tangled Maeda-Asa Kawa complex toward Shuri where replacements from the Naval Base Force, service and supply troops, and Boeitai could join. Remaining in front of the 96th Infantry Division in positions extending from Dakeshi to Gaja were the 22d and 89th Regiments of the 24th Division, which had been reinforced in the second week of May by division troops and the now-defunct sea raiding base battalions.

IIIAC forces were opposed by the 44th Independent Mixed Brigade, which

²¹ In late afternoon, the battalion commander, Lieutenant Colonel James C. Murray, Jr., was inspecting his night defenses when he was hit by a sniper. Before being evacuated to the rear, he appointed the Company B commander, Captain Francis D. Rineer, temporary battalion commander; Rineer directed the 1/1 night defense until relieved the next morning (10 May) by the 1st Marines executive officer, Lieutenant Colonel Richard F. Ross, Jr. The latter, in turn, was relieved by Lieutenant Colonel Austin C. Shofner, formerly Division Provost Marshal, on 13 May, and then returned to his duties as regimental executive officer, 1/1 SAR, p. 14; 1st Mar SAR, p. 14.

²² Ist Bn, 7th Mar SAR, 22Apr-22Jun45, dtd 29Jun45, p. 5, hereafter 1/7 SAR. On 9 May, both 1/7 and 3/7 were attached to the 5th Marines. The CP of the 7th Marines (-) remained near Nakama. Late that afternoon, 3/5 was attached to the 7th.

²³ 1st MarDiv WarD, May45, p. 8.

was built around a nucleus composed of the 15th IMR, now at full strength, and fresh replacements from the 3d Battalion, 2d Infantry Unit, 7th Independent Antitank Battalion, 1st and 2d Independent Battalions, and the 26thShipping Engineer Regiment. Although American forces were in close contact with the enemy and fully engaged by them at Dakeshi, it was difficult to determine Japanese troop strength in the area because the core of this strength was screened by outposts and scattered strong defensive positions still held by remnants of the 62d Division.

During the night of 9-10 May, the enemy was particularly active in the 1st Marine Division zone, and he made numerous attempts to infiltrate the 5th Marines area. Between 0200 and 0300, 1/5 fought off two counterattacks in which the Japanese had closed bayonet range; enemy troops were driven off only after an extended handto-hand battle. After daybreak, upwards of 60 enemy bodies were found in front of the battalion lines. Despite this earlymorning action, the division continued the attack at 0800, following a heavy artillery and smoke preparation, with three infantry regiments abreast.

Although General del Valle's troops encountered stiff opposition all along the line, the 5th Marines, on the corps left, received the most violent enemy reaction from positions centered around the Dakeshi Ridge and the high ground running generally along the corps flank. Armor assigned to support the 5th Marines attack did not arrive in time for the jumpoff; poor roads had again bogged down the tanks and prevented them from aiding the infantry.

Less than an hour after the attack began, 1/5 was pinned down by heavy enemy machine gun and mortar fire that skyrocketed casualty figures. At 1700, the battalion was withdrawn under the cover of smoke. Although 1/5 was unable to move forward, the rest of the regiment made inroads into enemy positions. Supported by artillery and flamethrower tanks, 2/5 overran all enemy resistance in that portion of Awacha Draw which lay in its zone. This action placed the regiment in the heart of the Awacha defenses; it did not account for the many other remaining Japanese pockets which the 5th Marines was to meet in the next few days.

As the 5th fought its battle, the 7th Marines attacked with the 1st and 3d Battalions in the assault, 2/7 and 3/5 in reserve. On the right, 3/7 was immobilized at its line of departure by accurate mortar and artillery shelling, and heavy small arms fire from pillboxes and caves to its front. The 1st Battalion, however, attacked on time; by noon, its forward elements were on the low ground north of the Dakeshi Ridge, where visual contact was reestablished with 1/5. Japanese fire on this advanced postion increased as the morning wore on, and shortly before noon, machine gun fire from a draw in the 5th Marines zone began hitting the 1/7 assault company. This fire continued unabated and finally halted the attack. When 1/5 was forced to withdraw, 1/7, exposed on both flanks, found its position untenable. The 7th Marines assault units were pulled back to their original lines at 1754.

For the 10 May attack, Colonel Mason's 1st Marines was given the task

of gaining the road leading west out of Dakeshi. Although 3/1 jumped off and reached its planned intermediate objective on time, it was forced to hold up and wait for the 1st Battalion, which did not begin its scheduled advance because of the late arrival of its supporting armor.²⁴ At 1020, both battalions resumed the attack, now supported by armor, and reached a low ridge overlooking the Dakeshi road at 1600.

All attempts by assault companies to move beyond this point were met by extremely heavy machine gun fire from Dakeshi ridge, driving back the combat patrols attempting to bypass the nose of the ridge. It soon became painfully evident that no further advance would be possible until the ridge was taken.

While the 1st Division set in its defenses for the night, the 6th Division remained active. As soon as it became dark on 9 May, the 6th Engineer Battalion began building a footbridge for the planned infantry crossing over the Asa Kawa estuary. At 0530, two and a half hours after 22d Marines assault elements had crossed over to the south bank of the river, a Japanese two-man suicide team rushed out of hiding to throw themselves and their satchel charges onto the south end of the footbridge; both the bridge and the enemy soldiers were destroyed. Prior to this destructive act, however, 1/22 25 and 3/22 each had succeeded in moving two assault companies across the river under

the cover of darkness, and to positions for a continuation of the attack to the south. The loss of the bridge, therefore, posed no great hardship; included in the attack plans were contingency provisions that were to go into effect if this, in fact, took place. Therefore, when the bridge was blown up, engineer demolition teams with the assault elements breached the seawalls on the south bank of the river to permit immediate access to the frontlines to supply- and troopladen LVT(A)s.

At 0520, under the cover of a protective smoke screen and an artillery preparation, the attack south of the Asa began. The assault companies were at first hampered by fog and the smoke of battle. During the early morning hours, enemy resistance was moderate and limited to small arms and machine gun fire. Soon, however, Japanese artillery shells began falling on the bridgehead area.

By noon, the Marines had succeeded in driving only 150 yards into enemy defenses, while, at the same time, the volume of both small arms and artillery fire increased steadily. Under the cover of heavy supporting fire, each assault battalion brought its reserve company across to join the attack. Even with continuous artillery and naval gunfire support, the ground troops could not crack the Japanese line.

The only weapons capable of breaching these defenses—tank-mounted flat trajectory cannon—were not available because supporting armor was unable to ford the mud- and silt-bottomed stream despite its numerous attempts to do so. The tanks were then forced to withdraw to the northern bank of the

²⁴ The 1st Battalion was held up when a tank from the 6th Tank Battalion hit a mine and blocked the only tank road into the 1/1 area.

²⁵ Company A of 1/22 crossed over by wading the shallow eastern portion of the stream.

Asa, there to await the construction of a Bailey bridge, which the 6th Engineers were to begin building after dark on the night of 10-11 May.

The 22d Marines advanced along their entire front during the afternoon; the 1st Battalion made the greatest gain, 350 yards. As darkness fell, the division halted and forward companies dug in for the night. The engineers began work on the Bailey bridge at 2200, stopping only when the crossing site was shelled. This intermittent shelling successfully delayed completion of the bridge by six hours. The first Marine tanks did not cross the river until 1103 on 11 May, some four hours after the coordinated, two-corps Tenth Army attack had begun.²⁶

AIR OPERATIONS IN MAY 27

A mass Kamikaze raid on 10-11 May, the fifth of the campaign, unintention-

²⁶ 6th MarDiv Unit Jnl, Okinawa Operation, Ph III, 23Apr-30Jun45, dtd 11May45, hereafter 6th MarDiv Jnl, Ph III. In commenting later on the 6th Engineers' effort, the 6th Division Commander noted that "the task of constructing the Bailey bridge across the Asa Kawa Estuary was a splendid feat of combat engineering. It was not only built under observed fire, both artillery and small arms, but it was built in a difficult locality where the actual engineering constituted a considerable problem. Even the dump site where the bridging material was stacked was occasionally under fire." Shepherd memo II.

²⁷ Unless otherwise noted, the material in this section is derived from: CNO Record; CTF 51 AR; TAF AR; ADC AcftOper-Analysis, 1-31May45; ADC IntelSums, May45; Morison, Victory in the Pacific; Sherrod, Marine Air Hist. Also, May45 WarDs of following organizations: TAF, 2d MAW, ADC, and MAG-14, -22, -31, and -33.

ally served to preface the 11 May ground attack of the Tenth Army. There was no indication that the Japanese had prior knowledge of the impending attack or that their air assault had been planned to forestall the American push. An enemy air raid should have been anticipated, however, because the first relatively clear weather since the previous *Kikusui* attack appeared at this time.

Between midnight of 10 May and 0420 on the following day, the Air Defense Control Center plotted 19 enemy raids approaching Okinawa, each one ranging in size from one to nine aircraft. Most of the planes orbited over the water about 40 miles northwest of the island, where they formed up for a furtive pass at American targets. None, however, approached any closer than 10 miles to Okinawa.

This situation soon changed on the 11th, when, at 0630, TAF pilots intercepted the first in a series of suiciders attempting to crash targets in the Ie Shima and Hagushi anchorages. By the time of this mass raid, enemy air tactics generally followed the pattern previously observed during the major landings in the Philippines, but with an increased emphasis on the use of the Kamikaze. Like the tactics employed at Leyte, at Okinawa attacking groups approached at altitudes ranging from 9.000 feet to sea level; the low-level approach was usually made during periods of limited visibility. Japanese pilots also would approach a target at low altitudes if their attack was covered by clouds and poor visibility, or when they felt that American radar units could not detect their planes. While this indicated some training in low-level evasive tactics, it did not show that enemy pilots had a proper appreciation of the range and coverage of American radar.²⁸

At Okinawa, enemy air activity usually began when the final night CAP had withdrawn to home fields, and ended when the early morning patrol flight approached. As successful as the alert American air patrols had been in protecting assault shipping and radar picket vessels, it was impossible to prevent losses as long as even a single Japanese plane penetrated the ICE-BERG air screen. In at least five instances in May, Kamikazes that had been so seriously damaged by fighter aircraft that they could not have possibly returned to home bases—and conceivably could not have even recovered level flight—managed to remain on course, break through the American screen, and hit their targets.29

On-station planes from TF 51 and TAF fended off the raids of 11 May, but not before a Dutch merchantman, two American destroyers, and an LCS had been hit. A total of 217 Japanese planes were employed in Kikusui No. 6; 104 of these were suiciders.30 The claims of opposing sides regarding the number of planes their pilots had downed conflict similarly in this particular engagement as they did in others. Uniquely enough, the number the Japanese admitted losing in this air battle was in excess of the number that the Americans claimed that they had shot down. A Japanese source lists 109 of their planes shot down or

missing,³¹ while ICEBERG forces claimed only 93. Of this number, the two destroyers that were under attack have been credited with blasting 34 enemy aircraft out of the sky; ships' AAA and defending air patrols claimed the remainder. TAF pilots downed 19 planes of this last portion in slightly more than two hours of fighting in the morning, and increased the score of the Tenth Army air arm to 234.³²

A sidelight of the 11 May raid occurred when USS Hugh W. Hadley, a radar picket, was under direct attack from Kamikazes. Protecting the destrover overhead was a two-plane CAP maintained by VMF-323 pilots.33 The conduct of these Marine flyers is best described by the ship's action report: "One very outstanding feat by one of these two planes . . . was that, though out of ammunition, he twice forced a suicide plane out of his dive on the ship. and the third time forced him into such a poor position that the plane crashed through the rigging but missed the ship. going into the water close aboard. This was done while all guns on the ship were firing at the enemy plane . . . His wingman also stayed at masthead height in the flak and assisted in driving planes away from the ship." 34

²⁸ CNO Record, chap 3, p. 1.

²⁹ ADC AcftOpAnalysis, 1-31May45, p. 7.

³⁰ Hattori, op. cit., table facing p. 132.

³¹ Ibid.

³² TAF PeriodicRpt No. 6, 11-17May45.

³³ VMF-323 WarD, May45; Sherrod, Marine Air Hist, p. 394. Although the Aircraft Action Report for this particular sortie, included in the war diary, did not specifically describe the feat noted above, Sherrod deduced that these were VMF-323 planes because he later identified the call letters, which appeared in the 11 May ship's log entry relating to this action, as theirs.

³⁴ Quoted in *ADC AcftOpAnalysis*, 1-31May-45, p. 8.

On the day before, Captain Kenneth L. Reusser and First Lieutenant Robert R. Klingman of VMF-312 destroyed an enemy plane in a manner described as "one of the most remarkable achievements of the war." 35 Several times earlier in the month, extremely fast Japanese reconnaissance craft—apparently on photographic missions—had been encountered at high altitudes, usually 30,000-38,000 feet. Klingman was flying wing on Reusser, division leader of a four-plane CAP, which was then at an altitude of 10,000 feet. Reusser noticed the presence of vapor trails at about 25,000 feet, and obtained permission to investigate. He led his division in a climb to 36,000 feet, where two of the planes were forced to disengage after reaching their maximum altitude. Klingman and Reusser continued to climb and close with the Japanese intruder only after they had fired most of their ammunition to lighten their aircraft.

At 38,000 feet, they intercepted the enemy and Reusser opened fire first. Expanding all of his remaining ammunition in one burst, he scored hits in the left wing and tail of the enemy plane. Klingman then closed in, but was unable to fire because his guns had frozen at this extreme altitude. After a two-hour air chase, he finally downed the Japanese plane by cutting off its tail control surfaces with his Corsair's propeller. Although Klingman's plane had holes in the wing and engine, and the propeller and engine cowling were damaged, he managed to land the plane

intact and without injury to himself.36

An almost tragic aftermath to this encounter occurred two days later, when Klingman was flying another mission. His plane's hydraulic system failed and he chose to bail out over the water rather than attempt a crash landing on one wheel. A destroyer escort recovered the lieutenant from the water and carried him to the *Eldorado*, where he had dinner with the Expeditionary Force commander, Admiral Turner.

Marine and Navy night fighter aircraft came into their own during May, especially with the arrival at Okinawa on the 10th of Lieutenant Colonel Marion M. Magruder's VMF(N)-533 following its long over-water flight from Engebi, Eniwetok Atoll, in 15 F6F-5Ns (radar-equipped Grumman Hellcats) and 5 transport planes.³⁷

³⁵ Unknown source quoted in MAG-33 WarD, May45.

³⁶ Ibid.; ADC ActtOpAnalysis, 1-31May45, p. 8.

³⁷ VMF(N)-533 WarD, May45. Before Lieutenant Colonel Magruder had received orders to take his squadron to Okinawa, the pilots who had been with the unit since arrival overseas in May 1944 were scheduled to be replaced. The relief pilots arrived at Engebi on the same day that VMF(N)-533 was ordered to the Ryukyus. According to Lieutenant General Louis E. Woods, who commanded the 4th MAW, of which the squadron was a part: "The higher echelon of command did not feel that [Magruder's planes] had the range to fly from Engebi, but [the squadron] had very accurate fuel consumption records that proved beyond a doubt that they could." After Magruder received permission to fly the squadron to Okinawa, Woods "went to Engebi personally and talked to all the pilots, telling them they were badly needed in the war zone even though their tour of duty was up and their replacements were present. All concerned agreed that the original members of the squadron should go." LtGen Louis E. Woods ltr to Asst G-3, HQMC, dtd 30Oct65, hereafter Woods ltr I.

Prior to the Okinawa operations, the quality of the direction and conduct of night CAPs was poor and the results of most operations negligible. As an example, in the first year of night fighter operations-November 1943 through October 1944—Navy and Marine pilots accounted for only 39 enemy aircraft: in less than two months of the Okinawa campaign, night fighters shot down 35 Japanese planes, 38 and VMF(N)-533 fliers claimed 30 of them. Noteworthy is the fact that, with six enemy planes to his credit, Captain Robert Baird of 533 was the only Marine night fighter ace in the war.39

The drastic change for the better in night fighter squadron operations resulted from improved electronic equipment, techniques, and performances of both pilots and the ground director crews. The new Hellcats also were a large factor in this improvement. With the arrival of additional air warning squadrons and their radar equipment on Okinawa, and their establishment on outlying islands as they were captured, the intricacies of guiding night fighters to targets were overcome. Within a short time after their appearance in the Okinawa battle zone, fighter directors could bring a pilot to within 500 feet of an enemy plane, at which point the flyer could establish visual contact with the intruder aircraft and down it.

One of the most spectacular, unique, and perhaps the only air-to-air rocket kill in the war occurred in the earlymorning darkness of 17 May, when VMTB-232 pilot First Lieutenant Fred C. Folino spotted an unidentified plane while flying his TBM (Avenger) on a night heckling mission. He radioed an ICEBERG control ship for information and identification of the stranger, all the while climbing to gain altitude to get into attack position. Assured by the controller that there were no friendly planes in the area, and having requested and received permission to attack, the Marine pilot dove on the now-fleeing enemy. Folino expended all of his ammunition as the torpedo bomber strained to close the gap. He then began firing his rockets. The first was short of the target, the next one struck the plane, and a third tore off a large portion of the wing. "Momentarily lost to the TBM, the plane next appeared on the beach below, a blazing wreck." 40 Acknowledging this act, Admiral Spruance sent his personal congratulations to Lieutenant Folino.

After dark on 17 May, TAF pilots extended the range of their operations to Japan for the first time. The arrival of AAF fighter squadrons and their Thunderbolts (P-47s) on Ie Shima in mid-May provided General Wallace's ADC with a long-range strike capability. This was demonstrated when a pair of Thunderbolts rocketed and strafed three airfields on southern Kyushu on this first extended mission, and then added to the insult by strafing the brightly lit streets of Kanoya before

³⁸ Naval Aviation Confidential Bul No. 4-45, pp. 11-13, quoted in *ADC AcftOpAnalysis*, 1-31May45, pp. 10-11.

³⁹ For a more complete story of the early development and organization of Marine night fighter squadrons, see Sherrod, *Marine Air Hist*, chap 11, pp. 159-169.

⁴⁰ TAF WarD, May 45.

returning to home base unchallenged by enemy pilots. Following this night run, AAF pilots began making daylight runs over southern Japan. Judging by the quality of the opposition they received, it became apparent that the Japanese had been holding back their more skillful pilots and newer and faster aircraft for the close-in defense of the Empire. The American pilots reported that they were encountering "pilots who were . . . skillful and aggressive. . . ." ⁴¹

The majority of the enemy planes rising to meet the Army Air Force's flyers were Zekes, but some were the newer single-seat fighters, the faster Jacks and Franks.42 which had just begun to appear in the air war over Okinawa and Japan. In the final analysis, the AAF Thunderbolts outperformed the Japanese aircraft without exception. They outclimbed and outturned the enemy planes and especially excelled in the high altitudes, where Japanese aircraft performance had been superior earlier in the war. If nothing else, these performance factors and the raid on Kvushu further dramatized the complete ascendancy of American power. This evidence, however, did not convince the Japanese that continuation of the mass Kamikaze raids was merely an exercise in futility.

American planes rising from crowded fields on Yontan and Ie Shima successfully blunted the suicide attacks, and as a result, Special Attack Force aircraft and pilot losses mounted all out of proportion to the results achieved. IGHQ then decided that the only way to reverse the situation was by destroying the U.S. planes at their Okinawa fields. A surprise ground attack mission was therefore assigned to the Giretsu (Act of Heroism) Airborne Raiding Force. Armed with demolition charges, grenades, and light arms, the commandos of this unit were to land on Kadena and Yontan fields, where they would make one desperate effort to cripple American air operations—even temporarily—by destroying or damaging planes and airfield facilities. The men undertaking this raid were to be flown to Okinawa on the night of 24 May 43 in planes that would accompany those in the formation of Kikusui No. 7.44

The *Giretsu*, consisting of 120 men, was divided into five platoons and a command section, and was transported to the assigned target in 12 twin-engine

⁴¹ TAF, Tenth Army, AirOpNotes, No. 2, dtd 15Jun45.

⁴² For a fuller discussion of American nomenclature for Japanese aircraft, see Shaw and Kane, *Isolation of Rabaul*, p. 450; also, Sherrod, *Marine Air Hist*, pp. xiv, 135n. A primary source of information for both of the books noted above was Vern Haugland, *The AAF Against Japan* (New York: Harper & Bros., 1948), pp. 367-371.

⁴³ While intercepting an enemy flight in the early evening twilight of 24 May, a VMF-312 pilot reported sighting and downing a Tony (single engine fighter). Interestingly enough, the Marine flyer reported that the Japanese plane was dark gray and had a black cross painted on the underside of each wing, very much like the Maltese Cross markings on German military aircraft. VMF-312 WarD, May-45, Although the configuration of the Tony and the Messerschmitt ME-109 were similar, a search of available records does not indicate the presence of either German pilots or planes in the Pacific, nor is any reason given for a Japanese plane to be painted in this fashion.

⁴⁴ Hattori, War History, p. 129.

bombers.⁴⁵ The general attack began at about 2000, when Yontan and Kadena fields were bombed as a prelude to the airborne raid. Approximately two and a half hours later, antiaircraft artillerymen and aviation personnel based at Yontan were surprised to see several Japanese bombers purposely but rashly attempting to land. With one exception, the planes that were shot down over the field either attempted to crash ground facilities and parked aircraft or went plummeting down in flames, carrying entrapped troops with them.

The plane that was the one exception made a safe wheels-up landing, and troops poured out even before it had come to a halt. As soon as the raiders deplaned, they began to throw grenades and explosive charges at the nearest parked aircraft, and sprayed the area with small arms fire. The confusion which followed this weird gambit is difficult to imagine. Uncontrolled Amer-

ican rifle and machine gun fire laced the airfield and vicinity, and probably caused most of the ICEBERG casualties. TAF pilots and ground personnel, as well as the men in the units assigned to airfield defense, took part in the general affray, which saw the death of 2 Marines and the wounding of 18 others.⁴⁶

When the attack was over, no prisoners had been taken and 69 Japanese bodies were counted. Despite his losses, the enemy accomplished one part of his mission: he had destroyed 8 planes (including the personal transport of Major General James T. Moore, Commanding General, AirFMFPac, who had arrived that morning), damaged 24 others, and set fire to fuel dumps, causing the loss of some 70,000 gallons of precious aviation gasoline.⁴⁷

Meanwhile, approximately 445 aircraft, of which nearly one-third were suiciders, struck at the American naval forces, concentrating on the radar pickets. The first phase of the attack was broken off about 0300 on the 25th. only to resume at dawn with a renewed fury that continued during the day. At the end, the enemy planes had damaged an APD and a LSM, both so severely that the former capsized later and the latter had to be beached and abandoned. Eight other vessels, generally destroyer types, were also damaged, but in varying degrees. In this action, the Japanese pilots exacted a toll of 38 Americans

⁴⁵ Ibid. There is some discrepancy regarding the number of men and planes involved in this abortive foray. ADC IntelSums states that there were three planes, 2d MAW WarD. May45, counts four, and Tenth Army AR, chap 7, sec III, pp. 23-24, indicates five planes attacked the field. Hattori, op. cit., notes that four of the planes in the airborne mission either made forced landings elsewhere-Japanese territory assumed—or turned back, and that the remaining eight succeeded in landing their passengers. The last part of this statement is contradicted by the numbers cited above in the American sources, which all agree that only one plane landed, a crash landing at that, to disgorge its shaken passengers, and that the other aircraft—whatever their numbers, two, three, or four-were shot down while approaching Yontan field.

^{46 2}d MAW WarD, May45.

⁴⁷ Ibid.

killed, 183 wounded, and 60 missing in action.48

The raiders suffered also, for friendly air claimed the shooting down of over 150 enemy planes. Of this number, ADC planes claimed an all-time high to date, 75 destroyed in this 24-hour period, to bring the total of TAF claims to 370. High scorer during the 24–25 May raid was the 318th Fighter Group with 34 kills listed, followed by MAG-31.⁴⁹ Postwar Japanese sources dispute these statistics, stating that only 88 planes failed to return to base.⁵⁰ Regardless of this conflict in numbers, enemy air continued to suffer.

The last mass Kamikaze attack in May began just two days later, 27 May, and lasted until the evening of the 28th. The raid caused TAF to establish the longest single enemy air alert of the campaign thus far—9 hours and 16 minutes. Japan sent up 292 aircraft, of which nearly one-third again were suiciders. Heavy antiaircraft artillery fire and combat air patrols fought off the invaders, but not before a destroyer had been sunk and 11 other ships damaged in varying degrees. As before, per-

sonnel losses to the fleet were great: 52 men killed, 288 wounded, and 290 missing.⁵² The enemy did not escape unscathed, for ICEBERG forces claimed to have splashed more than 100 intruders, and of these, TAF fliers claimed 40. Japanese sources again show figures that differ from those in American records, and show losses of only 80 planes for *Kikusui* No. 8.⁵³

By the end of May, ADC fighter pilots had added 279½ claimed kills to April figures. This gave TAF a total of 423 enemy aircraft destroyed in the air in 56 days of operations. ⁵⁴ In this same period, 7 April through 31 May, only three American planes were shot down by Japanese pilots out of the 109 aircraft lost to such other causes as pilot error, aircraft malfunctions, and cases of mistaken identity by friendly AAA units.

Prevailing bad weather during most of May had limited air activity, although both sides flew a number of missions even under minimal flying conditions. TAF records for this period indicate that its planes were grounded nine days in May, while cloud cover of varying degree existed during the other 22 days. 55 In addition, the continuing rain that bogged down wheeled and tracked vehicles also turned fighter strips into quagmires. On Ie Shima, for example, a total of 20.82 inches of rain fell from 16 May to the close of the month, causing one Marine air unit to note that "the resultant mixture of water and Ie

⁴⁹ ComFifthPhibFor AR, Capture of Okinawa Gunto, Phases I and III, 17May-21Jun45, pt III, pp. 20–26, hereafter *CTF 31 AR*. On 17 May, Vice Admiral Harry W. Hill, who had earlier relieved Admiral Turner as Commander, Fifth Amphibious Force, in addition became Commander Task Force 51. This numerical designation changed 10 days later to Task Force 31, when Admiral Halsey took over the Fifth Fleet and it became the Third Fleet.

⁴⁹ ADC IntelSums, May 45.

⁵⁰ Hattori, War History, table facing p. 132.

⁵¹ Ibid.

⁵² CTF 31 AR, pt III, pp. 30-34.

⁵³ Hattori, op. cit.

⁵⁴ ADC AcftOpAnalysis, 1-31May45, p. 1.

⁵⁵ Ibid.

Shima soil produces mud of a character that surpasses description." 56

Towards the middle of May, TAF strength was increased when pilots and planes of Marine Aircraft Group 22 and the Army Air Forces' 318th Fighter Group arrived and began operations.⁵⁷

Although the ground troops showed a partisan interest in the aerial dogfights high above them and the vivid pyrotechnical displays occurring during the air raids at night, the infantry was more vitally concerned with winning its own battle and with the assistance the air units could give in the drive southward. Out of a total of 7,685 sorties flown by TAF pilots in May, 716 (against an April figure of 510) were in support of the ground forces. Included in the May figure were night heckler and intruder missions flown away from Okinawa. The majority of the ground support sorties were directed against enemy troop concentrations. caves, and truck parks.58 As the campaign progressed, and as the pilots gained experience with their planes and improved ordnance and a greater familiarity with the area, the ground

support effort became increasingly effective. By the middle of May, TAF had reached the state where it was fully prepared to assist the forces of the Tenth Army, then poised to strike the heart of the Shuri defenses.

ON SHURI'S THRESHOLD 59

Although the enemy chose 11 May to mount a mass Kamikaze attack and many Japanese planes were, in fact, then diving on American surface forces off Okinawa, both corps of the Tenth Army launched a coordinated assault at 0700. Two and a half hours earlier, enemy infantry units had attempted a counterattack following a heavy mortar and artillery barrage on the center of the 1st Marine Division line. Unfortunately for the attackers, the barrage lifted too soon and they were caught by American prearranged defensive fires while still forming. Though the enemy force sustained heavy casualties, the remnants attempted to reform and continue the assault, only to be wiped out by Marine close-range small arms fire.

The 6th Engineers had not yet bridged the Asa Kawa when the attack was to begin; nevertheless, the 6th Division jumped off on time before this vital support route was completed. With the 22d Marines in the lead, the assault troops advanced slowly against a stubborn and well-organized defense built

⁵⁶ MAG-22 WarD, May45.

⁵⁷ Both groups were based on Ie Shima. The flight echelon of the AAF group (19th, 73d, and 333d Fighter Squadrons) began arriving on the island on 13 May; Colonel Daniel W. Torrey, Jr.'s Marine squadrons flew in over a 10-day period, 21-30 May, from Engebi where the group had been part of the 4th MAW. MAG-22 consisted of HqSqn-22, SMS-22, VMF-113, -314, and -422, and VMTB-131—all of which were to operate from fields on Ie—and VMF(N)-533, which was based at Yontan airfield on its arrival. ADC AcftOpAnalysis, 1-31May45, p. 1.

⁵⁸ ADC AcftOpAnalysis, 1-31May45, p. 15.

⁵⁹ Unless otherwise noted, the material in this section is derived from: CTF 31 AR; CTF 51 AR; Tenth Army AR; IIIAC AR; 1st Mar-Div SAR; 6th MarDiv SAR, Ph III; 77th InfDiv OpRpt, Okinawa; 96th InfDiv AR; 1st Mar SAR; 5th Mar SAR; 7th Mar SAR; 22d Mar SAR, Ph III; 29th Mar SAR, Ph III.

around machine guns and mortars concealed in cave mouths. In early afternoon, enemy troops hidden in a particularly formidable coral hill formation held up the movement of 1/22 on the left. All attempts to envelop the position from either flank failed. The battalion then halted to permit a heavy naval gunfire shelling of the Japanese defenses, after which the Marines resumed the advance under the cover of armor support which had crossed the now-completed bridge shortly before noon.

Flamethrowers, demolitions, and direct tank fire were employed when the attack again began; the position was reduced after a bitter close-in fight. Upon inspection, this hill proved to be a key feature of the Asa Kawa defense system, and contained a vast network of headquarters and supply installations within a large tunnel and cave complex.

Continuing on, the 22d Marines took nearly 1,000 yards of strongly defended enemy territory by 1800, after which mopping up operations continued well into the night. All during the day, the Bailey bridge had remained under continuous enemy artillery and sniper fire, in the face of which reinforcements and supplies poured over the crossing to support forward elements and maintain the momentum of the advance.

To the left of the 6th Division, the 1st Marine Division attacked following an intense air, artillery, and naval gunfire preparation. Substantial gains were made all along the line against a defiant enemy who contested every inch of the advance. Behind the continuing bombardment, the 1st Marines pushed forward along the railroad near the division right boundary, while the 7th

Marines made slower progress in the center and left of the line as it reached positions west of the high ground protecting Shuri.

As 2/1 attacked towards its objective, the high ground west of Wana, it began receiving some of the heaviest enemy resistance experienced in the division zone that day. When the battalion passed the nose west of Dakeshi, troops on the left came under heavy flanking machine gun fire from the village. Unable to continue the advance in the direction of the objective, the battalion attacked in column down the west side of the railroad, taking advantage of the cover furnished by the high embankment. At 1600, 2/1 had advanced about 900 yards and was partially on its goal, but held up so that the 22d Marines could come up on the right. Here, the 2d Battalion became subject to accurate long-range flanking artillery fire which soon took a heavy toll in casualties. The situation became more difficult when supply and evacuation were prevented because all possible routes of approach were covered. It finally became necessary for the companies to dig in for the night where they stood.

The 3d Battalion jumped off at about the same time as 2/1, and moved out to cover a gap that had occurred between the latter and the 7th Marines, which was still fighting in the middle of Dakeshi. As the foremost elements of 3/1 reached the point where 2/1 was first fired upon, they were likewise hit and their supporting tanks were unable to get past the draw because of heavy and accurate 47mm antitank fire. Finally, the 3d Battalion negotiated the

gap and took up positions just east of the railroad embankment, where it was subjected to frequent artillery and mortar shelling for the rest of the afternoon and all through the night.

Meanwhile, the 7th Marines continued the attack on Dakeshi, where enemy reaction to all forward movement proved costly to both sides. Because 3/7 had been held up throughout most of 10 May, the regiment jumped off the next day with 1/7 and 2/7 in the assault to envelop the strong positions in front of the 3d Battalion. While 3/7 contained the enemy to its front and the regimental reserve, 3/5, protected the rear, attacking forces pushed forward to gain troublesome Dakeshi Ridge.

On the right of the 7th's zone, 2/7 advanced in the face of Japanese mortars, grenades, and automatic weapons fire—the latter coming from pillboxes and coral caves—to gain approximately 800 yards and seize the ridge overlooking and running through Dakeshi. At 1800, the battalion attack was halted on the positions then occupied. As the men dug in for the night, some of the veterans of the Peleliu campaign were reminded of how much the fight for the ridge that day resembled the action at Bloody Nose Ridge. Throughout the night of 11-12 May, the new defenders of Dakeshi Ridge fought off numerous Japanese attempts to infiltrate under cover the constant artillery and mortar barrages coming from enemy emplacements on Wana Ridge.

The fall of aggressively defended and vital Dakeshi Ridge, and its occupation

by Marines, meant that one more barrier to the heart of the Shuri defenses had been raised. In addition, the Japanese were now denied the use of commanding ground from which the terrain from Shuri and Naha to Machinato Ridge, and the entire coastal area in between, could be covered by observation and fire. The taking of Dakeshi Ridge effectively and decisively breached the enemy's Naha-Shuri-Yonabaru line, and raised some question as to how much longer he could hold it before Shuri itself was threatened.

Dakeshi was further endangered by the manuever of 1/7, which swung towards the town from the northeast and placed the fanatically defended village in between a rapidly closing pincers. Although Dakeshi was now ripe for capture, positions on the reverse slope of the ridge, in the village itself, and a pocket of resistance to its north continued to be held by soldiers who were determined to defend to the death.

In the 1st Division rear, 2/5 eliminated the last remaining organized resistance in the Awacha Pocket, and 1/5 moved up behind 1/7 to wipe out scattered enemy remnants bypassed during the day. At 1800, 3/5 reverted to parent control.

Tanks providing close-in fire support to the 7th Marines on 11 May had been pressed into service to evacuate casualties. Some wounded were taken up into the tanks through the escape hatches; others rode on the rear deck of the tracked vehicles, which backed out of the battle area in order to provide an armored shield between the stretcher cases and enemy fire.

⁸⁰ 2/7 SAR, p. 4; also, see that part dealing with the Peleliu campaign in Garand and Strobridge, "Western Pacific Operations."

By nightfall, 1/7 was positioned and linked on its left with the 305th Infantry of the 77th Infantry Division to form a solid line at the division boundary. The major effort of XXIV Corps was made in the left center of its zone by the 96th Infantry Division, which had completed the relief of the 7th the previous day. While the 77th pressed the enemy through central Okinawa towards Shuri, the 96th approached a hill mass directly northwest of Yonabaru. This terrain feature controlled the eastern reaches to Shuri, completely dominated the east-central coastal plain, and was the easternmost anchor of the enemy's main battle position. All natural routes to the hill were constantly under observation and thoroughly covered by Japanese fire.

Conical Hill, as this bastion was soon named, commanded a series of ridges and other lesser hills, whose capture was to be costly and time-consuming. Murderous fire during the 11 May attack forced the frontline units of the 96th Division to relinquish whatever gains were made that day, although the 383d Infantry on the division left had battled forward 600 yards to establish a foothold on the northwest slopes of Conical. On the same day, assault battalions of the 77th Division gained but Strongly entrenched 400-500 yards. enemy took advantage of the broken terrain to take the flanks, and at times the rear, of the advancing soldiers under fire. At nightfall, the division halted, consolidated its gains, and dug in to the accompaniment of sporadic mortar and artillery fire.

Enemy small-boat activity during the night of 11-12 May increased notice-

ably over that of previous nights. American patrol boats reported making many radar and visual contacts off Naha, and some enemy craft were spotted apparently heading for the The Hagushi transport area. catchers" remained vigilant, however, and efficiently thwarted these Japanese surface ventures. Seven enemy boats were sunk between midnight of the 11th and 0400 the next day. Several other Japanese craft were fired upon with unknown results.61

These coastal skirmishes were tame in comparison to the bloody land battle which continued with unabated violence. When the Tenth Army attack resumed on the 12th, Marine assault elements found Japanese resistance undiminished. On the right of the 6th Division zone, 3/22 moved out in the face of small arms fire pouring down from positions in rocky cliffs overlooking its route of advance, and from the mouths of Okinawan tombs dug in the hillsides that lined it. By 0920, the battalion reached its objective, the high ground commanding a view of Naha below, and sent out patrols through the suburbs of the city to the banks of the Asato Gawa. Here, the Marines found the bridge demolished and the river bottom muddy and unfordable. Patrols from 1/22 also were sent down to the river bank after the battalion had reached the heights in its zone at 1400. Both battalions dug in for the night in firm control of the terrain on the northern outskirts of Naha.

The 2d Battalion was unable to keep pace with or match the advances of the

⁶¹ CTF 51 AR, pt III, pp. 91-92.

troops coming down the west coast; for, in addition to fighting the enemy in its path, 2/22 was forced to contend with the telling effect of Japanese fire coming out of the 1st Division zone from positions on the dominating terrain standing between the division boundary and the Shuri hill mass. Nevertheless, at 1400 Company G reached the battalion objective, the high ground overlooking Naha. Because the left flank of 2/22 was overextended, at 1350 General Shepherd attached 3/29 to the 22d Marines and alerted the rest of the regiment for commitment into the lines. By the end of the day, 6th Division troops occupied positions from which they were to fight for pretty much the rest of the month.

After first having repulsed a counterattack, at 0730 on 12 May, 1/7 together with 2/7 launched a converging attack aimed at closing a 400-yard gap existing between the two battalions. As this assault force moved into the ruins of Dakeshi village, the enemy mortar and artillery fire that had been falling steadily since the Tenth Army advance had begun increased sharply. At 1522, however, the adjacent flanks of the two units made contact, and the battalions consolidated their positions for the night along the northern outskirts of the village and on the high ground to its east and west.

The 1st Marines attack to improve positions west of Wana was held up for three hours, while 2/1 was given an airdrop of rations, water, ammunition, and medical supplies. During the interim, this battalion came under extremely heavy and accurate mortar and small arms fire, which caused many casualties. At 1030, the battalion jumped off, but

all companies reported that they had run into a swarm of sniper and heavy machine gun fire coming from positions in the vicinity of Wana. Casualty evacuation and resupply soon became increasingly difficult because all routes were exposed to enemy observers located on the heights to the left of the 2/1 advance. As the day wore on, the assault companies were forced to dig night defenses on ground then held, not too many yards ahead of their 11 May positions.

Attacking to the southeast on the left of 2/1, the 3d Battalion was partially protected by the overhanging bank of an Asa Kawa tributary, and penetrated 300 yards towards the mouth of Wana Draw. Forward movement ceased at 1630 and the 1st Division dug in for the night, 2/1 tying in with 3/29 on the right. All the while, 2/1 remained in an isolated forward position. An undetermined number of the enemy counterattacked the Marines at 2230, causing General del Valle to alert the 5th Marines for possible commitment in support of the 1st, but 3/1 contained the attack without need of reinforcement.

Enemy small boats were again active on the night of 12-13 May. An attempted counterlanding on the coast between the Asa and Asato Rivers was broken up by American patrol craft. The approximately 40 surviving Japanese were eliminated by 3/22 at the edge of the reef.

When the 6th Division attack resumed at 0730 on the 13th, the task of 3/22 was to reconnoiter the northern outskirts of Naha. As one patrol approached a village that another patrol had passed through safely on 12 May,

it was turned back by enemy fire. Battalion 81mm mortars were laid on the settlement's houses, and an infantry platoon accompanied by a tank platoon was sent in at 1400 to overcome all resistance. Well-concealed and determined defenders, however, stymied this attack. One tank was disabled by a satchel charge placed by a suicidally inclined Japanese soldier and the rest of the Shermans were forced to turn back.

Another infantry and tank platoon teamed up, this time attacking from the north of the village, but this effort, too, was thwarted by the combination of heavy machine gun fire, an enemy determination to hold, and the narrow village streets which restricted tank movement. Regiment then ordered the enemy blasted out and the village burned. After levelling the buildings, and killing approximately 75 defenders, the Marine tanks and troops withdrew at 1630. In its zone. 1st Battalion Marines met resistance from enemy outposts holed up in houses on the north bank of the river.

The main division effort was made on the left by 2/22, with 3/29 assigned to clear high ground overlooking the Asato River from which the enemy fired into the left flank elements of 2/22. Because of the difficulty in getting essential supplies and the rocket trucks scheduled for preparation fires forward to the front, the attack was delayed until 1115. Despite the heavy rocket and artillery preparation, intense enemy resistance grew yet more determined as the day wore on, making the tankinfantry assault teams' way difficult. By the end of the day, the two assault battalions had gained no more than 200-300 yards. Just before dark, Company H, 3/29, rushed and seized the troublesome hill on the left, quieting the heavy flanking machine gun fire that had been coming from that sector.

At the close of the day, it was clear that the 22d Marines had been worn out and its battle efficiency sapped in the fighting that brought the division down to the outskirts of Naha. During the 2,000-yard advance south from the Asa Kawa, the regiment had suffered approximately 800 Marines killed and wounded. Therefore, General Shepherd ordered the attack resumed on 14 May with the 29th Marines making the main effort on the left, supported by the 22d Marines on the right. The 3d Battalion, 29th Marines, reverted to parent control at 1800, at which time the regiment officially assumed responsibility for its new lines. To take over the positions vacated by the 29th, the 4th Marines—IIIAC reserve—moved south, where it would guard the division rear and back up the LVT(A)s guarding the open seaward flank of the 6th Division.

In the 1st Marine Division zone on 13 May, the 1st Marines was forced to repel two predawn counterattacks in platoon to company strength before launching its own attack. The Marine assault was first delayed until supporting tanks got into positions, and then held up again until the 7th Marines had cleared Dakeshi. Organic crew-served weapons of the 1st Marines fired upon observed enemy positions in the village in support of the 7th. The 1st Marines attack finally began at 1230, when 3/1 jumped off to extend the battalion line to the right into the 2/1 sector and to

clean up bypassed enemy positions. Primarily, the 3d Battalion objective was the high ground at the mouth of Wana Draw. Heavy machine gun fire from three sides and a deadly hail of mortar, grenade, and rifle fire greeted the tank-infantry assault teams as they gained the hill. Finding the position untenable, the attackers were forced to withdraw under the cover of smoke and fire furnished by the tanks, which also evacuated casualties. The same formidable obstacle of flying steel that met 3/1 forced 2/1 back and prevented the latter from moving its left flank up to extend its hold on the high ground west of Wana.

After first blunting a predawn enemy attack on 13 May, Colonel Snedeker's 7th Marines jumped off at 0730 with 2/7 in the assault, 1/7 and 3/7 in reserve. The 2d Battalion cleaned out Dakeshi, the 1st Battalion eliminated snipers and sealed caves on the ridge overlooking the village, and the 3d Battalion protected the rear of the regiment. Despite the employment of tanks, self-propelled 75mm guns, and 37mm antitank guns, the enemy was not subdued until late in the afternoon.

Opposing 2/7 on the reverse slope of Dakeshi Ridge was a honeycomb of caves centering around one which was later found to be the command post of the 64th Brigade. These positions were discovered late in the afternoon and taken under close assault; so close, in fact, that Japanese postwar records note that even the brigade commander and his CP personnel took part in the fighting. After dark, the enemy ordered

survivors of the last-ditch stand to attempt to infiltrate American lines in order to reach Shuri and reform.⁶²

In the XXIV Corps zone, assault elements of the 96th Infantry Division executed a flanking maneuver west of Conical Hill and gained a foothold from which the stronghold could be reduced. On 13 May, the division captured the western and northern slopes of Conical, thus opening the way for the capture of Yonabaru and the unlocking of another door to Shuri's inner defenses.

Both corps of the Tenth Army attacked at 0730 on 14 May to clear the eastern and western approaches to Shuri and to envelop the flanks of that bastion. Fighting was especially bitter in the IIIAC zone, where the Marine divisions were unsuccessful in their attempts to break through the enemy line west of Wana and northwest of Naha. It soon became apparent that the Marines had run into the Japanese main line of resistance. This assumption was borne out by the heavy losses sustained by attacking infantry units and the number of tanks, 18, in the two Marine tank battalions destroyed, disabled, or damaged by enemy antitank, mortar, and artillery fire, mines, and suicide attacks.

General Shepherd's troops had jumped off at 0730 on the 14th to seize the high ground running generally along the north bank of the Asato Gawa. From the very beginning of this attack, the assaulting forces met strong, well-coordinated, and unremitting opposition. Attacking in conjunction with the

⁶² Okinawa Operations Record, p. 107.

29th Marines, the 22d succeeded in seizing approximately 1,100 yards of the bank of the Asato, despite the presence of numerous machine gun and sniper positions in the path of the advance.

It was on the regimental left, however, that the going was roughest and the fighting most savage. In the face of mounting casualties during the day, the attack of 2/22 finally ground to a halt at 1500, when the battalion ran into a system of strongly defended and thordefenses. These oughly organized guarded a rectangularly-shaped hill. dominating and precipitous, that was quickly dubbed "Sugar Loaf." (See Map V. Map Section.) This hill itself was at the apex of an area of triangularly shaped high ground that pointed north. A concentration of Japanese power here had turned back 2/22 in the two previous days. Enemy dispositions on Sugar Loaf were so organized that the defenders could cover the front, rear, and flanks of any portion of the position with interlocking bands of automatic weapons fire and devastating barrages from mortar, artillery, and grenade launchers.

Although the intensity of Japanese resistance increased proportionally as assault troops approached this bastion—already recognized as a key defensive position—it was not realized at first that this bristling terrain feature and its environs constituted the western anchor of the Shuri defenses. At the time that the 22d Marines reached Sugar Loaf, the regimental line was spread thinly and excessive casualties had reduced combat efficiency to approximately 62 percent.

Nonetheless, despite the factors which forced the halt, 2/22 received direct orders from division at 1515 to seize. occupy, and defend the battalion objective-including Sugar Loaf Hill-this day at any cost.63 In answer to the battalion commander's earlier request for reinforcements, Company K. 3/22, was attached to back up the attack. Moving out at 1722 behind a line of tanks and an artillery-laid smoke screen. Company F attacked Sugar Loaf for the second time on the 14th. In a little more than two hours later, some 40 survivors of Companies F and G were in position at the foot of the hill under the command of the battalion executive officer. Major Henry A. Courtney, Jr.

Snipers were everywhere, and the group also came under fire from mortars on the flanks as well as the reverse slopes of Sugar Loaf. To carry supplies and much-needed ammunition up to the exposed Marines. and to reinforce Major Courtney's pitifully small force. Lieutenant Colonel Horatio C. Woodhouse, Jr., 2/22 battalion commander, sent 26 newly arrived replacements forward. All during this time, the Japanese were rolling grenades down on the Marine position from the heights above. and Courtney saw no other alternative to remaining where he was than to attack up the hill to seize its crest. All American illumination of the area was stopped when Courtney and his 40-odd Marines stormed the hill at 2300, throwing grenades as they scrambled up the slopes. As soon as they carried the crest, they dug in to wait out a night of ex-

^{63 2/22} SAR, Ph III, pp. 5-6.

pected counterattacks and the enemy's customarily heavy mortar fire.

On the left of 2/22, enfilade fire from flanking hills in the zone of the 29th Marines undoubtedly contributed to the battalion's hard going during this day. After 3/29, the regimental assault battalion, had jumped off at 0730 on the 14th, it tried to bypass Japanese strongpoints on its left to draw abreast of 2/22 on its right. The 3d Battalion was forced to halt and fight around this center of resistance the rest of the morning and part of the afternoon. when Japanese fire on its rear proved troublesome. At about 1630, the 29th Marines' commander regrouped his assault elements and moved 1/29 into the line on the left of 3/29. The attack was renewed with Companies A and H working over the flanks of the enemy position, slowly compressing and neutralizing it. Company G, in the meanwhile, continued the attack southward, and, after fighting its way 200 yards across open ground, gained the forward slopes of a hill northwest of Sugar Loaf, where it tied in with the lines of 2/22.

In the 1st Division zone, the objective of the 2d Battalion, 7th Marines, on 14 May was Wana Ridge. The battalion jumped off at 0730, with 1/7 prepared to pass through and continue the attack if 2/7 was unable to continue. As soon as the left element of 2/7 cleared past Dakeshi village and entered open terrain, it was pinned down by Japanese fire. While Company E was held up, Company G, followed by F, swung through the zone of 1/1 to approach a

point within 100 yards of Wana Ridge. Before they could take cover, concentrated enemy machine gun and mortar fire inflicted heavy casualties upon these leading elements of 2/7, and they were ordered to hold their positions until relieved by 1/7.

At 1107, Colonel Snedeker ordered the relief of the 2d Battalion by the 1st. which was ready to effect the relief at 1252. At that time, however, the commander of 1/7 requested that all supporting arms under the control of 2/7 be transferred to him, and before the transfer had been completed the renewed attack was delayed until 1615. When this designated H-Hour arrived. and following an intensive naval gunfire, artillery, rocket, and 4.2-inch mortar preparation, 1st Battalion assault units moved out behind tanks and under the cover of a protective smoke screen. The main effort was made by Company B, which advanced through Dakeshi to the south into open terrain. Immediately upon coming into this clearing, these Marines were taken under the same fire that had pinned down Company E earlier.

When enemy fire from Wana and Shuri prevented the company from advancing further, it was ordered to withdraw to Dakeshi to set up a night defense. In the meanwhile, moving south in unfamiliar territory to take over the positions of Company G, Company A ran into numerous enemy groups attempting to penetrate Marine lines. The relief was finally effected at 1900, but not before the commander and

FORGING AHEAD 239

executive officer of Company A had become casualties.⁶⁴

Coordinated with the attack of the 7th Marines against Wana Ridge was the one launched that same day by the 1st Marines. The regiment's major effort was made by 1/1, with the western tip of the ridge as the initial objective; the 2d and 3d Battalions supported the assault by fire. By noon, Company C secured the objective and began digging in and consolidating the newly won position despite heavy enemy fire. There was no contact on the left with the 7th Marines, which was moving up slowly against bitter opposition. Meanwhile, the portion of the ridge to have been occupied by the 7th soon was swarming with Japanese soldiers forming for a counterattack. Because he could not be reinforced in time, the commander of Company C requested and received permission to withdraw. After doing so in good order, the company set up a strong line for night defense on the battalion left, where contact was made with the 7th Marines. Units of the 5th Marines began relieving assault companies of the 1st at 2200, so that the 1st Division could renew its attack against Wana the next morning with a relatively fresh regiment.

With the coming of darkness on 14 May, Tenth Army assault troops were probing deeply into the Japanese main line of resistance all along the island. Almost flying in the face of indisputable evidence indicating that nearly half of the enemy garrison had been killed the heaviest losses consisting of firstrate infantrymen—was the undeniable fact that there were no signs of Japanese weakness anywhere along the Tenth Army front. Conversely, nature of operations in the south promised that enemy defenses were not going to be breached without grinding, gruelling, and unrelenting tank-infantry combat.

LOGISTICAL PROGRESS 65

All ICEBERG assault and first echelon transports and landing ships had been unloaded by the end of April and released for other assignments. Compared to that provided in Central Pacific operations earlier, the magnitude of the logistical support furnished the Okinawa invasion force can be best seen in the following table:

⁶⁴ In commenting upon the Japanese machine gun fire that prevented Company C from coming up to the line to fill in the gap and tie in with Companies A and B, the S-3 of 1/7 stated that this was "a standard Japanese tactic that gave our forces trouble throughout the war. There was always a reluctance on our part to withhold [hold back] an attack that was continuing to gain ground. Also, there was a general tendency to tie in the defenses and establish ourselves in a defensive posture prior to dark. These two factors often overlapped and we found ourselves in the position of frantically establishing a night defense in the few remaining minutes of twilight. The Japanese, of course, had long since reacted to this procedure and were wont to send infiltration groups and LMG teams against us in the awkward period between BENT [Beginning of Evening Nautical Twilight] and EENT [End of Evening Nautical Twilight]. It was in this period that the relief of G/2/7 by A/1/7 took place." Maj Don P. Wyckoff ltr to CMC, dtd 25Mar55.

⁶⁵ Unless otherwise noted, the material in this section is derived from: CTF 51 AR; Tenth Army AR.

Operation	No. of ships	Personnel	Measurement tons
Gilberts	63	35,214	148,782
Marshalls	122	85,201	293,792
Marianas	210	141,519	437,753
Leyte 66	110	57,411	214,552
Palaus	109	55,887	199,963
Iwo Jima	174	86,516	280,447
Okinawa	458	193,852	824,567

As stated earlier here, the complexities of logistical support operations were compounded by several factors, not the least of which was the disrupted unloading schedule. Additionally, the jammed condition of the beach dumps and the shortage of shore party personnel and transportation gave the Tenth Army supply problems, also. The primary concern, however, was with the inability of the Tenth Army to maintain an adequate artillery ammunition reserve on the island. This situation arose because of the rapid expenditure of shells of all calibers and types needed in the drive to reduce the positions protecting Shuri. Beginning with the major XXIV Corps attack on 19 April, the initial Tenth Army ammunition support was quickly expended and replenishment shipments were gobbled up as soon as they arrived.

Although "ammunition resupply had

been based on an estimated 40 days of combat," ⁶⁷ it was necessary to revise shipping schedules upwards drastically in order to meet the increased demands. On 17 April, General Buckner made the first of many special requests for ammunition in short supply. Specifically, he asked CinCPOA to load five LSTs at Saipan with 155mm howitzer and gun ammunition for arrival at Okinawa by 27 April. The fulfillment of this request was a stop-gap measure and in no way guaranteed that the critical artillery ammunition shortage would be alleviated for the rest of the campaign.

Kamikazes played a large part in creating this shortage by sinking a total of three ammunition ships in April with a loss estimated at being well in excess of 22,000 tons of vitally needed cargo. Even after the release of a considerable amount of ammunition late in April, when contingent operations for Phase III of ICEBERG were cancelled, the shortage remained critical throughout the fighting. Artillery commands were never able to maintain more than a minimally satisfactory reserve level of shells in their ammunition points.

Although initial shipments consisted of "balanced loads" of ammunition, as the supply requirements of the Tenth Army became clearer it also became apparent that there would be a greater

^{66 &}quot;The number of ships and cargo tonnage listed under 'Leyte' represents that loaded for the Palau-Anguar-Yap Operation which was diverted to the Leyte Operation but which was unloaded under direction of Com3dPhib-For." CTF 51 AR, pt V, sec I, p. 33.

⁶⁷ Tenth Army AR, chap 11, sec IV, p. 21. "In the preliminary planning the Tenth Army Ordnance Officer envisaged heavy ammunition expenditures. Original requests far exceeded the supplies made available initially and had to be drastically modified downward to fit availability of ammunition stocks and shipping to transport same." BGen David H. Blakelock, USA, ltr to CMC dtd 22Mar55, hereafter Blakelock ltr 1955.

FORGING AHEAD 241

demand for artillery shells than for small arms ammunition. Accordingly, logistics officers were able to schedule resupply shipments that more suitably filled the needs of the ground forces on Okinawa.

But even as L-Day ended, unloading facilities on the Hagushi beaches were already overtaxed. Because some of the assault beaches were not capable of sustaining heavy and continuous shore party operations, and other sites selected for eventual use were either not suitable or not uncovered on schedule. the program of beach unloading as set up in the logistics plan proved totally unrealistic. The most satisfactory tonnage unloading figure that could be attained under the then-present conditions was reached on 5 May, and the figures never equalled the planned goals thereafter.68

Four new beaches were opened up between 17 April and 17 May on the east coast of the island in Chimu and Nakagusuku Wan to support the southern drive of XXIV Corps and base development activities. Unfortunately, the gap between actual and planned unloading tonnage was never closed, even with the addition of these new points.

Because Phase III was cancelled and the mission of IIIAC changed, General Buckner could mount a four-division attack on Shuri. This increased ground activity vastly accelerated the consumption of all classes of supplies, and caused more supply ships to be called up than could be handled efficiently. ⁶⁹ In essence, this move was a calculated risk in the face of numerous mass and individual *Kamikaze* attacks on the transport areas. Nonetheless, the risk had to be taken if an adequate reserve of essential supplies was to be maintained in the immediate area.

As the insatiable appetites of the ground units for supplies increased in late April and early May, quartermaster and shore party units made extensive efforts to speed the unloading and processing of all goods. To help ease the situation, Rear Admiral John L. Hall, Jr., Senior Officer Present Afloat at Hagushi, and General Wallace, the Island Commander, recommended to General Buckner that more cranes. transportation, and personnel be employed to empty beached landing ships and craft; that more LVTs and crane barges be used at the reef transfer line; that intermediate transfer dumps be established to prevent excessively long hauls by shore party vehicles; and that the requirements for ammunition and fuel oil dispersion be modified somewhat to conserve personnel and transport. The admiral made one other recommendation: that the beach at Nago Wan be transferred from the control of IIIAC

os "One of the most important factors in preventing the unloading from reaching planned goals after 5 May was the weather. Frequent interruptions were also caused by Red alerts and enemy air raids. During May there were 17 days of heavy seas and torrential rains (14.68 inches fell in May with over 11 inches falling between 20 and 30 May) which materially interfered with unloading operations. During June there were 15 days when typhoon warnings and heavy weather materially interfered with unloading." *Ibid.*

⁶⁰ According to the resupply schedule established before the landing, a six-day delay occurred between call-up and arrival of the replenishment echelons.

to that of the Island Command. General Buckner approved these recommendations almost immediately, but any gains made by these improvements were quickly minimized by the increasing size and variety of logistics tasks.⁷⁰

At no time after the landing was there any prospect that the Tenth Army had not come to Okinawa to stay, but the problem of sustaining the momentum of the ground offensive became quite acute in late April and early May. In addition to his tactical responsibilities as commander of the Joint Expeditionary Force, during this early phase of the campaign Admiral Turner also had a logistic responsibility for maintaining adequate levels of all classes of air, ground, and naval replenishment stocks needed to support a successful Tenth Army operation.

Admiral Spruance, acting in accordance with the ICEBERG operation plan, announced that the amphibious phase of the Okinawa landing was ended on 17 May. At 0900 on that day, Vice Admiral Harry W. Hill, Commander, V Amphibious Force, relieved Admiral Turner as Commander, Task Force 51, and took over the control of his naval activities, and of air defense. In the shift of command responsibilities, Ad-

miral Hill was directed to report to General Buckner, who took command of all forces ashore and assumed Turner's former responsibility to Admiral Spruance for the defense and development of captured objectives. At this time, all of Turner's former logistics duties were taken over by a representative of Commander, Service Squadron Ten, the Navy logistical support force in forward areas.

Admiral Turner's successful period of command responsibility at Okinawa was marked by his direction of the largest amphibious operation of the Pacific War. Forces under his command had killed 55,551 and captured 853 Japanese troops in ground action, and had claimed the destruction of 1,184 enemy aircraft. During the first 46 days of the campaign, i.e., until 16 May, 1,256,286 measurement tons of assault, garrison, maintenance, and ground ammunition cargo had been unloaded over island beaches. Gunfire support force guns, from 5- to 16-inch in caliber, had fired over 25,000 tons of ammunition while covering Tenth Army ground troops and protecting the ships of TF 51.71

In the course of six weeks of incessant fighting, the enemy had exacted a terrible price for every inch of ground he

^{70 &}quot;Another factor contributing to the lower rate of unloading was the increased need of service troops, particularly engineers, to improve roads and to endeavor to make existing roads passable as a result of the extremely heavy rains. These additional troops came from airfield construction projects and the beach areas, the latter causing [a] corresponding slow down of unloading. The arrival of engineer and service troops on the island never kept pace with the requirements for unloading." Blakelock ltr 1955.

The immensity of this support may be seen in comparing the Okinawa figure with the tons of naval ammunition expended in Central Pacific operations earlier: Tarawa (1,833); Makin (1,800); Kwajalein (3,937); Roi-Namur (2,251); Eniwetok (2,020); Saipan (10,965); Tinian (3,627); Guam (8,000); Peleliu (5,579); and Iwo Jima (14,190). ComPhibsPac Amphibious Gunnery Bul No. 2, Assault on Okinawa, dtd 24May45.

FORGING AHEAD 243

yielded. On 17 May, Tenth Army casualty figures included 3,964 men killed, 18,258 wounded, 302 missing, and 9,295 non-battle casualties. Of these casualties, hospital ships had evacuated 10,188; APAs 4,887; and air transport, 5,093. The hard-hit naval forces had lost 1,002 men killed, 2,727 wounded, and 1,054 missing. Air defense units, both TAF and carrier-based squadrons, lost 82 planes to all causes, while TF 51 had 156

ships sunk or damaged in action with the enemy.

Despite the fact that a major portion of Okinawa had been taken, and Tenth Army ground units had punished the enemy unmercifully, all evidence pointed to a continuation of the hard fighting. Nevertheless, the tactical situation on the fringes of Shuri almost imperceptibly showed signs that the Japanese defenses were slowly giving way.

Reduction of the Shuri Bastion

As conceived in Tenth Army plans, the object of the full-scale attack beginning on 11 May was to destroy the defenses guarding Shuri. In the end, this massive assault took the lives of thousands of men in two weeks of the bloodiest fighting experienced during the entire Okinawa campaign. For each frontline division, the struggle to overcome enemy troops on the major terrain feature in the path of its advance determined the nature of its battle. Facing the front of the 96th Infantry Division was Conical Hill; the 77th Division fought for Shuri itself. Marines of the 1st Division had to overcome Wana Draw, while Sugar Loaf Hill was the objective of the 6th Marine Division. (See Map V, Map Section.)

BATTLE FOR SUGAR LOAF HILL 1

Sugar Loaf Hill was but one of three enemy positions in a triangularly shaped group of hills which made up the western anchor of the Japanese Shuri defense system. Sugar Loaf was the apex of the triangle, which faced north, its flanks and rear well covered by extensive cave and tunnel positions in Half Moon Hill to the southeast and the Horseshoe to the southwest. The three elements of this system were mutually supporting.

In analyzing these defenses, the 6th Marine Division pointed out that:

... the sharp depression included within the Horseshoe afforded mortar positions that were almost inaccessible to any arm short of direct, aimed rifle fire and hand grenades. Any attempt to capture Sugar Loaf by flanking action from east or west is immediately exposed to flat trajectory fire from both of the supporting terrain features. Likewise, an attempt to reduce either the Horseshoe or the Half Moon would be exposed to destructive well-aimed fire from the Sugar Loaf itself. In addition, the three localities are connected by a network of tunnels and galleries. facilitating the covered movement of reserves. As a final factor in the strength of the position it will be seen that all sides of Sugar Loaf Hill are precipitous, and there are no evident avenues of approach into the hill mass. For strategic location and tactical strength it is hard to conceive of a more powerful position than the Sugar Loaf terrain afforded. Added to all the foregoing was the bitter fact that troops assaulting this position presented a clear target to enemy machine guns, mortars, and artillery emplaced on the Shuri heights to their left and left rear.2

Following its successful charge to seize the crest of Sugar Loaf, Major Courtney's small group had dug in. An unceasing enemy bombardment of the newly won position, as well as the first in a series of Japanese counterattacks to regain it, began almost immediately. At midnight, 14-15 May, there were sounds of enemy activity coming from the other

¹ Unless otherwise noted, the material in this section is derived from: Tenth Army AR; IIIAC AR; 6th MarDiv SAR, Ph III; 6th MarDiv Jnl, Ph III; 4th Mar SAR, Ph III; 22d Mar SAR, Ph III; 29th Mar SAR, Ph III.

² 6th MarDiv SAR, Ph III, p. 5.

side of the crest, signifying an impending banzai charge to Courtney. He forestalled the charge by leading a grenade-throwing attack against the reverse slope defenders, in the course of which he was killed.

At 0230, only a handful of tired and wounded Marines remained on the top of Sugar Loaf, and Lieutenant Colonel Woodhouse ordered his reserve, Company K, to reinforce the depleted group. With the coming of dawn, the forces on Sugar Loaf had been reduced again by enemy action and fire, while 2/22 itself had been hit by numerous Japanese counterattacks and attempts at infiltration all along the battalion lines. At 0630, Company D of 2/29 was attached to the 22d Marines to help mop up the enemy in the rear of 2/22.

There were less than 25 Marines of Courtney's group and Company K remaining in the 2/22 position on Sugar Loaf when daylight came; at 0800, the seven survivors of the Courtney group were ordered off the hill by the battalion commander. Within a short time thereafter, the enemy launched another attack against the battered position. During the height of this attack, a reinforced platoon of Company D arrived on the hilltop and was thrown into the battle. Suffering heavy casualties while en route to the position, the Company D platoon was hit even harder by the charging Japanese as soon as it arrived at the top of the hill. At 1136, the few survivors of Company K and the 11 Marines remaining of the Company D platoon were withdrawn from Sugar Loaf. The Company D men rejoined their parent unit, which was manning a hastily constructed defensive line organized on the high ground just in front of Sugar Loaf.

The enemy counterattack was the beginning of a series which soon reached battalion-sized proportions, and which, by 0900, had spread over a 900-yard front extending into the zones of 1/22and 3/29. An intensive naval gunfire, air, and artillery preparation for the division assault that morning temporarily halted the enemy attack, but it soon regained momentum. By 1315, however, the Japanese effort was spent, though not before the 22d Marines in the center of the division line had taken a terrific pounding. In an incessant mortar and artillery bombardment supporting the enemy counterattack, the battalion commander of 1/22, Major Thomas J. Myers, was killed, and all of his infantry company commanders—and the commander and executive officer of the tank company supporting the battalion—were wounded when the battalion observation post was hit.3

Major Earl J. Cook, 1/22 executive officer, immediately took over and reorganized the battalion. He sent Companies A and B to seize a hill forward of the battalion left flank. When in blocking positions on their objective—northwest of Sugar Loaf—the Marines could effectively blunt counterattacks expected to be mounted in this area. Because the possibility existed of a breakthrough in the zone of 2/22, the regimental commander moved Company

³ Upon learning of the death of Major Myers, General Shepherd commented: "It's the greatest single loss the Division has sustained. Myers was an outstanding leader. Whenever I called on him for a job he never failed me.'" Cass, 6th MarDiv Hist, p. 117.



SUGAR LOAF HILL, western anchor of the Shuri defenses, seen from the north. (USMC 124983)



TANKS evacuate the wounded as the 29th Marines continue the attack on Sugar Loaf. (USMC 122421)

I of 3/22 into position to back up the 2d Battalion. At 1220, Lieutenant Colonel Woodhouse was notified that his exhausted battalion would be relieved by 3/22 as soon as possible, and would in turn take up the old 3d Battalion positions on the west coast along the banks of the Asato. The relief was effected at 1700 with Companies I and L placed on the front line, and Company K positioned slightly to the right rear of the other two. Company D, 2/29, reverted to parent control at this time.

During the ground fighting on the night of 14–15 May, naval support craft smashed an attempted Japanese landing in the 6th Division zone on the coast just north of the Asato Gawa. Foreseeing the possibility of future raids here, General Shepherd decided to strengthen his beach defenses. In addition to a 50-man augmentation from the regiment, 2/22 was also reinforced by the 6th Reconnaissance Company to bolster its night defenses. To further strengthen Lieutenant Colonel Woodhouse's command, he was given operational control of 2/4, which was still in corps reserve.

The objective of the 29th Marines on 15 May was the seizure of Half Moon Hill. The 1st and 3d Battalions encountered the same bitter and costly resistance in the fight throughout the day that marked the experience of the 22d Marines. A slow-paced advance was made under constant harassing fire from the Shuri Heights area. By late afternoon, 1/29 had reached the valley north of Half Moon and became engaged in a grenade duel with enemy defenders in reverse slope positions. Tanks supporting the Marine assault elements came under direct 150mm howitzer fire at this point.

Several of the tanks were hit, but little damage resulted. At the end of the day, the lines of the 29th Marines were firmly linked with the 22d Marines on the right and the 1st Division on the left.

Facing the 6th Marine Division was the 15th Independent Mixed Regiment, whose ranks were now sadly depleted as a result of its unsuccessful counterattack and because of the advances of 1/22and the 29th Marines. More than 585 Japanese dead were counted in the division zone, and it was estimated that an additional 446 of the enemy had been killed in the bombardments of supporting arms or sealed in caves during mopping-up operations.4 Expecting that the Americans would make an intensive effort to destroy his Sugar Loaf defenses, General Ushijima reinforced the 15th IMR with a makeshift infantry battalion comprised of service and support units from the 1st Specially Established Brigade.5

The success of the 6th Division attack plan for 16 May depended upon the seizure of Half Moon Hill by the 29th Marines. (See Map VI, Map Section.) Once 3/29 had seized the high ground east of Sugar Loaf, 3/22 was to make the major division effort and capture the hill fortress. Immediately after the attack was launched, assault elements on the regimental left flank encountered heavy fire and bitter opposition from enemy strongpoints guarding the objective. The 1st Battalion was spearheaded by a Company B platoon and its supporting armor. After the tank-infantry

⁴ 6th MarDiv G-2 PeriodicRpt No. 45, dtd 16May45.

⁵ Okinawa Operations Record, p. 109.

teams had passed through the right flank to clear the reverse slope of the ridge held by Company C, devastating small arms, artillery, mortar, and antitank fire forced them to withdraw. The fury of this fire prevented Company C from advancing over the crest of the ridge and the other two platoons of Company B from moving more than 300 yards along the division boundary before they too were stopped by savage frontal and flanking fire.

The night defenses of the battalion remained virtually the same as the night before; however, the units were reorganized somewhat and their dispositions readjusted. At 1400 that afternoon, Lieutenant Colonel Jean W. Moreau, commander of 1/29, was evacuated after he was seriously wounded by an artillery shell which hit his battalion OP; Major Robert P. Neuffer assumed command.

Continuously exposed to heavy enemy artillery and mortar bombardment, 3/29 spent most of the morning moving into favorable positions for the attack on Half Moon. Following an intensive artillery and mortar preparation, tanks from Companies A and B of the 6th Tank Battalion emerged from the railroad cut northeast of Sugar Loaf and lumbered into the broad valley leading to Half Moon. While Company A tanks provided Company B with direct fire support from the slopes of hills just north of Sugar Loaf, the latter fired into reverse slope positions in the ridge opposite 1/29, and then directly supported the assault elements of the 3d Battalion.

At about the same time that their armor support appeared on the scene, Companies G and I attacked and quickly raced to and occupied the northern slope

of Half Moon Hill against slight resistance. The picture changed drastically at 1500, however, when the Japanese launched a violent counteroffensive to push the Marines off these advanced positions even while they were attempting to dig in. The enemy poured machine gun, rifle, and mortar fire into the exposed flanks and rear of the Americans, who also were hit by a flurry of grenades thrown from caves and emplacements on the south, or reverse, slope of the hill. As evening approached, increasing intense enemy fire penetrated the smoke screen covering the digging-in operations of the troops and they were ordered to withdraw to their earlier jump-off positions to set in a night defense.

On the right of the division, when the 22d Marines attack was launched at 0830 on the 16th, assault elements of the 1st Battalion were immediately taken under continuous automatic weapons fire coming from the northern edge of the ruins of the town of Takamotoji, just as they were attempting to get into position to support the attack of 3/22. The fact that this previously quiet area now presented a bristling defense indicated that the Japanese had reinforced this sector to confound any American attempt to outflank Sugar Loaf from the direction of Naha. In the end, because of the criss-crossing fires coming from the village, Half Moon Hill, and the objective itself, the 3d Battalion was unable to fulfill its assignment.

The battalion commander, Lieutenant Colonel Malcolm "O" Donohoo, had planned to attack Sugar Loaf from the east once the flank of the attacking unit, Company I, was safeguarded by a successful 3/29 advance. Company L, 3/22,

was to support the attack by covering the south and east slopes of Sugar Loaf with fire, while 1/22, in turn, would take the high ground west of Sugar Loaf, where it would support the Company L movement by fire. The success or failure of the attack on the hill hinged on the success or failure of 3/29.

At 1500, despite the fact that 3/29 had not fully occupied the high ground, Company I moved out with its tank support and reached Sugar Loaf without serious opposition. Once the troops in the van attempted to gain the crest, however, they began receiving heavy enemy mortar and machine gun fire. In an effort to suppress this fire, the tanks began flanking the hill, but ran into a minefield where one tank was lost. Company I, nevertheless, gained the top of the hill at 1710 and began digging in. The situation was in doubt now, because both 1/22 and Company L were pinned down and 3/29 was forced to withdraw from Half Moon. Company I, therefore, was in an exposed position and its precarious hold on Sugar Loaf had become untenable. With both flanks exposed and its ranks depleted by numerous casualties, the company had to be pulled back from the hill under the cover of fire of both division and corps artillery. As 3/22 reorganized for night defense, enemy batteries bombarding the Marine Colonel wounded Lieutenant lines Donohoo, who was replaced by Major George B. Kantner, the battalion executive officer.

This day was categorized by the 6th Division as the "bitterest" of the Okinawa campaign, a day when "the regiments had attacked with all the effort at their command and had been unsuc-

cessful." 6 One infantry regiment, the 22d, had been so sorely punished that, in assessing his losses for the day, Colonel Schneider reported that the combat efficiency of his unit was down to 40 percent. Because the fighting of the preceding eight days had sapped the offensive capabilities of the 22d Marines and reduced the regiment to a point where its continued employment was inadvisable, it became apparent that the 29th Marines would have to assume the burden of taking Sugar Loaf. On 17 May, the regimental boundary was shifted west to include the redoubt in its zone and thereby lessen control problems in the attacks on both it and Half Moon.

In an effort to neutralize the seemingly impregnable Japanese defenses here, the attack of 17 May was preceded by an intensive bombardment of 29th Marines objectives by all available supporting arms. In this massive preparation were the destructive fires of 16-inch naval guns, 8-inch howitzers, and 1,000pound bombs. Following this softening up, and spearheaded by a heavy and continual artillery barrage, the 29th Marines launched a tank-infantry attack with three battalions abreast. The 1st and 3d Battalions on the left had the mission of taking Half Moon, while 2/29, with Company E in assault, was to take Sugar Loaf.

Company E made three attempts to take its objective, and each proved costly and unsuccessful. The first effort, involving a wide flanking movement in which the railroad cut was utilized for cover, was stymied almost immediately when the troops surged onto open

^{6 6}th MarDiv SAR, Ph III, p. 7.

⁷ 22d Mar SAR, Ph III, p. 5.

ground. A close flanking attack around the left of the hill characterized the second effort, but the steep southeastern face of the height precluded a successful climb to the top. The axis of the attack was then reoriented to the northeast slope of Sugar Loaf, and the lead platoon began a difficult trek to the top, all the while under heavy mortar fire coming from covered positions on Half Moon. Three times the assaulting Marines reached the crest, only to be driven off by a combination of grenades and bayonet charges. Almost all fighting was at close range and hand-to-hand.

After quickly reorganizing for fourth try, the now-fatigued and depleted company drove to the hilltop at 1830, when it was met again by a determined Japanese counterattack. time, however, the Marines held, but heavy casualties and depleted ammunition supply forced the battalion commander to withdraw the survivors of the company from Sugar Loaf. Thus, the prize for which 160 men of Company E had been killed and wounded on that day fell forfeit to the Japanese. Some small sense of just retribution was felt by Company E Marines when the enemy foolishly and boldly attempted to reinforce Sugar Loaf at dusk by moving his troops to the hill along an uncovered route. Artillery observers immediately called down the fire of 12 battalions on the unprotected Japanese, decisively ending their reinforcement threat.

So well integrated were the enemy defenses on Half Moon and Sugar Loaf, capture of only one portion was meaningless; 6th Division Marines had to take them all simultaneously. If only one hill was seized without the others being neutralized or likewise captured, effective Japanese fire from the uncaptured position would force the Marines to withdraw from all. This, in effect, was why Sugar Loaf had not been breached before this, and why it was not taken on the 17th.

A combination of tank fire, flame, and demolitions had temporarily subdued the Japanese opposing the 1/29 approach on the 17th and enabled Companies A and C to advance swiftly across the valley and up the forward slopes of Half Moon. While Company C mopped up remaining enemy defenders, Company A renewed its attack across the valley floor and raced to the forward slopes of Half Moon. When Company B attempted to cross open ground to extend the battalion lines on the left, it was stopped cold by accurate fire coming from the hill, Sugar Loaf, and Shuri. At this time, the positions held by the exposed platoons of Company A became untenable. The battalion commander authorized their withdrawal to defiladed area approximately 150 yards forward of their line of departure that morning.

By 1600, 3d Battalion companies had fought their way to Half Moon under continuous fire and begun digging in on the forward slope of the hill. They were not able to tie in with 1/29 until 1840, two hours after Company F had been ordered forward to fill in the gap between the battalions. Following a crushing bombardment of these hastily established positions on Half Moon and the exposure of the right flank of 3/29 to direct and accurate fire from enemyheld Sugar Loaf, the entire battalion

was pulled back when Company A was withdrawn from its left. Strong positions were established for night defense—only 150 yards short of Half Moon. The gaps on either side of 3/29 were protected by interlocking lanes of fire established in coordination with 1/29 on its left flank and 2/29 on its right.

On 18 May at 0946, less than an hour after the 29th Marines attacked, Sugar Loaf was again occupied by 6th Division troops. (See Map VII, Map Section.) The assault began with tanks attempting a double envelopment of this key position with little initial success. A combination of deadly AT fire and well-placed minefields quickly disabled six tanks. Despite this setback and increasingly accurate artillery fire, a company of medium tanks split up and managed to reach and occupy positions on either flank of Sugar Loaf, from which they could cover the reverse slopes of the hill.

In a tank-infantry assault, Company D, 2/29, gained the top of the hereto-fore-untenable position, and held it during a fierce grenade and mortar duel with the defenders. Almost immediately after subduing the enemy, the company charged over the crest of the hill and down its south slope to mop up and destroy emplacements there. Disregarding lethal mortar fire from Half Moon that blanketed Sugar Loaf, Company D dug in at 1300 as well as it could to consolidate and organize its newly won conquest.

All during the attempts to take Sugar Loaf and Half Moon, the enemy on Horseshoe Hill had poured down neverending mortar and machine gun fire on the attacking Marines below. To destroy these positions, Company F was com-

mitted on the battalion right. Supported by fire from 1/22 on its right and Marines on Sugar Loaf, the company pressed forward to the ridge marking the lip of the Horseshoe ravine. Here it was stopped by a vicious grenade and mortar barrage coming from the deeply entrenched enemy. Because of this intense resistance, the company was forced to withdraw slightly to the forward slope of the ridge, where it established a strong night defense.

Implicit in the 6th Marine Division drive towards the Asato Gawa was a threatened breakthrough at Naha. To forestall this, General Ushijima moved four naval battalions to back up the 44th Independent Mixed Brigade. Few men in the rag-tag naval units were trained for land combat, much less combat at all, since the battalions were comprised \mathbf{of} inexperienced troops, civilian workers, and Okinawans who had been attached to Admiral Ota's Naval Base Force. The commander of the Thirty-second Army thought that the lack of training could be compensated in part by strongly arming the men with a generous allotment of automatic weapons taken from supply dumps on Oroku and the wrecked aircraft that dotted the peninsula's airfield.8

^{*} IntelMono, pt I, sec B, pp. 15-16; CICAS Trans No. 202, Naval Attack Force T/O&E, dtd 4May45. No standards for the organization or equipping of these units had been established prior to their organization; but the makeup of one of them, found in the translation of the above-noted T/O&E, fairly well reflects the composition of the others. As of 4 May 1945, the 3d Battalion of the Iwao Force, a three-battalion group organized to reinforce the Thirty-second Army, was composed of 415 men in two companies armed with a total of 28 machine guns, 258 rifles, 27 grenade dischargers, and 1,744 grenades.

Despite their lack of combat experience, the naval force was to perform a three-fold mission with these weapons: back up the Sugar Loaf defense system, hold the hills northwest of the Kokuba River, and maintain the security of Shuri's western flank in the event that the defenses of the 44th IMB collapsed. The furious Japanese defense of the buffer zone stretching from the Naha estuary of the Kokuba to the western outskirts of the town of Shuri indicated their concern with the threat to the left flank of the Shuri positions.

The coming of darkness on 18 May was not accompanied by any noticeable waning in the furious contest for possession of Sugar Loaf, a battle in which the combat efficiency of the 29th Marines had been so severely tested and drained. In the nearly nine days since the Tenth Army had first begun its major push, the 6th Marine Division had sustained 2,662 battle and 1,289 non-battle casualties,10 almost all in the ranks of the 22d and 29th Marines. It was patently obvious that an infusion of fresh blood into the division lines was a prerequisite for the attack to be continued with undiminished fervor. Accepting this fact. General Geiger released the 4th Marines to parent control effective at 0800 on 19 May, at which time General Shepherd placed the 29th Marines in division reserve, but subject to IIIAC control.

At 0300 on the morning of the sched-

uled relief, a strong Japanese counterattack hit the open right flank of Company F, 2/29, poised just below the lip of the Horseshoe depression. The fury of the enemy attack, combined with an excellently employed and heavy bombardment of white phosphorous shells, eventually forced the advance elements of Company F to withdraw to the northern slope of Sugar Loaf. At first light, relief of the three exhausted battalions of the 29th began, with 2/4 taking up positions on the left, 3/4 on the right.

Despite the difficult terrain, constant bombardment of the lines, and opposition from isolated enemy groups which had infiltrated the positions during the night, the relief was effected at 1430 at a cost to the 4th Marines of over 70 casualties-primarily from mortar and artillery fire. At approximately 1530, a counterattack was launched against 2/4, which then was in a precarious position on Half Moon Hill, on the division left flank. After nearly two hours of fighting, the attack was broken up. The advance Marine company was then withdrawn from its exposed point to an area about 150 yards to the rear, where the battalion could reinforce the regimental line after tying in with 3/5 and 3/4.

The area from which the attack had been launched against Company F, 2/29, was partially neutralized during the day by the 22d Marines. Under its new com-

^o Okinawa Operations Record, pp. 110-111.

¹⁰ 6th MarDiv SAR, Ph III, p. 9. The division defined battle casualties as killed and wounded; non-battle casualties included the loss of men due to exhaustion, sickness, and combat fatigue.

[&]quot;Close examination of the aerial photo available was the cause of some concern since it appeared that the long ridge occupied by Co F was honeycombed with caves at, and slightly above, the level of the valley floor. . . . The counterattack which dislodged Co F apparently was initiated by Japanese from those caves." Fraser ltr.

mander, Colonel Harold C. Roberts,¹² the regiment pushed its left flank forward 100–150 yards to the high ground on the left of Horseshoe. Disregarding heavy artillery and mortar fire as well as they could, the Marines dug in new positions which materially strengthened the division line.

After a night of this heavy and accurate enemy bombardment, the two assault battalions of the 4th Marines jumped off at 0800 on 20 May. Preceded by a thorough artillery preparation and supported by the 6th Tank Battalion, the 5th Provisional Rocket Detachment, and the Army 91st Chemical Mortar Company, the Marines moved rapidly ahead for 200 yards before they were slowed and then halted. The determined refusal of the Japanese infantry entrenched on Half Moon and Horseshoe Hills to yield, and fierce machine gun and artillery fire from hidden positions in the Shuri Hill mass, where enemy gunners could directly observe the Marine attack, blocked the advance.

It soon appeared as though the fight for Half Moon was going to duplicate the struggle for Sugar Loaf. To reinforce the 2/4 assault forces and to maintain contact with the 5th Marines, Lieutenant Colonel Reynolds H. Hayden, commander of 2/4, committed his reserve rifle company on the left at 1000. In face of a mounting casualty toll, at 1130 he decided to reorient the axis of the battalion attack to hit the

flanks of the objective rather than its front. While the company in the center of the battalion line remained in position and supported the attack by fire, the flank companies were to attempt an armor-supported double envelopment. At 1245, when coordination for this maneuver was completed, the attack was renewed.

Company G, on the right, moved out smartly, and, following closely behind the neutralizing fires of its supporting tanks, it seized and held the western end of Half Moon. While traversing more exposed terrain and receiving fire from three sides, the left wing of the envelopment—Company E—progressed slowly and suffered heavy casualties. Although subjected to a constant barrage of mortars and hand grenades, the company reached the forward slope of its portion of the objective, where it eventually dug in for the night. The night positions of 2/4 were uncomfortably close to those of the Japanese, and separated only by a killing zone along a hill crest swept by both enemy and friendly fire. Nonetheless, the battalion had made fairly substantial gains during the day and it was set in solidly.

Earlier that day, as 3/4 attacked enemy positions on the high ground forming the western end of Horseshoe, it had received fire support from the 22d Marines. The 4th Marines battalion employed demolitions, flamethrowers, and tanks to burn and blast the honeycomb of Japanese-occupied caves in the forward (north) slope of Horseshoe Hill. When the regiment halted the attack for the day at 1600, 3/4 had gained its objective. Here, the battalion was on high ground overlooking the

¹² Colonel Roberts and Lieutenant Colonel August C. Larson had relieved Colonel Schneider and Lieutenant Colonel Karl K. Louther, as commander and executive officer, respectively, of the 22d Marines at 1430 on 17 May.

Horseshoe depression where the Japanese mortars, which had caused so many casualties that day, were dug in.

To maintain contact with 2/4 and to strengthen his line, Lieutenant Colonel Bruno A. Hochmuth, 3/4 commander, had committed elements of his reserve, Company I, shortly after noon. Anticipating that a counterattack might possibly be mounted against 3/4 later that evening, Colonel Shapley ordered 1/4 to detail a company to back up the newly won positions on Horseshoe. Company B was designated and immediately briefed on the situation of 3/4, routes of approach, and courses of action to be followed if the Japanese attack launched.

The sporadic mortar and artillery fire that had harassed 4th Marines lines suddenly increased at 2200, when bursts of white phosphorous shells and colored smoke heralded the beginning of the anticipated counterattack. An estimated 700 Japanese struck the positions of Companies K and L of 3/4. As soon as the enemy had showed themselves, they were blasted by the combined destructive force of prepared concentrations fired by six artillery battalions. ¹³ Gun-

fire support ships provided constant illumination over the battlefield. Company B was committed to the fight, and "with perfect timing," ¹⁴ moved into the line to help blunt the attack.

Star shells and flares gave a surrealistic cast to the wild two-and-a-half hour fracas, fought at close quarters and often hand-to-hand. The fight was over at midnight; the few enemy who had managed to penetrate the Marine lines were either dead or attempting to withdraw. The next morning, unit identification of some of the nearly 500 Japanese dead revealed that fresh unitswhich included some naval troops—had made the attack. The determination of the attackers to crush the Americans reemphasized the extremely sensitive and immediate Japanese reaction to any American threat against Shuri's western flank.

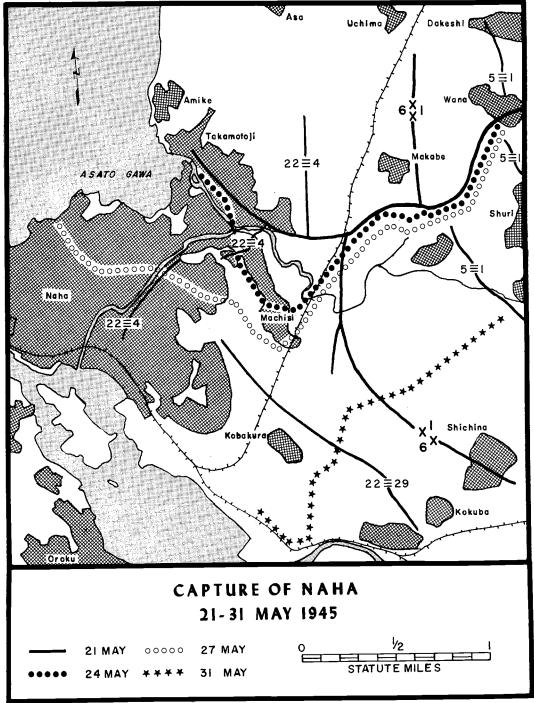
On 21 May, the main effort of the 6th Division attack was made by the 4th Marines, with the 22d Marines pacing the attack and giving fire support. The objective was the Asato River line. (See Map 15.) Under its new commander, Lieutenant Colonel George B. Bell, 1/4 attacked in the center of the line. Forward progress down the southern slopes of Sugar Loaf towards the easternmost limit of Horseshoe was slowed by both bitter fighting and the

¹³ The commanding officer of 4/15, who controlled the artillery fires directed at the counterattack and whose unit was in direct support of the 4th Marines, related an interesting incident of the action. He said that "I was able to talk directly to the front line commander of 3/4, LtCol Bruno Hochmuth, during the entire action. . . . This proved to be very handy indeed, because as usually happens when a large number of artillery units are firing in close proximity to our own front [15 battalions were firing by 2315], 3/4 started receiving an uncomfortably large number of our own rounds. Because of the fact that I was talking directly to LtCol Hochmuth, who was observing the

action from his OP, we were able to pick a lull in the fight, straighten out our 'shorts,' and still continue the very heavy artillery support he had requested early in the attack." Col Bruce T. Hemphill ltr to CMC, dtd 28Feb55.

^{14 3/4} SAR, Ph III, p. 3.

¹⁵ Lieutenant Colonel Beans had been replaced on 1 May, when he resumed his duties as executive officer of the 4th Marines.



MAP 15 T.L. RUSSELL

rain that fell during the morning and most of the afternoon. This downpour turned the shell-torn slopes into slick mud-chutes, making supply and evacuation over the treacherous footing almost impossible. But the fresh battalion overcame the combination of obstacles placed in its way by the weather, terrain, and numerous remaining enemy pockets all along the river front, to advance 200 yards.

Demolition and flamethrower teams blasted and burned the way in front of 3/4 as it drove into the extensive and well-prepared enemy positions in the interior of Horseshoe. By midafternoon, Companies K and L had destroyed the deadly mortars emplaced there, and were solidly positioned in a defense line that extended approximately halfway between Horseshoe Hill and the Asato Gawa.

Intensive mortar and artillery fire from the heights of Shuri combined with the rugged terrain within the 2/4 zone of action restricted the use of tanks and prevented that battalion from advancing appreciably on 21 May. After five days of furious fighting and limited gains in the Half Moon area, General Shepherd concluded that the bulk of enemy firepower preventing his division from retaining this ground was centered in the Shuri area, outside of the division zone of action.

Thoroughly estimating the situation, he decided to establish a strong reverse slope defense on the division left, to concentrate the efforts of the division on a penetration in the south and southwest, and to make no further attempts at driving to the southeast, where his troops had been meeting withering fire

from Shuri. The division commander believed that this new maneuver would both relieve his forces of a threat to their left flank and at the same time give impetus to a drive to envelop Shuri from the west.

The sporadic rain which fell on the 21st, came down even more heavily and steadily that night. Resupply of assault elements and replenishment of forward supply dumps proved almost impossible. The unceasing deluge made southern Okinawa overnight a veritable mudhole and a greater obstacle to all movement than the unrelenting enemy resistance.

THE BATTLE FOR WANA DRAW 16

When the 1st Marine Division smashed the Japanese outpost line at Dakeshi, the battleground for General del Valle's Marines shifted to the foreboding Wana approaches to the Shuri hill mass. (See Map 14.) All evidence now signified that the main Japanese defenses in southern Okinawa consisted of a nearly regular series of concentric rings whose epicenter was protected by some of the most rugged terrain yet encountered in the drive south. The mission of breaching the Wana defenses fell to the 1st Marine and 77th Infantry Divisions at the same time that the 6th Marine and 96th Infantry Divisions attempted to envelop enemy flanks.

A somewhat crude Japanese propaganda attempt appeared in a leaflet discovered on the body of an infiltrator in the rear of the 1st Division on 14

¹⁰ Unless otherwise noted, the material in this section is derived from IIIAC AR; IIIAC AR; 1st MarDiv SAR; 1st MarDiv G-3 Jnl; 1st Mar SAR; 5th Mar SAR; 7th Mar SAR.

May. Purportedly a letter from a wounded 96th Division soldier in enemy hands, it warned in fractured English that:

... the battles here will be 90 times as severe as that of Yusima Island [Iwo Jima]. I am sure that all of you that have landed will lose your lives which will be realized if you come here. The affairs of Okinawa is quite different from the islands that were taken by the Americans. 17

An analysis made of the Wana positions after the battle showed that the Japanese had "taken advantage of every feature of a terrain so difficult it could not have been better designed if the enemy himself had the power to do so." 18 Utilizing every defense feature provided by nature, General Ushijima had so well organized the area that an assault force attacking to the south would be unable to bypass the main line of resistance guarding Shuri, and would instead have to penetrate directly into the center of the heretofore unassailable defenses of the *Thirty-second Army*.

The terrain within and immediately bordering the division zone was both varied and complex. The southernmost branch of the Asa Kawa meandered along the gradually rising floor of Wana Draw and through the northerly part of Shuri. Low rolling ground on either side of the stream offered neither cover nor concealment against Japanese fire coming from positions along the reverse slope of Wana Ridge and the military crest in the southern portion of the ridge. Approximately 400 yards wide at

its mouth. Wana Draw narrowed perceptibly as the stream flowing through it approached the city. Hill 55,19 a dominating piece of terrain at the southern tip of the ridge, guarded the western entry into the draw. Bristling with nearly every type of Japanese infantry weapon, the positions on the hill had clear fields of fire commanding all approaches to the draw. Manning these guns were troops from the 62d Division's 64th Brigade, and an ill-assorted lot of stragglers from remnants of the 15th, 23d, and 273d Independent Infantry Battalions, the 14th Independent Machine Gun Battalion, and the 81st Field Antiaircraft Artillery Battalion. under command of the Brigade.20


By 0400 on 15 May, elements of the 5th Marines had relieved 2/1 and most of 3/1. At 0630, the relief was completed and Colonel Griebel assumed command of the former 1st Marines zone west of Wana. The 5th Marines commander placed 2/5 in assault with the 3d Battalion in support and the 1st in reserve. Acting on the recommendations of battalion and regimental commanders of both the 1st and 5th Marines, General del Valle decided to neutralize the high ground on both sides of Wana Draw. Tanks and self-propelled 105mm howitzers were to shell the area thoroughly before 2/5 tried to cross the open ground at the mouth of the draw.

¹⁷ 1st MarDiv G-2 PeriodicRpt No. 44, dtd 15May45.


^{18 1}st MarDiv G-2 PeriodicRpt No. 47, dtd 18May45.

¹⁹ Because the first two versions of the official battle map had incorporated incorrect topographical data, this terrain feature was identified first as Hill 57 and then 59. A third and more accurate map, issued in late May designated this point as Hill 55, which shall be used in this text.

^{20 1}st MarDiv G-2 PeriodicRpts Nos 44-50, dtd 15-21May45.



WANA RIDGE, rugged barrier in the path of the 1st Division, is shown looking southeast toward Shuri. (USMC 148651)



105MM HOWITZER of the 15th Marines is swamped, but still in firing order after ten days of rain. (USMC 122735)

Fire teams from Company F protected nine Shermans of the 1st Tank Battalion against possible attacks from suicide-bent enemy soldiers as the tanks worked over the Japanese positions in the mouth of the draw during the morning. Because tanks invariably drew heavy artillery, mortar, and AT fire, the Marines guarding them were forced to take cover. Nevertheless, the open ground of the battle area permitted the infantry teams to cover the tanks with fire from protected positions at long range. The mediums received heavy and intense fire from the sector to their front and from numerous cave positions on both sides of the draw. Some respite was gained when naval gunfire destroyed a 47mm AT gun which had hit three tanks at least five times each.

About midafternoon, the tanks withdrew to clear the way for a carrier-plane strike on the draw. Following this attack, the nine original tanks, now reinforced by six others, continued the process of neutralizing the draw. Another 47mm AT gun opened up late in the afternoon, but it was destroyed before it could damage any of the tanks.

After a day spent probing the mouth of Wana Draw, 2/5 infantry companies set up night defenses east of the railroad, dug in, and established contact all along their front. At the CP that night, the 5th Marines commander observed that "Wana Draw was another gorge like the one at Awacha.... It was obvious that the position would have to be thoroughly pounded before it could be taken," ²¹ and ordered the softening-up

operations of the 15th repeated the next day.

Colonel Snedeker's 7th Marines spent the 15th in reorganizing its infantry companies, improving occupied positions, and mopping up in the vicinity of Dakeshi.²² During the day, air liaison parties, gunfire spotters, and forward observers were kept busy directing concentrated artillery and naval gunfire bombardments and air strikes on known enemy strongpoints on Wana Ridge. At 2100, 1/7 was ordered to prepare a feint attack on 16 May, when all supporting arms were to fire a preparation and troops were to concentrate as though preparing to jump off in an assault.

The battalion was already positioned for the feint when preparatory fires began at 0755. At this time, 4.2-inch and 81mm mortars smoked the area immediately in front of 1/7 to heighten the deception. Fifteen minutes after it had begun, the barrage was lifted for another fifteen-minute period in an attempt to deceive the Japanese. The Marines believed that the enemy, fooled into thinking that an attack was imminent, would rush from covered caves to reoccupy their battle positions, where they would again be blasted. When there was no apparent reaction to the feint, supporting arms resumed firing at 0825 with undetermined results.

^{21 5}th Mar SAR, p. 4.

²² While returning to his jeep from a visit to the 7th Marines OP near Dakeshi, Brigadier General Smith "passed a battalion coming up to go in the lines.... These men were not going into combat for the first time. They were veterans. There was no singing and laughing. They were deadly serious and business like. The men had already been separated from the boys." Smith, Personal Narrative, p. 110.

At 0950, regiment notified Lieutenant Colonel John J. Gormley, the 1/7 commander, that an air strike on Wana Ridge was scheduled for 1000, immediately following which he was to send patrols forward to determine what remaining enemy resistance existed on the target. Having learned that the strike was delayed, at 1028 Lieutenant Colonel Gormley requested that the mission be cancelled and sent the patrols out after he had ordered a mortar barrage placed on the ridge.

The Company C patrols moved forward unopposed until they reached the western end of Wana Ridge. Here they received intense grenade and machine gun fire which was answered by their battalion 81mm mortars and supporting fire from the 5th Marines. Rushing forward when this fire had been lifted, the patrols carried and occupied the trouble-some objective.

Lieutenant Colonel Gormley then ordered the newly won position held and reinforced by troops he sent forward for this purpose. Once leading elements began to move out again, enemy troops lodged in burial vaults and rugged coral formations showered grenades down upon the advancing Marines. Unsuccessful in halting the advance, the enemy tried but failed to mount a counterattack at 1605. Although supporting arms of 1/7 blunted this attempt, enemy resistance to the Marine attack continued.

Nightfall forced the battalion commander to withdraw the troops spearheading the assault and move them to more secure positions on a plateau almost directly north of the ridge for night defense. Contact was then established on the right with 2/5 and on the left with 3/7. At 2400, 3/7 effected a passage of the lines to relieve the 1st Battalion, which then went into regimental reserve.

During the 16th, 15 tanks, two of them flamethrowers, had supported the attack of 1/7 from positions on Dakeshi Ridge, while a total of 30 tanks-including 4 flamethrowers — supported 2/5 by burning and blasting enemy strongpoints in Wana Draw. At 0900, the 2/5 armored support drew antitank, mortar, and artillery fire that disabled two tanks, and damaged two others, which withdrew after evacuating the crews of the stalled cripples. Two of the AT positions which had been spotted in the morning were destroyed that afternoon when the main battery of the USS Colorado was brought to bear on them. Generally, when a Marine tank was damaged and abandoned temporarily. efforts to retrieve it later were usually stymied by enemy fire. Disabled tanks remaining in the field overnight usually were either destroyed by enemy demolition teams or occupied by snipers, who converted them into armored pillboxes.

Before retiring at nightfall on 16 May, the 1st Tank Battalion had expended nearly 5,000 rounds of 75mm and 173,000 rounds of .30 caliber ammunition, and 600 gallons of napalm on targets on Dakeshi Ridge and in Wana Draw that day.²³ Following the two-day process of softening up provided by all supporting arms, the 5th Marines prepared to run the gantlet of Wana Draw on 17 May.

^{23 1}st TkBn Summary, 16May45.

"Under the continued pounding of one of the most concentrated assaults in Pacific Warfare," ²⁴ cracks appeared in the Shuri defenses on 17 May. On that day, 2/5 made the main regimental effort, sending tank-infantry teams to the mouth of Wana Draw, where they worked over the caves and pillboxes lining its sides. The 2/5 attack was made in conjunction with a 7th Marines effort to gain the pinnacle ridge forming the northern side of the draw.

When a terrific mortar and artillery barrage drove the 7th back at 1200, 2/5 assault troops—also under heavy fire—were forced back to their original positions, where they could protect the exposed flank of the 7th Marines battalion.

On the right of 2/5, Company E finally succeeded in penetrating the Japanese defenses. After having been driven back earlier in the day, the company established a platoon-sized strongpoint on its objective, the west nose of Hill 55. Because the low ground lying between this point and battalion front-lines were swept by heavy enemy fire, tanks were pressed into use for supply and evacuation purposes.

Having relieved 1/7 at 0600, 3/7 attacked towards Wana Ridge from Dakeshi Ridge with two companies in assault: Company I on the right, K on the left. A total of 12 gun and 2 flamethrower tanks supported Company K as it attempted to secure the low ridge crest northwest of Wana. Meanwhile, Company I gained and held a plateau that led to the western nose of the Wana Ridge line.

Extremely heavy resistance plagued Company K efforts to move forward, as the enemy concentrated his fire on the leading infantry elements. Attempting to lessen the effectiveness of the Marine tank-infantry tactics, the Japanese employed smoke grenades to blind the tanks and drastically restricted their supporting fires. Before the tanks could be isolated in the smoke and cut off from their infantry protection, and when the flanks of Company K became so threatened as to make them untenable, both tanks and infantry were withdrawn—the latter to Dakeshi to become 3/7 reserve. Late in the afternoon, the 3/7 commander ordered Company L forward to reinforce I for the night and to assist in the attack the next morning.

Following a period of intermittent shelling from enemy mortars and artillery during the night 17-18 May, 3/7 again attacked Wana Ridge. Supporting arms delivered intense fire on the forward slopes and crest of the ridge all morning; the attack itself began at noon. Reinforced by a platoon from L, Company I succeeded in getting troops on the ridge, but furious enemy grenade and mortar fire inflicted such heavy casualties on the assault force that Lieutenant Colonel Hurst was forced to withdraw them to positions held the previous night, where he could consolidate his lines. An abbreviated analysis by the division fairly well summarized that day's fighting: "gains were measured by yards won, lost, then won again." 25

^{24 1}st MarDiv SAR, pt VII, p. 5.

^{25 1}st MarDiv SAR, pt VII, p. 6.

Pinned down by heavy enemy fire on the reverse slope of its position on Hill 55, the isolated platoon from Company E, 2/5, could neither advance nor withdraw. Tanks again supplied ammunition and rations to the dug-in troops. Six mediums initially supported the earlymorning operations of 2/5 by firing into caves and emplacements in the terrain complex comprising the draw. This tank fire was coordinated with that coming from Shermans in the Wana Draw sector. In addition to this daylong tank firing, the artillery battalions expended over 7,000 rounds of 105mm and 75mm artillery ammunition on selected point targets.26

Under the cover of tank fire, at 1200 Company F sent one infantry platoon and an attached engineer platoon with flamethrowers and demolitions into the village of Wana to destroy enemy installations there. The party worked effectively until 1700, when it was recalled to Marine lines for the night because Wana Ridge, forming the northern side of the draw behind and overlooking the village, was still strongly infested by the enemy. Before leaving Wana, Marines destroyed numerous grenade dischargers, machine guns, and rifles found in the village and in the tombs on its outskirts.

The 1st Marine Division's bitter contest for possession of Wana Draw continued on 19 May along the same bloody lines it had run on the four previous days. Colonel Snedeker's regiment again made the major effort for the division, and the 5th Marines continued to punish the mouth of Wana Draw. As

before, attacking Marines were sorely beset by enemy fire, which answering artillery, tank, mortar, and regimental 105mm howitzer concentrations had failed to neutralize.

The 3d Battalion, 7th Marines, attacked that afternoon in a column of companies, Company I in the lead, followed by Companies L and K in that order. Resistance to the attack was immediate, although the vanguard managed to reach the nose of the coral ridge to its front under a blanket of mortar shells falling all about. Then, because 3/1 was to relieve 3/7 and it was too risky to effect a relief right on the ridge under the conditions then prevailing, the leading elements withdrew about 75 yards to the rear.

Earlier in the day, 1/7 and 2/7 had been relieved in position near Dakeshi by 1/1 and 2/1 respectively. With the relief of the 3d Battalion, the 7th Marines relinquished the responsibility for the capture of Wana Ridge to Colonel Mason's 1st Marines, and Colonel Snedeker's regiment went into division reserve. In the five-day struggle for Wana, the 7th Marines had lost a total of 44 men killed, 387 wounded, 91 nonbattle casualties, and 7 missing. Of this number, the 3d Battalion sustained 20 Marines killed and 140 wounded. In a supporting and diversionary role for the five-day period, the 5th Marines suffered 13 men killed and 82 wounded.

Despite the punishment they had received from the 5th Marines and its supporting tanks, the Japanese built new positions in Wana Draw daily, and reconstructed and recamouflaged by night old ones that Marine tank fire had exposed and damaged by day. As the

²⁶ 2/5 SAR, p. 13.

assault infantry plunged further into the draw, and as the draw itself narrowed, an increasing number of Japanese defensive positions conspired with the rugged terrain to make passage more difficult. Dominating the eastern end of Wana Ridge, on the northwestern outskirts of Shuri, was 110 Meter Hill,²⁷ commanding a view of the zones of both the 1st Marine and 77th Infantry Divisions. Defensive fire from this position thwarted the final reduction of Japanese positions in Wana Draw and eventual capture of the Shuri redoubt.

Tanks, M-7s (self-propelled 105mm howitzers), 37mm guns, and overhead machine gun fire supported the attacks which jumped off at 0815. The assault troops moved rapidly to the base of the objective, tanks and flamethrowers clearing the way, while enemy mortar and machine gun fire inflicted heavy casualties in the ranks of the onsurging Marines.

Initially, 3/1 moved to the southeast and up the northern slope of Wana Ridge, where it became involved in handgrenade duels with Japanese defenders. The Marines prevailed and managed to secure approximately 200 yards of this portion of the ridge. By 1538, 2/1 reported to regiment that it was on top of the objective and in contact with 3/1, and had secured all of the rest of the northern slope of the ridge with the exception of the summit of 110 Meter Hill. A considerable gap between the flanks of 2/1 and the 305th Infantry on the Ma-

rine left was covered by interlocking bands of machine gun fire and mortar barrages set up by both units. Confronted by intense enemy fire from reverse slope positions, 2/1 riflemen were unable to take the hillcrest and dug in for the night, separated from the enemy by only a few yards of shell-pocked ground.

After it tied in with 2/1 for the night 19-20 May, Lieutenant Colonel Stephen V. Sabol's 3d Battalion moved out at 0845, and was again within grenade-throwing range of Wana Ridge defenders. Burning and blasting, tanks supported the assault by destroying enemy-held caves and fortified positions blocking the advance. When 3/1 had gained the northern slope of the ridge and could not budge the Japanese troops in reverse-slope defenses, Colonel Mason decided to burn them out by rolling split barrels of napalm down the hill into Japanese emplacements in Wana Draw, and then setting them afire by exploding white phosphorous (WP) grenades on top of the inflammable jellied mixture.

Working parties began manhandling drums of napalm up the hill at 1140, and had managed to position only three of them by 1500. At 1630, these were split open, sent careening down the hill, and set aflame by the WP grenades. An enemy entrenchment about 50 yards down the incline halted the drums; in the end, the Japanese sustained little damage and few injuries from this hastily contrived field expedient. The proximity of the combatants that night led to considerable mortar, hand grenade, and sniper fire, as well as the usually lively and abusive exchange of curses, insults, and threats of violence

²⁷ Variously named 100 Meter Hill, Knob Hill, and Conical Hill by combat troops who viewed it from different points on the ground, the designation found in the 2/1 SAR will be used hereafter.

that often took place whenever the protagonists were within shouting distance of each other.

On the division right, 2/5 jumped off in attack on 20 May at 0900, supported by artillery and M-7 fire and spearheaded by tanks. The battalion objective was the area running roughly from Hill 55 southwest to the Naha-Shuri road. A continuous artillery barrage was laid on Shuri Ridge, the western extension of the commanding height on which Shuri Castle had been built, as assault units quickly worked their way towards the objective. At 0930, lead elements were engaged in close-in fighting with enemy forces in dug-in positions bordering the road. Under constant and heavy enemy fire, engineer mine-clearing personnel preceded the tanks to make the road safe for the passage of the mediums. Working just in front of the advancing troops, the Shermans flushed a number of enemy soldiers from their hidden positions and then cut them down with machine gun fire. Close engineertank-infantry teamwork permitted the Marines to secure the objective by noon.

Heavy small arms and mortar fire poured into the advance 2/5 position, which Company E held all afternoon. The sources of this fire were emplacements located on Shuri Ridge. Continued artillery and pointblank tank fire, and two rocket barrages, finally silenced the enemy weapons. By 2000, Company E had established contact all along the line and dug in for the night. Except for the usual enemy mortar and artillery harassment, there was little activity on the front. Just before dawn, 1/5 relieved the 2d Battalion in place; 2/5 then went into regimental reserve.

Once in position, 1/5 was ordered to aggressively towards Ridge and on the high ground east of Half Moon Hill. It maintained a sufficient force in the vicinity of Wana Ridge and Hill 55, at the same time, to assist the 1st Marines attack. Tankinfantry teams again reconnoitered the area south of the division line against a hail of machine gun and mortar fire. In addition to providing the tanks protection from Japanese tank-destroyer and suicide units. Marine ground troops directed the tank fire on targets of opportunity. Tank commanders in vehicles that were sometimes forward of foot troops often called down artillery fire on point targets at extremely close ranges. In spite of fierce resistance that became most frenzied as Marines closed in on Shuri, the 5th Marines positions on Hill 55 were advanced slightly in order to the division more favorable jumping off points for a concerted effort against General Ushijima's headquarters.

At dawn on 21 May, 2/1 moved out against heavy opposition to secure the summit of 110 Meter Hill and the rest of Wana Ridge. Although some small gains were made, the objectives could not be reached. Tank support, which heretofore had been so effective, was limited because of the irregular and steep nature of the ground. Though armor could provide overhead fire, the vehicles were unable to take reverse slope positions under fire because a deep cleft at the head of the draw prevented the Shermans from getting behind the enemy. Reconnaissance reports indicated that as the draw approaced Wana, it walls rose to sheer heights of from 200 to 300 feet. Lining

the wall faces were numerous, well-defended caves that were unapproachable to all but the suicidally inclined. It was readily apparent that no assault up the draw would be successful unless preceded by an intense naval gunfire, air, and artillery preparation. Included also in the reports was the fact that the steep terrain forward of Wana did not favor tank operations.

On the left of 2/1, Company G mopped up opposition in the small village on the northern outskirts of Shuri. Resisting the attempts of the company to turn the flank of 110 Meter Hill were elements of the 22d Independent Infantry Battalion, the sole remaining first-line infantry reserve of the Thirty-second Army—thrown into the breach to hold the area around the hill.²⁸ Advancing down the draw were two companies abreast, E and F, whose attack was initially supported by the massed fires of battalion mortars and then by all other supporting arms.

Darkening skies and intermittent rain squalls obscured the battle scene to friendly and enemy observers alike. Although it was apparent that 2/1 was right in the middle of a preregistered impact area, judging from the accuracy of enemy mortar and artillery fire, the battalion held its forward positions despite mounting casualties. A gap existing between 2/1 and the 77th Division was covered by fire, and Company F linked with Company C of 1/1, which had been temporarily attached to the 3d Battalion for night defense.

Under its new commander, Lieutenant Colonel Richard F. Ross, Jr., 29 3/1 attempted to clear out reverse slope positions on Wana Ridge in a concerted tank-infantry effort. According to the plan, Company L and the tanks—each to be accompanied by one fire team—would attack up Wana Draw. Supporting this assault from the crest of the ridge would be the other two infantry companies in the battalion, prepared to attack straight across the ridge on order. Their objectives were Hill 55 and the ridge line to the east.

Company C, 1/1, was ordered to take over the 3d Battalion positions, when Lieutenant Colonel Ross' men jumped off in the assault. At about 1415, Company L began the slow advance against bitter opposition. Almost immediately, several of the escorting tanks were knocked out by mines and AT guns. Company K moved across the draw to Hill 55 at 1500, followed by I, which was pinned down almost immediately by extremely heavy mortar and machine gun fire and unable to advance beyond the middle of the draw. By 1800, Company K was on Hill 55 and tied in with 1/5, but could not push further east towards Shuri.

Because the rampaging enemy fire prevented Companies I and L from reaching the ridgeline and advancing up Wana Draw, they were withdrawn to that morning's line of departure positions. Company C of 1/1 was placed

 $^{^{28}\,1}st$ MarDiv G-2 PeriodicRpt No. 50, dtd 21May45.

²⁰ Lieutenant Colonel Sabol was relieved on 21 May, when he was transferred to the 7th Marines to become regimental operations officer.

under the operational control of 3/1 for the night and occupied the positions held by Company I on 20 May. Here, it tied in with Company L on the right and on the left with Company F, 2/1.

The miserable weather prevailing all day on 21 May worsened at midnight when the drizzle became a deluge and visibility was severely limited. Taking advantage of these conditions favoring an attacking force, an estimated 200 Japanese scrambled up Wana Ridge to strike all along the Company C line. In the midst of a fierce hand grenade battle, the enemy managed to overrun a few positions. These were recaptured at dawn, when the Marines regrouped, reoccupied the high ground, and restored their lines. In the daylight, approximately 180 enemy dead were counted in front of Marine positions.30

Torrential rains beginning the night of 21-22 May continued on for many days thereafter. This downpour almost halted the tortuous 1st Division drive towards Shuri. Seriously limited before by terrain factors and a determined stand by the enemy in the Wana area, tank support became nonexistent when the zone of the 5th Marines, the only ground locally which favored armored tactics, became a sea of mud. Under these conditions aiding the Japanese defense, the 1st Division was faced with the alternatives of moving ahead against all odds or continuing the existing stalemate. To make either choice was difficult, for both presented a bloody prospect.

THE ARMY'S FIGHT 31

For IIIAC, the period 15–21 May was marked by the struggles of its divisions to capture two key strongpoints—Wana Draw and Sugar Loaf Hill. During this same seven days, XXIV Corps units fought a series of difficult battles to gain the strongly defended hills and ridges blocking the approaches to Shuri and Yonabaru. (See Map IV, Map Section.) These barriers, incongruously named Chocolate Drop, Flat Top, Hogback, Love, Dick, Oboe, and Sugar, gained fleeting fame when they became the scenes of bitter and prolonged contests. But, when XXIV Corps units had turned the eastern flank of Shuri defenses and anticipated imminent success, the Army attack-like that of the Marines-became bogged down and was brought to a standstill when the rains came.

On 15 May, the 77th Division continued its grinding advance in the middle of the Tenth Army line against the hard core of Thirty-second Army defenses at Shuri; 96th Division troops, in coordination with their own assault against Dick Hill, supported the 77th Division attack on Flat Top Hill. Fighting on the left of the 96th, the 383d Infantry found it difficult and dangerous to move from Conical Hill because of overwhelming fire coming from a hill complex southwest of their location. In addition, the 89th Regiment tenaciously held formidable and well-organized defenses on the reverse slope of Conical.

³⁰ 1st MarDiv G-2 PeriodicRpt No. 52, dtd 23May45.

³¹ Unless otherwise noted, the material contained in this section is derived from: Tenth Army AR; XXIV Corps AR; 77th InfDiv OpRpt, Okinawa; 96th InfDiv AR.

and prevented the soldiers from advancing farther south.³²

On 16 May, 2/383 attacked down the southeast slope of the hill, but murderous enemy crossfire again prevented the soldiers from making any significant gains. A supporting platoon of tanks, however, ran the gantlet of fire sweeping the coastal flat and advanced 1,000 yards to enter the northwestern outskirts of Yonabaru, where the Shermans lashed the ruins of the town with 75mm and machine gun fire. Heavy Japanese fire covering the southern slopes of Conical prevented the infantry from exploiting the rapid armor penetration, however. After having exhausted their ammunition supply, the tanks withdrew to the line of departure.

On the division right flank, the 382d Infantry attempted to expand its hold on Dick Hill. In a violent bayonet and grenade fight, American troops captured some 100 yards of enemy terrain, but heavy machine gun fire from Oboe Hill—500 yards due south of Dick—so completely covered the exposed route of advance, the soldiers were unable to move any farther.

Fire from many of the same enemy positions which had held back 96th Division forces, also effectively prevented the 307th Infantry from successfully pushing the 77th Division attack on Flat Top and Chocolate Drop Hills. Both frontal and flanking movements, spearheaded by tanks, were held up by extremely accurate and vicious Japanese machine gun fire and mortar barrages.

Somewhat more successful on the 16th was the 305th Infantry, which threw the

full weight of all of its supporting arms behind the attack of the 3d Battalion. Flamethrower tanks and medium tanks mounting 105mm howitzers slowly edged along the ridges leading to Shuri's high ground. Barring the way in this broken terrain were Okinawan burial vaults which the Japanese had occupied, fortified, and formed into a system of mutually supporting pillboxes. At the end of a ferocious day-long slugging match, this armored vanguard had penetrated 200 yards of enemy territory to bring the 77th Division to within 500 yards of the northernmost outskirts of Shuri.

A very successful predawn attack by the 77th Division on 17 May surprised the Japanese, forcing them to relinquish ground. Substantial gains were made and commanding terrain captured, including Chocolate Drop Hill and other nearby hills. Advancing abreast of each other, 3/305 and 2/307 dug in at the end of the day only a few hundred yards away from Shuri and Ishimmi. Although outflanked by 3/307. Flat Top defenders sent down a heavy volume of machine gun and mortar fire on the soldiers as they attempted to move across exposed country south of the hill. Troops following the assault elements spent daylight hours mopping up, sealing caves and burial vaults, and neutralizing those enemy strongpoints bypassed in the early-morning surprise maneuver.

Practically wiped out that day was the enemy 22d Regiment, which had defended Chocolate Drop, and whose remnants were still holding the reverse slopes of Flap Top and Dick Hills. Reinforcing these positions was the 1st

³² Okinawa Operations Record, "Record of the 24th Division," p. 177.

Battalion of the 32d Regiment. On 17 May, this regiment was ordered by the 24th Division commander, Lieutenant General Tatsumi Amamiya, to take over the ground formerly held by the 22d Regiment, and to set in a Shuri defense line that would run from Ishimmi to Dick and Oboe Hills. Taking advantage of the natural, fortress-like properties of the region which they were to defend, the depleted 32d Regiment and survivors of the 22d were disposed in depth to contain potential American penetrations.33 Few reserves were available to the defenders should the Americans break through.

On 17 May, the 96th Division ordered the 382d Infantry to attack and capture the hill mass south of Dick Hill and centering about Oboe. The failure of this effort indicated that the ground here needed to be softened up further before the infantry could advance. In the sector of Conical Hill held by the 383d, steady pressure from reverse slope defenders forced the division to commit into the line a third regiment—the 381st Infantry-to maintain the positions already held by the 96th. At this time, 3/381 assumed control of the left portion of the 2/383 sector on the eastern slope of the hill, and brought up its supporting weapons in preparation for a attack.

While the remainder of 96th Division assault battalions held their lines and tank-infantry, demolition, and flame-thrower teams mopped up in their immediate fronts, 3/381 made the division main effort. Operating to the west of the coastal road, medium tanks supported

the attack by placing direct fire on machine gun positions on Hogback Ridge, a terrain feature running south from Conical Hill. Hogback's defenders disregarded the tank fire to place heavy machine gun and mortar barrages against the battalion attacking up finger ridges sloping down to the ocean. Although this heavy resistance limited the advance to only 400 yards, the division commander believed he could successfully attack through Yonabaru to outflank Shuri.

Both frontline divisions of XXIV Corps progressed on 18 May. Units of the 77th penetrated deeper into the heart of Shuri defenses by driving 150 yards farther south along the Ginowan-Shuri highway and advancing up to 300 yards towards Ishimmi. On 19 May, the 77th Division began a systematic elimination of Japanese firing positions in 110 Meter Hill, Ishimmi Ridge, and the reverse slopes of Flat Top and Dick Hills. All of these positions provided the enemy with good observation and clear fields of fire, commanding terrain over which the American division was advancing. Every weapon in the 77th arsenal capable of doing so was assigned to place destructive fire on the enemy emplacements. While these missions were being fired, the infantry fought off a series of counterattacks growing in size and fury as darkness fell. The enemy was finally turned back at dawn on 20 May when all available artillery was called down on them.

In the 96th Division zone on the 19th, the left regiment again made the main effort while the center and right regiments destroyed cave positions and gun emplacements in the broken ground be-

³³ *Ibid.*, pp. 179-181, Map 5.

tween Conical and Dick Hills. Hogback Ridge and Sugar Hill, which rose sharply at the southern tip of this ridge to overlook Yonabaru, were bombarded by two platoons of medium tanks, six platoons of LVT(A)s, artillery, and organic infantry supporting weapons. The attack following this preparation failed, however, in the face of overwhelming enemy fire. Destruction of enemy positions spotted the day before did serve, however, to weaken further the faltering 89th Regiment defense.

Returning to Hogback Ridge on 20 May, the attacking infantry made a grinding, steady advance down the eastern slopes of the ridge and finally reached Sugar Hill. Other 96th Division units also registered some significant gains that day; 383d Infantry assault battalions fought to within 300 yards of Love Hill, destroying those strongpoints that had blocked their progress for a week. The 382d Infantry finally reduced all enemy defenses on the southern and eastern slopes of Dick Hill, while it supported a successful 77th Division attack on Flat Top at the same time.

On gaining Flat Top Hill, the 307th Infantry was then ready to continue the attack south to Ishimmi Ridge and then on to Shuri. Coordinating its attack with the 1st Marines on its right, the 305th advanced down the valley highway 100–150 yards or to within 200 yards of the outskirts of Shuri. As a result of these gains, the 77th Division commander planned another predawn surprise attack, only this time on a coordinated division-wide level across the front.

Assault troops of the 307th Infantry jumped off at 0415 on 21 May in the zone of the 305th, advancing 200 yards

without opposition. (See Map VIII, Map Section.) An hour later, leading elements had entered the northern suburbs of Shuri and were fighting their way up the eastern slopes of 110 Meter Hill. The 306th Infantry, which relieved the 305th later that morning, sent its 2d Battalion to the right of the line where visual contact was made with the 1st Marines. By nightfall, having spent most of the day mopping up bypassed positions, the 306th set up a night defense on a line running from the forward slopes of Ishimmi Ridge, through the outskirts of Shuri, to 110 Meter Hill.

The assault battalions of the 307th Infantry, the other 77th Division frontline regiment, jumped off at 0300 to take the regimental objective, a triangularly shaped mass consisting of three hills located in open ground about 350 yards south of Flat Top. The lead elements reached the objective at dawn, but following units were unable to exploit the successful maneuver when they were discovered by the enemy and pinned down by his frontal and flanking fire. Any further move forward was prohibited by this continuous and accurate fire, and the battalion was forced to dig in at nightfall on the ground then held.

Overall, the most important advances on 21 May in the XXIV Corps zone were made by 96th Division units. As 1/383 moved out against moderate opposition to take Oboe Hill, 2/383 paced the advance by attacking over exposed terrain to its southeast to take a hill approximately 400 yards from Shuri. At 1130, when enemy elements were noticed pulling out of their positions in front of the attacking infantry, the Japanese were fired upon as they retreated to-

wards higher ground. Despite this withdrawal of the enemy, American forces were prevented from advancing any further during the day by isolated enemy counterattacks along the regimental lines.

On Love Hill, enemy defenders who had successfully refused to yield ground during the past week again steadfastly maintained their positions on the 21st. They called down heavy and accurate artillery concentrations on American tank-infantry teams reaching the base of the hill and forced them to turn back.

The western slopes of Hogback Ridge were secured by 2/383 as the 3d Battalion, 381st Infantry, fought its way up the eastern slopes to the top of Sugar Hill. Every yard acquired during the day came because of the individual soldier's efforts in the face of fanatic enemy determination to hold. Nevertheless, advance elements of 3/381 were in position about 200 yards from the Naha-Yonabaru highway by nightfall. As a result of this hard-won success, a 700-yardlong corridor down the east coast of Okinawa was secured, giving promise that the final reduction of the Shuri redoubt might be launched from this quarter.

To strengthen the attack on Shuri, which General Hodge believed could be outflanked when he viewed the progress of the 96th Division, he alerted the 7th Infantry Division and ordered it to move to assembly areas immediately north of Conical Hill on 20 May. Two days later, the division was committed in the line and attacked to take the high ground south of Yonabaru.

Intermittent rain beginning on 21 May increased steadily to become

soaking torrents before the assault infantry of the 7th Division was in jump-off positions. In no time at all, "the road to Yonabaru from the north—the only supply road from established bases in the 7th Division zone... became impassable to wheeled vehicles and within two or three days disappeared entirely and had to be abandoned." ³⁴ Like the Tenth Army divisions on the west coast, those on the east were effectively stymied by the mud and the rain, which now seemed to be allied with General Ushijima and his *Thirty-second Army*.

FIGHTING THE WEATHER 35

The Naha-Yonabaru valley served as a funnel through which American forces could pass to outflank Shuri. A major obstacle blocking the entrance to this route is the Ozato Hills, a rugged and complex terrain mass paralleling Nakagusuku Wan and lying between Yonabaru and the Chinen Peninsula. Since strong blocking positions were needed in the Ozato Hills to safeguard the left flank and rear of the force assigned to assault Shuri, the 184th Infantry of the 7th Division was ordered to take Yonabaru on 22 May and secure the high ground overlooking the village.

In a surprise attack at 0200, 2/184 spearheaded a silently moving assault force which passed through Yonabaru

³⁴ XXIV Corps AR, p. 31.

³⁵ Unless otherwise indicated, the material in this section is derived from: Tenth Army AR; IIIAC AR; XXIV Corps AR; 1st MarDiv SAR; 6th MarDiv SAR, Ph III; 7th InfDiv AR; 77th InfDiv OpRpt, Okinawa; 96th InfDiv AR; 1st Mar SAR; 4th Mar SAR, Ph III; 5th Mar SAR; 22d Mar SAR, Ph III; 29th Mar SAR, Ph III.

quickly, and was on the crest of its objective—a hill south of the village —by daylight. When the enemy arose at dawn and emerged from cave shelters to man gun and infantry positions, he met sudden death under American fire. The *Thirty-second Army* was completely taken aback, for an American night attack was totally unexpected in this sector, much less an attack unsupported by armor.³⁶ When the commander of the 184th saw that his initial effort was successful, he committed a second battalion and drove forward to secure other key points in the zone. By the end of the day, the regiment had advanced 1,400 yards and gained most of its objectives, even though rain and mud drastically hampered all phases of the operation.

While the 7th Division scored for the Tenth Army on the east coast, IIIAC units pushed forward on the west. In the 6th Marine Division zone, the 4th Marines attacked to gain the northern bank of the Asato Gawa. (See Map 15.) The 1st and 3d Battalions advanced as 2/4 maintained positions on Half Moon Hill and kept contact with the 1st Marine Division. Assault troops seized the objective by 1230, when patrols crossed the shallow portion of the Asato and moved 200 yards into the outskirts of Naha before drawing any enemy fire.³⁷ Front-

line Marines dug in reverse slope positions along the northern bank of the river under the sporadic fire of heavy caliber artillery weapons and mortars. At 6th Division headquarters, plans were drawn for a river crossing on 23 May.

Although the flank divisions of the Tenth Army were making encouraging progress, the three divisions in the center of the line found success to be an elusive thing during the week of 22 May. A fanatic Japanese defense compounded the difficulties arising because of the steady rain. Supply, evacuation, and reinforcement were all but forestalled by the sea of mud, which caused the troops to wallow rather than maneuver. Under these conditions, infantry units could only probe and patrol ahead in their immediate zones.

The rain continued for nine days, and ranged from light, scattered showers to driving deluges. In the end, the entire southern front became a morass that bogged down both men and machines. Footing was treacherous in the mud swamps appearing in valley floors, and all slopes—from the gentlest to the most precipitous—were completely untrafficable. Because TAF planes had been grounded and could not fly airdrop missions, all supplies had to be manhandled to the front. Tired, wornout foot troops from both frontline and reserve units were pressed into action and formed into carrying parties.

Despite the unrelenting round-theclock efforts of engineers to keep the road net between forward supply dumps

³⁶ Yahara Interrogation.

³⁷ By this time, "Naha was no longer tenable by the Japanese as it had been thoroughly flattened by prior bombardment and its flat terrain offered no cover from our fire from the high ground north of Naha. However, the Japanese held the hills south of the narrow harbor of [the city] and to have put any great number of troops in Naha would have invited severe casualties. Therefore, until such time as the hill mass south of the harbor . . . was

captured, Naha itself [was] a no-man's land in which only patrols operated." Smith, Personal Narrative, p. 105.

and the frontlines in operating condition, continued use by trucks and amtracs finally caused the roads to be closed, but only after the mud itself had bemired and stalled the vehicles. As a result, division commanders found it impossible to build up and maintain reserve stocks of the supplies needed to support a full-scale assault. With the movement of American forces all but stopped, the entire front became stalemated.

During the advance to the south, responsible Tenth Army agencies had reconnoitered both the east and west coasts of Okinawa behind the American lines in an attempt to find suitable landing and unloading sites. When discovered and found secure from enemy fire, they were developed and LSTs and other landing vessels were pressed into use to bring supplies down the coasts from the main beaches and dumps in the north.38 The two divisions deriving the major benefits from use of the overwater supply routes were the 6th Marine and 7th Infantry Divisions anchored on the open coasts. Behind the 1st Marine and 77th and 96th Infantry Divisions, in the center of the Tenth Army line, was a mired road net which prevented any resupply effort by vehicles coming both from the north and laterally from the coasts.

A sanguine outlook for continued advances by the Tenth Army flanking divisions was dispelled when they ran into resistance of the same type and intensity offered to the center units. A combination of this increased resistance and the appalling weather forestalled the poten-

tial envelopment and isolation of the main forces of the enemy, and forced the two coastal divisions into the same sort of deadlock the rest of the Tenth Army was experiencing.

Attacking to the west on 23 May, the 7th Division immediately ran into heavy resistance in the hills just north of the Yonabaru-Naha road. Both division assault regiments met increasingly stiff opposition during the day, because: "The Japanese realized that this advance along the Yonabaru-Naha road threatened to cut off the Shuri defenders. . . ." ³⁹ Even in the midst of the American attacks, the enemy attempted to infiltrate and counterattack.

At the same time that the 184th Infantry moved into the Ozato Hills and towards the mouth of the valley leading to Shuri, the 32d Infantry struck out to the west and southwest through Yonabaru to isolate the forces protecting the Thirty-second Army redoubt. spearheading the regimental drive were slowed and unable to advance in the face of the considerable machine gun and mortar fire coming from positions in the low hills east of Yonawa. Here, a mile southwest of Yonabaru, the regiment was forced to halt and dig in a line for the night because tanks, urgently needed to sustain the drive, had become immobilized by the mud.

On the west coast, despite the continuing rain during the night of 22-23 May, 6th Division patrols crossed and recrossed the Asato almost at will to feel out the enemy. (See Map 15.) Scouts from the 6th Reconnaissance Company patrolled the south bank of

³⁸ Blakelock ltr 1965.

³⁹ Smith, Personal Narrative, p. 111.

the upper reaches of the river, and reported back at 0718 that the stream was fordable at low tide, resistance was light, and no occupied positions had been found.⁴⁰

Because the patrol reports of this and other units indicated "that it might be feasible to attempt a crossing of the Asato without tank support," ⁴¹ early that morning General Shepherd ordered the 4th Marines to increase the number of reconnaissance patrols south of the river, and to be ready to cross it if enemy resistance proved light.

Between dawn and 1000 on the 23d, Marine lines received long-range machine gun and rifle fire from high ground near Machisi, but the patrols met no determined resistance at the river bank. General Shepherd decided to force a crossing here with two assault battalions of the 4th wading through ankle-deep water to the other side. At 1130, a firm bridgehead was established against only light resistance; 1/4 was dug in and prepared to continue the attack on the right, 3/4, on the left.

The regimental objective was a low ridge, running east to west, about 500 yards south of the river in the vicinity of Machisi. The attacking Marines approaching this point began to meet sharply increased opposition. Previous suspicions concerning the nature of the defenses here were confirmed when the infantry neared the height. In addition to reverse-slope mortar emplacements, the face of the height was studded with many Okinawan tombs that had been fortified. Darkness halted the attack 100

yards short of the objective, where the troops were ordered to organize and defend the high ground they held.

Although the Asato could be waded at the time of the assault crossing.42 strong, steady rain had turned it into a chest-high raging torrent by the next day. Supply and evacuation, difficult enough over the muddy terrain, now became almost impossible. At least 12 men were required to carry a stretcher case safely across the river to the rear.43 Supplies were sent forward under the same conditions; men stood in the water hour after hour under intense artillery and mortar fire, forming a human chain in a successful attempt to supply the advance companies.44 By midnight, the 6th Engineer Battalion had constructed two footbridges and was to have begun building a Bailey bridge, but heavy enemy fire during the afternoon prevented the engineers from bringing the components of the bridge forward.

General Geiger shifted the boundary between the two IIIAC divisions slightly to the right (west) to concentrate the corps attack on the right flank. At the same time, 2/4 could both contract its overexpanded lines and better protect the left flank and rear of the regimental bridgehead. As a result of this change, 3/5 relieved 2/4 at 1400, and the latter moved laterally to its right to ease the tension on the strained lines of 1/4.

No forward progress was marked in the center of the Tenth Army line on 23 May by the assault regiments of the 1st

^{40 6}th MarDiv G-3 Jnl, Ph III, 23May45.

^{41 6}th MarDiv SAR, Ph III, p. 12.

^{42 6}th MarDiv G-3 Jnl, Ph III, 23May45.

^{43 3/4} SAR, Ph III, p. 4.

⁴⁴ Ibid.

Marine and 77th and 96th Infantry Divisions. Activity in the immediate front of each division was limited to patrol action.

Assessing the threat to Shuri by the American advances down both coasts, General Ushijima, his commanders, and his staff believed that the Thirty-second Army was "still able to halt the collapse of all positions by holding positions in depth to the line of Shichina and Kokuba" even though Marines "had broken into the city of Naha." 45 This evaluation was tempered somewhat by the realization that Thirty-second Army troops would "be unable to maintain their Shuri front" 46 if the American spearhead in the Naha-Yonabaru valley was not blunted. To stem the tide of the XXIV Corps attack against his positions north and east of Shuri, General Ushijima threw every available man into a defense line that began on the southwest slopes of Conical Hill, ran through Yonawa, and was anchored at the road junction in the village of Chan.

When the 7th Division attempted to expand its hold on the valley and the high ground to the south, the soldiers received ample proof of the presence of enemy reinforcements. Following indetermined Japanese creased and stands, which reach a climax in a series of counterattacks on the night of 24-25 May, the 7th Division ground to a halt, unable to push any further west. In sharp contrast to the stubborn and immediate reaction aroused by these efforts to gain the road net east of Shuri,

a few American patrols progressed slightly towards the Chinen Peninsula against only sporadic interference.

A break in the weather on 24 May was too short-lived to enable the Tenth Army to build up supply reserves, repair roads, or to attack in any great force. The enemy, however, took advantage of the brief respite to counterattack the 7th Infantry Division. In support of this ground action was *Kikusui* No. 7 and the airborne attack against Yontan airfield on 24–25 May.

Although their participation in the air defense of Okinawa was often more glaringly spectacular than destructive, on the night of 24 May, Marine and Army antiaircraft artillery battalions guarding Yontan and Kadena airfields scored heavily against Kamikaze raiders over the island. Marines manning 1st Provisional Antiaircraft Artillery Group guns were credited with destroying five planes, damaging six, downing one probable, and assisting in the destruction of another plane during this action.⁴⁷

In the entire month of May, Marine AAA gunners destroyed 8 planes, damaged 15, scored 5 probables, and had 1 assist.⁴⁸ For the same period, the 53d AAA Brigade was alerted to 53 air raids in which 88 planes were tracked by its radar, gun directors, and guns. The May score of the brigade overall was 24 planes destroyed, 15 damaged (all by Marine AAA units), and 5 probables.⁴⁹

⁴⁵Okinawa Operations Record, p. 111.

⁴⁰ Ibid.

^{47 53}d AA Brig AAR, pp. 40-43.

⁴⁸ Ibid., pp. 39-43.

⁴⁹ Ibid., p. 34.

The clear weather permitting the flurry of enemy air activity held for a brief time only. The rains came again. Gravely concerned over the effects the weather was having on his division supply system, General Shepherd believed it necessary to establish firm vehicular and foot crossings over the now-rampaging Asato if 6th Division assault battalions were to be provided with adequate rations, ammunition, and medical supplies. In addition to replenishing Marine forces at the bridgehead, a well-stocked supply reserve would be required to support a continued attack to the south.

At the same time that the 4th Marines sent probing patrols south to the vicinity of Machisi on the 24th, the regimental objective was bombarded by a heavy artillery concentration and an air strike—one of the first to be flown in clearing skies that day in support of ground forces. The 6th Engineer Battalion bridge builders who had labored throughout the night to erect some sort of crossing over the Asato. 50 began putting together a Bailey bridge at dawn. Working all morning and part of the afternoon under enemy artillery and mortar shelling, the Marine engineers finished the bridge at 1400 and opened it for traffic 45 minutes later.⁵¹ A pile bridge, to be utilized as a tank bypass, was completed at 1840. Informing the division commander that the passage was open, the commanding officer of the engineer battalion matter-of-factly added: "... tanks should cross as soon as possible as arty [artillery] is falling in area.⁵²

To intensify 4th Marines efforts south of the river, 3/22 moved into the line on the division left, relieving 2/4 at 1000 on the 24th. Once in position, Lieutenant Colonel Clair W. Shisler's battalion tied in with 3/5 and 1/4. At this time, the 2d Battalion moved across the river "to relieve the battered 3/4 on the right" of the 4th Marines line.53 The 3d Battalion became regimental reserve and moved to an assembly area in the rear where it held muster; none of its companies had over 90 men.⁵⁴ Major Walker's 6th Reconnaissance Company, which had been attached to the 4th Marines on 23 May as regimental reserve, reverted to division control when the 1st Battalion, 29th Marines, was ordered to an assembly area just south of the Asato. In order to beef up Colonel Shapley's reserve for the continuation of the drive south, 1/29 was attached to the 4th in place of the scouts.

With the rain beating down once again, the 4th Marines attacked on 25 May to capture that part of the regimental objective near Machisi not taken on the 23d. Although severely restricted by the deep mud and limited visibility, assault infantry seized the greater part of the north-south ridgeline lying west of the village. At 1030, the 4th overcame determined Japanese defenders en-

^{50 &}quot;An attempt . . . made during the night to install a makeshift bridge built on LVTs . . . was unsuccessful due to the large number of enemy mines encountered along the river bank. During the effort two LVTs were seriously damaged." 6th MarDiv SAR, Ph III, p. 12.

⁵¹ 6th MarDiv G-3 Jnl, Ph III, 24May45.

⁵² Ibid.

^{53 4}th Mar SAR, Ph III, p. 5.

⁵⁴ Ibid.

trenched on the reverse slope and occupied the objective. Once the captors had reorganized their forces and consolidated the newly won positions, they prepared to carry on further. The attack now progressed slowly as assault troops forged ahead against a storm of frontal and flanking fires.

When the regiment halted for the day at 1630, the battalions established firm contact along the line and dug in night defenses. During the preinvasion rehearsal phase, 6th Division training had emphasized village and street fighting. This training was first put into practical use on the 25th when attacking troops entered the eastern outskirts of Naha and came under fire from Japanese-defended houses. The heavy fire from these as well as from the many burial vaults along the ridges in this area inflicted numerous casualties in the Marine units.

Effectively dividing this section of Naha into two separate zones of action was a canal connecting the Asato River and the estuary of the Kokuba. The waterway was 20 yards wide, had a thick mud bottom, and stone banks 3 to 5 feet high.

As the 4th Marines fought in the eastern portion of Naha, the 6th Reconnaissance Company crossed the Asato to enter the once-urban, now-razed, area of Naha west of the canal. Major Walker's men quickly cleared a sector of snipers and a few disorganized troops, and set up defenses for the night. At 1900, the engineers completed construction of a footbridge across the mouth of the Asato. The bridge was anchored on the southern bank behind

the defense perimeter of the scouts, and on the northern bank in front of 2/22, which manned the lines of the 22d Marines. Company G of the battalion was assigned as a clutch unit to relieve or support the reconnaissance company upon order.

Although the reconnaissance company had experienced a relatively quiet night. the two assault battalions of the 4th Marines spent the hours of darkness in fighting off counterattacks. At 2000, 1/4 reported that the enemy was forming up approximately 200-250 yards in front of its positions and had begun smoking Marine lines. A Japanese mortar barrage preceded the counterattack. which was broken up almost immediately under a mixed artillery and mortar shelling that continued on for another two hours without letup. Later, at midnight, when Company E, 2/4, was hit by a counterattack, it was immediately reinforced by a platoon from 1/29. After a two-hour-long hand grenade duel, in which the Marines suffered only light casualties, the enemy was successfully repelled.

Across most of the rest of the Tenth Army front on the 25th, high water and mud limited activity to patrol actions. The 7th Infantry Division, however, which had forced the enemy from commanding terrain features and inserted an opening wedge into the southeastern defenses of Shuri on 24 May, continued its vigorous drive on the 25th. Additional key positions were secured against ever-stiffening resistance and under conditions of terrain and weather that favored the enemy. Limiting the 7th Division attack was the problem of get-

ting supplies forward, after its only supply route to the front sank in a sea of mud under the ravages of continuous use.

In the 96th Division zone, troops holding positions south and west of Conical Hill were all but isolated from rear area facilities of the division. Suffering serious losses under a rash of small counterattacks and continual attempts by the enemy to infiltrate, the depleted infantry companies holding the line were forced to utilize all available manpower from battalion and regimental service and support units. The frontline units put these soldiers into the line as riflemen or assigned them to the tremendously wearing task of hand-carrying supplies forward over the muddy ground. Descriptive of these agonized efforts is a comment made by one of the 96th's officers, who said: "Those on the forward slopes slid down. Those on the reverse slopes slid back. Otherwise, no change." 55

A happy change in these gloomy reports of a bogged-down campaign—and possibly a favorable portent for the future—occurred on 26 May, when it appeared as though the enemy was pulling out of Shuri. Observers at the 1st and 5th Marines regimental observation posts (OPs) reported that there was a good deal of enemy movement south, and thus prompted the 1st Marine Divi-

sion G-2 to request air observation of the suspected area at 1200.56

Despite hazardous flying conditions in rain and poor visibility, which in themselves would limit the value and amount of information gained, a spotter plane was catapulted from the *New York* almost immediately after receipt of the G-2 request. Upon arrival over the target area, the airborne observer confirmed the presence of a large number of Japanese troops and vehicles clogging the roads leading south from Shuri.

Within 13 minutes after this sighting, the USS *New Orleans* had fired the first salvo in a continued devastating barrage that was brought to bear on the withdrawing enemy by artillery, mortars, the main and secondary batteries of gunfire support ships, and the machine guns and bombs of Marine aircraft that had risen from rain-sodden fields to harry the enemy from above.⁵⁷ Commenting on the part played by gunfire support ships at this point, the naval gunfire officer in the IIIAC staff recalled:

close in. The New York was some distance from the beach but the New Orleans was close in. The New Orleans heard the report of the New York's plane and asked the spotter for coordinates. She positioned herself and began adjustment by full salvos of main battery.... Other firing ships and support craft with H&I [Harassing and Interdiction] missions or otherwise in the area, noticed the increased activity, sent up planes, and got into the act. Ships without planes asked to be cut in with ships that did have them and often a plane

⁵⁵ Quoted in Orlando R. Davidson, et. al., The Deadeyes: The Story of the 96th Infantry Division (Washington: Infantry Journal Press, 1947), p. 159, hereafter Davidson, et. al., 96th Inf Div Hist.

⁵⁶ IIIAC G-2 PeriodicRpt No. 56, dtd 27May45.

⁵⁷ CTF 31 AR, pt III, p. 27.

spotter was firing two or more ships at the same time. 58

Enemy hopes for a successful with-drawal under the inclement weather conditions were shattered by the massed fires which caught and blasted some 3,000–4,000 Japanese troops with their tanks, vehicles, and artillery pieces in the open. The pilots of observation planes zoomed through the overcast to treetop height and lower to count and report back an estimated 500 enemy killed.⁵⁹

The continuing stubborn reluctance on the part of some Japanese to give way to the Americans seemed to belie the fact that General Ushijima's forces were indeed withdrawing. The Tenth Army found that only local attacks and patrols could be accomplished in the rain against enemy resistance. Even limited forward movement towards the heart of Shuri aroused heavy and immediate response, and indicated that Japanese inner defenses were holding firm. Light resistance was found only along the coasts; in the IIIAC zone on the right, where the 6th Reconnaissance Company levelled and deserted Naha, and in the east, where patrols of the 184th Infantry approached Chinen Peninsula.

Following the discovery of the enemy withdrawal and the initial bombardments placed on his movements, artillery batteries and gunfire support ships fired continuous harassing and interdiction missions on all routes, road junctions, and crossroads in the area leading south from Shuri. To keep the enemy disorganized and unable to make a stand, and to exploit the implications inherent in the Japanese withdrawal, General Buckner sent the following message to his two corps commanders on 27 May:

Indications point to possible enemy retirement to new defensive position with possible counteroffensive against our forces threatening his flank. Initiate without delay strong and unrelenting pressure to ascertain probable intentions and keep him off balance. Enemy must not repeat not be permitted to establish himself securely on new position with only nominal interference. 60

Continued rains and their subsequent effect on the terrain precluded a full-scale attack all along the front. Therefore, the Tenth Army settled for aggressive patrol action against the remaining Japanese strongpoints facing its lines. Apparently contradicting what influence the previous day's withdrawal

⁵⁸ LtCol William M. Gilliam ltr to CMC, dtd 16Mar55. During this and other incidents in the Okinawa campaign, gunfire support from all arms was superb. "It was not uncommon for a battleship, tanks, artillery, and aircraft to be supporting the efforts of a platoon of infantry during the reduction of the Shuri position." *Ibid.*

⁵⁰ Commending TAF and the LFASCUs for their day's work, General del Valle sent a message reading "Congratulations and thanks for prompt response this afternoon when Nips were caught on road with kimonos down." 2d MAW WarD, May 45.

⁶⁰ Tenth Army AR, chap 7, sec III, pp. 24-25. "During the period of May 22d to 30th when the southern front was engulfed in mud, General Buckner chafed at the slow progress being made" and constantly urged his corps commanders to greater speed. "He was under considerable pressure to make faster progress, as the Navy was sustaining heavy casualties by being forced to remain in the vicinity of Okinawa," exposed to the damaging Kamikaze raids. Smith, Personal Narrative, p. 123.



AERIAL VIEW of Shuri on 28 April before it was bombed. (USAF 83751)



SHURI, one month later. (USAF 83752)

should have had on the tactical situation, patrol reports reading "Does not appear that resistance has lessened," or "No indication of Japanese withdrawal," implied that Shuri would not yet, if ever, fall easily.⁶¹

Assault units of the 7th Infantry Division, driving west from Yonabaru, ran into 62d Division elements hastily committed by General Ushijima to shore up his threatened right flank. On the far left flank of the Tenth Army, advance patrols of the 184th Infantry reached Inasomi, approximately two miles southwest of Yonabaru, without meeting any organized resistance. To contain the overall threat this potentially deep penetration posed to Japanese defenses in the south, the Thirty-second Army moved additional troops of the 62d Division down from Shuri. 62

On the opposite flank of Tenth Army, early on the 27th, Company G, 2/22, moved across the Asato, passed through reconnaissance company lines. pressed well into Naha against only slight resistance. At the same time, patrols from the 4th Marines moved 200-300 yards ahead of regimental lines to take advantage of the apparent enemy weakness here. Lieutenant Woodhouse was ordered at 0915 to move the rest of his battalion across the river. and nearly two hours later 2/22 was directed to attack and seize the high ground approximately 100 yards north of the Kokuba estuary. The 4th Marines received the same order to seize the rest of Naha. Colonel Shapley attacked with 1/4 on the left, 2/4 on the right; 3/4

filled in on the left flank between 3/22 and 1/4.

Following a pre-attack nine-battalion artillery preparation, 6th Division forces advanced abreast at 1230 against light opposition, reached the objective at approximately 1700, and dug in for night defense at 1900, when regimental lines were tied in all around. 63 Actually, occupation of the objective in force amounted to the same thing that had been accomplished by patrols that morning. Badly in need of rest after a 10-day tour in the lines, the 4th Marines was alerted that it would be relieved by the 29th Marines; the changeover scheduled to begin at 0630 the next morning.

Another important change in the ICE-BERG command structure occurring in May took place on the 27th, when the Fifth Fleet once again became the Third Fleet and Admiral Halsey took over the responsibility supporting for ICEBERG campaign from Admiral Spruance. As in February, when the latter had taken over from Halsey, the ships and men of the fleet remained the same, only the numerical designations of the task groupings changed (i.e., TF 58 became TF 38, etc.). At the same time that this command change was effected. General Buckner directly responsible for CinCPOA for the defense and development of captured positions in the Ryukyus.64

^{61 1}st MarDiv G-3 Jnl, 27May45.

⁶² Okinawa Operations Report, pp. 116-119.

⁶³ At 1630, Major Walker's company was attached to 2/22 for the night; at 2000, 1/29 reverted to parent control.

⁶⁴ ComFifthFlt AR, 1Apr-27May45, Ryukyus Operation, dtd 21Jun45, pt III, p. 7; see also section entitled "The Task Defined" in chap 2, supra.

Large-scale movements were still impracticable on 28 May because of the mud, although: "The morning . . . was clear with no rain." 65 Despite the limited trafficability of both roads and terrain, local commanders hewed to the concept of General Buckner's directive of the previous day and maintained constant and continuous pressure on enemy forces. In the XXIV Corps zone, the 184th Infantry deepened the 7th Division salient in the Ozato Hills by moving to within 1,000 yards of Shinzato, a village located where Chinen Peninsula joined the mainland.

Less satisfactory progress was registered for the units driving west, as 62d Division blocking forces held up other 7th Division troops. Strongly held positions southwest of Conical Hill Division frustrated 96th attempts altogether, and the 77th Division made little or no headway against a determined defense of Shuri heights. At the end of the day, XXIV Corps gains were negligible and inconclusive. Despite reports of increased troop withdrawals, the enemy's obstinate reluctance to yield indicated that General Ushijima either had established a strong rearguard to protect the withdrawal or that he was in fact not abandoning Shuri.

In the IIIAC sector, Marines were no more successful in prosecuting their portion of the war and had no easier time of it than had the Army units. In its attack on 110 Meter Hill, 2/1 was covered by the fires of 3/1 and 3/306. Once 2/1 had gained its objective, 3/1 was to advance down Wana Draw. The 2d Battalion gained the hilltop twice,

only to be thrown back by mortar barrages coming from reverse slope emplacements and vicious machine gun fire raking positions on the crest from three directions. Lieutenant Colonel James C. Magee, Jr., believed that, even if his battalion succeeded in carrying the hill, "it could not possibly hold it against a strong counterattack." 66 Heavy casualties had depleted the size of the battalion to a point where its total effective strength was 277 men; no rifle company could muster more than a total of 99 Marines. 67

At first glance, it would appear as though reinforcement of the battalion at this time might possibly have tipped the scales of victory in favor of the Marines and enabled them to capture 110 Meter Hill. Replacements were available: the 1st Marine Division had received a total of 53 officers and 1,255 enlisted men in the three-day period of 27-29 May, when the 57th, 59th, and 63d Replacement Drafts arrived at Okinawa.68 The division was precluded by IIIAC orders, however, from inserting these fresh troops into the line during a battle situation, the course of which depended upon close teamwork by experienced veterans. Only after several days of indoctrination and training in reserve areas could the men be sent forward. Infantry replacements were at a premium in any case because of the heavy losses sustained by the rifle regiments. This condition existed even though over 350 emergency replace-

^{65 2/1} SAR, p. 11.

⁶⁶ Ibid.

⁶⁷ Ibid. The authorized T/O strength of a Marine rifle company at this time was 7 officers and 235 enlisted Marines.

^{68 1}st MarDiv SAR, Pers Anx, p. 7.

ments had been assigned from division special and service troops to the infantry regiments in mid-May and the regular "flow of Marine replacements was beyond expectations. . . ." ⁶⁹ Nonetheless, despite this constant infusion of new Marines, at no time during the drive to the south were 1st Division infantry regiments able to exceed more than 85 percent of effective T/O strength. ⁷⁰

To the commanders of undermanned companies and battalions in this period of the campaign, immediate reinforcement was not only desirable—it was of paramount importance. From the point of view of senior commanders, such as the regimental commander of the 1st Marines:

... the existence of a replacement pool which could not, at the moment, be used for combat proved to be extremely valuable. At the end of May, when the rainy period had rendered the roads and the countryside impassable to anything on wheels or tracks, the supply of forward troops became most critical. Something like 500 replacements, if any recollection is correct, were available to the 1st Marines; these men were formed into man-pack trains, under the direction of the executive officer. Their exhausting struggles, heavily laden, through mud which even an unburdened man found difficult to negotiate were the solution to the supply problem at this time, though with no margin to spare.71

Even though 2/1 and other assault units could not be reinforced, supply support from non-committed elements permitted them to concentrate on the immediate problem of fighting the enemy. Late on the 28th, after being withdrawn

to that morning's jump-off position, organic crew-served weapons of 2/1 worked over the reverse slopes of 110 Meter Hill as the battalion lines were themselves raked by the continual fire of Japanese flat-trajectory cannon. With unabated fury and determined fanaticism, the enemy stood his ground and even sought to infiltrate 2/1 lines after dark when many Japanese soldiers were killed.

Also on 28 May, patrols from 3/1 penetrated some 300 yards into Wana Draw under intense machine gun and rifle fire. At 1600, Colonel Mason ordered the battalion to clear all Japanese troops from the draw, but the battalion commander's request that the attack be delayed until the following morning instead, in order that he might organize and concentrate his forces for the drive, was approved.

The 1st Division concluded that: "The beginning of the end for Shuri came on the 28th." 72 Although rear-guard action continued unrelentingly in the high ground north of the city in the 77th Division zone, the 5th Marines attacked at 0730, captured the village of Asato. and 1/5 patrolled 300 yards beyond that without appreciable opposition. During the same day, the 306th Infantry managed to mop up the area approximately 150 yards in front of its lines. On the corps boundary, 3/306 sent strong patrols forward, coordinating their movements with those of 2/1. By dark, 1/307—to the left of the 306th—attacked the high ground east of Shuri against determined opposition. Despite the fact that it was bitterly opposed and repulsed by heavy mortar fire initially, the bat-

⁶⁹ Ibid., p. 8.

⁷⁰ Ibid.

[&]quot;Col Arthur T. Mason ltr to CMC, dtd 10Mar47.

^{72 1}st MarDiv SAR, p. 7.

talion inched forward under the cover of smoke and managed to dig in for the night.⁷³

While the 1st and 77th Divisions were moving slowly forward, the 29th Marines began relieving the 4th in position. Enemy shelling during the relief added to the more-than 1,100 casualties already sustained by Colonel Shapley's regiment. Beginning at daylight, 3/29 relieved 1/4 and 3/4, the elements on the left of the 4th Marines line, 1/29 moved into the western portion of Naha relieving 2/4, and 2/29—in regimental reserve—moved to an assembly area near Colonel Whaling's CP. Upon its relief, the 4th Marines marched and motored to beach areas near Machinato airfield, where it became 6th Division reserve.

Continuing to advance after passage of the 2/4 lines, 1/29 moved abreast of and then paced the attack of the 22d Marines. The direction of the battalion attack changed to the southwest when Company C pivoted on Company Aon the right boundary—and gained 250 yards through the rubble of Naha. Heavy small arms fire and a scattered mortar and artillery shelling followed the Marines, who finally set in a night defense along a line 800 yards from the Kokuba. Here visual contact was established with the 22d Marines across the canal on the right, and with 3/29 on the left flank.74

The 22d Marines had moved out on the 28th before dawn. At that time, 1/22 passed through the lines of the 2d Battalion to take up the assault in the direction of the banks of the Kokuba estuary, west of the canal running through Naha. Moving rapidly against only slight resistance, its flanks and rear protected by 2/22, the battalion captured its objective by 0845.

General Shepherd then assigned the task of defending western Naha to his reconnaissance company in order to release the 22d Marines for further offensive action to the east against Japanese positions in the Kokuba hills. Major Walker was first notified of the scouts' new assignment at 1030, when he received the following message from the division G-3, Lieutenant Colonel Victor H. Krulak:

Reposing great confidence in your integrity and political ability you are hereby named acting mayor of Naha. The appointment effective 281600 carries all pay and emoluments accruing to office. To be collected from Imperial Treasury.⁷⁵

Shortly after midday, the 6th Engineer Battalion was ordered to reconnoiter all bridge crossings over the canal. Also, it was to install a jeep crossing and at least two foot bridges over the canal prior to 0400 on the 29th to facilitate the 22d Marines attack east of the Kokuba. The engineers worked in the dark in front of Marine lines under a constant downpour of rain and shells, as they manhandled the bridge construction material up to the various bridging sites. The task was completed at 0420. At 0430, elements of 1/22 were across the canal and organized on the

⁷³ 77th InfDiv OpRpt, Okinawa, p. 61.

⁷⁴ 1/29 SAR, Ph III, p. 3. Lieutenant Colonel Samuel S. Yeaton relieved the temporary battalion commander, Major Robert P. Neuffer, who then became battalion executive officer.

⁷⁵ 6th MarDiv G-3 Jnl, Ph III, 28May45. The new "Naha City Command" was reinforced by 1 officer and 40 Marines from the 6th Motor Transport Battalion. *Ibid*.

eastern shore. This was the division's third opposed river crossing in 20 days.⁷⁶

The attack began a half hour later and the Marines made some immediate progress against scattered machine gun and rifle fire. Supporting the assault was 2/22, while the 3d Battalion followed in reserve. At 0845, 1/22 made contact with 1/29 and the two infantry battalions pushed on abreast of each other. spearhead elements proached the hills north of Kokuba, increased resistance indicated that the enemy was positioned there in strength. Because of the hard fighting and numerous casualties experienced by 1/22, at 1500 2/22 was alerted to relieve it, when the situation permitted, on the ground then held. Since the 1st Battalion was heavily engaged at the time, its commander advised against the relief being effected then. Instead, Companies E and G were committed into the line at 1800 to reinforce the night defenses of the regiment.

Until darkness fell the 6th Division assault regiments continued the attack in an effort to reduce the strong enemy position encountered earlier that afternoon. Aggravating the situation was the fact that the routes of approach to these Japanese emplacements were across open ground that afforded the attacking Marines little or no cover from the fire of well-dug-in machine guns and mortars. The position itself was centered on a small group of hills on which were located several radio towers that had been demolished in air raids when the rest of Naha was razed earlier. Rain and

mud precluded the use of vital armor support. It still remained an infantryman's war.

On the same day, 29 May, the 29th Marines attacked to the south and then cut east in order to come abreast of the 22d Marines: the 29th's objective was the high ground immediately northwest of Shichina. Like the 22d Marines approach route, that of the 29th was over low and open ground, causing the regimental commander to comment that the terrain was "about as suitable to fighting as a billiard table." 77 The 1st Battalion maintained a slow, steady pace against moderate resistance, and dug in at dark slightly to the left rear of 3/22, on the regimental boundary. The 3d Battalion of the 29th paced the advance of 1/29, but 3/5 on the left had advanced so rapidly during the day that 3/29 was forced to bring its lines forward some 600 yards at the end of the day to maintain firm contact with the 5th Marines.

Tuesday, 29 May 1945, is a significant date in the history of the Okinawa campaign, for it was on this day elements of the 1st Marine Division captured Shuri Castle. This ancient redoubt, once the seat of the rulers of Okinawa, had served as General Ushijima's center for controlling the defense of the island.


The 5th Marines attack began at 0730; 1/5 on the left, 3/5 on the right. The 3d Battalion jumped off with Company L in assault. Enemy machine gun, mortar, and small arms fire was placed on the attacking Marines but was unable to prevent them from advancing a total of 600 yards at day's end. Follow-

^{76 6}th MarDiv SAR, Ph III, pt III, p. 14.

⁷⁷ 6th MarDiv G-3 Jnl, Ph III, 29May45.



CORKSCREW: Marine assault team attacks a Japanese cave after a satchel charge has exploded. (USMC 120272)



BLOWTORCH: A flame tank burns out Japanese positions in hillside tombs during the drive for Naha. (USMC 122153)

ing Company L, Companies I and K moved out later in the morning in an attempt to strengthen and protect the left of the battalion line, but enemy mortars positioned west of Shuri fired a furious barrage that seriously limited forward movement. Despite the efforts to destroy them by bazooka fire, the mortars remained active and held the companies back. The battalion night defense set up at dusk showed 3/5 lines cutting back sharply from the left of Company L's exposed position to tie in with 1/5 at Shuri Ridge.

The 1st Battalion moved rapidly over muddy terrain against little opposition and immediately occupied Shuri's ridge crest in close proximity to the castle. From this position, at approximately 0930, Lieutenant Colonel Charles W. Shelburne, the battalion commander, requested permission to send one of his assault companies to storm the apparently lightly manned fortification. Despite the fact that the castle itself was within the zone of the 77th Infantry Division, General del Valle granted the request when it was forwarded to him for approval. He believed that the capture of this enemy strongpoint would favorably effect and shorten the campaign; this opportunity, therefore, had to be seized at once. Shortly after the island was secured, General del Valle offered the opinion that "at that time the position of the 77th Division was such that it would have taken several hard days' fighting through enemy resistance," 78 if he had waited for the tactical situation to unfold normally.

Bowling over the few Japanese that were in their way, Marines from Company A, 1/5, drove east along the ridge and right into the castle itself, securing it at 1015. The 77th Division had programmed an air strike and a heavy artillery bombardment on the bastion for 29 May and had received warning of the attack of the 5th Marines only a minutes before short it was mounted. Fortunately for the Marines, General Bruce and his staff worked frantically to contact all supporting arms and were just "barely able to avert called strikes in time." 79

The air and artillery preparation of Shuri by the 77th Division resulted from General Bruce's decision on the 28th to attack the next day, weather permitting. The 1st Marine Division had given him no indication that it planned to enter the zone of the 77th, for: "Had timely notice been given and the move been properly coordinated," the Army commander believed "the 77 Div could have rendered adequate support to the Marines. . . ." 80

Overshadowing this near tragedy was the fact that Company A success resulted from the close teamwork of Tenth Army support and assault troops who had not permitted the enemy to relax for an instant. Without this unrelenting pressure, the breakthrough would not have been possible.

To profit from the 1/5 gain, General del Valle quickly revised his attack plan and sent 3/1 through the lines of the

⁷⁸ MajGen Pedro A. del Valle, "Old Glory on Shuri," *Marine Corps Gazette*, v. 29, no. 8 (Aug45), p. 17.

⁷⁹ Myers, 77th InfDiv History, p. 357; "However, arrangements had been made to see that our own artillery did not come down on these troops." Smith, Personal Narrative, p. 114.

^{80 77}th InfDiv OpRpt, Okinawa, p. 62,

5th Marines to relieve 1/5. At 1400, the relief had been effected and 1/5 continued the attack south. The commander of 3/1 immediately set up his battalion in perimeter defense around the battered walls of the castle. Augmenting this defense were two companies from 1/1 which fought their way into assigned positions that faced north, and tied in with the lines of 3/1.

Upon the 5th Marines sweep into Shuri, the 1st Marines was ordered to follow the attack closely: 3/1 was to relieve 1/5, and 1/1, tailing 3/1 around Hill 55, was to attack east into the yetunoccupied sector north of Shuri. Moving out in a column of companies, the battalion crossed the line of departure in front of Hill 55 where the leading element came under intensive fire from a heavy machine gun hidden in a deep and rugged cut a few hundred yards south of bypassed Wana Draw. Unable to either silence the weapon or attack through its curtain of fire, the battalion axis of advance was angled to the right and the troops eventually made contact with 3/1 south of Shuri. While 1/1 and 3/1 hit Shuri from the west, the 2d Battalion was ordered to hold Wana Ridge, from which it was to provide fire support to regimental assault elements. To augment and increase this effort, "all battalion headquarters personnel, cooks, wiremen, and stretcher bearers were sent forward to help man the lines." 81

At no time after the capture of Shuri Castle was there any indication that the Japanese defenders of the hills north of the city were either being worn down or concerned with the Americans positioned in their rear. Reports from Tenth Army units all along the line gave proof that Japanese resistance remained undiminished. Only in a goodly portion of Chinen Peninsula, scouted by 7th Division troops during the day, was there little or no opposition.

Offsetting the relatively unhindered advance down the coasts by Tenth Army flanking divisions, a vividly contrasting picture was presented by the massive struggle down the center of the island. Despite the efforts of General Buckner's forces to execute a mass double envelopment successfully and encircle the bulk of General Ushijima's troops at Shuri, all signs pointed up the fact that the Japanese rear guard had accomplished its mission well; the greatest portion of the units defending Shuri had indeed escaped to the south.

^{81 2/1} SAR, p. 12.

Breakout to the South

JAPANESE WITHDRAWAL 1

Threatened by an American frontal encroachment upon their Shuri defenses and an envelopment of their flanks by the Tenth Army divisions driving down the east and west coasts of Okinawa. the Japanese were forced to reevaluate thoroughly the battle plans adopted in March. On the night of 22 May, General Ushijima convened at his headquarters a conference of his principal commanders and staff officers. The major and only item on the agenda of this momentous meeting was a discussion of how best to prevent—or at least to postpone—the disaster engulfing the Thirtysecond Army.

Contingency plans calling for a massive defense centering about Shuri had been included in final battle preparations completed before 1 April 1945. All Japanese units located elsewhere on Okinawa and still able to fight would withdraw on order for a last-ditch stand in the vicinity of the *Thirty-second Army* headquarters. Tactical conditions at the time of this conference indicated that, to hold Shuri, approximately 50,000 Japanese soldiers would have to be compressed into a final defense sector less than a mile in diameter. These close quarters would not permit an effec-

¹ Unless otherwise noted, the material in this section is derived from: Okinawa Operations Record; Yahara Interrogation: Shimada Interrogation.

tive defense, but would, in fact, make the defenders "easy prey" ² for the massive American fires which would undoubtedly seek them out from all directions. Although many Japanese longrange artillery pieces were still in firing condition, the constricted space factors around Shuri prevented their proper emplacement and subsequently efficient employment.

In a discussion of the alternatives to remaining at Shuri, Ushijima's staff considered two other defensive areas-Chinen Peninsula, and the Kiyamu Peninsula at the southern tip of Okinawa. (See Map 2.) The hills, cliffs, and lack of roads on Chinen presented a group of formidable natural defenses, especially against tank-infantry tactics. Militating against a choice of this area were the lack of sufficient caves and prepared positions to hold the entire Thirty-second Army and the inadequacy of ammunition supplies that had been stockpiled there. Another disadvantage ruling out Chinen was the poor road net. which would equally hamper the Japanese and the Americans. Finally, in face of these considerations and the route that would have to be taken to peninsula, Thirty-second units would find it difficult to reconcentrate and reorganize speedily at the same time that they would undoubtedly be waging a hard fight during disengagement and withdrawal. The weight

² Okinawa Operations Record, p. 111.

of the evidence against Chinen ruled it out quickly.

It appeared to the Thirty-second Army staff that Kivamu Peninsula was the best area in which to develop a solid defense for prolonging the battle. This area, dominated by the Yaeju Dake-Yuza Dake ³ Escarpment, contained a sufficient number of natural and manmade caves in which to store supplies and protect troops against American bombardments. The terrain on the peninsula had been defensively organized earlier by the 24th Division, which also had cached a large store of ammunition and weapons there before it was ordered north into the Shuri defenses. As opposed to the poor road net into Chinen, all roads south led directly to the proposed new positions and would permit the army to make a rapid mass movement. On the other hand, Tenth Army tanks also could move south quickly over these roads, but only to the outpost defenses of the sector. American tanks would be denied passage beyond this point by the sheer cliffs, steep hills, and deep ridges of the region. In this broken terrain, the infantry would be on its own.

Not all of the senior Japanese leaders approved the planned withdrawal. One dissenter was General Fujioka, commander of the 62d Division. His objection was based on a compassion for the thousands of severely wounded men who could not be taken south. General Fujioka felt most strongly about this point because it was his division that had originally been assigned to defend Shuri, and it was his officers and men

who had taken the brunt of American attacks on the city. He contended, therefore, that their desire to fight to the last in their present positions should be fulfilled.

Supporting the anticipated withdrawal was General Suzuki, commander of the 44th Independent Mixed Brigade, who tempered his approval with the stipulation that the army move into the Chinen Peninsula positions that his forces had previously developed. Fully supporting the move to Kiyamu were Generals Amamiya and Wada, commanders of the 24th Division and 5th Artillery Command, respectively. General Amamiya reinforced his argument with information that his 24th Transportation Regiment had been able both to salvage and to preserve enough trucks to transfer the army ammunition reserve in five nights' time if weather conditions permitted.

Not long after weighing all of these arguments, General Ushijima ordered the move to Kiyamu. The first transportation to head south left Shuri at midnight, 23 May, carrying wounded and a portion of the ammunition supply. The main body of the *Thirty-second Army* was scheduled to begin the trek southward on 29 May.

According to the army plan, the new defensive dispositions would be as follows (See Map 16.):

- 1. The 44th IMB was to move from positions on the westernmost flank of the Shuri front to take up defense positions on a line running from Hanagusuku on the east coast to Yaeju Dake.
- 2. The 24th Division would occupy the commanding heights of the Yaeju Dake-Yuza Dake escarpment, the ridges of

³ Dake means peak.

Mezado and Kunishi, and Nagusuku, on the west coast.

- 3. Elements of the above two units would establish and defend an outpost line—and the zone forward of it—which would run from Itoman through Yunagusuku to Gushichan.
- 4. The heavily depleted forces of the 62d Division would occupy defenses along the coast in the rear of the main battle line; at these positions the division could reorganize, and, at the same time, be prepared to reinforce threatened sections of the line.
- 5. The firing batteries of the 5th Artillery Command were to be emplaced within the confines of a triangularly shaped area formed by Kunishi, Makabe, and Medeera, in direct support of the defense line.
- 6. Admiral Ota's Okinawa Naval Base Force was assigned as reserve and would move on order to an assembly area in the center of the Kiyamu defense sector.
- 7. Each unit breaking contact with the Americans on the Shuri line was to leave a sufficiently strong force in position to keep the Americans occupied long enough to permit a successful withdrawal.

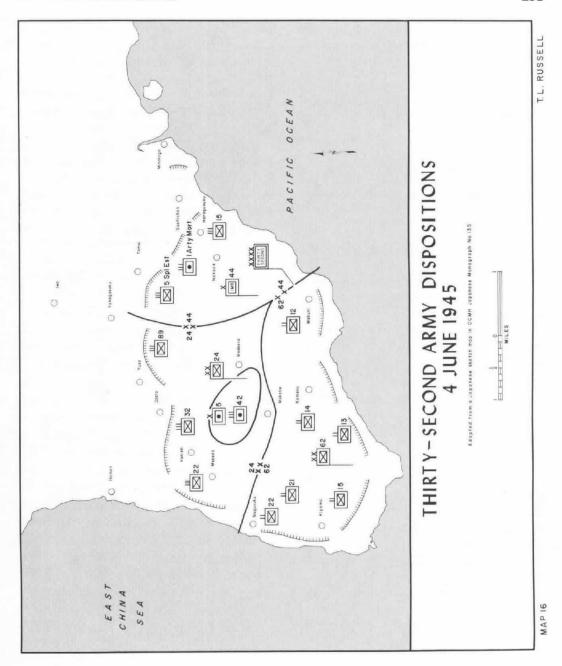
Posing a threat to this plan was the penetration of 7th Infantry Division elements through Yonabaru. To oppose them, remnants of the 62d Division were to disengage and pull out of the Shuri front on the night of 25 May, and then move through Tsukasan to counterattack the Tenth Army spearhead. Replacing the 62d in the line was the comparatively strong and rested 22d Independent Infantry Battalion, which had been in reserve during the fighting in April and May. The orders to General Fujioka were both explicit and simple: "... annihilate the enemy rushing from the Yonabaru area." 4 In addition, a secondary mission laid on, should the

primary fail, was to slow or stop the American advance for a period long enough to permit the main body of the *Thirty-second Army* to escape.

To give General Ushijima time to organize his new dispositions on Kiyamu, the force remaining on the Shuri front was to hold until 31 May. Behind it, withdrawing units would leave other rear guard elements to hold a strong defense line running along the Kokumba River to the hills north of Tsukasan and Chan until the night of 2 June. At that time, the line would then cut south through Karadera to the east coast. Approximately 2,000 yards further south, another temporary line—this one centered on Tomusu-would be established and held until the night of 4 June. Thirty-second Army staff planners believed that the time gained during holding actions along these lines would permit the organization and manning of the final outpost zone. Before beginning its own retreat south, the composite naval unit on Oroku Peninsula was to guard the western flank of the withdrawal route.

All available replacements were thrown in the disintegrating Shuri front on 23 May, when the onsurging Tenth Army forced the enemy to bolster his defenses. On 24 May, the first Japanese walking wounded began leaving caves that passed as hospitals. Many terminal cases, too seriously wounded to be moved, were either killed with a lethal injection of morphine, or-less mercifully—left behind to suffer a more lingering end without the relief-giving drug. Limited medical care of the because \mathbf{of} circumstances wounded rather than willful neglect appears to

⁴ Okinawa Operations Record, p. 116.



have been commonplace, judging from the following description of conditions:

At one time there were almost 90 men in the cave, lying on the ground in the mud in pitch darkness, except when a doctor or corpsman would come around with a light and ask them how they felt. Medical supplies were very low, so very little could be done to care for the wounded. Men died on all sides. Filth accumulated. In the heavy rains, water poured into the cave and the wounded almost drowned. The smell was so bad that they could hardly breathe.⁵

In accordance with the schedule of the withdrawal plan, on the night of 25 May some 3,000 men remaining in the 62d Division moved into positions blocking the drive of the 7th Infantry Division. The enemy expected that the continuing bad weather would aid their efforts in this sector considerably.

This expectation was valid, but only to the degree that the rain put greater obstacles in the way of the successful American drive than did the Japanese infantry. Reinforcing the 62d and coming under its command were the 7th Heavy Artillery and 23d Shipping Engineer Regiments, which left their defenses on Chinen Peninsula to occupy holding positions on the right of the division. Owing to the failure of the 62d Division to accomplish its mission, General Ushijima was convinced that it was necessary to evacuate Shuri while he still had the time. On 28 May, he ordered that the withdrawal was to begin on the following evening. The Naval

Base Force, misinterpreting the order, jumped the gun by withdrawing to Kiyamu ahead of time. Admiral Ota's force was intercepted and sent back to Oroku Peninsula to take up its assigned positions west of the Japanese escape route.

On the night of 29 May, the 24th Division moved out of the lines in orderly fashion, leaving one-third of the 32d Regiment and the 22d IIB as a covering force. While the division evaded the Tenth Army and headed south, the 44th IMB remained in blocking positions outside of Naha and the 62d Division was likewise defensively disposed near Chan and Karadera.

With the arrival of dawn on Wednesday, 30 May 1945, the greater portion of the Thirty-second Army had successfully postponed its final reckoning at the hands of the Tenth Army by withdrawing from Shuri and out of the grasp of General Buckner's flanking divisions. Having taken advantage of the heavy rains and the accompanying poor visibility, General Ushijima had "properly executed a deft withdrawal" 6 to establish new army headquarters outside of Mabuni, 11 miles south of Shuri, in a cave deep within Hill 89. By then, his covering forces were in position to slow down a Tenth Army pursuit and thereby give the Thirty-second Army a bit more time to organize the defense of Kiyamu Peninsula.

⁵ "Interrogation of Superior Pvt, 5th Co, 22d IIB, POW Interrogation Rpt No. 54," in 1st MarDiv G-2 PeriodicRpt No. 63, dtd 3Jun45.

⁶ "Matters for the Attention of Unit Commanders During the Change in the Direction of Advance, n. d.," Translation No. 85, in 1st MarDiv G-2 PeriodicRpt No. 64, dtd 6Jun45.

THE PURSUIT 7

American attempts to exploit the successful breakthrough at Shuri and maintain incessant pressure on the reeling Thirty-second Army were frustrated on 30 May by an electrical storm accompanied by torrential rains on an already-saturated landscape. Movement of all Tenth Army units was effectively halted by the mud. Amphibious craft and vehicles were employed on both coasts to give logistic support to the two corps and enabled the ground commanders to maintain at least minimum supply levels.

Out of a total of 916 missions of all sorts flown by VMTB-232 in May, 74 were supply air drops in support of frontline troops and advance patrols. In spite of the submarginal flying conditions and limited visibility on 30 May. the squadron flew 12 air drop missions to the 1st Marine Division. General del Valle expressed his appreciation to Major Feldmeier's pilots in a message which read in part: "Those pilots have guts!" 8 This congratulatory message could have been repeated just as well the next day, when the squadron's Avengers flew 37 missions over southern Okinawa to drop water, medical supplies, rations, and ammunition to the ground forces.9

The weather situation changed so abruptly at the end of the month that "For the first time no enemy planes were detected in the area for the 24hour period" ending at midnight, 30 May. 10 The heavy rain, however, did not completely stop ground activity on the 30th, for attacks were made all along the Tenth Army front. In the XXIV Corps zone, the 96th Division and the right flank regiment of the 7th Division—the 17th Infantry—attacked west and captured the high ground in the rear of the Shuri positions, one and a half miles west of Yonabaru. Other elements of the 7th Division passed through Shinzato and Sashiki against little opposition, and moved deeper into the Chinen Peninsula. The 77th Division ran into determined holding action by the 32d Regiment, but managed nevertheless to capture all of the high ground and key defensive positions occupied by the enemy immediately to the northeast and east of Shuri.11

In the 1st Marine Division zone, a grave situation confronting 3/1 on 30 May was rooted in events that had occurred the day before, when the battalion broke off contact with the enemy in Wana Draw and headed for Shuri Castle. At the time of the disengage-

Tunless otherwise indicated, the material in this section is derived from: Tenth Army AR; IIIAC AR; XXIV Corps AR; TAF AR; 1st MarDiv SAR; 6th MarDiv SAR, Ph III; 7th InfDiv AR; 77th InfDiv OpRpt, Okinawa; 96th InfDiv AR; 1st Mar SAR; 4th Mar SAR, Ph III; 5th Mar SAR; 7th Mar SAR; 22d Mar SAR, Ph III; 29th Mar SAR, Ph III.

⁸ VMTB-232 WarD, May 45.

⁹ Ibid.

¹⁰ CTF 31 AR, pt III, p. 41.

¹¹ Effective at 1200 on 31 May, the 77th Division was pinched out of the line when the direction of its attack and that of the 96th Division was oriented towards the corps boundary below Shuri. The 77th moved to an assembly area in the rear on the next day, and its 305th Infantry was taken out of division reserve to cover the right rear of the corps advance. The 7th Division was assigned the zone below the Naha-Yonabaru valley and including the Chinen Peninsula, also on the 30th.



AIR DELIVERY SECTION Marines and ship's crew of USS Sargent Bay load a TBM with supplies to be dropped to Tenth Army troops. (USN 80-G-338840)



VMTB-232 TBM drops supplies to troops near Shuri. (USMC 126402)

295

ment, all battalion assault companies badly needed food, water, and ammunition. An air drop scheduled at 1800 on the 29th at the castle was not made, with the result that the frontline troops were without food and water for 36 hours.¹² Commenting on this later, the battalion commander noted:

During this period the battalion was operating under the worst imaginable conditions, no food, water, little ammunition, the battalion CP 2500 yards to the rear of the lines, battalion dump 1000 yards to the rear of the CP and all transportation hopelessly mired with the results that no food of any type was available and the men had resorted to drinking water from shell-holes due to their extreme thirst.¹³

Early in the morning of the 30th, Lieutenant Colonel Ross was informed that an air drop was scheduled for 0600, and shortly thereafter he learned that a very low ceiling had grounded the planes. The battalion's Marines had now been without food and water for two days and a night. This situation and an inadequate ammunition supply forced the battalion commander to tell Colonel Mason that unless this logistics problem was solved, it would be most difficult for the battalion to undertake any extensive operations. Finally, at 1335 an air drop was made, but another one had to be scheduled since most of the first had fallen outside of the drop zone and in enemy territory. Enough of the supplies were recovered, however, to issue each man one-third of a K-Ration 14 and one canteen of water.

While attempting to locate the headquarters of the Thirty-second Army at Shuri Castle, representatives from the 1st Division G-2 Section had discovered numerous caves containing many enemy documents of intelligence value. Together with these intelligence people, General del Valle had sent the division colors to Lieutenant Colonel Ross with a request that they be raised over the castle. After locating the remnants of a Japanese flagpole, the battalion commander had it erected near the southern wall, raised the American flag, and then ordered all observers to evacuate the area rapidly because he expected the Japanese to use the flag as an aiming point and to fire an artillery concentration on the position almost immediately.

Continuing supply problems prevented the 1st Marines from making any concerted attack on 30 May until the 1st and 2d Battalions had received supply air drops. On the left of the 1st Marines, the 306th Infantry extended to the right, allowing Colonel Mason's left battalion, 2/1, to move its left company to the right, relieving Company C, 1/1. Patrols from 1/1 ventured into the ruins of northern Shuri, but were

weight, compact, wax-wrapped cardboard container measuring 7 inches by 3% inches by approximately 2 inches. This unit could be easily carried in either a haversack or field pack. For variety, there were three different types of units or components—breakfast, dinner, and supper—furnishing about 3,750 calories for the three meals. The ration contained such items as biscuits, enriched chocolate bars, chewing gum, cigarettes, a packet of one of several types of beverage powder, and the main course—a canned protein food consisting of one of the following: chopped ham and egg, pork and veal loaf, cheese, pork luncheon meat, or corned beef hash.

¹² 3/1 SAR, pp. 35-36.

¹³ Ibid., p. 36.

¹⁴ This emergency ration, officially described as "Ration, Field K," was packed in a light-

forced back by machine gun and 47mm AT fire from well-entrenched positions in a ravine southwest of Wana Draw. On the right of the division zone, the 5th Marines was also limited to local patrol action by its need to bring supplies forward over muddy routes.

On 30 May, in torrential rains, the 22d and 29th Marines pressed the 6th Division attack east to clear the north bank of the Kokuba. Heavy enemy resistance, built around a framework of mutually supporting machine guns emplaced in the mouths of Okinawan tombs. was made even more effective by the fact that the Marines had no armor support for the greater part of the day. Jump-off time was advanced one hour to 1000 to permit division interpreters and cooperative prisoners to broadcast surrender inducements over speakers to enemy holdouts in front of the 22d Marines. A barrage of small arms and mortar fire signified a negative response to this effort. After a 15-minute artillery, rocket, and naval gunfire preparation, the division attack began at 1010.

On the right of the division line, Lieutenant Colonel Woodhouse killed by sniper fire while in the van of 2/22 controlling its attack. The battalion executive officer, Major John G. Johnson, assumed command and maintained unit pressure against the caves and the improvised tomb-pillboxes thwarting the Marine advance. By nightfall, after a series of costly local attacks and mopping-up activities, the battalion possessed hill positions overlooking the Kokuba estuary and the trans-island rail line between Naha and Yonabaru.

The 3d Battalion passed through 1/22 and then jumped off abreast of 2/22, meeting the same heavy resistance along the way. Blocking the 3/22 path to the Kokuba was commanding terrain in which Knob Hill, Hill 27, and a number of radio towers were located. At approximately 1530, 3/22 secured this area, but only after the ground troops had fought a number of small arms and grenade-throwing duels while clearing the enemy out of an intricate system of tunnel-connected caves. Following the seizure of this high ground, Lieutenant Colonel Clair W. Shisler reorganized his 3d Battalion and continued the advance to the high ground north of and overlooking the Kokuba. As his troops dug in for the night, they were subjected to intense mortar and artillery fire.

Advancing alongside of 3/22, 1/29 made the main regimental effort. During the attack, a Marine threw a satchel charge or a grenade into one of the tombs along the advance route, setting off an estimated ton of explosives and causing approximately 25 casualties in Company C; B immediately passed maintain through to the attack.15 Although machine gun and small arms fire from the numerous caves and fortified tombs in the battalion zone slowed the progress of the attack, 1/29 was able to advance under the cover of fire support from 3/29. The latter also advanced slowly, meanwhile maintaining contact with the 5th Marines on its left. At the end of the day, both 6th Division assault regiments had gained 800 yards and were in firm possession of the key

^{15 6}th MarDiv G-3 Jnl, Ph III, 30May45.

high ground overlooking the Kokuba from the south.

During the night of 30-31 May, the volume of enemy artillery and mortar fire on Tenth Army positions was noticeably lighter in comparison to that which had fallen previously in the battle for Shuri. When assault troops surged towards troublesome Japanese pockets remaining about Shuri on the morning of the 31st, they were pleasantly surprised by the almost complete lack of opposition. Only sporadic sniper and machine gun fire broke the weird silence in an area that had just recently been filled with the din and crackle of battle. Adhering to the Thirty-second Army withdrawal plan, rearguard forces from the 44th IMB, 32d Regiment, and 22d IIB had pulled out of their positions during the night to occupy the second holding line north of Tsukasan.16 Another aspect of the completely reversed situation was the break in weather, which changed the seemingly unending period of rain and solid overcast into a day of sunshine and high scattered clouds.

American ground units moved into Shuri, later described as "a perfect final defensive position," ¹⁷ and found it to be nearly abandoned. Soldiers from XXIV Corps quickly advanced and occupied assigned objectives, and spent most of the time thereafter mopping up isolated pockets of resistance. Only on the extreme left of the 96th Division line, where attack elements encountered the Tsukasan line defenses, was the corps objective not taken. The encirclement and occupation of Shuri became a

reality at 1255 on the 31st, when patrols from 3/383 and 1/5 made contact south of the city. 18

In a coordinated sweep with the 77th Infantry Division, the 1st Marine Division cleared out the enemy-infested areas immediately surrounding Shuri. Mopping up of bothersome pockets in the northern outskirts of the city and in the stubborn Wana Draw was completed by noon. Later in the day, the 1st Marines was ordered into division reserve and given a primary mission of patrolling Shuri.

Despite supply and evacuation problems, the 5th Marines continued its southeasterly advance towards the hills just north of Shichima, overlooking the Naha-Yonabaru highway. The 3d Battalion made the main effort for the regiment, jumping off at 1445—15 minutes after it had received an air drop of water and ammunition. Upon reaching the hills, rifle and machine gun fire from Japanese blocking units forced the battalion—on the corps boundary—to dig in for the night. A gap existing between the 1st and 3d Battalions was plugged by Company F of 2/5.

The heretofore steady progress of Tenth Army flanking units was slowed on 31 May when enemy resistance to the 6th and 7th Divisions became stronger. General Shepherd's assault regiments jumped off at 0730 and rapidly moved forward for several hundred yards before encountering unyielding Japanese positions in the hill mass west of Shichima and Kokuba. These were occupied by Admiral Ota's ragtag naval troops and units of the 32d Regiment. The Marine advance was held up until

¹⁶ Okinawa Operations Record, p. 120.

¹⁷ 3/1 SAR, p. 38.

^{18 1/5} SAR, p. 9.

about 1300, when a coordinated assault was launched under the cover of long-range support fire furnished by a company of tanks situated as close to the line of departure as a minefield and a sea of mud would permit.

Although the division had some evidence that the enemy defense was crumbling here, the Marines had gained only 400 yards by nightfall and were still short of their objective. In night defense lines that were consolidated along a series of low hills immediately west of the objective, the assault battalions made preparations for a coordinated attack on 1 June. All through the night, artillery batteries fired concentrations on suspected Japanese gun positions in an attempt to destroy them.

On the left flank of the Tenth Army, the 7th Division continued its two-pronged attack. One assault force drove up the Naha-Yonabaru valley against a chain of well-defended hills to reach the corps boundary at Chan; the second sent strong combat and reconnaissance patrols into the hills and valleys guarding the neck of Chinen Peninsula. Little opposition was met there.

By the end of May, the Tenth Army had overcome the seemingly impregnable Shuri redoubt, only to run into newly organized defenses positioned along the Kokuba River and north of Tsukasan. Since the initial landings on L-Day, General Buckner's forces had killed an estimated 62,548 Japanese soldiers and captured 465 others in 61 days of bloody endeavor. The Tenth Army had seized all but eight square miles of the island, and that parcel was becoming a pocket of doom into which the remnants of General Ushijima's

army were being driven. The battle so far had cost the Americans 5,309 men dead, 23,909 wounded, and 346 missing in action.¹⁹

On 1 June, as though in anticipation of an imminent end to the fighting but in fact on the date stipulated in the ICE-BERG logistics plan, unloading operations off Hagushi changed from the assault to the garrison phase.20 This same day, the second consecutive clear one, the direction of the attack was reoriented in the XXIV Corps zone. In the 96th Division zone, the 381st and 383d Infantry Regiments relieved the 32d Infantry north of Chan on the line paralleling the corps boundary, where it turned east to end at a point 1,100 yards north of Karadera. A day later, General Griner's two regiments were to attack to the south; their objective, the hill complex approach to the Tomui-Aragusuku-Meka area. Guarding the right rear of the corps advance was 2/305, which had moved out to the boundary when the 77th and 96th Divisions had exchanged zones of responsibility.

With its 32d Infantry in reserve, the 7th Division attacked to the south in a much narrower zone than it had been assigned before. During the previous two days, combat patrols had thoroughly scouted and prepared the way, enabling the division to gain an average of 1,100 yards against steadily rising opposition. Facing the Americans were elements of the 7th Heavy Artillery and 23d Shipping Engineer Regiments, which slowly pulled back towards Itokazu during the day.

¹⁹ Tenth Army G-3 Rpt No. 67, dtd 1Jun45.

²⁰ CTF 31 AR, pt III, pp. 44-45.

Maintaining constant pressure, both IIIAC assault divisions made substantial gains on 1 June in a coordinated attack, which resulted in the capture of all the high ground commanding the cross-island highway running through the Kokuba River valley. The 1st Division attack was made by 1/5 and 3/5, which overran enemy positions in the hills east of Shichina to advance 1,500–1,800 yards before halting for the night. (See Map IX, Map Section.)

In the 6th Division Zone, the 22d and 29th Marines broke through the defenses that had held them up the day before and advanced swiftly in smoothly functioning tank-infantry attack. By late afternoon, the assault regiments possessed the high ground on the northern bank of the Kokuba, and sent patrols across the northern fork of the river to select suitable crossing sites. Having accomplished their mission of slowing the American advance, Japanese holding forces in the second defense line had withdrawn the previous night. Their action paved the way for the Tenth Army to continue the pursuit and to make an unopposed tactical river crossing.

According to oral instructions General Geiger gave him in the early morning of 1 June, General Shepherd was given 36 hours to prepare his division for an amphibious operation. For as complex an operation as this, considerably more preparation time was usually allotted. Nevertheless, division planners were "to study the practicality of a shore-to-shore landing on Oroku." ²¹

Major Walker's 6th Reconnaissance Company was to reconnoiter the peninsula after dark on the 1st. The company was to move out at 2100 and cross Naha harbor in rubber boats to the northern part of Oroku. At 1110 that morning, General Shepherd received a IIIAC warning order alerting him that the 6th Division axis of attack would probably be reoriented in the direction of Oroku Peninsula, where the division would land to secure the harbor and seize the airfield.22 To prevent disclosure of the presence of the reconnaissance company Marines on Oroku, all IIIAC units were directed to restrict the use of illuminating and parachute flares between 2030 and 0300, 1-2 June.23

Four scouting teams of four men each spent six hours on enemy-held Oroku, where they heard considerable Japanese activity and were fired upon. On their return, the reconnaissance teams reported that the peninsula was Japanese-occupied, but that the enemy was not there in great strength.

Besides ordering the Oroku attack, General Geiger directed the 1st Division to assume responsibility for and occupy the zone of the 6th, excluding Naha, on 2 June. Colonel Snedeker's 7th Marines relieved the 22d and 29th Marines shortly after noon of this date, and General del Valle assumed control of the overall zone at 1215. On the left, 2/7 took over the 22d Marines line along the north bank of the Kokuba, and 3/7 replaced the 29th Marines in hill positions west of Kokuba village.

^{21 6}th MarDiv SAR, Ph III, p. 15.

^{22 6}th MarDiv G-3 Jnl, Ph III, 1Jun45.

²³ Ibid.

Immediately after arriving at the Kokuba, 2/7 was ordered across the river and into the hills bordering its south bank. Company E was the first to cross. Utilizing a damaged but still-standing bridge in the battalion zone,²⁴ the company gained the heights north of Tomigusuku and fought off an estimated 50 to 100 Japanese who tried to turn the Marine right flank while Company G was filing over the bridge. By nightfall, Company F had joined the other two companies in establishing a firm bridgehead south of the river, and thus safeguarded the crossing site.

Early in the morning of 2 June, the 5th Marines crossed the north branch of the Kokuba over a railroad bridge that the retreating Japanese had neglected to blow up. While attempting to advance beyond a seized ridge guarding the approaches to the village of Tomigusuku, the 5th Marines assault units were pinned down by intense frontal and flanking rifle and machine gun fire, which prevented their making even limited gains for the rest of the day. Despite this bitter enemy reaction here, the 5th Marines advance put the final segment of the Naha-Yonabaru highway into Tenth Army hands. Just before midnight, the enemy launched a determined counterattack—the since his withdrawal from Shuri against Marine lines. The Japanese were driven back, but left behind 20 dead.

To the left of the IIIAC zone, XXIV Corps units made large gains all along the line. In the process of cleaning out Chan, seizing the high ground north of Tera and Kamizato, and penetrating

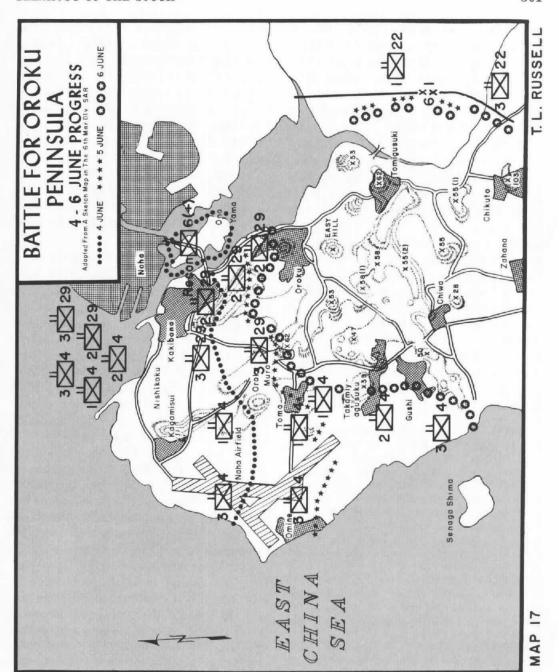
through Japanese defenses to the west of Kamizato and Karadera, 96th Division assault regiments advanced 800-1,200 yards. Farther west the 7th Division succeeded in pushing forward 2,400 yards against slight opposition from retreating Japanese garrison troops. At the end of 1 June, Army infantry troops were positioned for a final drive to close off Chinen Peninsula entirely. Rain during the night of 1-2 June again resulted in the mud and supply problems experienced by all Tenth Army units earlier, and forced them to accommodate their operations more to the obstacles posed by the rain and mud than the enemy.

By noon of 2 June, the 6th Marine Division had received final instructions regarding the Oroku operation, and General Shepherd's staff had already begun detailed planning. After examining possible courses of action and schemes of maneuver for the landing—and eliminating those that seemed least likely to be successful—the division commander decided to land on the Nishikoku beaches on the northeast coast of the peninsula and drive south, generally following an axis of attack astride the high ground in the center of the peninsula. (See Map 17.)

Governing the acceptance of this landing plan was the fact that Nishikoku had low rolling ground leading from the most suitable beaches on Oroku to the airfield and Naha harbor. In addition, an attack inland from this beachhead would be angled in the best direction for comprehensive, massed artillery support from the mainland.²⁵ Other landing sites

^{24 7}th Mar Hist, p. 21.

²⁵ 6th MarDiv SAR, Ph III, p. 16.



on Oroku under consideration were rejected because the high seawall ringing the peninsula would have to be breached, which time limitations prohibited. Also the enemy had direct observation of these other prospective beachhead sites from high ground inland.

Owing to a shortage of amphibious tractors then existing at Okinawa, General Shepherd could count on having only 72 LVTs available for the landing.26 Most of the other amtracs were in poor condition as a result of continued extensive employment during the heavy rains in ship-to-shore supply operations and in coastal runs supplying the flanking divisions of the Tenth Army, and an almost-complete reliance on the LVTs for overland supply of frontline units. Nevertheless with the LVTs he was given, General Shepherd planned to land his division in a column of regiments, the 4th Marines in assault. Colonel Shaplev in turn, chose his 1st and 2d Battalions to spearhead the attack. The regiment was to drive rapidly inland to seize dominating terrain near Kagamisui, just north of the airfield, from which it was to cover the movement ashore of the rest of the division. As soon as the 4th Marines had moved beyond the beachhead area onto its objective, and when LVTs had made the return trip and were available, the 29th Marines would land. After this phase of the assault had been completed, tanks and supplies would be unloaded from landing craft.

The 6th Division assault forces were to mount out from assembly areas near the mouths of the Asato and Asa Rivers. and supplies and tanks would be loaded at a point that had been developed near Machinato and named Loomis Harbor after Colonel Francis B. Loomis, Jr., the G-4 for III Amphibious Corps.²⁷ Because it would be difficult to maintain a waterborne resupply operation continuously during the peninsular fighting, General Shepherd decided to seize Ono Yama concurrently with the Oroku assault. This small island in the middle of Kokuba Channel, across from the southern end of the Naha Canal, served as an anchor for bridges from the mainland and the peninsula. Once a task force of reconnaissance company Marines reinforced by a company of LVT(A)s had taken the island, it would provide security for an engineer detachment that was to repair the damaged bridges. After its capture, Ono Yama served the 6th Division as a logistic support base that was located fairly close to the fighting.

²⁶ At the beginning of the campaign, the 4th and 9th Amphibian Tractor Battalions with a total of 205 LVTs were attached to the 6th Marine Division. Added to those in the 1st and 8th Battalions attached to the 1st Marine Division, the total number of LVTs available to IIIAC was 421. IIIAC AR, chap VII, p. 101. The resupply of spare parts for LVTs was totally inadequate, especially in the case of such vitally needed basic items as tracks, track suspension system parts, front drive assemblies, and transmission parts. The lack of all of these deadlined a good many LVTs and severely limited the amount of support they could have provided during the drive to the south and in the Oroku landing. At the end of the campaign, 75 LVTs had been completely destroyed as a result of enemy action, or, having been badly damaged, they were cannibalized for spare parts. Of the 346 vehicles remaining, 200 were deadlined for lack of spare parts. Ibid., p. 102.

²⁷ Smith, Personal Narrative, p. 126.

Both logistical and personnel preparations for the assault were increasingly complicated by the almost-complete breakdown of the road net as a result of the resumption of heavy rain. Therefore, all division tactical and support movement had to be made over water. "Even the division CP, deploying to a forward location near Amike was required to move entirely by DUKWs." 28 Despite these handicaps, all 6th Division assault and support units made ready for the amphibious landing on K-Day, 4 June; the reinforced reconnaissance Marines were to land at 0500 on Ono Yama, and the main assault force 45 minutes later on Oroku.

While the 6th Division was temporarily out of the fighting and preparing for the Oroku invasion, the attack south increased in impetus and force. By late afternoon of 3 June, the 7th Infantry Division had reached the east coast of Okinawa below Kakibana and cut off the Chinen Peninsula completely. The 32d Infantry then moved into the hill complex of the peninsula to destroy any members of the Japanese garrison still remaining. General Arnold consolidated the lines of the 17th and 184th Infantry in the hills overlooking Itokazu and Toyama, where the soldiers poised for an attack to the southwest against Kiyamu Peninsula positions. (See Map IX, Map Section.)

To the right of the 7th, the 96th Division also scored gains on 3 June. Kamizato, Tera, and then Inasomi fell after only a perfunctory enemy defense. Before halting the attack to set up night defenses, General Bradley's assault regi-

ments had taken 1,400 yards of enemy territory, even though the combination of continuing bad weather and almost insurmountable supply problems seemed to conspire against further American successes. At sunset, 96th Division troops overwhelmed determined enemy defenders to seize commanding terrain in the hill mass north of the road and rail junction at Iwa. Because an alreadyexisting gap between Marine and Army units had been widened by the accelerated pace of the XXIV Corps, the 305th Infantry continued its role of guarding the exposed flank of the corps at the boundary between it and IIIAC.

To the right of the 305th, from midnight, 2 June, to dawn the next day, the 5th Marines frustrated persistent enemy attempts to infiltrate its lines. After sunrise, the Marines spent the morning probing the front with patrols, which soon were pinned down by scattered but well-placed enemy fire from positions south of Tsukasan and west of Gisushi. When the 1st and 3d Battalions could move forward no further, 2/5 was alerted to its possible commitment to ease the situation.

At 1230, Lieutenant Colonel Benedict was ordered to circle around the left battalion—1/5—by moving in a wide arc through the XXIV Corps zone, and to outflank and come up behind enemy strongpoints on the high ground near Tomusu and Gishusi. Taking only equipment that it could carry, the battalion moved out at 1330. At 1800, after having trekked over a difficult, muddy, and circuitous route, it arrived at a jump-off position 400 yards east of its objective. Twenty minutes after arriving here, 2/5 attacked with Companies E and G in

^{28 6}th MarDiv SAR, Ph III, p. 16.

the assault and quickly secured the target against only slight enemy resistance.

As 2/5 Marines began to dig in, they found that the entire ridge contained a well-organized cave defense system, and began blowing up cave entrances to seal them. A white phosphorous grenade thrown into one cave set off what apparently was a Japanese ammunition dump; the resulting explosion blew up the entire side of the hill in the Company E sector, killing 3 Marines and wounding 17. The exposed 2/5 position ahead of the 1st Division line presented the battalion with a most difficult task of evacuating casualties, which was accomplished only "by invaluable assistance" provided by 2/383 on its right.29

While 2/5 was outflanking the Gisushi position, at 1530 the 1st and 3d Battalions resumed the regimental attack under enemy fire which had lessened considerably since the morning. When these two battalions halted at 1900, they had advanced 1,500 yards and through Tsukasan, placing the 5th Marines south of the former rear command post of the *Thirty-second Army*. The relative ease with which the 1st Division had advanced on 3 June indicated that the Japanese rear guard had once again withdrawn towards fixed positions on Kiyamu.

Spearheaded by 1st Reconnaissance Company patrols, assault units of the 7th Marines rolled up 200 yards in the division right. This advance established Marine control of virtually the entire hill mass south of Kokuba. Scattered enemy holding groups constantly harassed advancing Marines on the right

To fulfill the logistic requirements of the ground forces, the Avengers of VMTB-232 were kept as busy in June as they had been in May air dropping prepackaged loads to IIIAC and XXIV Corps units that could not be replenished through normal supply channels. The squadron made 24 drops on 1 June; 32 on 2 June; 24 on 3 June.30 Having received a supply replenishment from planes during the day, both assault battalions of the 7th Marines were across the Kokuba by nightfall of the 3d and solidly set in the hill mass south of the river; 3/7 was in contact with 1/5, and the regiment was tied in across its front.

Well within the period it had been allotted, the 6th Division completed arrangements for its shore-to-shore operation by the end of 3 June. Beacon lights to mark the line of departure were set in place 1,200 yards north of the Nishikoku beaches at 1215 that day, and division assault forces were en route to board the LVTs at embarkation points on the west coast. The 22d Marines were

flank during the day, however, with mortar, machine gun, and machine cannon fire from emplacements in the hills guarding the entrance to Oroku Peninsula. This steady enemy fire constantly menaced supply and evacuation parties traveling a well-worn route into the regimental zone from the only bridge over the Kokuba River. A combination of this harassment and the difficulty of negotiating over rain-damaged road nets again forced the Marines to depend upon air drops as a source of supply for rations and ammunition.

²⁹ 2/5 SAR, p. 16.

so VMTB-232 WarD, Jun45.

placed in IIIAC reserve in and around Naha; its regimental weapons company moved to the shore of the Kokuba estuary, where it set up its 37mm and selfpropelled assault guns in position to support the 4 June landing. Supplementing the massive fire support provided by artillery, naval gunfire, air, and its own organic weapons, the 4th Marines would have the additional fire support of a company of LVT(A)s, a company of tanks, and a mobile rocket launcher detachment. All preparations were completed at 2300, and the 6th Marine Division stood poised for the Oroku Assault.

THE CAPTURE OF OROKU PENINSULA³¹

As directed in the landing plan, the 4th Marines were to land on beaches designated Red 1 and Red 2 with 1/4 on the right, 2/4 on the left. The total length of the beaches was approximately 600 yards. Offshore, a rough coral shelf about 200 yards long was a not-insurmountable barrier to the landing site. The assault wave was to be followed by the other waves in LVTs. As envisioned, the shore-to-shore movement would be a comparatively simple operation. In addition to the beacon lights marking the line of departure, the only other control measure was to be the normal radio communication between the assault units.

In the early morning darkness of 4

June, troops and equipment loaded aboard the tracked amphibians according to plan. An intense prelanding bombardment was laid down on the target for an hour's duration before H-Hour; over 4,300 rounds of high explosive shells ranging in caliber from 75mm to 14-inch blasted suspected enemy positions on the high ground immediately behind the Nishikoku beaches.³² (See Map 17.)

Once loaded, the invasion flotilla headed south towards the target in two columns, 400 yards apart; 1/4 in the seaward column since it was to land on Red 2, the westernmost beach. Almost simultaneously with the beginning of the bombardment of Oroku, 3/5 began blasting Ono Yama, and 15 minutes later the 6th Reconnaissance Company landed on schedule, supported by LVT(A)s of the Army 708th Amphibious Tank Battalion.³³

During their approach to the line of departure, assault Marines were treated to the spectacle of the furious lashing given the beach area by the guns of 1 battleship, 2 heavy cruisers, 1 destroyer, and 15 battalions of artillery which joined in the cannonading. At the line of departure, the lead LVT(A) of each column signalled a column left, whereupon the following LVTs executed the movement, formed up into seven waves, and headed towards the beach. Four LCTs carrying 20 tanks and 10 LCMs carrying elements of the 4th Marines Weapons Company followed in the wake of the assault waves.

Before they had reached the line of departure, mechanical failures forced all

³¹ Unless otherwise noted, the material in this section is derived from: 6th MarDiv SAR, Ph III; 6th MarDiv Jnl, Ph III; 4th Mar SAR, Ph III; 22d Mar SAR, Ph III; 29th Mar SAR, Ph III.

^{32 6}th MarDiv SAR, Ph III, p. 16.

³³ *Ibid.*, p. 17.

of the tractors carrying 1/4 to slow down and some to fall out of the formation. Radio communication as well as overall contact was lost. By the time that the battalion had reached the line of departure, nine tractors had dropped out and only six were able to make the final run into the beach. Some of the cripples got underway again, but troops in the other amtracs had to be picked up by spare LVTs in the wave carrying the regimental headquarters. The battalion commander's request for a delay of H-Hour was refused by Colonel Shapley, who ordered the attack to proceed according to schedule. As a result, only two platoons of the right assault company of 1/4 and one from the left landed on time. The 2d Battalion experienced no difficulty during its approach and landing.

Intelligence estimates had indicated that the peninsula was defended by 1,200-1,500 enemy troops. At 0600, when the first Marines went ashore they saw no Japanese defenders on the beach, however, and were able to rush inland 300 yards to high ground against only scattered machine gun fire. All 2d Battalion units were ashore and reorganized in little more than a half hour after the first elements had landed.

By 0650, all tanks of Company A, 6th Tank Battalion, in support of 2/4, and attached engineer mine removal teams were ashore. Four self-propelled 105mm howitzers of the regimental weapons company also landed at this time. Except for one tank lost in a pothole, Company C tanks landed at 0800 and began supporting those troops of 1/4 already on the peninsula. The rest of the infantry

battalion came ashore during the remainder of the morning.

Once ashore, the assault forces found the terrain very open and generally flat, with several 50 to 100-foot tall hillocks breaking up the landscape. As the attack moved inland to the central, southern, and western portions of the peninsula, the Marines encountered many ridges and steep hills-the highest of which was some 183 feet in height. The small hills initially captured were unoccupied by the enemy, but close inspection showed that the terrain was honeycombed with tunnels and numerous firing ports, which, when manned, had given the defenders commanding allaround views of the area.

Following its surge beyond the beachhead, 2/4 met mounting resistance on the left. Extensive minefields on the plateau immediately adjoining the landing site and the rain-soaked ground held up the tank-infantry advance as well. Both obstacles restricted tank operations and forced the Shermans to remain roadbound. Many sections of the roads had been blown up by the enemy and the mediums were unable to bypass these spots over the bemired fields; the ground troops were thus threatened with having their armor support severely curtailed.34 The job of filling in the cratered roads soon surpassed the capabilities of the tank dozers.

Although the 1/4 reserve, Company B was the only element of the battalion to land in near-full strength. It was then committed at once on the right of 1/4 and ordered to take the high ground overlooking Kagamisui. The company

^{34 6}th TkBn SAR, Ph III, p. 15.

promptly overran the objective maintaining the momentum of the battalion attack and permitting 1/4 to gain its objective, 1,000 yards inland, at 1100.

In regimental reserve, 3/4 was nevertheless committed to the right of 1/4 at approximately 0905, within 20 minutes after it had landed. The 3d Battalion immediately pushed forward to the edge of Oroku airfield. Observers noted that the field was overgrown with rough grass, was swampy, and appeared in very poor condition overall. Large revetments were ranged along the edges of the three runways. Even though they provided excellent concealment and some cover, it would have been dangerous to use them since the enemy seemed to have had them well ranged in with The wreckage of several mortars. planes, apparently strafed and bombed earlier by American aircraft. strewn over the field. Running along the right (west) edge of the field was seawall, heavily overgrown with palmetto and brush. On the eastern edge of the airdrome was a series of foothill ridges that were crisscrossed with caves and aircraft revetments.35

An hour after 3/4 had landed, General Shepherd believed that the beachhead had been sufficiently enlarged to the point where it could accept the landing of a second regiment. Accordingly, he ordered the 29th Marines to begin moving to Oroku immediately. Two of Colonel Whaling's battalions were quickly transported to the peninsula and moved into the lines on the left of the 4th Marines. The 2d Battalion was ashore and relieving left flank units of

2/4 by 1300; 3/29 took over the rest of the zone at 1430, whereupon 2/4 went into regimental reserve.

At 0900. 6th Division wiremen ferried a four-trunk cable across the mouth of Naha Harbor in rubber boats, strung it over the mast of a sunken ship, and had it tied at the terminals of assault unit switchboards on Oroku at 1100. At the same time that this task was underway, division engineers worked rapidly to repair the bridges between Naha, Ono Yama, and the peninsula. Bridging operations began immediately after the harbor island had been secured at 0600. After 30 minutes of sharp fighting during which it killed an estimated 25 enemy soldiers, the 6th Reconnaissance Company deployed to positions where the scouts could protect engineers who were assembling the Bailey bridge.

Elsewhere on Ono Yama, other engineers inflated rubber pontoons that were to be placed into the water to support a bridge spanning the wide estuary between the island and Oroku. It was not possible to establish this link until Marines on the peninsula had neutralized heavy enemy machine gun fire aimed at puncturing and sinking the pontoons.

By nightfall, 1/29 was landed and in regimental reserve, 2/4 was set up in an assembly area as its regiment's reserve, and the attack had halted for the day. At this time, the invasion force had pushed inland 1,500 yards against steadily increasing resistance. In addition to this Japanese opposition, the attack had been slowed in the afternoon by very heavy rain storms as well as numerous minefields, whose neutralization and destruction taxed overworked mine-disposal teams.

^{35 3/4} SAR, Ph III, p. 5.

³¹⁰⁻²²⁴ O - 69 - 21

During the first day on Oroku, the assault forces had received a considerable amount of fire from a variety of automatic weapons ranging up to 40mm in caliber. It was later learned that these weapons had been stripped from the damaged aircraft on and around Oroku airfield and distributed to the ground defense force, which then was able to offer a more formidable response to the Marine invasion. From early evening and on through the night of 4–5 June, Marine lines were subjected to sporadic enemy artillery and mortar fire.

A startling new Japanese weapon met by Marines on Iwo Jima³⁶ was brought into the Okinawa campaign when the 6th Division was introduced to the enemy's 8-inch rocket. Dubbed a "Screaming Mimi" or "Whistling Willie" by the troops,37 because of the noise it made while tumbling through the air end over end, the projectile was more a source of annoyance than danger and caused few casualties. Its explosion was loud and concussion great, but this rudimentary missile's fragmentation was ineffectual and its accuracy was poor. "It was launched from a pair of horizontal rails about 15 feet long, aiming was strictly hit or miss, a process of sandbags, guesswork, and luck."38 The rockets continued to fall in rear areas during the night, while enemy snipers and would-be infiltrators were active.

Troops on Ono Yama received machine gun and spigot mortar fire in the darkness. These 320mm mortar shells, nicknamed "flying ashcans" by Ameri-

cans, had been employed only briefly earlier in the Okinawa campaign and had not appeared again until this time.

At 0700 on 5 June, 1/22 reverted to the 6th Division from corps reserve, and, as division reserve then, was deployed on the division boundary in the right (west) flank of the 7th Marines attacking south. At 0730, the Oroku assault resumed and moved slowly against determined stubborn opposition until noon, when the 4th Marines was halted by an enemy strongpoint near Toma.

Muddy ground on the right of the 4th Marines zone made it impossible to employ tanks, so a platoon of the tracked vehicles skirted the seawall to come up on the airfield behind 3/4—in whose zone Toma lay-to assist the infantry attack. As the armor drew near open terrain on the field, it began receiving enemy artillery fire. The 15th Marines was called upon to provide counterbattery fire against suspected enemy positions revealed by gun flashes; a tank officer adjusted this artillery fire from his forward position.39 An inspection later disclosed that the 15th Marines had silenced four 120mm dual purpose, one 6-inch, and several field guns of smaller caliber. Blown roads and bridges in the 3/4 zone, not yet repaired by the engineers, forced the battalion to attack without accompanying tanks, Toma which provided direct fire support, however, from positions in the rear of the lines.

The enemy was well dug in in this sector and located in deep, strongly fortified caves that were impervious to all but pointblank fire. Since tanks were bogged down and not available, 37mm

se See Bartley, Iwo Jima, pp. 13, 13n.

³⁷ 3/29 SAR, Ph III, p. 4; 3/4 SAR, Ph III, p. 6.

³⁸ Ibid.

^{39 6}th TkBn SAR, Ph III, p. 16.

guns were brought to the front and employed to good advantage against the enemy positions. After having been stymied through most of the day, 3/4 finally overran the Japanese defenses late in the afternoon with the aid of the fire from M-7s in the 1/4 zone and the support of tanks that had rumbled into position behind the 3d Battalion earlier. By nightfall, the battalion held 75 percent of the airfield and favorable jumpoff positions for the resumed attack on the next day.

In the right center of the 4th Marines zone, 1/4 became pinned down by frontal and flanking fire almost immediately after it attacked the morning of the 5th. When 3/4 cracked open the Toma defenses, the 1st Battalion was able to take up the attack again. As it did so, 1/4 moved forward over terrain that was broken by a number of steep hills containing many extensive tunnels in the mouths of which machine guns were emplaced and sited for all-around defense.40 The 4th Marines' commander noted that the heavy resistance met all along his line was reminiscent of that encountered in the battle for Naha.41 When the attack for the day ended at 1700, 1/4 held positions on high ground overlooking Ashimine and Toma on the right, and an unnamed village, designated "Oroku Mura,"42 on the left.

Overcoming both bitter enemy resistance and problems of supply and evacuation, the 4th Marines advanced the division line 1,000 yards on the 5th. Frontline units experienced considerable small arms and automatic weapons fire as well as many grenade launcher barrages, "but very little heavy mortar and no artillery fire, which was a relief to all hands."43 The enemy placed the artillery and mortar concentrations on rear areas instead, however, preventing LVTs from using the tank route leading to 3/4 positions to give that battalion supply and evacuation support. A 50-man working party, organized at regimental headquarters to replace the amphibious tractors, hand-carried urgently needed supplies up to 3/4, and took out evacuees on its return to Colonel Shapley's CP.44

The 29th Marines made slow but steady progress on 5 June against enemy opposition that was moderate to heavy. By 1400, the regimental advance was slowed when assault units encountered a strong center of resistance near Hill 57, at the southeast outskirts of Oroku Mura. This strongpoint gave trouble to left flank elements of the 4th Marines also. A Japanese counterattack launched against 3/29 before the battalion had moved forward 1,000 yards was easily blunted, but fire from enemy positions located in the areas of adjacent battalions finally forced the 3rd Battalion to hold up.

The 2nd Battalion continued to push its left flank southeast along the banks of the Kokuba, and finally secured a

^{40 4}th Mar SAR, Ph III, p. 9.

⁴¹ Ibid.

⁴² 1/4 SAR, Ph III, p. 5, Literally translated, "mura" means township, or in this case prefecture; Oroku Mura referred to the political subdivision in which the peninsula resided. The naming of this village was a matter of happenstance since the map designation OROKU MURA was printed directly above the village's location on the map.

^{43 4}th Mar SAR, Ph III, p. 9.

^{44 3/4} SAR, Ph III, p. 6.

of a series of small temple-like hills,

each of which had been converted into a

fortress by construction of innumerable

caves, from which mutually supporting

automatic weapons could cover adjacent

positions and deny the open ground be-

tween the hills [to the Americans]." 46

bridgesite area opposite Ono Yama. This permitted the engineers to float a 300-foot pontoon bridge into position. Pausing only to leave security detachments at the bridge as a guard against enemy attempts to destroy it, the battalion continued the attack. At 1810, the first LVT crossed over the bridge to Oroku from Ono Yama, opening a direct ground supply line to the assault troops.⁴⁵

In the course of their operations on 6 June, the two assault regiments of the 6th Division uncovered major enemy defenses that were centered along the axial ridge running northwest-southeast along the length of Oroku Peninsula. The terrain of this hilly region favored the defenders, not only by its complexity but also by a heavy overgrowth of tangled vegetation. Immediately after they had resumed their attacks on the 6th, both the 4th and 29th Marines were held up by determined enemy opposition from concealed and well-camouflaged defenses.

A platoon of tanks supported the attack of the 2/29 with overhead fire at ranges of up to 1,200 yards from a high ridge overlooking the battalion objective—the village of Oroku. Left flank elements of the 2d Battalion pushed forward and captured the high ground in the village itself, but were unable to advance much farther in the face of heavy enemy fire. A second platoon of tanks moved along the river bank and attempted to get into position to subdue this fire, but it was unable to bypass a destroyed bridge in its path.

On the right of the 29th Marines zone, 3/29 moved over terrain that "consisted

Naval personnel from Admiral Ota's force manned the machine guns and 20mm cannon guarding the sector. After a day of bitter fighting without armored support—the narrow roads in the battalion zone were heavily mined and cratered, and impassable to tanks—the gains of 3/29 were limited to a scant 150 yards.

Immediately fronting the 1/4 line of attack was a hill the Marines called "Little Sugar Loaf," that 3/29 had been unable to take earlier. Lieutenant Colonel George B. Bell planned for his infantry to capture it by means of a double

Immediately fronting the 1/4 line of attack was a hill the Marines called "Little Sugar Loaf," that 3/29 had been unable to take earlier. Lieutenant Colonel George B. Bell planned for his infantry to capture it by means of a double envelopment coordinated with a tank drive up the center of the valley leading to the objective. Assault companies forming the wings of the envelopment were pinned down as soon as they jumped off. The attack did not begin until 1530, when support tanks arrived and were in position. Although the advance began to gain momentum, the battalion commander thought that night would fall before the objective was taken and ordered his assault elements back to the lines occupied that morning, with little to show for the day's efforts. Although 1/4 had demonstrated how the enemy defenses could be breached in this sector, it was not to have the satisfaction of doing it itself; early the next day it was relieved by 2/4.

^{45 6}th MarDiv Jnl, Ph III, 5Jun45.

^{48 29}th Mar SAR, Ph III, p. 8.

To the right of 1/4 on 6 June, Lieutenant Colonel Hochmuth's 3d Battalion attacked following an air strike on the many ridges in front of the battalion. As Company I on the right prepared to move out, its right flank was subjected to some 20mm and heavier caliber fire from Senaga Shima, a small rocky island flanking the Marine lines and lying approximately 1,000 yards off the southern coast of the peninsula. Tenth Army artillery and naval gunfire support ships blasted the island, silencing all but the 20mm weapons. An air strike was urgently called for and arrived a half hour later. "As rack after rack of bombs fell," scoring direct hits on the Japanese emplacements, "the troops stood up and cheered."47 (See Map 17.)

Disregarding the 20mm fire from Senaga as best they could, Marines from 3/4 moved rapidly forward as soon as the last plane in each of a series of air strikes made its final run over a target in front of the battalion. Scattered small arms fire paced the troops attacking over comparatively flat terrain, but 3/4 succeeded in securing the rest of the airfield by the end of the day.

Engineer road-construction crews and mine-disposal teams worked on 6 June in warm and clearing weather. Discovered and disarmed on the main north-south road bisecting the peninsula were 83 mines of all types. At noon, Company B of the tank battalion landed from LCTs with the rest of the battalion's tanks and immediately went into reserve.⁴⁸ Also on 6 June, the 22d Marines as a whole reverted from corps reserve;

3/22 joined the 1st Battalion on the division east boundary, adjoining the west flank of the 7th Marines driving south; and 2/22 was alerted to move to a new defense position elsewhere on the division boundary.

Considerable resistance continued to plague the 6th Division as it unrelentingly swept across the peninsula on 7 June. (See Map 18.) The 4th Marines again made the most satisfactory progress of the day, but its right flank, which had advanced against only slight opposition on the previous day, was confronted with a much stronger defense in the vicinity of Gushi. As 3/4 tried to take the last section of high ground on the west coast, its leading company came under a deadly machine gun and rifle crossfire at the same time that extremely accurate and heavy mortar barrages fell on the only route of approach to the battalion goal. Both direct and indirect supporting fires bombarded Japanese positions to no avail. At the end of the day the battalion commander, faced with the prospect of sustaining heavy casualties if he pushed on, decided to pull his forwardmost elements back and hold the ground already taken.

Colonel Shapley's 2d Battalion passed through 1/4 at 0730, and began its attack on Little Sugar Loaf with the supporting fires of 37mm guns, tanks, and self-propelled 105mm howitzers. Left flank elements of 3/4 also supported the attack as Company G maneuvered around to the right of the enemy position and took it at 1100.

Following its capture of Little Sugar Loaf, the 4th Marines pushed ahead slowly against machine gun fire coming from all directions and ever-stiffening

^{47 3/4} SAR, Ph III, p. 6.

^{48 6}th TkBn SAR, Ph III, p. 16.

T. L. RUSSELL

MAP 18

enemy opposition. Frontline Marines, already expert in the technique of sealing caves, furthered their expertise while closing the many caves on Oroku with a deadly combination of direct fire. flame, and demolitions. Unit commanders soon surmised that the peninsula was being defended by an enemy force greater than the 1,500-2,000 soldiers and naval troops previously estimated. Captured documents and POWs substantially confirmed the fact that the Oroku defense had been reinforced by a number of naval troops, which had originally moved south to Itoman and then had been ordered back to the peninsula. This information also indicated that the original American strength estimate of naval personnel was faulty and now had to be revised upward because many Okinawan conscripts had been dragooned into the ranks of Admiral Ota's force.

Although many of the Japanese on Oroku had been killed after three days of fighting on the peninsula, the stubborn opposition of those still alive caused casualty figures in the 4th Marines to mount. Frontline units could only be supplied after dark because of the lethal fire covering approach routes. By nightfall, the lines of 3/4 extended in a southeasterly direction and faced north, while on the left, 2/4 still attacked towards the southeast. The boundary between the 4th and 29th Marines ran in a southeasterly direction down the middle of the peninsula.

Just to the left of the 4th Marines, 3/29 began the first of three days of extremely vicious fighting by a grenade and bayonet assault without armored support on the hill to its immediate front. During the period following these

three days, the battalion gained little ground, but killed an estimated 500 troops, destroyed a large variety of weapons, and sealed many caves containing enemy soldiers, supplies, and equipment.⁴⁹

Two factors served to restrict the progress of the 29th Marines on 7 June. Hostile enemy concealed in the rocky outcroppings of the coastal ridge paralleling the Kokuba pinned down the attackers with a drumfire from automatic weapons. Secondly, the positions of the enemy in a confined area and the proximity to the 29th of adjacent friendly troops severely limited the employment by the regiment of its supporting fires. To destroy the Japanese weapons positions and the soldiers manning them, gun crews from 2/29 manhandled their 37mm weapons up steep slopes to the ridge overlooking the enemy emplacements and effectively raked them with murderous direct fire.

In the zone of the 2d Battalion, tankinfantry teams made satisfactory progress towards their village objective. The boggy, steep, and difficult terrain and heavy concentrations of minefields that limited tank employment elsewhere on the peninsula were not in evidence in the east coastal zone, where the Shermans proved their worth. After crossing the newly constructed bridge at the site where a destroyed one had held up the tanks on the previous day, and rolling along the southern shore of Naha harbor, the tank platoon attached to 2/29assisted the infantry in capturing Oroku village. Without pause, the battalion continued its attack and seized the high

^{49 3/29} SAR, Ph III, p. 5.

ground in the immediate vicinity of the village. Accurate and heavy enemy artillery fire and an extensive minefield then held the tanks up.

Along the division boundary, on 7 June the 22d Marines continued sending patrols out into the high ground immediately east of Chikuto. Having fixed the approximate center of enemy strength in this area, 3/22 moved two companies into position to attack the high ground designated Hill 103. By 1400, the Japanese stronghold was overrun, which effectively eliminated fire from that area on the 1st Division west flank, and gave it an additional measure of security.

Hill 103 proved to be an important enemy observation post occupied by a large number of Japanese troops. By choosing to remain in their caves, these soldiers sealed their own doom since this ineffectual defensive tactic confined their fields of fire and permitted the Marine attackers to outflank the position over covered routes of approach.⁵⁰

According to the original scheme of maneuver established for the Oroku invasion, the 4th and 29th Marines would drive towards the base of the peninsula in a southeasterly direction. But, the rapid pace of the division attack during its first four days on the peninsula had forced the enemy to withdraw to the south of Oroku village and, with his back to the Kokuba Gawa, into the hills which were honeycombed with strong defensive positions. General Shepherd's order on 8 June reorienting the axis of attack to the northeast was a formal recognition of the course that the battle was

taking. By this time, the 4th Marines on the right had advanced much further than the stalled 29th had in its zone on the left. Colonel Shapley's regiment was in the process of pivoting on the right flank elements of the 29th Marines in a counterclockwise movement that, when ended, would head the 4th in the direction of the hard core of Japanese resistance. In effect, the elements on the right wing of the 4th would sweep in front of the 22d Marines and continue on to the northeast. Neither the 22d nor the 29th Marine lines would remain static, however, for at this point all three infantry regiments were moving and inexorably tightening the circle around Admiral Ota's hapless force.

During the evening of 7 June, 1/4 was alerted and prepared to enter the line the next morning on the right of 3/4. For the 8 June attack, battalion boundaries were changed to reflect the new direction in which these two units were to head. Early on the 8th, Marine mortars laid a smoke screen over the route 1/4 was to take as it skirted along the eastern edge of the airfield while getting into jump-off positions. The 1st Battalion's objective was the high ground located approximately midway between Uibaru and Gushi. At 1030, the assault elements attacked and immediately were pinned down by a hail of fire from rifles, machine guns, and mortars.

Bitter enemy reaction to the Marine assault was unallayed despite the massive fires of American tanks, M-7s and organic infantry crew-served weapons. The attacks of the 1st and 3d Battalions were so coordinated that one could aid the other at any given time. Because the

^{50 3/22} SAR, Ph III, pp. 8-9.

tanks were unable to deliver direct support fire from their masked positions, they lumbered forward into the open shortly after midday and blasted the 1/4 objective for 20 minutes. After this preparation, Company A again attacked the high ground, this time overrunning enemy machine gun and mortar emplacements. $\mathbf{A}\mathbf{t}$ 1430. Company jumped off to the south with armor support and proceeded to clean the enemy out of the high ground in its sector and down to the seawall. Meanwhile, Company B entered the battalion line to the left of Company A and swung north, tying in for the night with 3/4. After clearing the ground in the battalion rear, Company C moved into position on the right rear of A to cover the exposed battalion flank overlooking the north-south Itoman road. Thus, the 1st Battalion commander had the unique experience of having his three infantry companies make successful attacks in as many different directions.

While the 1st Battalion headed for the seawall, 3/4 began a cross-peninsular attack over extremely rugged terrain that was marked by a maze of interlacing ridges. "Every slope had its allotment of caves, each covering the other from flank and rear." Many of these caves were filled with enormous stores of explosives, which created a hazardous condition for the demolition teams attempting to seal them. Nonetheless, the indomitable teams set off hundreds of pounds of demolitions to destroy the honeycomb of cave entrances.

At 1300 on 8 June, an hour and a half after it had resumed its attack, 2/4 was

just 200 yards short of that day's objective. Taking time out only to regroup, the battalion continued its advance, but was slowed by ever-increasing Japanese fire from well-constructed positions in the mouths of caves. Nevertheless, by 1530, 2/4 assault elements had captured the objective and began organizing for night defense. Before dark, patrols were sent back to mop up bypassed positions in the battalion rear.

To effect a junction with the 4th Marines, the 22d Marines pivoted on its right flank unit, while the 3d Battalion on the left moved in a clockwise direction to tie in with 3/4. A 3/22 patrol moved to the seawall and made contact with the right flank element of the 4th at 1550. Shortly thereafter, another battalion patrol scouted potential LVT landing beaches on the East China Sea coast north of Itoman. Reinforced by an infantry company from the 2d Battalion, 1/22 sent out strong combat patrols to take two hills. One, Hill 55, was approximately 500 yards east of Chiwa, and the other, designated Hill 55-1, was almost the same distance east of the first. Throughout the day, the patrols received light small arms fire which increased in intensity as the hill objectives were neared. At 1800, the easternmost height, Hill 55-1, was in possession of the Marines, who were forced to withdraw under cover of darkness because of an coupled ammunition shortage heavy incoming enemy mortar fire.

Originally scheduled to jump off at 0830, on 9 June, the 22d Marines attack was delayed until 0900. The 1st Battalion was to retake Hill 55–1, 2/22 was to seize Hill 55, while 3/22 was ordered to capture Hill 28 on the outskirts of

^{51 3/4} SAR, Ph III, p. 7.

Chiwa. The plan of attack called for the 1st Battalion to seize its objective, and for the 2d Battalion to pass through and capture its target. Not until late afternoon was 1/22 able to complete its mission, and the few daylight hours remaining did not give 2/22 enough time to capture its objective. As a result, Colonel Harold C. Roberts concurred in the battalion commander's recommendation to postpone the attack.

Intense fire coming from Hill 55 prevented Lieutenant Colonel Shisler's 3/22 from outposting Hill 28 until after dark. But Hill 26, just south of the primary battalion objective, was secured and occupied at 1000 by Company I, which soon made firm contact with 4th Marines patrols after the latter had cleaned out Chiwa.

In the course of its fighting on 9 June, the 4th Marines found little that was different from previous days' experiences on the peninsula, for:

The advance was still slow and tedious against bitter resistance. Every Jap seemed to be armed with a machine gun, and there was still some light and heavy mortar fire. Casualties continued to mount and the number of Japs killed soared over the maximum of 1500 which were supposed to have been defending, and there were still plenty left.⁵²

The 1st Battalion was ordered to seize high ground near Hill 55-2—the third hill so designated in the 6th Division zone—in the vicinity of Uibaru. The Marine attack was delayed until supporting armor could get into firing positions on the road paralleling the right flank of 1/4. Once ready to fire, the tanks were driven off by a bombardment

from an enemy rail-mounted 75mm gun, firing from cave ports on the side of a cliff near Chiwa.⁵³

Despite the temporary loss of its supporting armor, 1/4 attacked in the face of intense machine gun and mortar fire. Progress was slow and casualties increased steadily as the battalion advanced over ground that was honeycombed with caves, all of which had to be blown before they could be passed. At dusk, the right flank of 1/4 was anchored on a ridge northwest of Chiwa, while the battalion left flank extended to the outskirts of Uibaru, which had been taken earlier that day by 3/4.

A rocket barrage preceded the morning attack of 3/4 on 9 June. After the 3d Battalion moved out, difficult terrain prevented the battalion commander from maintaining unit control as his men worked closely with 2/4 to take the latter's objective, Uibaru. Upon occupying the village, the 3d Battalion received 20 casualties when a heavy enemy mortar concentration blasted its positions.

As the three infantry regiments of the 6th Division converged on the Oroku garrison from different directions, and completely isolated it from the main body of the *Thirty-second Army* at Kiyamu, Admiral Ota's mixed defense force was slowly compressed into a small pocket in the southeast region of the peninsula. On all levels, Marine com-

^{52 4}th Mar SAR, Ph III, p. 12.

as surprised by the arrival of the tanks as the tanks by fire from the gun, because it fired only HE [High Explosive projectiles] and no AP [Armor Piercing] and the tanks were able to get to cover without loss." Maj John R. Kerman ltr to CMC, dtd 7Jan48, hereafter Kerman ltr.



6TH DIVISION MARINES land on Oroku Peninsula. Note the medium tank with flotation gear. (USMC 122601)



FINAL SWEEP of Oroku Peninsula in the last stages of the battle. (USMC 126176)

manders found it increasingly difficult to maintain unit control and to coordinate the employment of their supporting fires with those of adjacent friendly units because of the limitations imposed by restricted zones of action. These conditions conspired with the stubborn terrain and the no-less yielding defense to slow to some degree all of the attacking Marine battalions.

One of these units, 2/4, was ordered to capture the last remaining Japaneseheld high ground in its zone. To complete this mission, the 2d Battalion was required to mount a frontal attack up a 400-yard wide valley over terrain that offered little cover or concealment. After the battalion jumped off at 1145 on 9 June, supported by tanks, M-7s, and 37mm guns, its initial progress was slow. Further inhibiting the advance was the fact that a lack of tank approaches to the objective lessened the amount of close armor support given to the infantry. Also, 2/4 had to move ahead cautiously, for it was attacking in the direction of its own artillery and across the front of the 29th Marines.

Supplementing the natural tank obstacles in this sector, the Japanese had constructed a tank trap in front of their well-prepared ridge position and further safeguarded the area by a liberal sprinkling of mines. Since the Marines had no armored bulldozers or tank dozers immediately available, they were unable to construct a bypass in time to permit tanks to move ahead to support 2/4. At 1530, therefore, the battalion commander decided to halt the attack for the day.

Late in the afternoon, after 1/4 had pushed through Gushi, a tank managed

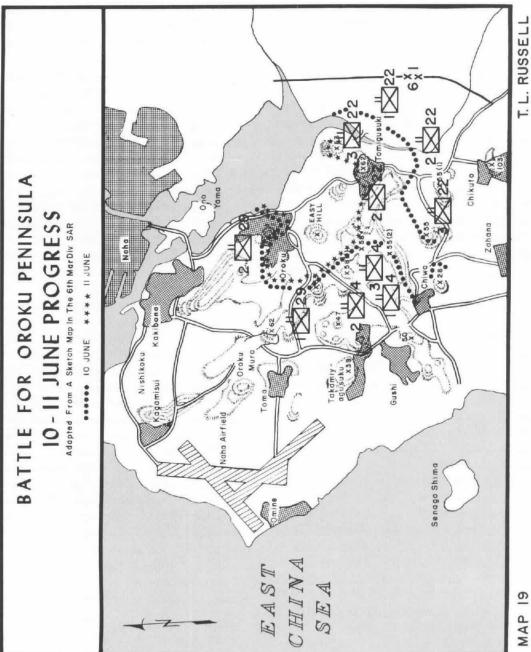
to move through the now-demolished village and on to the road leading south to Itoman. Once in position on the flank of the cliff-emplaced enemy 75mm gun, it knocked the Japanese field piece out of commission. Only two shots were fired—one from the enemy gun, which missed and one from the tank, which didn't.⁵⁴

On 10 June, the momentum of the 6th Division attack was accelerated. (See Map 19.) Early that morning, heavy construction equipment began clearing all tank approaches to the 2/4 frontlines. and by 0815 tanks and self-propelled howitzers were moving into position to support the infantry attack. In coordination with the 29th Marines on the left, 2/4 jumped off at 0945 with three companies abreast in assault. Less than an hour later, all attack elements were on the objective and organizing defensive positions from which they were to support the attack of the 29th Marines for the next two days.

From all appearances, the end of the battle for Oroku was near. At the same time that 2/4 had broken through the Japanese lines, the 1st and 3d Battalions advanced against lessening resistance. By 1400 on 10 June, the battalion boundaries of the 4th Marines had converged to squeeze 3/4 out of the line, and it went into regimental reserve.

While the 4th Marines pressed eastward, the 22d Marines drove northeast towards Tomigusuki, with 2/22 making the main regimental effort. This 1st and 3d Battalions provided fire support from positions they then held. When 2/22 had seized its objective, 3/22 was ordered forward and coordinated its attack with

⁵⁴ Ibid.



MAP 19

that of 1/4 on the left. The 4th and 22d Marines made slow but steady progress on 10 June, but 29th Marines battalions continued to meet stubborn resistance and could report only limited gains. Moving slowly through Oroku village behind flame tanks, 2/29 was held up and its way blocked when the lead tank was destroyed by a direct hit from a Japanese 8-inch shell. The regiment, therefore, was unable to reach the last major enemy defense pocket in the sector, which was located on the high ground west of Oroku village. The Japanese troops trapped here began a number of frantic attempts to break out.

During the night 10-11 June, a series of local counterattacks hit all along the front. The heaviest of these took place in the sector of 1/4, which counted over 200 enemy dead in front of its lines after dawn. In reaction to the unfaltering and determined opposition of the Japanese defenders, General Shepherd launched an all-out armor-supported attack, committing the greater portion of eight infantry battalions to destroy the last vestiges of enemy resistance on Oroku.

In the 4th Marines zone, 3/4 resumed its attack at 0730, passing through the right elements of 1/4; the latter along with 2/4 remained in position to support the attack by fire. As the leading company began moving forward over a route that ran between Hill 58 (east of Uibaru) and Tomigusuki, it was held up by a hail of fire coming from Hill 62, on the right front. Covered by sniper fire from 1/4 on the left and tank supporting fire from the rear, Company I spent the better part of the day attempting to overcome the fortified hill block-

ing its path, and captured it before dark. By this time, Company K on the battalion right still was 300 yards short of establishing contact with 3/22.

The 22d Marines, led by 2/22, attacked Hill 62—north of Tomigusuki—following an intense 30-minute artillery preparation fired by six battalions of 105mm and one battalion of 155mm howitzers. Once 2/22 had seized Hill 62, 3/22 was to support the 4th Marines until the latter masked its fires, after which it would pass through 2/22 and capture Hill 53, overlooking Kokuba Estuary. The 2d Battalion was unable to carry the hill in its first attempt and did not, in fact, seize the hilltop until 1220, after a heavy fire fight.

At 1300, 3/22 effected a passage of the 2d Battalion lines and was in position to attack 45 minutes later. Despite the lack of an artillery preparation on the objective, 56 the assault elements attacked, following a heavy mortar concentration. One factor preventing the tanks from gaining more favorable firing positions or even advancing with the infantry was the presence of wellconcealed minefields along the route they were to travel. A mine-removal team worked under direct enemy fire and finally cleared a lane through which the tanks could pass to provide limited support. At 1450, Company L occupied Hill 53, giving the 6th Division high ground that overlooked not only the Kokuba Estuary, but also the entire Oroku area

^{55 22}d Mar SAR, Ph III, p. 12.

⁵⁸ "As the three regiments came closer together, it became dangerous and finally impossible to use even 60mm mortars, and some casualties were incurred from friendly fire on both flanks." *Bergren ltr*.

to the north where the 29th Marines had been unable to make any headway. That regiment attacked to seize the commanding terrain west of Oroku village repeatedly throughout the day, but was unable to find a way to overcome the series of small, mutually supporting hill positions that comprised the defense system here.

Undoubtedly aware that his end and that of the Oroku garrison force was not far distant, Admiral Ota had sent the following communique to his superiors in Tokyo on 6 June:

More than two months have passed since we engaged the invaders. In complete unity and harmony with the Army, we have made every effort to crush the enemy.

Despite our efforts the battle is going against us. My own troops are at a disadvantage since all available heavy guns and four crack battalions of naval landing forces were allocated to Army command. Also, enemy equipment is superior to our own.

I tender herewith my deepest apology to the Emperor for my failure to better defend the Empire, the grave task with which I was entrusted.

The troops under my command have fought gallantly, in the finest tradition of the Japanese Navy. Fierce bombing and bombardments may deform the mountains of Okinawa but cannot alter the loyal spirit of our men. We hope and pray for the perpetuation of the Empire and gladly give our lives for that goal.

To the Navy Minister and all my superior officers I tender sincerest appreciation and gratitude for their kindness of many years. At the same time, I earnestly beg you to give thoughtful consideration to the families of my men who fall at this outpost as soldiers of the Emperor.

With my officers and men I give three cheers for the Emperor and pray for the everlasting peace of the Empire.

Though my body decay in remote Okinawa,

My spirit will persist in defense of the homeland.

Minoru Ota Naval Commander⁵⁷

Four days after the transmission of the above, Admiral Ota released his last dispatch to his immediate commander, General Ushijima:

Enemy tank groups are now attacking our cave headquarters. The Naval Base Force is dying gloriously at this moment. . . . We are grateful for your past kindnesses and pray for the success of the Army.⁵⁸

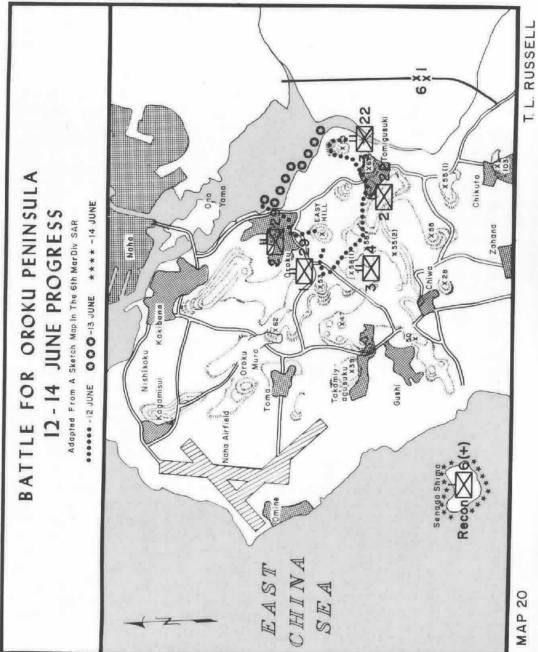
Marine artillerymen killed or dispersed a group of Japanese soldiers attempting to break out of their entrapment during the night 11–12 June,⁵⁹ and the 22d Marines dispatched 51 of the enemy attempting to infiltrate the regimental line. Obvious signs of a break in the enemy's stubborn and well-coordinated defense appeared on 12 June, when the 4th and 29th Marines compressed an already compact enemy pocket west of Tomigusuki, while the 22d pressed to the north in the direction of Oroku village. (See Map 20.)

The 4th Marines advanced slowly under heavy machine gun fire from positions in the hills and draws surrounding Hill 62 and from well-concealed caves on the hill itself. At 1225, the hill was captured and the attack continued with the Marines systematically cleaning out all pockets of resistance as they advanced. Three hours later, 3/4 tied in

⁵⁷ Inoguchi, Nakajima, and Pineau, *Divine Wind*, p. 147.

⁵⁸ Okinawa Operations Record, p. 126.

⁵⁰ IIIAC Arty AR, p. 30.



MAP 20

with the 22d Marines for the night, 500 yards from Naha Bay and with only one more large hill to be seized.

The same day, the 29th Marines cracked open the firm enemy defenses that had held it up for almost a week. Oroku village was cleaned out by 2/29, as 1/29 began the first in a series of coordinated attacks at dawn to neutralize the enemy's mutually supported positions west of Oroku.60 By late afternoon, Easy Hill—the last Japanese strongpoint in the zone of the 29th Marines-was taken. Having lost this key terrain feature, enemy troops were forced to flee to the alluvial flatlands along the river coast between Hill 53 and Oroku. At this time, they "began displaying flags of surrender. Language officers equipped with loudspeaker systems were dispatched to the front line areas to assist in the surrender of those Japanese who desired to [do so]. The attempt was partially successful, 86 enemy soldiers voluntarily laid down their arms."61

The 6th Division made a final sweep of the remaining Japanese-held area with 3/29, which relieved the 1st Battalion, and 2/29 jumping off to destroy all enemy still existing in their zone. Advancing rapidly to the southeast, the 29th Marines battalions swept past the 1st and 2d Battalions of the 4th Marines, pinching them out of the line; 3/4 also raced to the beach. As they approached the river flats, the attackers formed into skirmish lines, flushing the routed Jap-

During the liquidation of this pocket, Colonel John C. McQueen, 6th Marine Division Chief of Staff, and Colonel Roy N. Hillyer, Tenth Army Chaplain, viewed the fighting from the north shore of the Naha Estuary at a point approximately 1,000 yards across the water from Oroku. "They saw the Marines come up over the high ground from the south and close in on the Japanese... The last survivor was a Japanese officer who calmly walked over to the seawall, sat down, lit a cigarette, and waited for the Marines to kill him."62

Marine assault troops reached the seawall at noon and spent the rest of the day ferreting out small enemy groups attempting to evade death or capture by hiding in the cane fields and rice paddies near the river. At 1750, General Shepherd reported to General Geiger that all organized resistance on Oroku Peninsula had ended. During the day, 6th Division troops had killed 861 enemy soldiers and captured 78 prisoners. 4

The 6th Reconnaissance Company received orders at noon on 13 June to seize troublesome Senaga Shima—the island that had been scouted the night of 10 June—at 0500 on 14 June. To accomplish the task, a company from 1/29 was attached. For four days preceding the assault, the island had been subjected

⁶⁰ After the 29th Marines first attack on 12 June, the last company of the 3d Battlaion still on the line was squeezed out and passed to 1/29 as reserve. 3/29 SAR, Ph III, p. 5.

^{61 6}th MarDiv SAR, Ph III, p. 21.

anese from the marshy grasslands along the river bank. A number of enemy soldiers gave themselves up, some committed suicide, others fought to the bitter end, and a few stoically awaited their deaths.

⁶² Smith, Personal Narrative, p. 127.

^{63 6}th MarDiv Jnl, Ph III, 13Jun45.

⁶⁴ Ibid.; 6th MarDiv SAR, Ph III, p. 21.

to a heavy and continuous bombardment. At the scheduled time, the LVT-(A)-borne attack was launched and proceeded according to plan. There was no resistance to the landing. As the reconnaissance Marines combed the island, they found only dead bodies and silenced guns—all victims of the intense prelanding preparation.

The battle of Oroku ended on 14 June. General Shepherd noted that:

The ten-day battle was a bitter one, from its inception to the destruction of the last organized resistance. The enemy had taken full advantage of the terrain which adapted itself extraordinarily well to a deliberate defense in depth. The rugged coral outcroppings and the many small precipitous hills had obviously been organized for defense over a long period of time. Cave and tunnel systems of a most elaborate nature had been cut into each terrain feature of importance, and heavy weapons were sited for defense against attack from any direction.

Despite the powerful converging attack of three regiments, the advance was slow, laborious, and bitterly opposed. The capture of each defensive locality was a problem in itself, involving carefully thought out planning and painstaking execution.

During ten days' fighting, almost 5,000 Japanese were killed and nearly 200 taken prisoner. Thirty of our tanks were disabled, many by mines. One tank was destroyed by two direct hits from an 8" naval gun fired at point blank range. Finally, 1,608 Marines were killed or wounded.65

A most noteworthy aspect of the Oroku operation was the ability of the Tenth Army to exploit the amphibious capability of one of its Marine divisions during a critical phase of the Okinawa campaign despite the extremely limited time available for assault preparations. Overcoming most obstacles and discounting others, the 6th Marine Division planned and launched an amphibious assault within the 36-hour period allotted to it.66 In an after-action analysis of the operation, General Shepherd stated that "with trained troops and competent staffs in all echelons, the amphibious landing of a division is not of excessive complexity."67

⁶⁵ Ibid., p. 22.

⁶⁶ Shepherd memo II.

^{67 6}th MarDiv SAR, Ph III, p. 60.

Battle's End

ON TO KUNISHI RIDGE¹

At the same time the 6th Marine Division was landing on Oroku Peninsula. the 1st Marine Division was rolling up gains totalling 1,800 vards in its drive south from the Naha-Yonabaru valley. (See Map IX, Map Section.) General del Valle's regiments made this advance while a faltering division supply system behind them threatened to break down completely because of the mud and the rain. The roads had become such quagmires that even tractors and bulldozers became stalled when they attempted to drag division vehicles out of or over the mud. Tanks and trucks were unable to cross the Kokuba; the approaches to the bridge at the mouth of the river were untrafficable for a distance of over 500 yards.2 In an effort to facilitate resupply and evacuation operations, tanks were ordered off the roads. In general, forward units were logistically supported by Marines who hand carried supplies up to dumps behind the lines; the "trails were only negotiable for foot troops—vehicles could not have been used if we [2/7]

could have gotten them across the inlet." 3

On the division right on 4 June, the 7th Marines pushed forward to close off the neck of Oroku Peninsula and further entrap Japanese forces there. The hill mass at the base of Oroku in the division zone held the commanding terrain feature of the area, Hill 108. This height overlooked the East China Sea and the next major division objective, Itoman. Although the exposed right flank of the 7th Marines came under constant harassing fire from high ground to the right of the division boundary, the division left flank was generally secure since the adjacent 96th Infantry Division had moved forward steadily since its advance from the Kokuba River line.

After the Japanese defenses at Shuri had collapsed, the 1st Marines remained behind in the vicinity of the city to patrol and mop up, and the 5th Marines pursued the fleeing enemy. Before the dawn of 4 June, the 1st joined in the pursuit; 3/1 made a wide swing through the zone of the 96th Division in order to take the high ground north of Iwa and Shindawaku while 1/1 passed through the lines of the 5th Marines and took up positions in front of Hills 57 and 107.

By 0930, 3/1 had reached the small village of Tera, just north of Chan.⁴ At

¹ Unless otherwise noted, the material contained in this section is derived from: Tenth Army AR; IIIAC AR; 1st MarDiv SAR; 1st MarDiv G-3 Jnl; 1st Mar SAR; 5th Mar SAR; 7th Mar SAR; 22d Mar SAR, Ph III; 7th Mar Hist; MajGen Pedro A. del Valle, "Southward From Shuri," Marine Corps Gazette, v. 29, no. 10 (Oct45), hereafter del Valle, "Southward From Shuri,"

² 1st MarDiv G-3 Jnl, 4Jun45.

³ 2/7 SAR, p. 7.

⁴ This Tera is not to be confused with a second village of the same name located near Itoman on the east coast.

1300, the battalion point was pinned down by fire coming from high ground just west of the Tomusu-Iwa road, and the advance guard attempted without success to clean out the enemy position. Just before 1400, the time scheduled for 3/1 to make its coordinated attack with 1/1, a cloudburst occurred. The supply problems here were further aggravated by the rain, and because of a communications blackout between the battalion and its artillery and naval gunfire support, 3/1 broke contact with the enemy and withdrew to a bivouac area in a draw behind the 383d Infantry.

At 1730, Lieutenant Colonel Ross' entire battalion was in defilade, protected from enemy artillery fire. Contact with the artillery battalions and naval gunfire support ships was still lacking at this time and a mortar ammunition shortage existed. The afternoon downpours had turned the roads into morasses and the fields into calf-deep mud wallows in which the suction of the ooze pulled the soles off of the shoes of men walking in it.

Since food as well as mortar ammunition was in short supply, the 383d Infantry generously supplied the battalion with enough K-rations to enable 3/1 to issue two meals to each Marine.⁵ It was the general consensus of the members of 3/1 that "taking all things into consideration, this day probably was the most miserable spent on Oki-

nawa by the men of this battalion." ⁶ In addition, 3/1 found itself all but isolated from its regiment, since there was neither communication with nor a supply route to the 1st Marines CP, some 11,000 yards to the rear.⁷

The 1st Battalion, 1st Marines, passed through the lines of 2/5 at approximately 1000 on the 4th. This was nearly three hours after Company F of 2/5 had attacked and seized Hill 107 without opposition, and completed its occupation of the high ground across the entire front of the regiment. When 1/1 took over from 2/5 at noon, the latter passed into corps reserve with the rest of the 5th Marines, but maintained its positions as a secondary line.8

Although the downpour on 4 June had forced General del Valle to cancel the attack of 1/1 scheduled for 1400 that afternoon, the 7th Marines on the right had already jumped off. An hour later, the cancellation order was rescinded, and Lieutenant Colonel Shofner's battalion was again ordered to attack, to contact the 7th Marines, and to seize its original objective—the high ground north of Iwa and Shindawaku.

At 1630, the assault companies of 1/1 moved out to secure their target, some 1,500 yards away. The route of attack was up a valley floor, at the end of which a number of lesser hills rose in front of the objective. A creek that ran east to west across the valley was not visible from the LD; but a map reconnaissance indicated that the assault

⁵ The commanding general of the 96th Division believed that these Marines "were not equipped or organized for a protracted campaign. I was glad to assist in supply, air drops, and the care of their wounded. They were fine comrades and cooperated to the fullest extent." MajGen James L. Bradley ltr to CMC, dtd 22Oct54.

^{6 3/1} SAR, p. 41.

⁷ Ibid.

⁸ 2/5 SAR, p. 16; 5th Mar SAR, p. 9. At this time, the 5th Marines CP was moved to the vicinity of Giushi.

forces would be able to cross it withlittle difficulty. The Marines met no opposition after jumping off until reaching the "creek," now swollen into a raging torrent by the day's rains. It presented a formidable barrier to further progress. A reconnaissance of the stream banks uncovered a rudimentary bridge for carts to the left of the battalion position. The assault troops were ordered to move upstream, cross the bridge, and redeploy on the other side.

As soon as the first Marine elements had crossed and were wallowing in mud towards firm ground, the heretofore-silent Japanese opened up with mortars and point-blank machine gun fire, sweeping the ranks of the onsurging troops. The Marines pushed on, none-theless, and two platoons made it across to the south bank of the creek, only to become pinned down.

The 7th Marines on the right was unable to negotiate the swiftly flowing waters and was held up on the north bank, 10 and the bridge-crossing site was fully covered by enemy defensive fires coming from a 200-foot-high ridge in front of 1/1. Therefore, the battalion commander ordered his troops to withdraw to the sector of 2/5 for the night. 11 Because 1/1 had sustained a number of casualties, a covering force remained

behind to evacuate the wounded after dark. The next morning, the 1st Battalion was ordered to bypass the enemy strongpoint by swinging into the zone of the 96th Division and follow closely in the trace of the 3/1 attack on Iwa.¹²

Colonel Mason anticipated the problem of maintaining radio and wire contact with his battalions as they raced south. His movement order provided that, in case of a complete communications breakdown between regiment and the assault battalions, the most senior battalion commander of the committed units would assume tactical command overall until contact was established with regiment once more. 13 Following a mud-slogging and wearving march south on 5 June, 50 men from 1/1 dropped out of ranks from exhaustion. During the trek, the battalion lost contact with regimental headquarters for a brief time and temporarily came under control of Lieutenant Colonel Ross.14

Out of contact with regimental headquarters from the time he had led his battalion south from Shuri, and with the battalion objective yet uncaptured, Lieutenant Colonel Ross decided to complete his mission nevertheless. He took his command group forward early in the morning of 5 June to make a visual reconnaissance of the target. While this inspection was taking place, the Marines of 3/1 built fires in an attempt to warm themselves and dry as much of their clothing as possible before mounting the attack. Prior to the jumpoff, 3/1

^o LtCol Austin C. Shofner interview by Hist-Div, HQMC, dtd 19Mar47 hereafter *Shofner* interview.

¹⁰ "There was no bridge in the 3/7 ZofA [Zone of Action]. Several men were drowned attempting to carry lines across the stream in an attempt to get troops across." LtCol Walter Holomon ltr to CMC, dtd 22Mar55, hereafter Holomon ltr.

¹¹ Shofner interview.

¹² 1/1 SAR, p. 21.

¹³ Col Arthur T. Mason ltr to CMC, dtd 10Mar47.

^{14 1/1} SAR, p. 21.

received 19 supply air drops from VMTB-232 aircraft. In between the day's intermittent showers, the squadron flew a total of 41 resupply sorties; its all-time high to that date. ¹⁵ The battalion departed its bivouac area at 1030 and arrived at the assembly area shortly thereafter; Lieutenant Colonel Ross then issued his attack order for the capture of the Iwa-Shindawaku ridge.

Before jumping off at 1230, 3/1 learned that patrols from 2/383 had passed through Iwa without opposition. As soon as the Marine attack began, lead elements were held up for a short time by sporadic machine gun and sniper fire, but took the ridge before dark. In the two days spent to envelop the objective, the battalion had travelled more than 3,000 yards. By this time, the advance CP of the regiment had moved far enough forward to enable Colonel Mason to issue attack orders personally to his battalion commanders.

The plan for the next day's attack called for 3/1 to continue the advance and seize Shindawaku. The 1st Battalion would destroy all bypassed enemy pockets in the regimental zone and to the rear of 3/1, and would backtrack to the stream where the 4 June attack had been stymied.

To the relief of all, the rain stopped during the night of 5-6 June. At dawn of the 6th, 1/1 moved out of its bivouac east of Iwa, swung down to the village, and then turned north. At this point, all three of its infantry companies

formed a battalion skirmish line over an extremely wide front. The Marines then swept northward and past the zone where 3/7 was preparing to attack in a southwesterly direction. Lieutenant Colonel Shofner's troops accomplished their sweep at 1400 and then attacked and seized the ridge overlooking the stream. The few enemy soldiers still manning positions on this objective, not expecting an attack from the rear, were surprised while changing into civilian clothes. After taking the position with little effort, 1/1 went into reserve near Tomusu.16

Because 3/1 had not been resupplied before its attack at 0900 on the 6th, the 383d Infantry again issued the Marines K-rations; this time, enough to provide each man in the battalion with one and a half meals.¹⁷ After jumping off. 3/1 advanced west and reached the outskirts of Shindawaku at 1030, when enemy troops were discovered occupying commanding ground on the ridge running northwest from the village. By 1800. however, the battalion had secured the ridge after a brief fight and 2/1 had moved to an area northwest of Iwa. Although the left flank of 3/1 was tied in with 2/383 for the night, the Marine battalion had not been able to contact the 7th Marines on the right. Early the next morning, 2/1 was moved into position to plug this gap.

During its drive south, the 1st Marine Division was sporadically halted for brief periods before a number of blocking positions organized and manned by small enemy groups. Each of these

¹⁵ VMTB-232 WarD, Jun45. The squadron parachuted more than 20 tons of supplies to 1st Marine Division troops on 5 June. 1st MarDiv SAR, chap VII, OpAnx, p. 10.

^{16 1/1} SAR, p. 21.

¹⁷ 3/1 SAR, p. 43.

groups was generally the size of a company, and all of them together comprised a force equaling no more than two battalions. The Japanese holding units had been ordered and were determined to delay the Tenth Army as long as possible. The tactical situation and the nature of their mission, however, prohibited their setting up anything more permanent and stronger than hastily contrived defensive positions, which were unable to hold back the aggressive Marine offensive for long.

When reconnaissance patrols uncovered these strong points, infantry commanders deployed their forces to take the objective by a combination of fire and maneuver. In most cases, the major attack force maneuvered into position to assault the objective from its flank or rear. At this time, Marine elements in front of the target supported the attack by firing on the objective to keep the enemy fixed in position. At times, the enveloping force provided fire support for a frontal attack. Regardless of the methods employed, the weather situation, and the condition of the terrain, General del Valle felt that "it was refreshing to be able to maneuver again. even on a modest scale." 18

On the critical right flank, the 7th Marines paced the division advance on 5 June with the 2d and 3d Battalions attacking against increasing opposition; 1/7 followed behind, mopping up the rear area. Acting as a screen to the right of 2/7 along the division right boundary, the 1st Reconnaissance Company dispatched patrols far ahead of the battalion advance, which sent back in-

valuable information. The company, however, found that its operations were severely restricted by its limited communications system and supply organization.¹⁹

Like the 1st Marines, the 7th found the enemy less difficult than such other problems as those caused by the weather and the terrain. Marine wounded were evacuated in the rain over a five-mile of mud; sniper fire generally harassed the 8 to 10 litter bearers required for each casualty during the entire trip to the rear. Each day's attack was usually delayed until the weather was clear enough for land- and carrierbased 20 planes to make a supply drop; so many sorties were flown for the 7th Marines as it trekked southwards that the trail of the regiment was blazed with brightly colored cargo chutes.21

The initial attack of the 7th Marines southwards from the Kokuba River bridgehead on 4 June gained the regiment approximately 1,100 yards. That same day, 2/7 captured Takanyuta. On the next day, the formerly raging torrent in front of 3/7 had receded to uncover a causeway over which part of the battalion crossed; the remainder moved to the zone of the 2d Battalion and crossed the stream from there.²² Once beyond the south bank, the assault

¹⁸ del Valle, "Southward From Shuri," p. 39.

¹⁹ Snedeker ltr 1947.

²⁰ During the course of the entire campaign, carrier-based planes often joined the Avengers of the two TAF VMTBs in making supply drops. Air Delivery Section, H&S Bn, Corps Troops, IIIAC, ICEBERG Op AR, dtd 24Jun45, encl A, hereafter AirDelSec AR.

^{21 7}th Mar Hist, pp. 22-23.

²² Holomon ltr.

battalions of the 7th drove forward 1,000 yards to a point just north of Hanja village.

When furious machine gun and mortar fire from a hill mass in the zone of the 6th Division held up the 7th Marines, General del Valle received permission from IIIAC to lay the artillery fire of the 11th Marines on the suspected enemy positions. General Shepherd was authorized to cancel the fire when it threatened his troops. As the 1st Division continued its drive past the neck of the Oroku Peninsula, expanding the already-lengthy right flank of the division, 1/22 was ordered into defensive positions along this flank.

On the next day, 6 June, the 22d Marines battalion had not yet occupied its assigned flank security positions. It became necessary, therefore, to order 1st Division troops into the 6th Division zone to capture Hill 103 and destroy the enemy automatic weapons and mortars harassing the right flank of the 7th Marines. Lieutenant Colonel Berger's battalion had already attacked and was, in fact, within a few yards of the crest of the hill when elements of the 22d Marines arrived. Reorienting the direction of its attack to the south towards Hill 108, 2/7 advanced 1,000 yards before encountering stiff opposition near Dakiton, where it dug in for the night. On the left, the 3d Battalion pushed to the high ground southeast of the same town and likewise dug in.

Clearing skies on 7 June heralded a 1st Division success in breaking through to the coast that day and isolating Admiral Ota and his ill-fated troops on Oroku from the rest of the doomed Thirty-second Army in the south. Fol-

lowing up a thorough combined arms preparation, 2/7 overran Hill 108 to command a view of the island south to Kunishi. The former defenders of 108 were seen fleeing south in small groups ranging in size from 10–20 men each. The fire of Marine support weapons and machine guns relentlessly pursued the Japanese troops, killing many. After receiving an air drop of supplies, 3/7 attacked at 1430, overran Hanja, made contact with 2/1 on its left, and dug in for the night on a ridge just north of Zawa.

Following receipt of still another supply air drop early on 8 June, 3/7 resumed its attack with a sweep through Zawa as advance elements of 2/7 probed the Japanese positions guarding Itoman. Besides positioning the division for a final drive south, the breakthrough to the seacoast uncovered beaches on which LVTs could land when a waterborne supply system was established. When the first LVTs touched down on the coast approximately 500 yards north of Itoman shortly after noon on 8 June. General Hodge congratulated General del Valle "for cutting the island in two." 23 Use of this new water route brought in enough rations to permit distribution of the first full issue to 7th Marines troops in more than a week. As the weather improved, some vehicular traffic appeared over slowly drying roads in the south. A few new bridges constructed across the onceswollen streams in the north to help speed supplies of all sorts to assault troops driving to the southern tip of the island.

^{23 1}st MarDiv G-3 Jnl, 8Jun45.

Advancing abreast of and pacing the march of the 7th Marines to the sea on 7 June, the 1st Marines also reported substantial gains. Early in the morning, 2/1 filled the gap existing on the right between 3/1 and 3/7, while 3/1 maintained contact with 3/383. By 1800, 2/1 was in possession of the height overlooking Zawa, and the 3d Battalion had moved 1,200 yards along the corps boundary to occupy the high ground 1,000 yards north of Yuza; 1/1 had moved to Iwa preparatory to relieving 3/1.24

All infantry battalions had been plagued by the supply situation, but it seemed to members of 2/1 that they had been especially dogged since leaving Shuri. Their only source of supply had been the air drops, and by the time that one could be made, the assault companies were several thousand yards forward of the drop zone.25 The supplies then were recovered by headquarters personnel, who carried them to forward dumps. At this point, Marines from the reserve company would pick up the supplies and carry them to assault units.26

Sustained by supplies brought ashore by the LVTs, in the continuing good weather of 8 June, 1st Division troops pushed ahead against perceptibly stiffening resistance. The 1st Marines rolled forward; 3/1 secured its objective near Yuza at 1600, when it was relieved by 1/1 and went into regimental reserve near Shindawaku. Slightly later that day, 2/1 secured the high ground overlooking the Mukue River. On 9 June, division assault units spent the day probing enemy positions to their front in preparation for a major attack on the 10th.

Improved weather conditions and correspondingly better road nets over which supply convoys could travel served to release the VMTBs for other assignments. Following 6 June, when VMTB-232 made 49 drops, ground units requested paradrop missions on only eight other days in the rest of the month.27 By this stage of the campaign, the Marine pilots had become quite proficient and accurate in paradrop operations. In reference to a drop Major Allen L. Feldmeier's VMTB-232 had made on 8 June to its soldiers, the 383d Infantry sent him the following message: "Your drops have excellent results. We received 95 of the 97 packs which you dropped." 28 Later in the month, VMTB-131 flew 3 missions totalling 20 sorties in which 70 packs each averaging 1,000 pounds of food and ammunition—were dropped. Ground units receiving the supplies re-

^{24 1}st Mar SAR, p. 21.

²⁵ 2/1 SAR, p. 13.

²⁶ Since a means of delivering water rations by air drop had not been perfected, the troops were given permission to drink stream water only after each Marine had made the contents of his filled canteen potable by treatment with halazone. Halazone is a white crystalline chemical compound used to disinfect water suspected of being or known to be impure. The compound was compressed into tablets and became a major medical supply item in the war.

²⁷ VMTB-232 WarD, Jun45.

²⁸ "A History of MAG-22 in the Okinawa Campaign," Anx A in MAG-22 WarD, Aug45. VMTB-131 arrived on Okinawa on 29 May when it began antisubmarine warfare patrolling, its primary mission. During the later stages of the campaign the squadron made some supply air drops.

ported that they had recovered 90 percent or more of the packs.

Increased enemy opposition arose on 9 June as 1st Marine Division units approached the Tera-Ozato area, which had been outposted by the Thirty-second Army. Patrols from both the 1st and 7th Marine received heavy rifle and machine gun fire while attempting to cross to the south bank of the Mukue Gawa. Small infiltration groups finally forded the stream, but were unable to advance beyond the bank. The 2d Battalion, 1st Marines, sustained moderate casualties during this day's fighting, but was unable to evacuate them until after dark because accurate enemy fires covered evacuation routes.

In the 7th Marines zone, 1/7 relieved 3/7, which then went into regimental reserve. No appreciable gains were made as 1/7 companies mounted two unsuccessful attempts to seize high ground overlooking Tera. The second effort was repulsed by extremely heavy small arms fire, which forced the assault elements to withdraw under the cover of a smoke screen. On the extreme right of the division, 2/7 patrols crossed the Mukue Gawa and attempted to seize the ridge north of Itoman,29 but were thwarted by enemy fire coming from emplacements fronting the 1st Battalion zone. One platoon of Company E was able to get to the far side of the river where it was pinned down immediately by accurate frontal and flanking fire.

Operating a combination CP-OP while aboard an LVT(A) floating 100-200 yards offshore of the battalion flank, Lieutenant Colonel Berger had a grandstand view of the fighting. When he saw that the advance platoon was pinned down, he went ashore to order the rest of the company to cross at the river mouth and reinforce the stricken unit. Steady Japanese machine gun fire prevented the Marines from wading across and shortly thereafter denied passage to troop-laden LVTs attempting the same route. At nightfall, the battalion commander ordered the exposed units to withdraw to the northern bank of the Mukue River under the cover of LVT-(A) fire.

The 2d Battalion jumped off on the 10th with Companies F and G passing through the night defenses of Company E, dropping onto the beach from the top of a 10-foot-high seawall, and wading 400 yards across the stream mouth to a point on the south bank opposite ridge. Shells from LVT(A)s pounded this high ground and Itoman beyond it. Following this preparation, the assault troops scaled the seawall to attack these two objectives. Although the battalion lost five officers in the first seven minutes of fighting,30 the onsurging Marines swept over the ridge, through the ruins of Itoman, and on to the high ground beyond the southern edge of the town.

At the same time that the 2d Battalion had crashed through Itoman, 1/7, spear-

²⁰ Actually, the town of Itoman was south of the Mukue Gawa, although the 1:25,000 battle map used during the campaign indicated that the large inhabited area north of the river was Itoman. Snedeker ltr 1947, encl D; 2/7 SAR, p. 8. The latter spot was an undefended suburb of Itoman and did not hold up the advance of 2/7. Capt Verle E. Ludwig interview by HistBr, G-3 Div, HQMC, dtd 27Jan55, hereafter Ludwig interview.

^{30 2/7} SAR, p. 8.

headed by Company A, made a rapid and unopposed rush to the crest of the hill north of Tera, where the Japanese strongpoint that had opposed the 7th Marines on the previous day was located. From this newly gained height, the battalion called for an artillery concentration on the high ground immediately east of Tera. Battalion 81mm mortars blistered the village with a barrage of white phosphorous shells, burning to the ground all buildings still standing. Although few Japanese troops were found in the area, numerous dazed civilians, who had miraculously escaped death in the bombardment, were discovered wandering aimlessly among the ruins. After sending the Okinawans to stockades in the rear, 1/7 prepared night positions and organized for the scheduled 11 June attack on Kunishi Ridge. (See Map 21.)

By 10 June, the rains had ended and the transportation problem, although not so critical as it had been previously, was still not completely alleviated. The ground was drying and once-overflowing streams had lowered to a point where the road-construction and bridge-building efforts of the engineers could open the way to tracked and wheeled vehicles. Division engineers had converted oil drums into culverts and built tank fords over the fire-swept Mukue Gawa. In addition, the engineers provided roundthe-clock maintenance for these fords so that the heavy traffic south could continue unabated. One especially important ford was built at the point where the Zawa-Tera highway crossed the Mukue.31

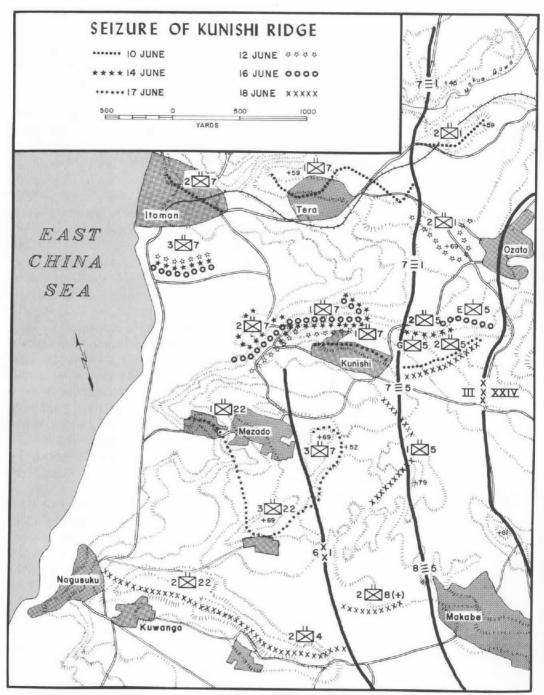
The task assigned to 1/1 was the capture of Yuza Hill, the high ground approximately 700 yards west of Yuza and about 450 yards directly north of Ozato; 2/1 was to support the attack by fire, while units of the 96th Division were to provide security to the left flank of the 1st Marines. When the tank fords over the Mukue were opened on 10 June, Shermans also moved forward to support the 1st Marines attack.

Another support element, the 11th Marines, assisted the infantry assault. Following a rolling barrage, tank-infantry teams from 1/1 swept onto the western nose of the hill and Company C swarmed up to its crest in the face of blazing enemy machine gun and artillery fire. The company lost 70 of its 175 men in this charge.³² Lieutenant Colonel Shofner's attack plan called for Company B to follow in the left rear of the lead elements and then to attack straight up the hill after first having worked its way through Yuza into jump-off positions. Upon reaching the crest, B was to tie in with Company C on its right and with the Army units on the left. Although the latter had begun the attack abreast of 1/1, Japanese troops entrenched in the extremely well-fortified Yuza Dake escarpment prevented the soldiers from advancing beyond their line of departure. Company B was unable to move forward because of the intense artillery and mortar fire coming from the front of the Army zone, and could not help Company C, which was isolated in an exposed and extremely tenuous position.

Late in the afternoon, Shofner sent Company B around to the right to join

^{31 1}st MarDiv SAR, chap VII, pt III, p. 13.

^{32 1/1} SAR, p. 21.



MAP 21

T.L. RUSSELL

the company on the hill. Both assault companies had sustained heavy casualties in the fighting, but C was hit hardest; all of its officers were either dead or wounded. More Marines were lost during the night, 10-11 June, as a result of the constant deluge of enemy mortar and artillery fire placed on the hill. Added to this heavy toll were the casualties caused by grazing machine gun fire coming from weapons emplaced on Yuza Dake. Twenty more men were wounded in the dawn of 11 June, when at 0400, the mounted an unsuccessful Japanese counterattack. For the next two days, 1/1 waited on Yuza Hill for the 96th Division infantry to reduce the escarpment to the east. The Marine battalion had little trouble in maintaining its hill position despite the persistent Japanese artillery fire harassing it the entire time.

While the 1st Battalion fought to gain its objective on the 10th, 2/1 with the help of armor support successfully cleaned the enemy out of the commanding ridge between Tera and Yuza. The next day, because 1/1 had been stymied on Yuza Hill, Lieutenant Colonel Magee's battalion was ordered to capture Hill 69, the commanding terrain feature directly west of Ozato. At 1030, the closely coordinated tank-infantry-artillery attack began when the battalion moved out in a column of companies. Initial progress was rapid, but when the infantry vanguard entered the valley leading to Ozato, well-placed Japanese mortar and artillery concentrations caused many Marine casualties. As the left flank of the spearhead approached Ozato, enemy machine gun and rifle fire began mowing down the attackers.

These mounting losses gradually slowed the momentum of the Marine assault, which the battalion commander attempted to revive by placing a second company in the line of attack to the right of the first. Despite the increasing volume of the massed fires provided by 2/1 supporting arms, enemy fire continued unabated. Disregarding their slowly ebbing strength and the loss of three supporting tanks, the assault units surged forward to capture the objective shortly before sundown. By dark, the battalion had consolidated the position and set in night defense lines from which it repulsed numerous infiltration attempts and blunted one counterattack before 11 June dawned.

In preparation for the many casualties anticipated during the fighting yet remaining, a light plane landing strip was placed into operation approximately 2,000 yards north of Itoman on 11 June. It was noted at the time that, for maintaining morale and obtaining immediate medical treatment for critical cases, "the value of this means of evacuating casualties cannot be overstressed." 33 Now casualties were flown almost directly from medical clearing stations immediately behind the front to hospitals in the rear, a distance of 12 miles, in an average time of 8 minutes. This brief flight obviated a long and often body-racking haul in an ambulance jeep over roads that were practically nonexistent. From 11 to 22 June, VMO-3 and -7 flew out 641 casualties from this strip.34

³³ 1st MarDiv SAR, chap VII, Logistics Anx, p. 9.

³⁴ Ibid.



MARINE CASUALTIES are evacuated by a spotter plane from a temporary airstrip north of Itoman. (USN 80-G-498161)



8TH MARINES landing on Iheya Shima. (USMC 126988)

On the same day the landing strip became operational, Colonel Snedeker's 7th Marines advanced 400 to 1,000 yards against ever-stiffening enemy opposition. The 1st Battalion, having cleared Tera, attacked to gain the high ground immediately south of the village. After mopping up in Itoman, 2/7 pushed 500 yards southward. Confronting the regiment now, approximately 800 yards equidistant from the outskirts of Tera and Itoman, was Kunishi Ridge, to be "the scene of the most frantic, bewildering, and costly close-in battle on the southern tip of Okinawa." 35

BATTLE FOR KUNISHI RIDGE 36

Running from the northeast to the southwest for a distance of perhaps 1,500 yards, the sheer coral escarpment of Kunishi Ridge held Japanese positions which comprised the western anchor of the last heavily defended line in front of Kiyamu. Both the forward and reverse slopes of the ridge were replete with caves, weapons emplacements, and fortified tombs, all of which reinforced natural defenses provided by the complex and difficult terrain features of the ridge itself. In front of the 7th Marines line, a broad valley containing grassland and rice paddies led to this crag and afforded the defenders unobstructed lanes of fire and the attackers little cover and concealment. Approaching tanks would fare no better than the infantry since they were restricted to two routes leading into the objective area—both covered extremely well by Japanese antitank guns. One road followed the coast line; the second cut across the center of the ridge at a right angle, dividing it. (See Map 21.)

Having pushed through Itoman and Tera during the morning of 11 June, 2/7and 1/7 prepared to continue on to Kunishi Ridge. Immediately after midday, tank-infantry teams from both assault battalions moved out towards the objective. Two hours later, withering frontal fire from the ridge, enfilade fire from the yet-uncaptured Hill 69, and accurate artillery concentrations on the tanks forced the attack to a halt. Because of these fires, and more coming from Japanese-held Yuza Dake, the commander of the 7th determined that it would be too costly to continue the attack in the daylight, so at 1447, he ordered the assault forces to withdraw. After making an aerial reconnaissance of the ridge in a low-flying observation plane,37 Colonel Snedeker concluded that a night attack would be the course of action most likely to succeed.38

That afternoon, as the battalions dug in a night defense and prepared to continue the attack on the following day, the two assault battalion commanders were thoroughly oriented on the general

³⁵ Appleman, et. al., Okinawa Battle, p. 451.

³⁶ Unless otherwise noted, the material contained in this section is derived from: 1st MarDiv SAR; 1st MarDiv G-3 Jnl; 1st Mar SAR; 5th Mar SAR; 7th Mar SAR; 7th Mar Hist; 22d Mar SAR, Ph III.

³⁷ Maj John S. Hudson ltr to CMC, dtd 27Mar47.

³⁸ General del Valle had visited Snedeker's CP that day "in order to see how we could break the deadlock, stop our heavy losses and get on with the war. When he suggested a battalion night attack for a limited objective, I agreed." LtGen Pedro A. del Valle ltr to Asst G-3, HQMC, dtd 10ct65, hereafter del Valle ltr 1965.

scheme of maneuver at the regimental CP. Colonel Snedeker decided to attack straight across the valley, using the road leading into the ridge as the boundary separating the battalion zones and the telephone poles bordering the road as a guide. The assaulting battalions were to penetrate the enemy defenses at the point where the road entered the ridge. There the battalions were to peel off to their zones of attack and roll up the enemy's line. Until the hour of attack. 0330, on 12 June, normal artillery fires would be placed alternately on Kunishi Ridge and then Mezado Ridge (500–600) yards southwest of Kunishi), and thereafter only on the latter. In order to maintain deception and guarantee that the enemy would be surprised, the division issued an order prohibiting the use of flares and illumination of any kindexcept in emergencies—after 0245.39

Before the night attack began, however, the Tenth Army decided to employ another type of weapon. Prior to and following the 1 April assault landings. the Japanese on the island had been subjected to a massive psychological warfare effort in which propaganda leaflets were delivered by aircraft and artillery shells. Also, Japanese-language broadcasts were directed at the enemy over loudspeakers placed near the front lines.40 For a period of several days preceding 11 June, this war of paper and words had been accelerated and an emphasis placed on the hopelessness of the Japanese position and the futility of continued fighting. Both the leaflets and the broadcasts called upon General Ushijima to surrender.

On the afternoon of 11 June, General Buckner sent a Tenth Army reception party, fully empowered to negotiate with any Japanese parley group, to the 2/7 observation post overlooking Itoman. At 1700, all American firing ceased in the 7th Marines zone in dubious but hopeful anticipation of an enemy party bearing white flags. No such group appeared, although six Japanese soldiers did surrender about an hour later to Marines in the lines. The battlefield's unnatural silence was shattered at 1804 when hostile mortar fire fell on the surrender point and American artillery resumed fire on Kunishi in answer.41

Both battalions were poised to attack Kunishi Ridge with one company leading the assault. At H-Hour minus 1 (0230), Companies C and F proceeded to assembly areas and contacted each other on the line of departure. At 0500, when reinforcing Companies B and G moved out in their trace, the two assault units had already reached the crest of the ridge, achieving complete surprise. Company C, for example, destroyed several small enemy groups in the act of preparing their breakfasts.

^{39 1}st MarDiv G-3 Jnl, 11Jun45.

⁴⁰ Tenth Army AR, chap 11, pt II, p. 21.

⁴¹ 1/7 SAR, p. 20. General Ushijima did not immediately receive the message affording him an opportunity to surrender to General Buckner. It arrived at Thirty-second Army head-quarters on 17 June, a week after it first had been dropped behind Japanese lines. Colonel Yahara stated that this was the normal amount of time required for a message to be passed from the front to the rear at this stage of the campaign. Yahara Interrogation. Upon delivery of the Buckner communique, "Cho and Ushijima both laughed and declared that, as Samurai, it would not be consonant with their honor to entertain such a proposal." Shimada Interrogation.

At daybreak, while en route through the valley to reinforce the Marines digging in on the ridge, intense enemy fire caught the two follow-up companies and pinned them down. It became painfully apparent that the Japanese defenders had quickly recovered from their initial setback. In no mood to relinquish their hold on Kunishi Ridge without a lastditch fight, they began lobbing hand grenades on the Marines situated in the forward positions. Here, Company F was consolidating at a point approximately 400 yards due north of Mezado village and was tied in on its left with Company C, whose line was extended some 450 yards to the northeast.

Under the cover of smoke and with the assistance of tanks, the companies stalled in the valley made three attempts to reach the ridge during daylight on the 12th. Meanwhile, the troops already there needed rations, medical supplies, ammunition, and reinforcements; there were wounded to be evacuated also. Tanks attempting to get into firing positions south of Tera to silence the enemy weapons and relieve the companies pinned down were themselves fired upon, and in fact were unable even to leave the cover of the village.

In midafternoon, the Shermans were pressed into service to carry rations and personnel up to the ridge. At 1555, concealed in Tera from enemy observation, the tanks were loaded with supplies and Marines for the trip forward. Before dark, a total of nine tankloads in three runs had carried a reinforced platoon of 54 Marines and critical replenishment items up to the line. By displacing the assistant driver of each tank, it was possible to cram six riflemen inside in-

stead. On arrival at the ridge, men and supplies were unloaded through tank escape hatches and casualty evacuees embarked in their place.

No further trips to the ridge were possible because of approaching darkness. In addition, the road leading to the front lines had caved in under the last tank in the column returning from the third trip. This tank bellied up, and neither the crew nor the casualties inside could leave through the escape hatch. After Marine mortars had fired a smoke cover for the tank, another came alongside to evacuate the troops it held. The disabled tank was then disarmed and abandoned for the night. In all, 1st Tank Battalion vehicles evacuated 22 wounded from the ridge.⁴²

darkness precluding further tank operations enabled the remainder of the 1st and 2d Battalion of the 7th Marines to move to the ridge without incident. In regimental reserve, the 3d Battalion patrolled to the rear and guarded the flanks of the other two. With three companies now up front, each of the two forward battalions extended its lines further. By midnight, the battalion commanders were convinced that their positions were reasonably secure,43 and reassured that "the large amount of artillery support available could destroy any enemy counterattack which might be made against the initial ridgehead. . . . " 44 As General del Valle described it, "The situation was one of the tactical oddities of this peculiar warfare. We were on the ridge.

^{42 1}st TkBn Summary, 12Jun45.

^{43 7}th Mar Hist, p. 30.

⁴⁴ Snedeker ltr 1955.

The Japs were in it, both on the forward and reverse slopes." 45

Patrols from the 1st Marines ranged south along the corps boundary and into the outskirts of Ozato on 12 June. Although furious fighting was then going on in the 7th Marines zone, the 1st encountered relatively little opposition except for sporadic fire from Kunishi Ridge that was placed on cavesealing and mopping-up teams working in the vicinity of Hill 69. On the following day, combat patrols began reconnoitering towards Kunishi Ridge in preparation for a predawn attack scheduled for the 14th.

Throughout the division zone, all efforts on 13 June were concentrated on preparing for this large-scale operation. The incessant cannonading of artillery pieces and naval rifles gave the forces of General Ushijima in the southern part of the island no respite. Two rocket launching craft took positions off the southern tip of Okinawa to rake reverse slope defenses of the *Thirty-second Army*. More than 800 5-inch rockets ripped into the towns of Makabe and Komesu in an hour's time alone.

In the four days following its seizure of Kunishi Ridge, the 7th Marines was somewhat isolated from other friendly ground units by "No Man's Valley," ⁴⁶ the 800-yard approach to its positions. This broad expanse was thoroughly covered by the fire of Japanese soldiers infesting the lower slopes and crests flanking the ridge. Supplies were either paradropped or brought in by tanks. Some air drops fell in the valley, "but

they were in the minority." ⁴⁷ The rest were right on target and fell into a drop zone under Marine control. Sometimes it was even dangerous for the Marines to recover supply containers in these supposedly safe areas because of the many enemy snipers awaiting such targets of opportunity. One Japanese sharpshooter alone killed and wounded 22 Marines before he was finally located and eliminated. ⁴⁸

Despite the inviting target their sheer bulk offered, tanks had to be used and did yeoman work in hauling supplies forward to the ridge. On their return trip, they evacuated casualties, some of whom were strapped to the side of the Shermans and then sandbagged as protection against enemy fire. In the morning of the 13th, a tank dozer constructed a bypass around the place where the road had caved in on the previous day. Upon completion of the detour, the lumbering mediums began shuttling back and forth to the ridge. Some of the tanks placed point-blank fire on enemy ridge positions covering the supply route in the 1/7 zone, and other tanks operated in the 2/7 zone, working over the western end of Kunishi Ridge, On the supply/evacuation runs, tanks lifted some 50 Marines from Company A to reinforce the rest of 1/7 on the ridge. and took out 35 casualties on the return trip.49

During the course of the day, the assault battalions continued consolidating their holdings on Kunishi, and 1/7 sent patrols east along the ridge to contact

⁴⁵ del Valle, "Southward from Shuri," p. 40.

^{46 7}th Mar Hist, loc. cit.

⁴⁷ Snedeker ltr 1947.

^{48 7}th Mar Hist, loc. cit.

^{49 1}st TkBn Summary, 13Jun45.

the enemy and uncover his positions. The battalion advanced only slightly. Japanese smokescreen ob-When a scured Kunishi village to friendly observation. 81mm mortars hammered the area to disrupt enemy activity suspected there. Shortly after twilight, a group of enemy troops was sighted on Mezado Ridge and was quickly dispersed by a heavy concentration of mortar and small arms fire. Marines from 2/7 patrolled along the west coast but were soon pinned down by long-range enemy fire coming from the eastern part of the ridge; they had to be withdrawn under the cover of smoke.

An increasing number of tanks became disabled by the accurate fire of AT guns well hidden in the ridge. A salvo from the main battery of a supporting battleship scored four observed direct hits on enemy emplacements, but did little to subdue other Japanese positions in the area. This particular barrage exploded on targets within 250 yards of friendly troops.⁵⁰

During the night of 13 June, the 1st Marines was ordered to attack the front of Kunishi Ridge in its zone before dawn the next day; H-Hour was set for 0330. Following a 30-minute artillery preparation, 2/1 jumped off with two companies in assault. Despite an earlier division order prohibiting the use of flares by units adjacent to the assaulting force before and during an attack at night, the attack area and the attackers were nonetheless illuminated. Many urgent calls to higher echelons for an immediate ban placed on the

firing of flares proved fruitless.⁵¹ For tunately, the Marines advanced undiscovered by the enemy and initial progress was unopposed. By 0500, two platoons from Company E had reached the topographical crest of the ridge; the support platoon and company head-quarters were stopped well below this point by extremely severe enemy fire.

Half an hour later, Company G had worked one of its platoons up to a point on the ridge where it tied in with the left flank of Company E. At daybreak, increasingly active enemy sniping and intense fire on the flanks and rear of the assault companies served to isolate these platoons from the rest of their battalion. Tanks then rumbled forward to support the beleaguered Marines, whose casualties were mounting rapidly. One company lost six of its seven officers. 52 Because routes to the advance positions were under accurate and direct enemy fire, the mediums were again pressed into action to haul supplies up to the line and carry casualties to the rear, much in the same manner as they had for the 7th Marines elsewhere on Kunishi Ridge. At the end of the day, an estimated 110 wounded Marines had been evacuated by the tanks.53

Even though the enemy attempted to dislodge them, the Marines held onto their tenuous position. After dark, the reserve company was moved up and a perimeter defense was established for the night. Japanese small arms, mortar, and artillery fire, and recurring showers of hand grenades poured on the Marine

⁵⁰ Marginal comment by the battalion commander in 2/7 SAR, p. 9.

^{51 2/1} SAR, p. 15.

^{52 1}st Mar SAR, p. 22.

^{53 1}st TkBn Summary, 14Jun45.

positions throughout the hours of darkness. In addition, the enemy made many attempts to infiltrate all along the line.

As the sun rose on 15 June, 2/1 found enemy pressure to be as constant as it had been the day before, and battalion casualties reaching alarming proportions. Although the tanks continued to carrv supplies and evacuate the wounded, 2/1 critically needed ammunition and rations. A requested air drop scheduled for 0900 was delayed until the middle of the afternoon, and then more than two-thirds of the packs dropped into enemy territory and could not be recovered. The efforts of 2/1 assault companies notwithstanding. Kunishi Ridge was far from secured when 2/5 relieved 2/1 after dark on the 15th.54

Earlier that day, 3/5 55 had relieved 1/1 on Yuza Hill, following which, the latter moved to an assembly area near Dakiton; 3/1 had already set up in the vicinity of Shindawaku. With 2/5 on the line, Colonel Griebel had complete responsibility for the zone formerly held by the 1st Marines.

During the afternoon before 2/5 was to go into the lines, its company commanders were taken by tank to the front lines to make a personal reconnaissance of the area they were to take over. When they arrived at the positions of 2/1, they discovered that the tactical situation precluded a daylight relief. They also found that 2/1 held only a 75-yard section on the crest of Kunishi Ridge, with a portion of the battalion occupying a small pocket on the forward slopes

of the ridge. As a result of this situation, the commanders of 2/1 and 2/5 agreed that the relief should begin only after it had become dark. In order to maintain tight control over the move and prevent matters from becoming confused in the restricted area where the relief was to take place, Lieutenant Colonel Benedict decided to commit only one of his companies initially. The relief of 2/1 was completed at 2030, a half hour after it had begun. The 1st Marines as a whole went into division reserve at 2300, after having been in the division line for 12 straight days during which it suffered nearly 500 casualties.

On the day before fresh troops had joined in the fight for Kunishi, the 7th Marines resumed its grinding advance by "the slow, methodical destruction of enemy emplacements on the ridge, to which the descriptive word 'processing' had come to be applied." 56 The 2d Battalion was ordered to seize the rest of the ridge in its zone and to be prepared to continue the attack to Mezado Ridge. Company A attacked east to seize the remainder of the reverse slope of Kunishi Ridge within the 7th Marines zone. while B and C provided fire support and mopped up behind the assault company. Despite difficult terrain and an unrelenting enemy opposition, Company A succeeded in closing to the outskirts of Kunishi village.

At 1247, Company B was ordered to continue the advance through Kunishi, and then to attack north to secure the forward slope of the easternmost sector of Kunishi Ridge. Although the company passed through the village and

^{54 2/1} SAR, p. 15.

⁵⁵ Lieutenant Colonel Robert E. Hill assumed command of the battalion on 8 June, when 3/5 had been in reserve.

^{56 7}th Mar Hist, p. 31.

began heading for the high ground with only slight interference, withering machine gun fire soon pinned down all but two rifle squads, which were able to climb the height. Once the Marines had gained the crest of the ridge, the Japanese launched a strong counterattack, forcing the squads from their temporary holding. The company as a whole then withdrew to lines held the previous night.

To the right of 1/7, the 2d Battalion was subjected to increasingly intense enemy fire despite suppressive American counter-barrages; 2/7 reported only limited gains that day. At 1530, the logistic and tactical support of the 7th Marines by tanks ended when the armor began assisting the 1st Marines. On the 14th, the tracked vehicles had carried 48 men of the 7th Marines forward and evacuated 160.57

During the following two days, 2/7was supported by naval gunfire, artillery, air, rockets, and 81mm mortars, which mercilessly pounded the enemy. Both gun and flame tanks furnished direct close-in support, but could make no appreciable dent in Japanese defenses. A stubborn enemy notwithstanding, 2/7moved its lines some 500-700 yards to the right and in front of the first high ground leading to the Mezado Hill mass, the division objective after Kunishi.

The 1st Battalion fared no better in its attempt to seize the rest of Kunishi Ridge in its zone on 15 June than it had on the 14th. Notified that 15 artillery battalions were on call for supporting fires, 1/7 moved out at 0945 following an artillery preparation and preliminary

patrolling. Company C attacked directly east along the ridge while B moved through Kunishi village and then turned north towards the high ground again.

Heavy Japanese fire from prepared emplacements prevented the Marines from advancing across the open ground between the village and the ridge line, and Company C was unable to relieve the pressure on B. At 1600, the two units were withdrawn once again to positions held 13-14 June.

During the night 15-16 June, small enemy groups were active in front of 1/7 lines harassing the Marines with small arms fire and lobbing hand grenades into their foxholes. Before dawn on 16 June, the troops on the left (east) flank were pulled back to the west approximately 200 yards to permit a massive artillery preparation on the objective which had stymied 1/7 the preceding two days. An extremely heavy concentration of artillery, mortar, and rocket fire drummed that day's target for nearly three hours before the assault forces jumped off. By 1345, 1/7 had completely seized the rest of the ridge in its zone and immediately began mopping up and consolidating its newly won ground. Shortly thereafter, battalion troops "repeatedly encountered and destroyed numerous groups of the enemy wandering through the town of Kunishi in a confused, disorganized, and bewildered state. It was evident that the end was not far off." 58

One other major accomplishment that afternoon was the capture by Company A of "The Pinnacle," a particularly difficult enemy strongpoint situated so that

^{57 1}st TkBn Summary, 14Jun45.

^{58 7}th Mar Hist, p. 32.

it could be neither destroyed nor neutralized by any type of support weapon immediately available. It was in this area that the enemy sniper who had shot 22 Marines earlier was hunted down and killed. Approaches to The Pinnacle were swept by Japanese fire, and its seizure by the infantry was slow, tortured, and costly.⁵⁹

To the right of 1/7, the 2d Battalion lines were extended some 400 yards further west to where the battalion held the first high terrain approaching the Mezado hills. This progress was accomplished even while the battalion had sustained heavy casualties and lost its valuable armored support, which fell victim to Japanese land mines and 47mm AT guns. Expert employment of its supporting arms enabled 2/7 to make slight gains on the 16th. For example, salvos from the main battery of USS Idaho were called down on targets located within 400 yards of frontline troops. In addition, air liaison parties controlled air strikes, often consisting of 25-30 planes each, which successfully destroyed stubborn pockets holding up the advance.60

No longer was Kunishi Ridge a major obstacle in the way of the 1st Marine Division, for the terrain that the Japanese had so doggedly defended here, including the approaches to Mezado, had been virtually cleaned out by the end of 16 June. Only that portion of the ridge on the far left of the division, in the 5th Marines zone, still presented some problems. With the reduction of enemy opposition on The Pinnacle, the 7th Ma-

rines was able to make physical contact with the 5th.

As 1st Division troops prepared for the final drive south, mopping up operations on Oroku Peninsula neared an end. Concurrently, General Shepherd's staff drew up plans for the eventual commitment of the 6th Division in the southern front. Initially, the 22d Marines was to pass through right flank elements of the 7th Marines on 17 June to relieve 2/7; 3/7 would come out of reserve to relieve the 1st Battalion. (See Map 21.)

In the 5th Marines zone on 16 June. 2/5 attacked at 0730 and spent the day working over that portion of the regimental area that lay between Kunishi Ridge and Hill 69. At approximately 1800, a reinforced company reached the crest of the ridge and tied in with the left flank unit of the 7th Marines. Bitter. close-quarter fighting had been the order of the day for 2/5, whose assault companies had received continuously heavy small arms fire. Rising casualty figures again required tanks to be employed as evacuation vehicles; this task was in addition to their shuttling ammunition and rations forward. In face of Japanese holding action to its front, 2/5 made slow but steady progress.

Although enemy infiltrators attempted to breach 5th Marines lines during the night 16–17 June, they were thoroughly discouraged. As 2/5 resumed the attack on the 17th, oppressive enemy small arms fire coming from the vicinity of Aragachi in the XXIV Corps zone punished the front and flank of the battalion. Its task was to seize that portion of Kunishi Ridge still held by the enemy. Attacking with a two-company front, the 2d Battalion faced the problem of coping

⁵⁹ Ibid., p. 31.

^{60 2/7} SAR, p. 10.

with Japanese reverse-slope positions and destroying them. To smooth the way somewhat, a rocket barrage was laid on the objective. A short time later, at 1030, tanks moved out and clambered over the ridge route, which had been opened earlier by an armored bulldozer.

Murderous enemy fire criss-crossed the crest of the ridge as 2/5 grimly pushed on. All tanks were pressed into action as armored ambulances once again, but only the walking wounded could be taken inside of the vehicles and evacuated. Stretcher cases presented a serious problem because they could not be taken up through the tank escape hatches, but had to be lashed to their rear decks. Often, wounded were hit a second and third time on their trip to the aid station.

Throughout the afternoon, the volume and intensity of enemy fire as well as the ferocity of the enemy opposition remained undiminished. Tank, artillery, and mortar fire, and the ripple fire of several rocket barrages were directed at suspected Japanese strongpoints and weapons emplacements in an attempt to open the way for Marine tank-infantry teams. At 1700, Lieutenant Colonel Benedict decided to commit his reserve company and further strengthen the assault companies by sending forward 133 replacements, which had been assigned to the battalion three days earlier.61

With this infusion of fresh troops in its line, 2/5 surged eastward along the ridge; by nightfall, the battalion held approximately three-fourths of the 1,200 yards of Kunishi Ridge in the regimental zone. 62 Because the position of the battalion was somewhat precarious, at dusk Colonel Griebel attached Company K, 3/5, to the 2d Battalion with a mission of protecting the battalion rear. At 2315, an estimated company-sized counterattack hit 2/5 positions, but was thoroughly blunted; Company K troops killed the few Japanese that succeeded in penetrating the lines.

On the coastal flank of the IIIAC zone. 6th Division Marines had become fully involved in the drive to the south by the end of 17 June. Moving forward during the afternoon of the previous day to relieve 2/7, the 1st and 3d Battalions of the 22d Marines attempted to cross the vallev between Itoman and Kunishi, but were forestalled by the severe enemy fire covering this route. Forced to turn back to their previous positions, the two battalions waited until dark to begin the relief.63 The uneventful passage of the lines began at 0300, 17 June, and by dawn assault elements were in jump-off positions at the base of the northern slope of Mezado Ridge, prepared to attack at 0730 in coordination with 3/7 on the left.

An artillery, naval gunfire, and air bombardment of Mezado Ridge, and of Hill 69 64 and Kuwanga Ridge beyond it, preceded the attack. Once the fires had lifted, the 22d Marines moved out with

⁶¹ 2/5 SAR, p. 21. On 11 June, the division received 369 officers and enlisted from the 55th Replacement Draft, which arrived that day. With the arrival of the 62d Replacement Draft five days later, the division absorbed 295 more Marines. 1st MarDiv SAR, PersAnx, p. 7.

^{62 2/5} SAR, loc. cit.

^{63 7}th Mar Hist, p. 32.

⁰⁴ This is not to be confused with the Hill 69 west of Ozato, or the Hill 69 east of Mezado.

two assault battalions abreast—3/22 on the left. Machine gun and intermittent mortar fire paced the advance up the slope of the ridge, but as the morning wore on, the Marine progress became increasingly difficult in the face of stiffening resistance.

To support the attack of 1/22, 6th Division tanks moved around the right flank of the regiment and through the water towards an off-shore reef to gain firing positions commanding direct observation of the caves on the western tip of Mezado Ridge. As one armored platoon began to negotiate the route, the unexpected depth of the water prevented it from working its way forward far enough to enfilade the ridge, and its tanks were forced to deliver supporting fire from the most advanced points that they had been able to reach. 65 Tank weapons could not suppress the heavy machine gun fire coming from the reverse slope of the hill mass holding up 1/22. As a result, the battalion was unable to gain more than a foothold on the forward slope of Mezado Ridge until 1700, when it positioned two companies on the crest of the ridge for night defense.

Inadequate maneuvering room to the front also limited the employment of supporting armor. Besides the flank route through the water, the only other suitable tank road ran through a rice paddy which had been cratered in four places and heavily mined as well. Once the mines were removed or neutralized, tanks lumbered up to these craters and dumped into them bundles of large logs that had been attached to their front slope plates. Tanks and logs instead of

dump trucks and fill dirt were used to plug the craters because only armored-plated vehicles could weather the severe enemy fires.

After two craters in the road had been filled, it was discovered that the approaches to a small bridge further up the road had been mined. Sniper and machine gun fire prevented engineer clearing teams from neutralizing the mined area, and the road project was abandoned temporarily. Nonetheless, the tanks advanced as far forward as possible to deliver overhead supporting fires.

By noon, 3/22 had secured the highest point on the ridge and maintained the momentum of its attack to clean out the town of Mezado as well. Before dusk, the battalion had captured the key terrain around Hill 69 and was in command of the ground overlooking the next objective, Kuwanga Ridge. With the exception of an attempted enemy counterattack in the sector of 1/22 at 2210, a generally quiet night was passed by the 22d Marines.

When 1st Division troops jumped off on the 17th, 3/7 attacked in a column of companies, Company K leading, to take the Hill 69 east of Mezado. Company I maintained contact with the 22d Marines, and Company L took up positions to protect the left flank of K. Following an unopposed 1,400-yard drive across the plateau just east of Mezado to seize Hills 69 and 52, 3/7 halted for a short time to reorganize, and then attempted to continue the drive to the crest of Hill 79—the last remaining barrier before Makabe. Heavy Japanese fire from positions on the high ground commanding the Kuwanga-Makabe road forced the

^{65 6}th TkBn SAR, Ph III, p. 20.

battalion to dig in for the night before it could gain the hill. Once dug in, 3/7 Marines quickly organized to blunt all enemy attempts to infiltrate and counterattack in the darkness.

When the Japanese 22d Regiment did launch its counterattack, it was directed against 1/22. This determined effort born of despair was doomed from its inception because that portion of the enemy regiment scheduled to exploit the counterattack had been almost completely destroyed that afternoon. In effect, the near annihilation of the 22d Regiment meant that the left flank of the Japanese outpost line had all but collapsed, and that the 32d Regiment, holding positions near Makabe, was faced with the threat of having its left flank rolled up.66

The Marines were prepared to turn this threat into reality by exploiting the successes of 17 June with the commitment of fresh troops into the battle on the next day. While the 7th Marines finished "processing" Kunishi Ridge, the 8th Marines (Reinforced), commanded by Colonel Clarence R. Wallace, prepared to relieve 3/7 to continue the attack southward. Before the dawn of 18 June, this 2d Marine Division infantry regiment, now attached to the 1st Division, entered the lines.

IHEYA-AGUNI OPERATIONS 67

After its feint landings on the southeastern coast of Okinawa on L-Day and L plus 1, the 2d Marine Division remained on board its transports which steamed in the vicinity of the target area until 11 April. On that date, the Demonstration Group set out for Saipan, arriving there four days later. On 14 May, CinCPac ordered the division (less one RCT) detached from the operational control of the Tenth Army and designated it as the area reserve under control of CinCPOA. In addition, General Watson received an alert for his division to conduct Phase III(d) of the ICEBERG Plan, the landing on Kikai Jima. Once captured, this small island north of Okinawa was to be utilized as a northern outpost for the Ryukyus area, and was to base four fighter groups, two night-fighter squadrons, and one torpedo-bomber squadron.68 The 8th Marines (Reinforced) remained under the control of General Buckner for the impending landings on Iheya and Aguni Shimas, and was ordered to reembark immediately.

For the entire month after its arrival at Saipan, the division remained on board the transports. A warning order for the Kikai invasion had been issued on 6 May,⁶⁹ but this alert was reduced in urgency four days later by a message that indicated that Phase III(d) might not be conducted. With the arrival of the 14 May message releasing the division from Tenth Army control, the Marines began unloading and rehabilitating their equipment ashore in preparation for the time when it was to be

⁶⁶ Okinawa Operations Record, p. 134.

⁶⁷ Unless otherwise noted, the material in this section is derived from: Tenth Army AR; 2d MarDiv WarDs, Apr-Jun45; Combat Team 8 AR, Iheya-Aguni Operations, n.d., hereafter

⁸th Mar AR, Iheya-Aguni; Combat Team 8 AR, Okinawa Operation (11-22Jun45), n.d., hereafter 8th Mar AR.

⁶⁸ USAFMidPac G-5 Hist, p. 245.

⁶⁰ Ibid., p. 258.

ordered to mount out for Kikai. On 3 June, the landing was deferred for an indefinite period, and on the 19th, the 2d Marine Division (less RCT 8) was released from its role as Ryukyus area reserve and reverted to the control of FMFPac.

Once again, on 24 May, the 8th Marines departed Saipan headed for Okinawa; its eventual target, the islands of Iheya and Aguni. Because of the heavy damage that had been sustained by the fleet and especially the radar pickets during Kamikaze raids, early in May Admiral Turner asked General Buckner to begin a study of outlying islands to determine where long-range radar and fighter director facilities could be installed. Resulting from this study was the decision that Tori, Aguni, Iheya, and Kume Shimas could be captured in that order. A special landing force, a reinforced company from the 165th Infantry, made an unopposed landing on Tori on 12 May and a detachment from Air Warning Squadron 1 began operations almost immediately. (See Map 22.)

Since the Okinawa campaign was now reaching a crucial stage, General Buckner believed that the forces already committed in the fight southward should not be diverted to such secondary actions as the proposed landings on the other outlying islands noted above. He requested, therefore, that the reinforced 8th Marines be returned to Okinawa to effect the Iheya-Aguni landings. Brigadier General LeRoy P. Hunt, ADC of the 2d Marine Division, was designated the landing force commander for these operations. Flying to Okinawa with key members of his staff on 15 May, General Hunt spent the 16th and part of the 17th

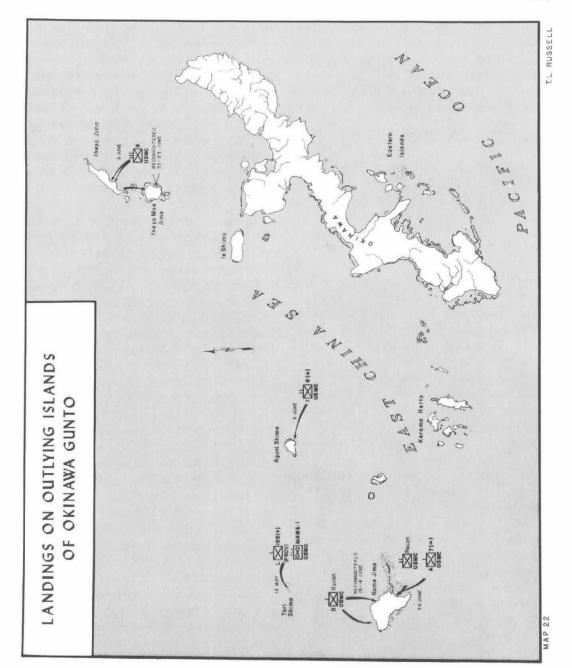
conferring with Tenth Army staff officers about the proposed operation plan. By 30 May, when the 8th Marines arrived at Okinawa, a complete naval gunfire and air support schedule had already been established, and detailed contingency plans drawn up to meet any situation that might arise from enemy sea or air action.

The attack force, commanded by Admiral Reifsnider, steamed from the Hagushi transport area early on 2 June and set a course for the target, located 15 miles northwest of Hedo Misaki. The bombardment prior to the H-Hour of 1015 proceeded as scheduled; 70 2/8 and 3/8 landed on Iheya 27 minutes later. 71 Neither enemy opposition nor enemy troops were encountered. The Marines only found some 3,000 confused but docile natives who were taken under tow by military government teams supplied by the Tenth Army Island Command. Late in the afternoon of the 3d, the troops began general unloading and the island was officially declared secure the next day.

The landing on Aguni Shima, 30 miles west of Okinawa, was delayed until 9 June by inclement weather. On that day, 1/8 went ashore under circumstances similar to those found at Iheya. The only Marine casualties of the two amphibious assaults were sustained at Iheya; 2 Marines were killed and 16 wounded by aerial rockets and short rounds of naval gunfire. In accordance with the instructions it had received from Tenth Army before the operation, the 8th Marines stood ready for im-

⁷⁰ ComPhibGru 4 AR, Iheya-Aguni, Ser 0327, dtd 3Aug45, pt VI, p. 8.

⁷¹ Ibid., pt I, p. 1.



mediate commitment on Okinawa upon completion of the two landings. When fresh units were needed for the final thrust against the Japanese dug in on Kiyamu Peninsula. Colonel Wallace and his troops were available.

THE FINAL PUSH 72

By 4 June, the remnants of the *Thirty*second Army had fully manned the outpost line of Kiyamu Peninsula. Concentrated in this area were approximately 30,000 Japanese troops, distributed as follows: 24th Division and attachments. 12,000; 62d Division and attached units, 7,000; 44th IMB and attached units, 3,000; 5th Artillery Command and attached units, 3,000; and troops attached directly to Thirty-second Army Headquarters, and the command itself, 5,000. "Attrition during retirement operations," 73 was the official Japanese explanation for the 20,000-man differential between their estimated strength figure of 50,000 in late May and the total number of effectives available at the beginning of June.

Of General Ushijima's remaining forces, approximately 20 percent were survivors of the original, first-rate infantry and artillery defense garrison; the rest were either untrained rearechelon personnel or *Boeitai*. Leading this motley force at battalion level and above were many of the original senior commanders who had remained alive and were still capable of arousing a

fighting spirt in their men.

Their unflagging belief in a final Japanese victory was unrealistic in view of the alarming losses of weapons and equipment that the Thirty-second Army had sustained since the American landing on 1 April. Hand grenades and explosives either were in short supply, or in the case of some units, non-existent. Only 20 percent of the original number of heavy machine guns owned by the army remained, and few of its heavy infantry cannon and mortars were still firing. Although the army ammunition supply along with 2 150mm guns, 16 150mm howitzers, and 10 antiaircraft artillery pieces had been transported south to Kiyamu when Shuri was abandoned, the stock levels of artillery ammunition precluded more than 10 days of sustained firing.

Despite these outward signs of its imminent defeat and impoverished condition, the belief held by General Ushijima's army in ultimate victory was derived from deep-seated tradition, strongly enforced discipline, and the historically pervasive influence of Japanese military doctrine throughout the Empire. These intangibles, almost completely alien and incomprehensible to Americans, promised that Kiyamu Peninsula was not to fall and the battle for Okinawa was not to end before a final, violent climax.

Influenced by the location and relative strength of enemy strongpoints facing the Tenth Army, and the availability and status of his assault forces, General Buckner had shifted the corps boundary west on 4 June. In the now-narrower IIIAC zone, General Shepherd's division sought to capture the Oroku Pen-

⁷² Unless otherwise noted, the material contained in this section is derived from: CTF 31 AR; Tenth Army AR; XXIV Corps AR; 7th InfDiv AR; 77th InfDiv OpRpt, Okinawa; 96th InfDiv AR; Okinawa Operations Record.

⁷³ Okinawa Operations Record, p. 122.

insula while the 1st Marine Division was to cut off the peninsula from the rest of the island, capture Itoman, seize both Kunishi and Mezado Ridges, and drive to Ara Saki, the southernmost point of the island. The assignment given XXIV Corps included the capture of the Yuza Dake-Yaeju Dake Escarpment as a primary objective. On line facing this foreboding terrain were the 96th and 7th Divisions.

Nearly two weeks of punishing and brutal fighting were to ensue before the two army divisions could eliminate all enemy resistance in this Thirty-second Army defense sector. (See Map IX, Map Section.) XXIV Corps units spent the period 4-8 June in regrouping and attempting to gain favorable jump-off positions for the attack on the escarpment on the 9th. All supporting arms were employed to soften the wellorganized enemy defense system. Armored flamethrower, tank, assault gun, and artillery fires were added to the point-blank blasts of experimental 57mm and 75mm recoilless rifles 74 in an effort to reduce the natural bastion.

The defense of the Yuza Dake-Yaeju Dake outpost line had been assigned to two units. Guarding the escarpment from Hill 95 on the east coast to Yaeju Dake was the 44th IMB; the remainder of the high ground, including Yuza Dake, was the responsibility of the 24th Division. Added to the tenacious determination of the foe was the natural, fortress-like quality of the terrain he guarded. This combination enabled the Japanese to defend the Yuza Dake area with only one regiment, the 89th.

Facing the 7th Division were enemy troops who compared unfavorably with the veterans defending Yuza Dake. Coming from miscellaneous shipping engineer, sea raiding, mortar, and line of communication units, the soldiers were loosely organized into provisional infantry regiments and put into the 44th IMB line. The vital Hill 95-Nakaza Valley area was held by survivors of the Independent Mixed Regiment, 15thwhich first began to give way under the repeated pounding of the 7th Division attack. General Arnold's soldiers relentlessly pushed forward on 11 June, the second day of the all-out corps assault on the escarpment, and threatened the rest of the Thirty-second Army line by breaking into the 44th IMB defenses. An attempt by General Ushijima to shore up this section of his rapidly crumbling outpost by committing jerrybuilt infantry units comprised of service and support troops proved to be "as ineffective as throwing water on parched soil." 75

The 89th Regiment continued to withstand the inroads of 96th Division in-

⁷⁴ These newly developed weapons had been sent to Okinawa in late May by the War Department for test firing under combat conditions. After the limited supply of ammunition accompanying the weapons had been expended, air shipments of the special ammunition were rushed to the island in time for employment by XXIV Corps units at the escarpment. Field commanders who had the opportunity to use these weapons were unanimous in their praise and recommended that the recoilless rifle be adopted as a standard infantry weapon. According to the former commander of the 7th Marines, these weapons "... could have been used to great advantage by the 7th in its seizure and processing of Kunishi ridge. They were asked for but the reply came back [that] all their ammunition had been used up." Snedeker ltr 1965.

⁷⁵Okinawa Operations Record, p. 129.

fantry on 12 June, but this day marked the beginning of the end for the 44th Independent Mixed Brigade. Although it had been reinforced with two battalions from the 62d Division as a result of the brigade commander's urgent pleas, the time for decision was already past, as was the chance for these newly committed units to affect the ultimate course of the battle.

Clear weather on 13 June, following a night of abortive enemy counterattacks, permitted General Hodge to employ fully all of his supporting arms. Units of the 62d Division attempting to reach and revive the hapless 44th IMB were themselves blasted by American air, artillery, and naval gunfire. Although the 89th Regiment—reinforced by the 24th Reconnaissance Regiment still maintained its hold on Yuza Dake, its rear and flank were threatened this day by the impending penetration sout of Yaeju Dake. (See Map X, Map Section.) Further advances on 14 June forced General Ushijima to commit the 13th Independent Infantry, which was almost immediately smashed by 7th Division troops. Also committed and destroyed on the 14th were the remaining reserve battalions of the 62d Division.

Elsewhere, as Japanese positions began to give way under the pressure of the American onslaught, *Thirty-second Army* headquarters lost all contact with the 15th IMR—the last infantry element of the 44th IMB able to maintain unit integrity. To stave off the last stages of a crushing defeat, General Ushijima ordered the 62d Division into the deteriorating Japanese line from reserve positions southwest of Makabe, but a savage lashing from American artillery,

naval guns, and air-delivered napalm and bombs thoroughly disrupted the deployment. Few, if any, of the enemy troops arrived at their destination.

The 96th Division took advantage of this confused situation to rush its infantry through the Yuza Dake perimeter. On the left, the 7th Division surged down the coast. By the end of 17 June, XXIV Corps regiments held firm control of all commanding ground on the Yuza Dake-Yaeju Dake Escarpment. Compressed between the front lines of the corps and the southern tip of Okinawa were the remnants of the Thirty-second Army—a hodge-podge of units and individuals from the 62d Division, 44th IMB, and 24th Division. Before the island had been secured by the Tenth Army, most of these Japanese troops would die violently in a forlorn attempt to protect the headquarters of General Ushijima.

DEATH OF AN ARMY 76

The death throes of the *Thirty-second* Army became even more obvious as the Tenth Army advanced against steadily lessening resistance on 18 June. Although most sections of the Japanese line proved softer than before, two isolated centers of opposition developed during the day—one around Medeera and the other in the area of Mabuni. The first was held by the remnants of the

To Unless otherwise noted, the material in this section is derived from: CTF 31 AR; Tenth Army AR; IIIAC AR; XXIV Corps AR; 1st MarDiv SAR; 6th MarDiv SAR, Ph III; 7th InfDiv AR; 77th InfDiv OpRpt, Okinawa; 96th InfDiv AR; 4th Mar SAR, Ph III; 5th Mar SAR; 8th Mar AR; 29th Mar SAR, Ph III; Okinawa Operations Record.

24th Division, and the second, around Hill 89, was defended by elements of the headquarters and troops of the remaining Thirty-second Army units. (See Map 16.)

Leading the 1st Marine Division attack was the 8th Marines, which had relieved the 7th Marines the previous night. At 0730, 2/8 (Lieutenant Colonel Harry A. Waldorf) jumped off from Mezado Ridge to head south and occupy a line west of Makabe from which it could launch a "quick decisive thrust" to the sea.77 Light machine gun and rifle fire, later mixed with sporadic mortar and artillery rounds, hit the left front and flank of the battalion as it made a rapid 1,400-yard advance to cap its first day in the lines. By dark, the battalion had secured its objective and began digging in for the night. Since its left flank was well forward of 1/5, Company B, 1/8, was attached to fill the gap.

Early on 18 June, General Buckner had gone forward to witness the fighting, and "probably chose the 1st Division front on this date because he wanted to see the 8th Marines in action," as he thought well of the regiment.⁷⁸ As General Oliver P. Smith recalled:

On his way to the front [to the 3/8 OP], General Buckner met Bob Roberts (Colonel

Harold C. Roberts, commanding Officer of the 22d Marines). Roberts urged General Buckner not to go to the front at this particular point as the rapid advance had bypassed a good many Japanese, and, further, there was considerable flanking fire coming from the high ground in front of the 96th Division. General Buckner did not heed this advice. (Roberts was killed an hour or so later on another part of the front.) The General got up on a ridge where Lieutenant Colonel Paul E. Wallace [commanding 3/8] had an OP. Tanks and infantry were operating ahead. A rifle company was on the ridge preparing to move forward. General Buckner took position behind two coral boulders separated by a slit through which he could look. His position was slightly forward of the crest. He had not been in this position long when a Japanese 47mm shell hit the base of the boulders. The first shell was followed by five more in rapid succession. Either a fragment of the first shell or a piece of coral rock thrown out by the detonation hit General Buckner in the chest. This wound was mortal. Hubbard [General Buckner's aide], with the assistance of others in the vicinity, dragged General Buckner over the crest to a defiladed position. A Navy hospital corpsman was there and a doctor arrived within three minutes. Plasma was available, but the General had lost blood so rapidly that plasma could not save his life.79

Upon being informed of General Buckner's death, Brigadier General Elwyn D. Post, Tenth Army Chief of Staff, sent a message to CinCPOA reporting the death. In addition, General Post, knowing General Buckner's expressed desires concerning the succession of command, recommended in the message that General Geiger be designated the new Tenth

⁷⁷ LtGen Pedro A. del Valle ltr to CMC, dtd 9Mar55, hereafter del Valle ltr 1955. "When General Geiger gave me the 8th Marines, a fresh regiment at full strength, I conferred with Colonel Wallace and we agreed upon his leapfrog attack, 3 battalions in column, with limited objectives, while I would cover his flanks with my exhausted troops. This was the 'coup de morte' [death blow] which broke the remnant of the 32d Japanese Army." del Valle ltr 1965.

⁷⁸ Smith, Personal Narrative, p. 135.

⁷⁹ Ibid.

Army commander.80 On 19 June, General Geiger was appointed a lieutenant general and was officially designated Commanding General, Tenth Army (CTF 56), the same day, making him the senior officer present on Okinawa. This was the first time that a Marine officer had commanded a unit of this size. General Joseph W. Stilwell, U. S. Army, former deputy commander of the Southeast Asia Command, arrived on the island at 0700, 23 June, succeeding General Geiger the same day.81 after the Marine general had successfully directed the final combat operations on Okinawa.

Early in the morning on which General Buckner died, the 5th Marines was to take Hill 79, northwest of Makabe. At dawn, 1/5 moved out around the western nose of Kunishi Ridge and then south through the 8th Marines zone in order to get into positions to jump off at

0730.82 As soon as the attack began, the assault units were pinned down by fire coming from the objective and unable to move until 1100, when tanks arrived and rumbled into support positions. A coordinated tank-infantry assault was launched soon after, and the Marines were on the hill by noon. Following in the wake of the attack was 3/5, up from reserve, which moved into support positions behind the 1st Battalion for night defense.


Enemy AT fire forced the Marine tanks to operate cautiously, but did not slow them down. Artillery-delivered smoke on a suspected antitank gun position on Hill 81 just north of Makabe blinded the enemy gunners and permitted the Shermans to operate without being fired upon. Other AT guns were destroyed during the day after having been spotted from the air by an experienced tank officer, who was flown over the battlefield for that purpose.83 By dark, 1/5 had gained the lower slopes of Hill 79 with armored assistance, but could not advance beyond that point because of heavy enemy fire from high ground in the 96th Division zone and Hills 79 and 81. At the end of the day, tank-infantry teams from 2/5 eliminated the last large pockets of enemy

⁸⁰ Ibid., pp. 135-136. During the planning phase of ICEBERG, General Buckner stated that a second-in-command of the army should be designated prior to the operation, and that he felt General Geiger capable of handling a field army. A letter recommending this appointment was sent to CinCPOA—the strategic commander of the area in which the operation was to be held-via Lieutenant General Robert C. Richardson, Jr., the Commanding General, U. S. Army Forces, Pacific Ocean Areas. The latter returned the letter with a note stating that this assignment was one for the War Department to decide. No further action was taken until the time of General Buckner's death. Ibid., pp. 34-35. The right of Admiral Nimitz to make this assignment evolved from the fact that the Tenth Army, Task Force 56 for the Okinawa campaign, was a task unit within the Fifth Fleet, and not under the control of General Richardson's command.

⁸¹ LtGen Merwin H. Silverthorn comments to HistBr, HQMC, dtd 25Oct65.

⁸² The right (east) flank of the 5th Marines had been exposed by the rapid advance of the 8th Marines. Therefore, "the battle-weary and decimated infantry of the 1st MarDiv had to be employed in attacking the various hill positions along the [eastern] flank simply to cover it... We knew that the XXIV Corps could not keep up with the penetration executed by fresh troops, so we planned our maneuver to provide for this expected contingency." del Valle ltr 1955.

⁸³ Ibid.



MARINE TANKS shelling positions in the south, where the enemy is holed up in a last-ditch stand. (USMC 126411)



COOPERATIVE PRISONERS call upon other Japanese to surrender. Note man at water's edge preparing to swim out to the LCI. (USA SC209533)

310-224 O - 69 - 24

resistance on Kunishi Ridge, and dug in on commanding ground for the night.

In the 6th Marine Division zone, 2/22 passed through the lines of 3/22 on 18 June to attack Kuwanga Ridge. Moving rapidly ahead despite steady automatic weapons fire, the battalion gained a foothold on the high ground and began simultaneous drives to the east and west to clear the ridge of enemy. Although fired upon by rifles, machine guns, and mortars, the battalion possessed the greater part of the ridge before midafternoon. At this time, General Shepherd saw that the understrength 2/22 was spread too thinly over the 1.800yard-wide ridge to withstand a concerted enemy counterattack, ordered the 4th Marines to attach one battalion to the 22d for night defense: Colonel Shapley ordered 3/4 forward.

The other two battalions of the 22d Marines spent the day hunting down and destroying numerous enemy groups infesting the reverse slopes of Mezado Ridge. Forward observation posts became especially plagued by all sorts of fire coming from these bypassed Japanese soldiers. Colonel Roberts, the regimental commander of the 22d Marines, was killed at his OP by sniper fire at 1430. The regimental executive officer, Lieutenant Colonel August Larson, assumed command.

Assault forces of XXIV Corps also made important gains on the 18th. The 96th Division push on Medeera positions from the east was coordinated with the 1st Division attack on the same objective from the west. The 7th Division continued its drive with a two-pronged attack. One assault element dashed down the reverse slope of Hill

153 to sweep past Medeera and ended its attack at the corps boundary near Komesu. Three battalions abreast spear-headed the second prong of the attack, advancing slowly down the coast towards Mabuni. During the night of 18–19 June, at least 340 Japanese soldiers were killed in attempted infiltrations and scattered attacks all along the Tenth Army front.⁸⁴

With the realization that "his Army's fate had been sealed," ⁸⁵ General Ushijima began spiritual and physical preparations for a *Samurai*'s death. On 16 June, he sent the first of his farewell messages, this a report to *IGHQ* in Tokyo, which read:

With a burning desire to destroy the arrogant enemy, the men in my command have fought the invaders for almost three months. We have failed to crush the enemy, despite our death-defying resistance, and now we are doomed.

Since taking over this island our forces have, with the devoted support of the local population, exerted every effort to build up defenses. Since the enemy landing, our air and land forces, working in concert, have done everything possible to defend the island.

To my great regret we are no longer able to continue the fight. For this failure I tender deepest apologies to the emperor and the people of the homeland.... I pray for the souls of men killed in battle and for the prosperity of the Imperial Family.

Death will not quell the desire of my spirit to defend the homeland.

With deepest appreciation of the kindness and cooperation of my superiors and my colleagues in arms, I bid farewell to all of you forever.

Mitsuru Ushijima 86

⁸⁴ Tenth Army G-2 Rpt No. 86, dtd 20Jun45.

⁸⁵ Okinawa Operations Record, p. 133.

⁸⁶ Inoguchi, Nakajima, and Pineau, *Divine Wind*, pp. 148-149.

Three days later, he sent a last message to all Thirty-second Army units with which he still had contact, congratulating the survivors on having performed their "assigned mission in a manner which leaves nothing to regret" and calling upon them "to fight to the last and die for the eternal cause of loyalty to the Emperor." 87 General Ushijima then directed most of his staff officers to leave the Mabuni command post, to disguise themselves as island natives, and to infiltrate the American lines in order to escape to northern Okinawa. Some of his key advisors, like Colonel Yahara, were assigned the mission of reaching Japan in order to report to Imperial General Headquarters; others were ordered to organize guerrilla operations in the rear of Tenth Army tactical units and the Island Command.88

Despite their having been thoroughly indoctrinated with the tenets of Japanese military tradition, there were some enemy soldiers who did not particularly wish to die for Emperor and Homeland. Psychological warfare teams had interpreters and cooperative prisoners spondast surrender inducements in Japanese over loudspeakers mounted on tanks operating at the 7th Division front and on LCIs cruising up and down the southern coast. These broadcasts

successfully convinced 3,000 civilians to surrender.

A more significant result of these messages occurred on 19 June, for instance, when 106 Japanese soldiers and 283 Boeitai voluntarily laid down their arms and gave up in the face of the 7th Division advance. O At this stage of the campaign, the broadcasts influenced increasing numbers of the enemy to surrender as the conviction that all was lost and their cause was hopeless sank into their war-weary minds.

Their forward progress now slowed by fleeing civilians as well as the entrenched enemy, 7th Division troops, nonetheless, advanced to within 200 yards of the outskirts of Mabuni by nightfall of 19 June. Tanks accompanying the assault infantry placed direct fire on caves fronting Hill 89, not knowing that at that very time, General Ushijima was giving a farewell dinner for his departing staff officers.

Farther inland, on the right of the division zone, 184th and 381st Infantry units drove towards Medeera from the south and east against considerably lessened fire and resistance. Nevertheless, small fanatic groups, defending the complex terrain protecting the 24th Division headquarters, had to be overcome before the major objective could be seized. To the northwest of Medeera, 96th Division soldiers pushing towards Aragachi from the north found the same enemy reluctance to withdraw, encountered elsewhere along the Tenth Army front, before they could reach the high ground overlooking the village. While observing the 384th Infantry fighting

⁸⁷ Okinawa Operations Record, p. 134.

 $^{^{\}rm ss}$ Yahara Interrogation; Shimada Interrogation.

so Commenting on this after the campaign, the 6th Division noted that "By far, the most potent propaganda messages are those composed by local civilians and prisoners of war, and the most satisfactory broadcasts are those in which such persons are utilized." 6th Mar-Div SAR, Ph III, chap VI, p. 13.

⁹⁰ Tenth Army G-2 Rpt No. 86, dtd 20Jun45.

to gain these heights, the ADC of the 96th Division, Brigadier General Claudius M. Easely, was killed by enemy machine gun fire.⁹¹

The advance of IIIAC assault forces on 19 June was highlighted when the 8th Marines completely penetrated Japanese defensive positions to reach the sea. Less successful, however, were the efforts of the 5th Marines in a day-long attack on Hills 79 and 81. With a company of tanks in support, 1/5 jumped off at 0730 to take Hill 79 first and then 81. Despite the direct fire placed on the initial objective by the Shermans and M-7s, the battalion was unable to take Hill 79 and was forced to return to positions held the previous night.

As he observed the course of the fighting and judged that neither Hill 79 nor 81 were going to be taken, Colonel Griebel ordered 2/5 to take the latter from the south in order to lift some of the enemy pressure on 1/5. Lieutenant Colonel Benedict's 2d Battalion, which had been relieved on Kunishi Ridge at 1315 that day by 3/7, moved out in a march column at 1515, made a wide swing to the southwest through the 8th Marines zone, and halted at a point some 300 yards southwest of Hill 79 at 1700. Moving out some 15 minutes later, the battalion headed towards Makabe preparatory to attacking Hill 81. As the battalion cleared the southern slope of Hill 79 and began to maneuver across the 1,000 yards of exposed flat terrain lying between that hill and Makabe, the entire column was taken under sniper fire from the hill. Company G, in the

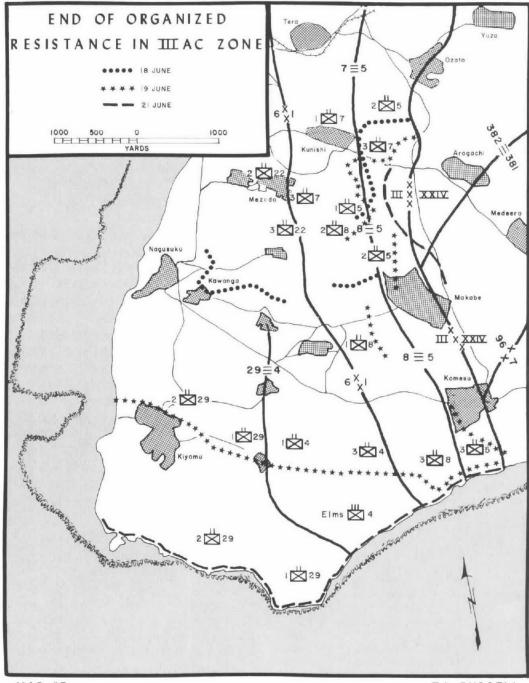
lead, was forced to double time over the entire route in order to reach some cover in Makabe. During this race for life, the company sustained some casualties from the fire as well as 20 exhaustion cases.

To maintain the momentum of the attack, the battalion commander passed Company F through G at 1950 and he himself accompanied the assault platoon, which was pinned down as soon as it attempted to move up the slope of Hill 81. The condition of his men, the lateness of the hour, and the intensity of the enemy fire compelled him to call off the attack and organize his battalion into a defense perimeter near Makabe.

More satisfactory progress in the 1st Division advance was made by the 8th Marines. (See Map 23.) After moving through 2/8 at 0800, 3/8 continued south to attack Ibaru Ridge following an hour-long artillery preparation and a 15-minute smoking of the target. At 1024, the battalion was on the ridge. Quickly it reorganized and resumed its drive by passing Company K, 3/8 reserve, through the initial assault elements more "for the experience rather than for any tactical necessity." 92 By 1634, the entire battalion line was in place on the seacoast in its zone. The 3d Battalion, 5th Marines, which had taken Makabe that morning, kept pace with the rapid 2,500-yard advance of 3/8 and reached the coast in its zone at approximately the same time. With 3/5 attached, Colonel Wallace's regiment took charge of the night defense of the coastal zone, and tied in with the 5th Marines and the 4th Marines along a

⁰¹ Davidson, et. al., 96th InfDiv Hist, pp. 182-183.

^{92 3/8} AR, p. 6, encl to 8th Mar AR.



MAP 23

T. L. RUSSELL

curving line reaching from Komesu to the boundary between the Marine divisions.

The 4th Marines made the major effort of the 6th Division on 19 June, with the 22d Marines mopping up behind. Colonel Shapley's battalions kept pace with the 8th Marines most of the day. but strongly defended enemy positions in the Kiyamu-Gusuku hill mass prevented the 4th from reaching the coast on the 19th. Mortar fire from defiladed emplacements behind the hill, and machine gun fire as well, increased in volume as the 1st and 3d Battalions moved into the low ground leading from Ibaru Ridge to the Kiyamu-Gusuku plateau. With the approach of night, the two battalions dug in at the foot of the steep rise leading to the hilltop. At 1845, 2/4, which had covered the open right flank of the regiment and had taken part in the attack on the ridge, was relieved by 1/29.93

Before moving into the 6th Division line on 20 June, the 29th Marines began

marching south from Oroku Peninsula at 0800 on the 19th. Its former sector was then occupied by the 6th Reconnaissance Company. At 1415, Colonel Whaling received orders to attack immediately in coordination with the 4th Marines. The regiment jumped off from Kuwanga Ridge at 1705 with 1/29 on the left, 2/29 on the right. Moving rapidly against light enemy resistance, the troops reached the Kiyamu-Gusuku Hill mass before dark and immediately tied in with the 4th Marines for the night.

Unperturbed by night-long disorganized enemy infiltration attempts all along its front, the 6th Division jumped off with four infantry battalions abreast -3/4, 1/4, 1/29, and 2/29 from left to right—to take the hill complex on 20 June. Again making the division main effort was the 4th Marines, in whose zone lay Hills 72 and 80, the key terrain features on the objective. Directly in front of 1/4 line of departure was Hill 72, but the battalion could not place enough men on the crest of that height at one time to maintain a solid foothold. Japanese defenders hidden among the brush and boulders lining the narrow approach to the top frustrated all efforts to gain the hill. Tanks attempted to cut a road to the crest from the flank of the position, but this scheme was foiled when an armored dozer was completely destroyed by a satchel charge thrown from a distance of 15 feet. After a day of bitter fighting at hand-grenade range. the battalion dug in for the night at the same place it had been the night before, less than 20 yards away from the enemy on the ridge above.

⁹³ At 1600, a POW revealed that there was an enemy force of about 20 entrenched on the small island approximately 300 yards off Nagusuku, and that these men were armed with mortars and light machine guns, which had fired on the 4th Marines flank that day. Following a short but intense Marine artillery concentration on the islet, five soldiers waded to the mainland and surrendered. One was sent back to induce the others to do the same, but without success. "The answer that came back was a definite no, and also included a remark that was not exactly complimentary." 4th Mar SAR, Ph III, p. 15. A task force, hastily organized from the regimental weapons company, LVT(A)s, and the 1st War Dog Platoon, stormed the island. Five prisoners were taken, 20 enemy killed, and several machine guns and mortars destroyed without a single Marine casualty.

Steep rock cliffs, ranging from 50 to 200 feet in height and covered with heavy undergrowth, faced 3/4. Since a frontal attack was clearly infeasible, the battalion commander sent a company to the left through the 8th Marines zone to take the ridge by attacking up its nose on the east; this sector appeared to be the one most susceptible to attack. Clearing out several bunkers and numerous caves to make way for Company L following in its wake, Company I mopped up the eastern slope while Company L tied in with the 8th Marines in order to extend the battalion's hold on the ridge. By late afternoon, 3/4 held strong positions on the left flank of Hill 72 and was ready to close in on that strong point.

Although it was in regimental reserve when the attack had begun, 2/4 was alerted to support either of the other two assault battalions. At 1040, it was committed on the right of 1/4 with orders to take Hill 80. Attacking with two companies abreast, the battalion reached its objective at approximately 1230, when Company G fought its way to the top against only moderate resistance. Company E, the other assault element, was held up at the base of the hill by an enemy pocket, which the battalion commander decided to bypass, leaving a Company E platoon behind to guard it. At 1520, the two-platoon company passed through the right element of Company G to seize the remainder of Hill 80 from the west. By 1645, all units of the battalion were on the hill and digging in. Possession of Hill 80 gave the battalion terrain commanding the right flank of the stubbornly held Hill 72.

On the extreme right of the division, the 29th Marines advanced to the coast

on 20 June against little opposition except for heavy fire received on the left flank of 1/29 from enfiladed positions on the reverse slope of Hill 72. Later in the afternoon, when General Shepherd decided to envelope the Kiyamu-Gusuku sector from the left (east), he shifted the boundary of the 29th Marines to the east to include all of Ara Saki. The regimental line was then tied in with the 4th Marines for the night. The 29th Marines positions barred escape to the sea from the tip of the island.

On 20 June, psychological warfare detachments on board a LCI equipped with a loudspeaker broadcast surrender inducements to the many civilian and military personnel hiding in inaccessible cave refuges lining the coastal cliffs. A feeling that further resistance was futile as well as a sense of impending doom impelled over 4,000 island natives and some 800 soldiers to heed the message and to surrender. These POWs were then herded through the front lines before dark to stockades in the rear.⁹⁴

By 20 June, 1st Marine Division action centered about Hills 79 and 81. While 1/5 and 2/5 concentrated their efforts

of IIIAC G-2 PeriodicRpt No. 81, dtd 21Jun-45. A large number of the enemy surrendered in the zone of 3/4, which detailed some of its Marines to strip and search the military prisoners. Before they were escorted to the rear, the POWs were employed to distribute the last supply air-drop made during the campaign. 3/4 SAR, Ph III, p. 10; VMTB-232 WarD, Jun45; AirDelSec AR. Some of the supplies in the drop were for 6th Division tanks, also. Pilots flying the mission reported that the tanks were so close to enemy troops that the Marine armor was "obliged to use their flame throwers to keep the Japanese away from the provisions." MAG-33 WarD, Jun45.

in this area, extensive mopping up operations were conducted by the 7th Marines at Kunishi Ridge, the 8th Marines along the coast north of Ara Saki, and 3/5 around Komesu. These exercises added approximately 50 military and 2,000 civilian POWs to those already captured by IIIAC forces.⁹⁵

After 3/5 gave fire support to the 7th Division from positions on Komesu Ridge, its patrols linked up with 1/184 at 1520. Physical contact was not maintained for the night, but both battalions occupied high ground near Komesu and Udo and were able to cover the gap between battalions by fire.

A brief but soaking downpour before dawn turned the roads around Makabe into knee-deep quagmires, and the tanks and M-7s supporting 2/5 were prevented from moving into position until shortly before noon. A more favorable situation existed in the 1/5 zone, where tanks lumbered forward at 0730 to join the infantry in the attack on Hill 79. The battalion commander swung the axis of attack from the northwest to the southeast and assaulted the objective with three companies abreast. By 1300, Company C on the right flank was 75 yards from the hillcrest, while the other two companies, A in the center and B on the left, were destroying snipers and machine gun nests on the hillside with the aid of flame and gun tanks. At 1635, Company A announced that some of its troops were on the hill, but less than two hours later it reported that heavy small arms fire had prevented it from consolidating its slight hold with the few men available;

it was forced, therefore, to withdraw. In possession of most of Hill 79, 1/5 dug in for the night, fully expecting to secure the entire objective the next day.

At 1230, when the 2/5 tank-infantry assault on Hill 81 began, the tracked vehicles reported that road blocks in Makabe denied them passage to the hill. An armored dozer cleared the way by 1400, and tanks moved along the road on the corps boundary to positions where they could fire into the right of Hill 81. The infantry battalion moved to and jumped off from the northern edge of Makabe at 1520 with Companies E on the right, F on the left, and G in reserve. Twenty-five minutes later. Company F was pinned down in the low ground south of the hill; a smoke screen was required to cover the evacuation of casualties. Company E, attacking from the southeast, pushed forward for about 100 yards along the eastern slope of the hill before it too was pinned down. First Company F, and then G was ordered to pass through E and continue the attack. Enemy machine gun and mortar fire pinned down these two companies also. When tanks supporting the attack ran out of ammunition at 1910 and withdrew, the assault companies attempted without success to garner more ground on their own. His troops stymied, the battalion commander pulled them back to more favorable positions for night defense.

To the left, in the XXIV Corps zone, only two strong enemy pockets remained at the end of 20 June. One was centered about the caves containing the *Thirty-second Army* headquarters in Hill 89, and the other was in Medeera and west of the village on Hills 79 and 85, which

⁹⁵ IIIAC G-2 PeriodicRpt, supra.

together with Hill 81 in the 1st Marine Division zone formed the Makabe Ridge defenses. The last courier contact between the two strongpoints was made on the night of 20 June, after the commander of the 24th Division, Lieutenant General Amamiya, urged his soldiers "to fight to the last man in their present positions." ⁹⁶

This exhortation fell on deaf ears for the general had few live men remaining to defend the Medeera sector at the time of proclamation. The 1st Marine Division had just about annihilated the 22d and 32d Regiments during its march to the coast, and the 96th Division had destroyed the 89th Regiment and its reinforcements when taking Yuza Dake and Aragachi. The only troops left to General Amamiya were a motley conglomeration of artillerists, drivers, medical attendants, engineers, Boeitai, and personnel from almost every headquarters unit of the forces that had made up the island garrison on L-Day. Despite the growing numbers of the enemy which surrendered and others who committed suicide, the Tenth Army still had to contend with some Japanese who fought to the last with fanatic determination. An attack to destroy these soldiers holding the Makabe Ridge defenses was scheduled for noon of 21 June.

At 1027 that day, General Shepherd notified the Tenth Army commander, General Geiger, 97 that organized resist-

ance had ended in the 6th Marine Division zone of action. Beginning this last official day of the Okinawa campaign, the 4th Marines enveloped troublesome Hill 72. While 2/4 and 3/4 worked around to the south of the ridge, 1/4 held its position to support the attack by fire. Linking up at 0930, the two assault battalions and supporting armor worked north to the objective, and then drove over its top and down the reverse slope. By 1020, the Marines and both flame and gun tanks were mopping up the last vestiges of enemy resistance on the hill. At the tip of the island, the 29th Marines met only light opposition during its sweep of Ara Saki; Company G. 2/22. attached to 1/29, raised the division colors on the southernmost point of the island later in the day.98

Both the 7th and 8th Marines were assigned the task of flushing out enemy holdouts in the IIIAC zone and of accepting the surrender of an ever-increasing number of soldiers and civilians. Hill 79 was finally taken by 1/5 at 1735; more difficult, however, was the capture of Hill 81.

Although scheduled to jump off at 0900, the attack of 2/5 was delayed until 1104 in order that tank routes could be prepared and so that the battalion could take immediate advantage of a blistering rocket barrage on the hill ob-

[°] Okinawa Operations Record, "Record of the 24th Division," p. 194.

⁹⁷ General Geiger retained command of IIIAC during the period he temporarily commanded the Tenth Army. LtGen Merwin H. Silverthorn comments to HistBr, HQMC, dtd 25Oct65.

os This company thus duplicated what it had done earlier in the campaign when it had been the first unit to raise the same flag over the northernmost point on Okinawa, at Hedo Misaki. Cass, 6th MarDiv Hist, pp. 174-175. It appears as though the 22d Marines had a predilection for securing the extremities of island objectives, for it had done the same thing during the retaking of Guam. Lodge, The Recapture of Guam, p. 154.

jective. 99 The attack plan called for Company E to lead the assault on the hill, and to be followed successively by Companies F and G, which were to be fed in from the left until Hill 81 was taken. Company E encountered only light and scattered small arms fire as it jumped off, and finally fought to and occupied its assigned objective after having destroyed two machine gun positions that had halted it on the way up. Almost immediately, Company F began fighting its way up the slope to the hilltop, burning out and sealing caves along the route. Shortly thereafter, Company G made its tortuous trek up the incline to join the other two at the top, all companies received heavy fire from caves. which honeycombed the enemy position.

The effort to secure the objective was spurred on by information received at the battalion CP of that Hill 81 was the last organized enemy position on Okinawa; this story later proved untrue. After having made several unsuccessful requests for reinforcements, and been ordered in turn to continue the attack with the forces at hand, at 1430 Lieutenant Colonel Benedict was relieved and ordered to report to the regimental commander. He then turned over command of the battalion to his executive officer, Major Richard T. Washburn. At 1500, the commander of 3/5 reported in at the 2/5 OP and assumed joint command of the two battalions; his Company L began moving to Makabe soon after to support the attack on Hill 81.

All companies advanced slowly during the afternoon, and as 2/5 reached the crest of the hill, enemy fire slackened

noticeably. At 1700, all companies reported their portion of the objective secured; all organized enemy resistance in the IIIAC zone had ended.¹⁰⁰

In the XXIV Corps zone, a heavy 4.2-inch mortar concentration on Hill 79 preceded the attack of 305th Infantry elements at 1200. The crew-served weapons organic to the infantry battalions supported the tank-led attack. At 1630, following an afternoon of withering rifle and machine gun fire coming from caves and pillboxes on Makabe Ridge, the infantry launched a final, successful surge to the top of the hill. Before XXIV Corps units could report the end of organized resistance in the army zone, they had to come to grips with a bitter, last-ditch Japanese defense; objectives were captured only after enemy defenders had been killed to the last man. The soldiers first secured Mabuni and then Hill 89. General Buckner's doctrine of "corkscrew and blowtorch" was employed effectively by flame tanks and demolition teams burning and blasting the "palace guard" defending the cave entrances leading to General Ushijima's headquarters. By the end of the day, Hill 89 had been secured, and its inhabitants were frantically attempting to escape a death by entombment.101

^{**} LtCol William E. Benedict ltr to CMC, dtd 27Mar47.

^{100 2/5} SAR, p. 25.

¹⁰¹ It was surprising that there were any Japanese alive in the vicinity of Hill 89 at this point. Discovered earlier in the month, the Thirty-second Army CP had been a prime target for TAF aircraft ever since. On 13 June, for instance, a total of 64 planes—23 from VMF-323, 24 from VMF-441, and 17 from VMF-314—burned and blasted the hill and its environs with 124 napalm bombs and 335 5-inch rockets in less than an hour. ADC IntelSums, Jun45.

After 82 days of bloody and bitter fighting, the rapid advance of the Tenth Army in the final stages of the campaign brought about irrevocable collapse of all major Japanese opposition. General Geiger could thus announce at 1305 on 21 June that the island of Okinawa had been secured by American forces. The official end of the Okinawa campaign was marked by a formal flag-raising ceremony at Tenth Army headquarters at 1000, 22 June, attended by representatives of all units in that command. As described by General Smith: "A large metal flagpole had already been erected at Army Headquarters. . . . The only band available 102 was that of the 2d Marine Aircraft Wing. Prior to playing the National Anthem," 103 the band played "Anchors Aweigh," "The Marines Hymn," and an appropriate Army tune. Brigadier General Lawrence E. Schick, USA, Tenth Army Deputy Chief of Staff, read the official dispatch declaring the end of organized resistance, and General Geiger then gave the signal for the flag to be raised.

Following the official announcement on 21 June of the ending of organized resistance on Okinawa, Tenth Army headquarters began receiving congratulatory messages from statesmen and military commanders throughout the world. Though heartfelt and sincere, none of these commendations to the men who had fought the Battle of Okinawa could match the simple accolade bestowed on Marines of the IIIAC by the commander who had led them, for as General Geiger wrote:

This has been a hard campaign. The officers and men have simply been marvelous. They have carried on day and night, mud and battle, without a murmur and could have continued had it been necessary. They have carried out every mission assigned by the Tenth Army and have broken through every position of the Japanese defenses which stood in their way in a minimum of time. The Marine Corps can ever be proud of the two divisions which fought on this island. The cost has been high, but the time element was essential and I am sure you will be happy to know that the Marines required no urging to attack, attack, and again attack, until the Japanese were completely annihilated. You will never know how I regret leaving the III Corps. 104


¹⁰² Each Tenth Army division had its own band, which participated in the campaign according to the combat functions assigned it by the parent division. None of the bands functioned as musical units until after Okinawa had been secured. During the fighting, the bandsmen performed as stretcher bearers.

¹⁰³ Smith, Personal Narrative, p. 138.

¹⁰⁴ LtGen Roy S. Geiger ltr to CMC, dtd 26Jun45 (Vandegrift Personal Correspondence File, HistBr, HQMC). Shortly thereafter, General Geiger became the Commanding General, FMFPac.



MEN of the Tenth Army pay homage to their fallen leader, Lieutenant General Simon B. Buckner, Jr. (USN 80-G-498161)



SURRENDER of all Japanese forces in the Ryukyus takes place at Tenth Army head-quarters on 7 September 1945. (USA SC211950)

ICEBERG Dissolves

MOPPING UP 1

With his defenses overrun and forces shattered, there was little hope of diverting or lengthening the path leading to the inevitable fate of his *Thirty-second Army*. Lieutenant General Mitsuru Ushijima decided, therefore, to end his life according to the dictates that governed his living of it, the traditional way of the *Samurai*. Joining him in fulfilling his obligation to the Emperor and dying in the symbolic way of *bushido* was the army chief of staff, Lieutenant General Isamu Cho.

Following a meal late on the night of 21 June, Cho and Ushijima composed their last farewell messages and the following valedictory poems written in the classic Japanese style:

The green grass of this isle Withers untimely before fall, Yet it will grow again In the warm spring of the Empire.

Smearing heaven and earth with our blood, We leave this world with our ammunition gone,

Yet our souls shall come back again and again

To guard the Empire forever.2

At noon on 22 June, Ushijima dressed himself in his full field uniform and Cho donned a white kimono on which he had written "The offering of one's life is to fulfill the duties towards the Emperor and the Country. Cho, Isamu." As the two led a party of aides and staff officers out to a ledge at the mouth of the cave headquarters, Cho was quoted as saying, "Well, Commanding General Ushijima, as the way may be dark, I, Cho, will lead the way." Ushijima replied, "Please do so, and I'll take along my fan since it is getting warm." 4

Ten minutes after leaving the cave, first Ushijima and then Cho died in the Japanese time-honored ritual of harakiri. Each in turn bared his abdomen to the knife used in the ceremonial disembowelment and thrust inward; as each did so, there was a simultaneous shout and flash of a sword as the head-quarters adjutant decapitated first one general and then the other. The bodies were then secretly buried in graves prepared earlier. Three days later, 32d Infantry patrols discovered them at the foot of the cliff of Hill 89 where it faced the sea. On the white bedding

¹ Unless otherwise noted, the material in this section is derived from: Tenth Army AR; IIIAC AR; XXIV Corps AR; 1st MarDiv SAR; 6th MarDiv SAR, Ph III; 7th InfDiv AR; 77th InfDiv OpRpt, Okinawa; 96th InfDiv AR; Capt Russell A. Gugeler, USA, The Operations of the 7th InfDiv on Okinawa, 1Apr-22Jun45, 3 vols, n.d., (OCMH), hereafter Gugeler, 7th InfDiv Hist.

² Quoted in Hattori, War History, p. 131.

³ Gugeler, 7th InfDiv Hist, p. 497. The account of the deaths of the two generals in this work was derived from a POW interrogation. The Japanese officer who told this story had learned the details from other prisoners and prepared this account.

⁴ Ibid., p. 498.

cover which served as his winding sheet after death, General Cho had written:

22d Day of June, 20th Year of Showa I depart without regret, fear, shame, or obligations.

Army Chief of Staff, Army Lt. Gen. Cho, Isamu

Age at departure, 51 years.

At this time and place, I hereby certify the foregoing.⁵

On 25 June also, the *Imperial General Headquarters* in Tokyo announced the end of Japanese operations on Okinawa, and, in effect, of the *Thirty-second Army*. IGHQ then put all of its efforts into preparations for the defense of the Home Islands against an anticipated American invasion.

Although the commander and chief of staff of the Thirty-second Army were dead, and many Japanese officers and enlisted men were surrendering, other enemy soldiers both in groups and individually continued a fanatic, lastditch stand until they were destroyed. General Stilwell believed it necessary to eliminate these isolated Japanese pockets to safeguard the Island Command forces that were developing the additional supply, training, airfield, and port facilities required to convert Okinawa into a massive base for further operations against Japan. He ordered, therefore, the Tenth Army to begin an intensive, coordinated mop-up of southern Okinawa on 23 June; 10 days were allotted to this task.

The 1st Marines and 307th Infantry were deployed in a line of blocking positions paralleling the Naha-Yonabaru

highway to bar the way to enemy soldiers who were attempting an escape to northern Okinawa. The American sweep northwards was mounted by the five assault divisions that had made the final drive in the south and had been on line when the war ended; they began the sweep by merely making an about-face in position. As the soldiers and Marines drove towards the Tenth Army blocking positions, they smashed all remaining enemy opposition, blew and sealed Japanese caves, buried all Japanese dead. and retrieved all salvageable enemy and friendly equipment along the way. To coordinate and pace the 10-day sweep. three phase lines were established. Flanking divisions were to guide on the 96th Division as it progressed up the center of the island. General Stilwell retained control of the entire operation.

On 30 June, in less than the time allotted, the mop up was successfully completed. Elements of the 77th Division reduced the final defensive positions of the 24th Division near the ruins of Medeera; the 96th Division thoroughly cleaned out enemy pockets in the Medeera-Aragachi sector; the 1st and 6th Marine Divisions worked over Japanese survivors in the Kiyamu-Gusuku and Komesu Ridges; and the 7th Division did the same to the Hill 89-Mabuni area. Several brief but bloody fire fights flared during the methodical, workmanlike sweep of the objective area when strongly armed enemy bands tried futilely to break through the American line and were smashed.

Results of the sweep indicated that an estimated 8,975 Japanese had been killed and 2,902 military prisoners and 906 labor troops had been added to those

⁵ Ibid.

⁶ Hattori, loc. cit.

ICEBERG DISSOLVES 369

already in Tenth Army stockades. Enemy losses for the entire Okinawa campaign, were placed at 107,539 counted dead and an estimated 23,764 more which were assumed to have been sealed in caves or buried by the Japanese themselves. In addition, a total of 10,755 of the enemy had been captured; some of this number had surrendered. As the Japanese casualty total overall 142.058 was "far above a reasonable estimate of military strength on the island," Tenth Army intelligence agencies presumed that approximately 42,000 of these casualties were civilians that unfortunately killed been had wounded in American artillery, naval gunfire, and air attacks on enemy troops and installations while the natives had been in the proximity.7

American losses were heavy also. The total reported Tenth Army casualty figures were 7,374 killed or died of wounds, 31,807 wounded or injured in action, and 239 missing. There were 26,221 non-battle casualties in addition. The combat divisions alone reported a total of 38,006

casualties of all types.⁸ Between 1 April and 30 June, Army units received 12,277 replacements; Marine units joined 11,147 Marines and naval corpsmen in the same period.

Both British and American naval forces took heavy casualties while supporting and maintaining the Tenth Army. During the 82 days of ground operations, 34 ships and craft were sunk and 368 damaged; 763 carrier-based aircraft were lost to all causes. In addition, 4,907 sailors were killed or missing in action and 4,824 were wounded. At the time that these losses were sustained, ships and ground antiaircraft artillery and planes controlled or coordinated by the Navy claimed the destruction of 7,830 Japanese aircraft and 16 combatant ships.9

In accordance with the planned succession of operational control established for ICEBERG,¹⁰ Headquarters, Ryukyus Area superseded the Tenth Army on 1 July 1945. At that time, General Stilwell became a joint task force commander directly responsible to Admiral Nimitz for the defense and development of all captured islands and the defense of the waters within 25 miles of Okinawa. Concurrently, after

⁷ IntelMono, pt I, sec B, chaps 2, 3. One Japanese source indicated that approximately 75,000 soldiers and 50,000 Okinawan noncombatant civilians were killed during the battle for the island and that half of the survivors were wounded. Okinawa Operations Record, p. 152. A second and more recent Japanese account, contradicting the casualty figures noted above as well as those cited by American sources, stated that about 90,000 Japanese troops and Okinawan volunteers were killed and that there were as many as 150,000 island natives killed. This source said also that slightly more than 7,800 troops had survived the battle, but half of these were wounded. The other half continued to resist from underground positions and by operating as guerrillas. Hattori. War History, p. 132.

⁸ Sources for these figures are the appropriate annexes in the *Tenth Army AR* and the ARs of the combat divisions. See Appendix M for the final compilation by unit of all Marine casualties.

^{**}USSBS Campaigns, p. 331. A Japanese source states that 7,852 aircraft (2,393 Kamikazes) in both Kikusui and smallscale attacks were sent against American forces between 6 April and 22 June. Of this number, 2,258 never returned. Hattori, War History, table facing p. 132.

¹⁰ Tenth Army Tntv OPlan 1-45, Anx 1, p. 4.

CinCPac had dissolved Task Force 31. Admiral Hill and his staff departed for Pearl Harbor and Rear Admiral Calvin H. Cobb took over as Commander Naval Forces, Ryukyus, under General Stilwell. TAF at this time came under the Ryukyus command. All of these forces. and others that were to be sent to Okinawa, were to be commanded by General Stilwell. He was to coordinate and control the massive effort supporting the impending operations against the center of the Japanese Empire. Slated to become a major force in carrying the air war to Japan was the Tactical Air Force.

TAF FIGHTS ON 11

Only five days had intervened between the eighth mass Kamikaze raid of 27-28 May—Kikusui No. 8—and the ninth, which began on the evening of 3 June and lasted until 7 June. As before, TAF fighter aircraft rose from fields on Okinawa and Ie Shima to meet approximately 245 Japanese planes coming from the Home Islands. American pilots and antiaircraft artillery units

claimed a total of 118 enemy planes downed during *Kikusui* No. 9; the Marine pilots of TAF claimed 35 of this number.¹²

At the same time that Generals Cho and Ushijima began their suicide preparations, Japanese pilots flying the final mass Kamikaze raid of the Okinawa campaign arrived over the island, prepared to die according to the philosophy of the Samurai, but in a more modern fashion. Approximately 68 of the 257 aircraft launched in Kikusui No. 10 were suiciders. The first group of raiders appeared over Kerama Retto on 21 June at 1830, and correctly replied to friendly recognition signals.13 One Kamikaze dived headlong into the seaplane tender Curtis to start night-long fires that severely damaged the ship. Shortly after, planes from this flight attacked LSM-59 as it was towing the hulk of decommissioned Barry 14 away from the Kerama anchorage to act as a Kamikaze decoy, and both vessels were sunk.

On 22 June, Marine pilots from MAG-22 were flying a barrier combat air patrol over Amami O Shima, when they were jumped by approximately 60 enemy planes heading for Okinawa along the well-travelled *Kamikaze* air route

¹¹ Unless otherwise noted, the material in this section is derived from: CNO Record; AirIntelBuls, May-Sep45; CTF 51 AR; Tenth Army Tntv OPlan 1-45; Tenth Army AR; TAF WarD, Jun45; TAF PeriodicRpt, Jun45; ADC WarDs, Jun-Jul45; ADC AcftOpAnalysis, Jun45; ADC IntelSums, Jun45; IIIAC AR; XXIV Corps AR; 1st MarDiv SAR; 2d MAW WarDs, Jun-Jul45; 6th MarDiv SAR, Ph III; 1st Prov AAA Gru AR; 53d AAA Brig AR; MAG-14 WarD, Jun45; MAG-22 WarD, Jun45; MAG-33 WarDs, Jun-Jul45; VMTB-131 WarD, Jun45; VMTB-232 WarD, Jun45; AirDelSec AR; Hattori, War History; Sherrod, Marine Air Hist.

¹² CTF 31 AR, pt III, pp. 51-61; TAF WarD, Jun45. Japanese sources claim that only 54 planes did not return. Hattori, War History, table facing p. 132.

¹³ CinCPac WarD, Jun45, p. 75.

¹⁴ The APD Barry had been crashed by a Kamikaze and gravely damaged late in May. A Navy Board of Inspection and Survey recommended that it be decommissioned and cannibalized. *Ibid*.

ICEBERG DISSOLVES 371

from Kyushu. The skies immediately buzzed with a frenzy of darting and diving aircraft. One pilot was later heard to say over the radio, "Come on up and help me, I've got a Frank and two Zekes cornered." ¹⁵ No further word was heard from him, and he was later listed as missing.

During the debriefing after this engagement, the MAG-22 fliers reported that the enemy had tried to decoy them into unfavorable positions. Four of the Japanese planes were first sighted at 20,000 feet, and as a division of Corsairs went after them, the decoy planes made a run for safety, but pulled up "and dropped their belly tanks in front of and above the Marine planes. Our pilots had to [maneuver violently] in order to evade the falling tanks. The F4Us turned to press home their attack when the larger force of enemy planes jumped in and a general melee resulted." 16 In evaluating the enemy, the Marines reported that the Japanese pilots flew a good, tight division formation of four planes abreast, and "they seemed to be good pilots but maneuvered poorly." 17 Of the 51 planes Americans claimed to have shot down in this encounter, TAF pilots listed 44.

Although MAG-14 (VMF-212, -222, -223), commanded by Colonel Edward

A. Montgomery, did not arrive on Okinawa until 8 June, too late to participate in the "turkey shoots" against the Kamikaze attacks, once the group began operations on the 11th, its pilots and planes took part in the stepped-up tempo of TAF strikes on such scattered targets as Sakashima Gunto to the south of Okinawa, Kyushu to the north, and the coast of China to the west. On 22 June, Captain Kenneth A. Walsh, an ace at Guadalcanal and winner of the Medal of Honor for achievements during the same campaign, shot down his 21st enemy plane. In its brief combat tour in the Ryukyus, the group as a whole claimed nine kills.

Whenever the weather permitted in June, TAF greatly expanded its offensive operations and strikes on outlying targets. The primary mission of the farranging American planes was to seek out and destroy enemy planes and support installations. These operations involved flights of large numbers of single engine aircraft over water for distances nearly equalling their maximum ranges. Because of their long-range capability, the P-47 Thunderbolts of the AAF fighter squadrons attached to TAF 18 performed a dual role as both fighters and bombers. On some missions, the P-47s bombed and strafed targets of opportunity as well as assigned targets; they escorted light, medium, and heavy

¹⁶ MAG-22 WarD, Jun45. The Zeke, known earlier in the war as the Zero, was a single engine fighter manufactured by Mitsubishi. The Frank, likewise a single engine fighter but manufactured by Nakajima, was a newer and faster plane that appeared during the late stages of the war.

¹⁶ Ibid.

¹⁷ Ibid.

³¹⁰⁻²²⁴ O - 69 - 25

¹⁸ The 318th Fighter Group joined TAF about 30 April and began operations from the field on Ie Shima almost immediately thereafter. The other two groups of the 301st Fighter Wing arrived in Okinawa in succeeding months; the 413th on 19 May and the 507th on 24 June.

bomber missions after Bomber Command joined TAF in June and July.¹⁹

At this time, existing airfields on Okinawa were expanded, and new ones built at Awase on the east coast and Chimu in the north in accordance with base development planning. The influx to these and the other fields of newly joining squadrons increased ADC aircraft strength from 432 planes at the beginning of June to 711 at the end.²⁰ With these additional aircraft, TAF mounted increasingly stronger air attacks against the Japanese Home Islands. Marine fighter planes from ADC hit Kyushu installations for the first time on 10 June, the day before Major General Louis E. Woods relieved Major General Mulcahy as TAF commander.²¹

There was little change in the missions of TAF, Ryukyus Command, from those it had fulfilled as an agency of the

Tenth Army. On 1 July, when the command change occurred, ADC assumed complete responsibility from TF 31 for the air defense of the Ryukyus. At this time, TAF aircraft strength was substantially increased, especially by the bomber squadrons, and General Woods could send his planes to better objectives further away from Okinawa than those attacked previously. In its first raid under TAF, on 1 July the 41st Bombardment Group sent its Mitchell bombers to blast Kyushu. On that same day, TAF inaugurated a combat air patrol over Kyushu in hope that Japanese pilots would take off from island airdromes to engage the American planes. Few enemy pilots rose to the occasion.

In another phase of TAF operations, Thunderbolts began hitting Japanese installations on the China coast near the Yangtze Estuary on 1 July. A landmark

the losses from the Kamikaze attacks were heavy and he was going to withdraw all ships as soon as possible. Upon my arrival [at Okinawa], I found that Admiral Hill and his flagship were responsible for the air defense of the area, and that the ADC of TAF was really only a fighter command and not responsible for keeping track of friendly aircraft in the area. When I took command . . . I ordered the ADC to get set up to take over the complete responsibility for the air defense . . . without delay. . . . Why the ADC hadn't been called upon to [keep track] of the friendly planes in the area long before this has always been a mystery to me, for how can an outfit provide air defense properly unless it has full information about all friendly and enemy aircraft in the area?

To deepen the mystery was the fact that it has been reliably reported to me that neither AirFMFPac nor Headquarters Marine Corps knew of my being sent to Okinawa until after my arrival." Wood ltr I.

¹⁹ Four AAF bomber groups of the Bomber Command joined TAF, beginning with the 41st which arrived in Okinawa on 7 June. The 494th Bombardment Group arrived on 24 June, the 319th about 2 July, and the 11th actually on 2 July.

²⁰ ADC WarD, Jun45.

^{21 &}quot;My assignment as General Mulcahy's relief was a most unexpected one for me. I was in Pearl waiting to see [Major] General [Ralph J.] Mitchell, whom I was relieving as CG of the First Air Wing, then at Bougainville, when AirFMFPac gave me immediate orders to go there. I took off with double crews and flew continuously until arrival. Upon arriving, I reported to General MacArthur's Headquarters by dispatch. Several hours after my arrival I received immediate orders to proceed to Guam and to report to Admiral Nimitz. I did as ordered and Admiral Nimitz personally briefed me, and told me to take the necessary steps to have the ADC of TAF take over the air defense of the area in the very near future as

in TAF operations occurred on the 9th, when B-24s attacked Japan from Okinawa. All together, the 47 heavy bombers—and the 25 Mitchells and 32 Thunderbolts acting as bombers accompanying them—spread 1,880 clusters of fragmentary bombs and 280 clusters of incendiary bombs over dispersal areas and field installations of Omura airfield on Kyushu. Another 92 Thunderbolts escorting the mission acted merely as spectators; no enemy interceptors appeared.

In accordance with orders from CinCPOA, TAF, Ryukyus was dissolved on 14 July.²² On that date, all Marine air units reported to the 2d MAW, which was then designated Task Group 99.2, and assigned to the Ryukyus Command. AAF squadrons and groups that had been temporarily assigned to TAF were transferred to the Far East Air Forces (FEAF), which assumed control of the mounting number of air attacks against Japan.

Under the Ryukyus Command, Marine squadrons continued flying the types of missions they had flown previously, but they now ranged much further away from the island than when they had been committed to the air defense of ICEBERG forces. On 19 July, ADC flyers made their first visit to the China coast, when 59 F4Us flew cover for TF 95, then operating off the enemy-held littoral.²³ At 0001, 1 August, the 2d MAW and all of its squadrons with the exception of VMTB-131 and -232, and VMB-612,²⁴ passed to the operational

control of FEAF; the three other squadrons were assigned to the control of Fleet Air Wing 1.25

In the period 7 April through 13 July, TAF amassed a creditable record. A Marine aviator himself, General Geiger wrote General Woods that the air support provided by TAF pilots was "outstanding and contributed materially to a speedy and successful completion of the campaign." ²⁶ By the end of 13 July, TAF claimed a total of 625 Japanese planes destroyed in the air and 29 probables; MAG-33 pilots were the high scor-

squadron trained to operate at night employing radar-operated bomb sights and search gear, and to launch rockets from its PBJs (Mitchells, twin engine bombers), the Navy-Marine Corps designation for the B-25. The squadron arrived on Okinawa in July, and operated from Chimu airfield until the end of the war.

²⁵ 2d MAW WarD, Jul45. Before this change took place, General Stilwell had received a different set of orders from CinCPac headquarters concerning the future disposition of the 2d MAW. According to Admiral Nimitz' first directive, which assigned ". . . all the Fighter Squadrons to the [FEAF] Fighter Command, and the VMTB squadrons to the Fleet Air Wing. That left only my [General Woods] command headquarters without any units . . . under General Stilwell. On the last day I was under his command, I went . . . to see him, and told him I was a General 'without portfolio' and asked permission to fly to Guam. I told him that I would be back in command of the units of the Wing or I wouldn't be back. He wished me luck and I left. When I got to Guam, I saw Vice Admiral [Charles H.] McMorris [CinCPac Chief of Staff] and after some discussion all units were returned to my control and new orders were issued." Woods

²² TAF WarD, 1-13Jul45.

^{23 2}d MAW PeriodicRpt No. 1, 14-20Jul45.

²⁴ VMB-612, commanded by Lieutenant Colonel Jack R. Cram, was the first Marine bomber

^{26 2}d MAW WarD, Jun45.

ers with claims of having shot down 214 enemy aircraft.²⁷

Of particular interest is the fact that Marine night fighters came into their in the air above Okinawa: VMF(N)-533registered claims of enemy planes downed.28 while VMF(N)-542 claimed 17, and -543, 11.29 Some overwhelming statistics appeared in the course of the Okinawa air operations. For example, while flying 118,982 hours and 38,192 sorties, TAF pilots expended 4,102,559 rounds of .50 caliber ammunition and 445,748 rounds of 20mm. In addition, the flyers released 499 tons of napalm, 4,161 tons of bombs, and 15,691 rockets.30

The pilots and planes of VMTB-131 and -232 recorded some amazing statistics during their supply drop operations to ground troops. In addition to the 70 supply sorties carrier-based aircraft flew in support of IIIAC ground units, the two TAF squadrons flew 760 sorties for the Tenth Army—80 of these went to XXIV Corps, the rest to IIIAC. The total weight that the TBMs carried on these missions was 668,984 pounds; the supplies weighed 495,257 pounds, cargo paracutes and air delivery con-

tainers took up the rest of the weight.³¹ Handling these supplies on the carriers first and at the airfields on Okinawa later was the IIIAC Air Delivery Section. Consisting of 1 officer and 82 enlisted Marines, the section was attached to Tenth Army and worked very closely with the TAF squadrons.

Although seemingly prosaic when compared to combat air patrols, supply drop missions were very often just as hazardous. For optimum results, the Avenger pilot had to maintain an air speed of 95 knots, very close to a stall, at an altitude of about 250 feet while trying to spot a drop zone that was supposedly marked by colored smoke, WP grenades, or panels, either separately or together. At the same time, he was being fired upon by Japanese weapons of all sorts-antiaircraft guns as well as small arms. Some pilots had to fly under an arc of friendly artillery and naval gunfire.32

In attempting to drop supplies on targets, Marine aviators often found that the drop zone had not been properly marked or correctly identified, or that the Japanese were using the same color of smoke that Tenth Army ground units were supposed to have employed. As a result, the drop mission either was aborted until the zone could be properly identified, or the pilots made an educated guess—in which case, the supplies sometimes were dropped into enemy territory.

When the drop zone was particularly difficult to spot, Air Liaison Parties from

²⁷ The pilots of the "Death Rattlers," VMF-323 commanded by Major George C. Axtell, Jr., contributed over half, 124½ planes, to the MAG-33 score. One unusual feat in the air campaign of Okinawa took place during the Kamikaze attack on 22 April, when, in a 20-minutes period, Axtell shot down five raiders and his two wingmen—Major Jefferson D. Dorroh, squadron executive officer, and First Lieutenant Jerry J. O'Keefe—destroyed six and five enemy aircraft, respectively.

²⁸ VMF(N)-533 WarDs, May-Jul45.

²⁹ Ibid., Jul45.

³⁰ Ibid.

³¹ AirDelSec AR, p. 2.

³² See discussion of LFASCU operations below for further comments on this problem.

ICEBERG DISSOLVES 375

the Joint Assault Signal Companies 33 attached to frontline infantry units coached the TBM pilots to their target by radio. The primary mission of the ALPs was to direct TAF and carrierbased aircraft to the target. Coordinating the requests from lower echelons were the three Marine Landing Force Air Support Control Units (LFASCUs) commanded by Colonel Vernon E. Megee. Colonel Megee wore two other hats: he was representative ashore of the Navy Close Air Support Control Unit (CASCU) that was on board Eldorado, and he commanded LFASCU-3 which was the control unit at Tenth Army headquarters. LFASCU-3 coordinated the air requests forwarded from the IIIAC infantry regiments by LFASCU-1 and from XXIV Corps units by LFASCU-2. Each of these control units operated at the headquarters of the corps to which it was attached.

Although close air support techniques and the methods for their control were rudimentary at the beginning of World War II, during the latter stages of the war and especially on Okinawa, improved aircraft, proven control procedures, and pilots skilled in providing close air support served together to make this supporting arm one of the most powerful that was available to the infantry. On Okinawa, ground troops

developed great trust and confidence in the ability of close air support to strengthen attacks on particularly stubborn enemy strongpoints and to clear the way for assaults in general. Surprisingly enough in view of the many support sorties flown, there were but few instances when friendly troops were bombed, strafed, or rocketed by accident, even though strikes were often conducted less than 100 yards away from friendly lines. After getting their first taste of what close air support could do for them, Army units were soon "insatiable in their demands." ³⁴

Throughout the course of the war in the Pacific, senior Marine commanders became and remained staunch adherents to and supporters of the close air support doctrine. As it developed, they became convinced that more extensive use of the ALPs at the division, regimental, and battalion levels would increase the quality and quantity as well as the effectiveness of air support.

After the Okinawa campaign, the consensus of the Marine commanders present there was that, with proper communications equipment and more intensive and complete training, ALPs could easily take over control of strike missions from LFASCUs and "talk" the pilots directly to their targets.³⁵ This

³³ The JASCO was a joint Navy-Marine Corps organization; the naval component contained the shore fire control parties, which operated with the frontline infantry battalions, spotting targets for and controlling the naval gunfire support of these ground units. The Marine ALPs functioned similarly, but controlled the close air support provided the infantry.

³⁴ Col Vernon E. Megee quoted in Sherrod, *Marine Air Hist*, p. 411.

³⁵ IIIAC AR, pp. 197-198; 1st MarDiv SAR, Air Support Anx; 6th MarDiv SAR, Ph I&II, pt X, pp. 24-26; CG, AirFMFPac ltr to CMC, ser 002233, A16-3/G-3/eas, Subj: Air Support, dtd 28Aug45, with encls A-H, Rpts of 1st MarDiv (Rein), 6th MarDiv, XXIV Corps, 7th InfDiv, 27th InfDiv, 77th InfDiv, 96th InfDiv, and IIIAC, hereafter CG, AirFMFPac ltr. These reports duplicate the comments concerning air support each command made in its Okinawa action reports.

procedure of direct air-ground control between ALPs and the planes above them had been developed by the Marine Corps prior to the Okinawa invasion and was used in the 1st and 6th Marine Division training cycles. Colonel Megee later explained that this system was not used at Okinawa because:

... to have permitted each battalion air liaison party to control striking aircraft on a corps front of only ten miles, when many simultaneous air strikes were being run, would obviously have led only to pandemonium and grave hazard for all those concerned. On the other hand, where conditions approximated those in the Philippines, i.e., battalion or regimental actions in an uncrowded area, actual control of aircraft was frequently delegated to the air liaison party.³⁶

After having read the comments and recommendations of both Army and Marine commanders concerning the air support they received in the Okinawa campaign, Major General James T. Moore, commander of Aircraft, Fleet Marine Force, Pacific, forwarded them to the Commandant of the Marine Corps. In a covering letter, General Moore recommended "that Marine Air and Ground be organized and combined under one command with the primary mission of Marine Air being the support of Marine Ground Forces." 37 This might very well be interpreted as the first definitive recommendation made by a senior Marine general for the establishment of the balanced air-ground amphibious force in readiness which has become the hallmark of the present-day Marine Corps.

That the ready acceptance of Marine aviation by Marine ground forces as an equal or supporting partner in amphibious operations was not an immediate thing is indicated by General Woods, who said:

All senior ground generals in World War II believed in the air-ground team but when in the combat area, they were never able to keep aviation under their command. Maybe it is because they gave only lip service to the doctrine. Even as early as Guadalcanal, the First Wing was not under the command of General Vandegrift, and when the First Division left the combat area, all [Marine] aviation units were left behind! 38

A review of Marine air activities is not complete without mention of the Marine observation squadrons, VMOs. Although their exploits were not so spectacular as those of the fighter and torpedo bomber squadrons, nor their planes so swift and deadly, the VMOs attached to IIIAC performed as vitally important a role in the successful prosecution of the Okinawa campaign. Assigned to the Marine components of the ICEBERG forces as artillery spotters, VMO-2,³⁹ -3 and -6 and their OY "Grasshoppers" were ashore and operating from Okinawa fields by 3 April. The squadrons were soon flying other types of missions, however, and not neces-

³⁸ Quoted in Isely and Crowl, Marines and Amphibious War, p. 567. For the story of Marine close air support operations in the recapture of the Philippines, see Maj Charles W. Boggs, Jr., Marine Aviation in the Philippines (Washington: HistDiv, HQMC, 1951); see also Garand and Strobridge, "Western Pacific Operations," passim.

³⁷ CG, AirFMFPac ltr.

³⁸ Wood ltr I.

³⁰ Until 15 April, when they returned to Saipan, VMO-2 pilots flew missions for the 11th Marines with VMO-3, but used VMO-6 planes. *Tenth Army AR*, chap 11, sec VI, p. 59.

ICEBERG DISSOLVES 377

sarily for the Marine artillery regiments. Within two days, for example, both VMO-2 and -3 were serving a total of 11 Army and Marine artillery battalions—the equivalent of nearly three full regiments.⁴⁰ As soon as VMO-7 arrived in early May, it, too, was kept busy.

In addition to spotting missions. Grasshopper pilots and their aerial observers flew photographic and reconnaissance missions. Sometimes, line routes for ground communications were selected after the observers had reported the number and location of telephone poles still standing.41 In early June and until the end of the campaign, the VMOs made many evacuation flights. During the 12-day period from 11-22 June inclusive, VMO-7 made a total of 369 evacuation flights from the strip behind 1st Division lines: these were in addition to the 243 spotting and 17 photo-reconnaissance missions flown in the same period.42

By the end of the Okinawa battle, the four VMOs had flown 3,486 missions.⁴³ The most valuable of these, in the view of artillery commanders, were the spotting missions. As the G-3 of IIIAC Artillery noted later:

If there was any group of indispensable officers in IIIAC Artillery on Okinawa, it was our air spotters. The nature of the terrain in southern Okinawa seriously limited ground observation—especially while

we were fighting our way uphill on the Shuri massif. Without our AOs [Aerial Observers], IIIAC Artillery would have been blind.44

Colonel Henderson continued:

The courage and daring of our AOs and the VMO pilots was an outstanding feature of the campaign. I think that VMO pilots are the unsung heroes of Marine Aviation. . . .

When they wanted to really investigate something . . . they would go right down on the deck. Often they would fly past cave openings at the same level so they could look in and see if there was a gun there. 45

This tactic was most important because of the difficulty that often arose in locating Japanese artillery positions, especially those sited in cave mouths.

Considered more a hindrance than a safeguard by both artillery and air support units, restrictive fire Plans Negat and Victor⁴⁶ greatly diminished the effect of artillery and naval gunfire bombardments during the early part of the campaign. Colonel Henderson noted that "They were supposed to protect our own close air support planes from friendly artillery fire, but more often served to protect the Japanese from our fire." ⁴⁷ In addition, the plans were invoked too often, and then remained in effect far

⁴⁰ Air IntelBul, Jun45, p. 11.

⁴¹ Ibid.

⁴² *Ibid.*, Aug-Sep45, p. 22; VMO-7 WarD, Jun45.

⁴³ Tenth Army AR, chap 11, sec VI, p. 59. Included in this number are the ones flown by VMO-2 from 3-15 April.

⁴⁴ Henderson ltr.

⁴⁵ Ibid.

⁴⁰ Containing safety factors that were contingent on specific danger conditions, Plans Victor and Negat were invoked either separately or jointly whenever an air strike was to be delivered on the same target being fired upon by artillery and naval guns. The effect of the plans was to protect the pilots and planes flying the close support mission. Tenth Army Tntv OPlan 1-45, Anx 5, p. 5.

⁴⁷ Henderson ltr.

too long. Colonel Kenneth H. Weir, commander of LFASCU-1, agreed in principle with this complaint. He said that "if air support units could have been given the maximum ordinates and azimuths of the artillery and naval gunfire falling into an area in which air strikes were to be made," 48 in many instances the aircraft could have attacked or continued an attack without invoking the restrictive fire plans. This controversial point was settled on 16 May when Tenth Army cancelled the use of Plans Negat and Victor, except in unusual circumstances. 49

ISLAND COMMAND ACTIVITIES 50

The tasks to be carried out by Island Command during both the combat and the garrison phases of the Okinawa campaign were more complex and staggering in many ways than those assigned to other Tenth Army combat organizations. Major General Fred C. Wallace was responsible for providing administrative and logistic support to combat units, executing the CinCPOA base development plan, and assumingwhen directed by Tenth Army-the responsibility for the garrison and defense of Okinawa and its outlying islands. To achieve the objectives required in these various assignments, Island Command had been organized so that it would direct, control, and coordinate a joint task force comprised of a large portion

of the service and support troops in the Tenth Army. As Tenth Army noted later: "In effect, Island Command [served] as a combined Army Service Area and advance section of a Communication Zone." ⁵¹

The degree and scope of the functions delegated by Tenth Army to General Wallace increased in an almost direct proportion to the decrease in fighting and subsequent narrowing of the combat zone. Before the beginning of July, Island Command controlled some 153,000 men and had become responsible for the defense and development of every major island in the entire Okinawan chain of islands.52 Subordinate and reporting to General Wallace were the commanders of Naval Operating Base, Ryukyus; Joint Communication Activities; Hydrographic Survey; Army and Navy Air Bases; Construction Troops; Military Government; and Ground Defense Forces. Additionally, General Wallace exercised control over a large number of service troops which had been assigned directly to his headquarters.

When ICEBERG Plan Phase III operations against Miyako and Kikai were cancelled in late April, all base development efforts, and troops scheduled for employment on these and other islands of the Ryukyus, were reassigned to Okinawa. In the planned revisions,

⁴⁸ Quoted in AirIntelBul, Aug-Sep45, p. 24.

⁴⁹ Henderson ltr.

⁵⁰ Unless otherwise indicated, the material in this section is derived from: IsCom AR; Mil-GovtSec, IsCom, Histories of MilGovt Ops on Okinawa, Apr-Aug45 rpts; 27th InfDiv OpRpt.

⁵¹ Tenth Army AR, chap 11, sec XXVI, p. 1.

⁵² Patrols of the 2d Marine Division reconnaissance company scouted Izena Shima—to the north of Okinawa—from their base on Iheya Shima, on 23 June. No enemy soldiers were found; the island held some 4,000 natives, however, who were friendly to the Americans. On 29 June, Island Command took over Kume Shima, which had been captured by the FMF Reconnaissance Battalion earlier in the month.

ICEBERG DISSOLVES 379

the number of airfields originally scheduled for development on the island was doubled, and a corresponding increase in supply installations and troop staging, rehabilitation, and training areas was envisioned. All of these impending developments, however, were held in abeyance until remnants of the *Thirty-second Army* had been destroyed.

As an example of his single-minded determination to pursue the basic objective. General Buckner had ordered all airfield construction units to concentrate on maintaining and reconstructing supply roads to frontline organizations when the heavy rains and resultant mud of late May and early June threatened to bog down but failed to halt the Tenth Army attack. In spite of the weather and incident delays, the first Americanbuilt airstrip on Okinawa—a 7,000-foot runway at Yontan—was completed by 17 June. Before the end of the month, 5 airfields were operational on the island, and 8 of the 18 proposed fields were sited and were in the midst of being rehabilitated or constructed to meet the needs of the increased numbers of newly arriving B-29s.

Besides air base development and road maintenance, the Island Command engineering troops fulfilled other important tasks. They widened over 160 miles of existing native roads into two-, three-, and four-lane highways to accommodate the burgeoning load of supply and troop traffic. Island Command also opened new beaches, constructed piers, and cleared dump areas to handle the influx of supplies to be used in the impending operations against Japan proper. Engineers developed a massive water system capable of answering the

needs of hundreds of thousands of soldiers and civilians. Other pipelines were laid and tank farms built to handle the tankerloads of aviation fuel necessary to maintain current and act as a reserve for projected air operations. Construction of the hundreds of storage, administration, and hospital buildings to be used by invasion-bound troops paced the buildup elsewhere on the island.

As the end of organized resistance on Okinawa neared, Island Command shifted the weight of its logistical support from Tenth Army to preparations for approaching operations. One base development phase influenced by planned future operations resulted in the preemption of vast areas of arable land in southern Okinawa and on the Motobu Peninsula. Not only was the topography of the island altered, but the way of life, means of subsistence, and sources of sustenance of island natives were irrevocably changed. Ejection of the natives from generations-old family holdings and removal of other islanders from more populated areas meant that they became, in effect, wards of the Island Command.

The agency responsible to Island Command and taking over its role as guardian for the displaced Okinawans was Military Government. Like so many of the other agencies directed by General Wallace, this one was a joint service effort. Even during the initial stages of the battle, military government teams functioned as though they were conducting a "disaster relief operation," ⁵³ in which they had to clear the islanders out of the way of the course of the fighting

⁵³ Tenth Army AR, chap 11, sec XXVII, pp. 3-4.

for reasons of mercy as well as for the purpose of keeping them from hampering Tenth Army operations. In this period, as the native population became concentrated in stockades and resettlement areas in northern Okinawa, the Americans gave assistance to the Okinawans as the natives reconstituted the normal functions of civil government and developed a self-sustaining local economy. Primary emphasis was on increased Okinawan participation in both areas. An idea of the magnitude of the job that was performed by a relatively small group of military government personnel is reflected by the fact that it was in charge of 261,115 civilians on 30 June, and 100,000 more by the end of the war.

Complementing the sweep that Tenth Army forces made in the south after the end of organized resistance, Island Command garrison forces in occupied areas of northern Okinawa conducted mopping-up operations, which lasted well into August and assumed the proportion of pitched battles at times. The majority of the flare-ups occurred north of the Ishikawa Isthmus, garrisoned by the 27th Infantry Division on 2 May. Army forces on Kerama Retto also felt the backlash from survivors of Japanese units that had been defeated but did not know it.⁵⁴

Upon passing to Island Command control and moving to the areas in northern Okinawa formerly occupied by the 1st and 6th Marine Divisions, the 27th Division began patrolling extensively, assisting the military government collection teams, and blowing caves as well as fortified and prepared positions found in its assigned zone of responsibility. When the toll of enemy dead rose from an average of 3 or 4 to 15 a day and Army troops found evidence of increasing numbers of recently occupied and prepared bivouac positions, General Wallace decided to make a thorough sweep of northern Okinawa to kill or capture the Japanese remaining there.

On 19 May, the division began a sweep northwards from the base of Ishikawa Isthmus with three regiments abreast. Within five days, the soldiers met heavy resistance at Onna Take, the heavily forested hill mass rising to 1,000 feet from the center of the isthmus. Here, 1st Division Marines had fought guerrillas in April while the 6th Division was fighting the battle on Motobu Peninsula. Since that time, the enemy had added to the natural defenses of the area and extensively fortified the region. The soldiers fought a 10-day pitched battle here without benefit of air or artillery support. After it was over, there was evidence that a sizable number of Japanese had escaped the trap and headed further north. The 27th Division continued its sweep and followed the Japanese. The mop up was finally completed 4 August, when Army troops reached Hedo Misaki. The division reported at the end of the nearly three-month drive

⁵⁴ A provisional infantry battalion, formed from the 870th Antiaircraft Artillery (Automatic Weapons) Battalion, relieved 2/305 as the Kerama Retto garrison on 23 May. The former AAA gunners were given some rudimentary infantry training by experienced 27th Infantry Division officers and noncommissioned officers, and then began operations which lasted until the end of the war to destroy the numerous survivors of the sea raiding battalions hidden out in the rugged hills of the island.

that it had killed over 1,000 Japanese and captured 500.55

As the fighting on Okinawa drew to a climax, preparations for another offisland operation began. Like Tori, Ibeya, and Aguni Shimas, Kume Shima had been one of the targets originally selected for capture during Phase III (d) of the ICE-BERG operations.⁵⁶ The priority of these targets was downgraded later as the ground campaign unfolded, and this phase of the ICEBERG operation was finally cancelled. A Tenth Army study in late May resulted in the choice of these islands as radar and fighter director sites. The first three were captured in early June, and Kume was targeted for seizure during the mop up phase on Okinawa. Largest of the outlying islands selected for early-warning facilitiessome 40 square miles in size—it is approximately 55 miles west of Naha. Assigned to capture the island was the FMF Amphibious Reconnaissance Battalion, which had been attached to Island Command for garrison duty in the Eastern Islands after the Marines had seized them. On 21 June, the battalion was released to Tenth Army control for the Kume Shima assault landing. (See Map 22.)

Kume was scouted in the night of 13-14 June by Company B patrols. Information received from captured civilians indicated that only a 50-man enemy garrison held the island. This intelligence proved correct after the landing on 26 June, but Company A and the 81mm Mortar Platoon from 1/7 were attached to Major Jones' 252-man

battalion in case the Japanese force encountered was larger than expected.

Leaving the company from 1/7 behind to guard the beachhead, Major Jones and his battalion set out to contact the enemy. After five days of intensive patrolling, no Japanese were found and no opposition was developed. On 30 June, Jones declared the island secure.⁵⁷

Although the Kume assault force had encountered no enemy in the late June operation, the garrison troops only several days later became involved in two fire fights with Japanese soldiers. Six of the enemy were killed and three of their four machine guns were captured. Constant aggressive patrolling forced the survivors to scatter into the hills in the interior of the island, where they offered no threat to the successful operation of air warning facilities. Air Warning Squadron 11 arrived at Okinawa on 4 July, and its units were set up on Kume Shima two days later. By 12 July, the radar and fighter director sections of the squadron had begun operations and been integrated into the system controlled overall by the Air Defense Control Center on Okinawa.58

EVALUATION OF OPERATIONS 59

As some scholars in the field of military history and tactics have noted, the

⁵⁵ Love, 27th InfDiv Hist, p. 649.

⁵⁶ ICEBERG Study, App H.

⁵⁷ PhibReconBn AR, Ph III, encl A, The Assault and Capture of Kume Shima, dtd 15Aug45.

⁵⁸ ADC Hist, p. 6.

⁵⁰ Unless otherwise noted, the material in this section is derived from: Tenth Army AR; IIIAC AR; XXIV Corps AR; 1st MarDiv SAR; 6th MarDiv SAR, Ph III; Isely and Crowl, Marines and Amphibious War.

Okinawa operation represents "the culmination of amphibious development in the Pacific war." 60 Shortly after the initial landings. British observers accompanying the ICEBERG force reported that "This operation was the most audacious and complex enterprise which has yet been undertaken by the American Amphibious Forces, . . . "61 And they were undoubtedly right, for "more ships were used, more troops put ashore, more supplies transported, more bombs dropped, more naval guns fired against short targets" 62 than in any previous campaign in the Pacific. Despite the immensity of all of the factors involved in the ICEBERG operation, the Okinawa landing realistically demonstrated the soundness of the fundamental amphibious doctrine that the Navy and the Marine Corps had developed over the years and had tempered in the Pacific fighting. This thesis was amplified by General Geiger. pointed out that the battle for Okinawa "reemphasized most clearly that our basic principles of tactics and technique are sound, 'in the book,' and need only to be followed in combat." 63

The touchstone to success at Okinawa was interservice cooperation, where "Army artillery supported Marine infantry and vice versa," and "Marine and Army planes were used interchangeably and operated under the same tactical command," and "each contiguous infantry unit was mutually supporting and interdependent," and finally, when

"the Navy's participation was vital to both throughout." ⁶⁴ The target information center (TIC) was the primary Tenth Army agency that coordinated the request for and assignment of supporting arms. In the TICs existing at division, regimental, and battalion levels throughout the Tenth Army, a centralized target information and weapons assignment system gave unit commanders the ability to mass the maximum amount of firepower on both assigned targets and targets of opportunity.

At each infantry echelon down to battalion level, the artillery liaison officer was also in charge of the TIC and worked very closely with the operations officer. Utilizing previously collated intelligence pinpointing enemy positions and screening support requests, the TIC section head—an artillery liaison officer—and the naval gunfire and air liaison officers allocated fire missions to each of the three support elements which they represented. A primary consideration in making each assignment was the capability of the weapon or weapons to be employed.

The target information center at IIIAC headquarters was controlled by the Corps Artillery commander—who made it one of his special staff agencies—and its mission was to provide supporting arms with target information. Colonel Henderson, the operations officer of IIIAC Corps Artillery, described the TIC as General Nimmer's S-2 Section:

... expanded to meet the needs of artillery, NGF and CAS [close air support] on a 24 hour basis. The Corps Arty S-2 was the IIIAC TIO [target information

⁶⁰ Isely and Crowl, Marines and Amphibious War, p. 551.

⁶¹ British Observers rpt.

⁶² Isely and Crowl, loc. cit.

⁶³ IIIAC AR, p. 194.

⁶⁴ Isely and Crowl, op. cit., p. 578,

ICEBERG DISSOLVES 383

officer]. The working responsibility for coordinating arty, NGF and air lay with the Corps Arty S-3 for both planned fires and targets of opportunity.

The Corps Arty S-3, S-2 (TIO) and Corps AirO and NGFO were all located in a big hospital tent adjacent to IIIAC head-quarters most of the time. The S-3 and S-2 (TIO) had 'hot line' phones to Corps G-3 and G-2. The Corps Arty FDC [fire direction center] and the Corps fire support operations center were one and the same facility—with NGF and air added.65

The TIC was given radio jeeps and operators from the Corps Signal Battalion and Corps Artillery to man the Support Air Request, Support Air Observation, and Support Air Direction (SAD) radio nets. As all division and corps commanders commented favorably on the TIC system, Tenth Army recommended that it be adopted for all future operations.

In writing about the fire support functions of the TIC, the commander of the 11th Marines noted:

For the first time in the Pacific, coordination of naval gunfire and air support with artillery was prescribed in army orders, a forerunner of the present FSCC [Fire Support Coordination System]. Examination of the record will show that each division and corps, Army and Marine, used a different modification of it. It is worthy of note that the system used by the First Marine Division was most like what we have today. 66

Until the *Kamikaze* threat waned in late May and early June, most of the close air support missions were flown by carrier-based planes rather than the TAF aircraft on Okinawa. The latter were too fully committed flying combat air patrols and intercepting Japanese

planes to fly strike missions until the later stages of the campaign; Marinepiloted Avengers on supply drops were an exception. The majority of the close support missions in the Okinawa campaign were pre-planned; strike requests were submitted to the LFASCUs, which assigned them well enough in advance so that the strike pilots could be thoroughly briefed before the mission was flown. When a ground element urgently needed close air support, its air liaison party submitted a request through the chain of command to the LFASCU at corps headquarters, which approved the request or turned it down, if, in fact, this action had not taken place earlier at regimental or division level.

Tenth Army unit commanders were favorably impressed also by the aerial supply drop system that was of such vital assistance to the attackers when supply routes had become bogged down. They recommended that a unit similar to the IIIAC Air Delivery Section be formed to work with each field army or independent corps. Tenth Army also recommended that the JASCOs assigned to each combat division be disbanded. 67 Motivating this proposal was the feeling that when the marked dissimilarity in the training and functions of the various components of the JASCOs were taken into account, separate air liaison, shore fire control, and shore party communications parties would operate more effi-

⁸⁵ Henderson ltr 1965.

⁶⁶ Brown ltr.

⁶⁷ It will be noted in the discussion of the Marine division in pt VI, chap 2, infra, that this is what in fact took place with the publication of the G-Series Tables of Organization in late 1945. An Assault Signal Company (ASCO) was made organic to the Marine division and placed in the division headquarters battalion.

ciently. The naval gunfire spotting and liaison teams were specially commended for competently handling the staggering volume of naval shells fired in support of the land forces.

The shore bombardment of Okinawa on L-Day was "the heaviest concentration of naval gunfire ever delivered in the support of the landing of troops." 68 Some 3,800 tons of shells poured in from battleships, cruisers, and destroyers, and from the rocket racks and mortars of the support vessels to explode on enemy shore targets. During most of the campaign, each frontline regiment was assigned one call fire ship and one illumination ship. In certain instances, such as during the 6th Marine Division drive to the Motobu Peninsula, each assault battalion had a destroyer on call. Most fire support ships remained on station for the entire campaign and were not rotated to other duties. As the operation progressed, the quality and results of their shooting improved immeasurably.

On certain occasions, however, the ground units encountered intricately sited and deeply dug-in enemy positions which were impregnable to even the weight of naval gunfire salvos. At these times, the Japanese positions would withstand the fires of individual supporting arms or all of them together. Then, assault forces began a wearingdown process involving the employment of flame and gun tanks, demolitions, and infantry all together in what General Buckner referred to as "the corkscrew and blowtorch" method. Although artillery utilized every expedient conceivable, including the use of antiaircraft artillery guns and LVT(A) howitzers to supplement their regular fires, the Shuri and Kiyamu defenses remained invulnerable for long periods at a time.

One artillery weapon that was organic to the infantry regiments and immediately available for employment under optimum frontline conditions was the 105mm self-propelled howitzer, M-7. This field piece was found in the 105mm howitzer (self-propelled) platoon containing four gun sections, which replaced the 75mm howitzer (self-propelled) platoon, in the regimental weapons company when it was reorganized on 1 May 1945 according to the G-series Table of Organization (T/O). The 1st and 6th Marine Divisions had received the T/O change, revamped their weapons companies, and were supplied with the M-7s before embarking for Okinawa.69

No other Tenth Army units remained continuously on line so long a period as the artillery battalions of both Marine and Army divisions during the battle in southern Okinawa. In this period, the artillery of all six infantry divisions supported the attack. Marine and Army corps artillery units supplemented the fires of the 24 divisional battalions with 12 of their own in general support.

Augmenting the Marine artillery were the guns of two LVT(A) battalions, which had been organized and trained as field artillery before the landing. Be-

⁶⁸ Tenth Army AR, chap 11, sec V, p. 6.

⁶⁰ Prior to the T/O change, the regimental weapons company consisted of a 75mm howitzer (self-propelled) platoon and three 37mm gun platoons. After the new T/O went into effect, the company was comprised of the 105mm self-propelled howitzer platoon and two 37mm gun platoons.

ICEBERG DISSOLVES 385

cause of its organization, each LVT(A) battalion had the fire support capability of a four-battalion regiment of 75mm howitzers.

Prior to Okinawa, General Geiger had become convinced that the armored amtracs could be trained as field artillery and used as such immediately after landing on L-Day at H-Hour and until direct support battalions arrived ashore. Thereafter, the LVT(A)s would reinforce corps and divisional artillery. After landing on L-Day, the LVT(A)s had their "batteries laid and ready to shoot for forward observers as early as H plus 30 minutes—but the Japanese wouldn't accommodate us with targets." 70

A total of 2,246,452 rounds were fired in support of the infantry by tanks, LVT(A)s, M-7s, and field artillery pieces; this was more than triple the 707,500 rockets, mortars, and rounds of 5-inch shells or larger fired by the gunfire support ships. In either case, the figure is staggering. Because Tenth Army had established a centralized system of target assignment and fire direction, unit artillery commanders were able to mass the fires of all their guns that were within the range of a specific

target with little effort in a minimum of time.

In an analysis of Marine artillery operations on Okinawa, General Geiger discovered that there had been instances when 155mm guns and howitzers were unable to destroy certain well-built Japanese defenses when called upon to do so. Further, both corps and division artillery often found it difficult to reduce natural cave positions, which fell only under the direct fire of self-propelled guns or when artillery of a larger caliber than that found in Marine artillery battalions were employed.

The expectation that the invasion of Japan would require a vastly increased fire potential in the existing Marine organizations led General artillery Geiger to recommend changes in its makeup. Accordingly, he proposed a new setup consisting of a field artillery observation battalion and four group headquarters and headquarters batteries, and the following firing batteries: one 105mm howitzer (self-propelled); three 155mm howitzer; two 155mm gun; one 155mm gun (self-propelled); two 8-inch howitzer; one 8-inch howitzer (selfpropelled); and one 240mm howitzer.

⁷⁰ Henderson ltr.

⁷¹ A breakdown of the first figure by type of shell fired reveals: 75mm guns (tanks)—199,522; 75mm howitzers (including LVT(A)s)—387,112; 105mm howitzers (including M-7s)—1,119,210; 155m howitzers—375,241; 155mm guns—146,359; 8-inch howitzers—19,008. Because of discrepancies appearing between the figures given in the appropriate ammunition expenditure sections of the section reports of the Tenth Army, the two corps, and the divisions, these totals represent those given by the

unit in which a specific weapon was organic; the reports of the LVT(A) battalions, attached to the 1st and 6th Marine Divisions, were incorporated within the division reports. The 1st Battalion, 11th Marines, alone fired a total of 100,339 rounds of 75mm ammunition, "which was the largest number of rounds fired by Marine 75mm pack howitzer battalion in any of the Pacific campaigns during World War II." LtCol Robert C. Hilliard comment to HistBr, G-3 Div, HQMC, 6Apr65. Colonel Hilliard is an artillery officer who served with the 11th Marines at Okinawa.

General Geiger was particularly impressed by the penetrating and destructive power of the 200-pound shell of the 8-inch howitzer when compared with the results achieved by the 95-pound projectile fired by 155mm guns and howitzers, the largest caliber pieces organic to Marine artillery units. The Marine commander asked that some of these 8-inch battalions be included when task organizations were formed for future scheduled Marine operations against Japan scheduled for the future.

Teamwork was a most important ingredient in the formula for reduction of heavily fortified Japanese positions. During the course of the Okinawa campaign, the work of supporting arms, infantry-engineer, air-ground, and tankinfantry teams played a vital role in the defeat of the enemy. Ground assault operations, however, were the especial province of the tanks and the infantry. Concerning the armored support of 6th Division Marines on Okinawa, General Shepherd wrote that "if any one supporting arm can be singled out as having contributed more than any others during the progress of the campaign, the tank would certainly be selected." 72 In a battle lesson issued to the Thirty-second Army, General Ushijima supported this opinion, stating that "the enemy's power lies in his tanks. It has become obvious that our general battle against the American forces is a battle against their M-1 and M-4 tanks." 73

In comparison with the factors limiting armored support during some of the other Pacific island battles, tanks were more widely employed on Okinawa because its terrain, for the most part, favored armored operations. Army units lost a total of 153 tanks to accurate enemy AT fire, vast and thickly sown minefields, and demolitions-laden Japanese soldiers who attempted to destroy both the tanks and themselves. but who failed in their efforts for the most part, however, because of the accurate fire of the infantrymen protecting the tanks. Individual Japanese damaged seven tanks from the five Army battalions, disabled one from the 6th Marine Division, and none in the 1st Marine Division where "the alertness of the covering infantry and the tank crews prevented the successful completion of these attacks." 74

Tanks from the Army 713th Armored Flamethrower Battalion, the first unit of its type to be formed and take part in sustained action, supported Army and Marine units alike. After the campaign, the battalion was highly praised for "a consistently outstanding record of performance." 75

While covered by infantrymen and standard tanks, flame tanks were par-

^{72 6}th MarDiv SAR, Ph III, pt III, p. 28.

⁷³ Quoted in the preface to the Tank Support Anx, 1st MarDiv SAR.

⁷⁴ Ibid., pp. 23-24.

⁷⁵ Ibid., p. 41. A few tanks in each of the standard tank battalions on Okinawa were equipped with small, limited-range flame-throwers, which were mounted either on the periscope mounts or where the bow machine gun had been. Both were inferior to the gun tube flamethrower of the 713th Armored Flamethrower Battalion, which had "a greater range in addition to being an all-around better weapon and the most practicable of the three." Tenth Army AR, chap 11, sec IX, p. 12. See also pt VI, chap 2, infra, for a discussion of armored flamethrowers.

ICEBERG DISSOLVES 387

ticularly successful in burning the enemy out of rocky outcroppings, reverse slope positions, and ruins. The commanders of both the XXIV Corps and the IIIAC favored the increased employment of flame tanks. General Hodge suggested the addition of two battalions to each corps in future operations; General Geiger recommended that one company of these tanks be made organic to each Marine tank battalion.

Both Marine combat divisions had Army 4.2-inch chemical mortar companies attached for the campaign. The division commanders reported that they were very satisfied with the performance of the large-caliber mortars, which could furnish high angle fire on targets not otherwise suitable for 81mm mortars and artillery howitzers. After noting the successful results that had followed employment of the 4.2-inch mortars attached to his division, General del Valle was convinced that their accuracy, long range, and tremendous destructive power were such that he recommended the inclusion of this type of company in the T/O of a Marine division.

Two other new Army support weapons impressed Marine leaders for the same reasons as had the heavy mortars; they were the 57mm and 75mm recoilless rifles. Although neither had been issued for testing by Marine units, nor were the rifles employed extensively by the Army, after viewing a combat demonstration of the effectiveness of the new weapons, IIIAC observers reported that the recoilless rifles held considerable promise for tactical employment. General Geiger acted on this informa-

tion and recommended that the Marine Corps thoroughly field test both weapons with a view of adopting them in place of the 37mm guns and 2.36-inch bazookas in the infantry regiments at that time.⁷⁶

Few startling innovations to accepted infantry tactical methods appeared out of the Okinawa fighting. Concerning this, General Geiger commented: "No new or unusual features of infantry combat were disclosed or developed during the campaign on Okinawa which would tend to modify or annul current standard principles or doctrines." 77 Those facets of the battle sometimes cited as having reflected the emergence of new concepts in the Pacific warsuch as the employment of night attacks and refinement of tank-infantry tactics -were actually just the logical outgrowth of existing tactical doctrine that evolved after the Americans had become familiar with the enemy and his way of fighting.

For the most part, in the early years of the war, there was little inclination toward night offensive action; Marines were too intent on tying in their lines before darkness in order to blunt inevitable Japanese counterattacks and infiltration of the lines. During the Okinawa campaign, however, Marine units took part in night operations more extensively than ever before, and with a great degree of success. Approximately 21 patrols and attacks were mounted at night by Marines; 13 of this number were conducted by the Amphib-

⁷⁶ IIIAC AR, p. 214.

⁷⁷ Ibid., p. 103.

ious Reconnaissance Battalion.⁷⁸ In commenting on this aspect of Marine tactics on Okinawa, General Geiger said:

All night operations were characterized by the fact that they were performed in an orthodox manner. Previous training in such maneuvers and existing doctrines on the subject were employed and proved sound. Daylight reconnaissance, a limited objective of a prominent terrain feature, explicit orders for all echelons, noise discipline, and contact were as prescribed in the training manuals. In every case surprise was achieved and the night attack or movement was successful.⁷⁹

Regarding the American night attacks, Colonel Yahara commented that they were:

. . . particularly effective, taking the Japanese completely by surprise. The Japanese had so accustomed themselves to ceasing organized hostilities at nightfall, and . . . reorganizing and relaxing during the night that attacks in these hours

caught them both physically and psychologically off-guard.80

In general, a study of the Marine conduct of night operations on Okinawa revealed no new, startling doctrine, for it indicated the following:

- 1. Orthodox methods are good methods.
- 2. A correct estimate of the situation is a major contributing factor toward success.
- 3. Night operations need not be confined to highly specialized units.
- 4. Such operations afford echelon commanders with an excellent tactical device.
- 5. Present doctrine is quite satisfactory for the training and indoctrination of troops.³¹

In reviewing the success of those night attacks launched during the Okinawa campaign, it seems surprising that American commanders did not employ this offensive tactic more often.

Immediately after the fighting for Shuri had intensified, severe gaps appeared in the ranks of the assault ele-Although replacements were fed to Tenth Army continually during the course of battle, they were often too poorly or incompletely trained to go into the frontlines immediately. Yet, they were needed to beef up the strength of the hard-hit units. Nevertheless, Tenth Army issued an order to the corps commanders directing that newly arriving personnel were to be indoctrinated and oriented before assignment to frontline units. It was very often difficult to adhere to this directive, especially when the situation demanded

⁷⁸ Major Jones' Marines conducted the following night patrols and operations as follows: Keise Shima, Aware Saki, Mae Shima, and Kuro Shima, all pre-L-Day; Tsugen Shima, 5-6 April; Ike Shima, Taka Banare, Heanza Shima, and Hamahiki Shima, all 6-7 April; Kutaka Shima, 7 April; Minna Shima, 7-8 April; Yagachi, 20 April; and Sesoko, 21 April. The following IIIAC units conducted night operations on Okinawa proper as noted: Asa Kawa crossing by 22d Marines, 10 May; Relief of 1st Marines at Dakeshi-Wana by 5th Marines, 13-14 May; Naha Canal crossing by 22d Marines, 29 May; Reconnaissance of Oroku by 6th Reconnaissance Company, 2 June; Kunishi Ridge attack by 7th Marines, 12 June; Kunishi Ridge attack by 1st Marines, 14 June; Kunishi Ridge relief by 22d Marines, 17 June; and Mezado Ridge relief by 8th Marines, 18 June.

⁷⁸ IIIAC AR, p. 103.

⁸⁰ Yahara Interrogation.

⁸¹ Capt James R. Stockman, "Night Operations on Okinawa," *Marine Corps Gazette*, v. 30, no. 9 (Sep46), p. 28.

ICEBERG DISSOLVES 389

that the replacements be committed into the lines before they were completely "shaken down."

General Geiger "had only two divisions to fight" on Okinawa and found it impossible to guarantee the "relief of front line divisions for rest and assimilation of replacements." To remedy this, he suggested that a corps on extended operations should have a triangular organization much like that of the Marine divisions to provide for an "automatic reserve." Without this, his two Marine divisions had to remain constantly on line until the end of the operation. Based on the knowledge gained at Okinawa, a corps of at least three divisions was considered a must for future joint operations of a similar nature.82

Some serious personnel problems arose before and during the campaign for Army and Marine divisions alike. Most deeply concerned was XXIV Corps, which had been deeply involved in the Philippines operation during the time that preparations for ICEBERG were underway. General Hodge favored the Marine replacement system in which Marine replacements were attached to and trained with infantry units during the preinvasion phases, and then travelled with these units to the target area. where they worked as shore party labor units until needed in the lines to replace infantry casualties.

Including the replacements they had received before departing Pavuvu and Guadalcanal respectively, the 1st Marine Division landed at Okinawa approximately 10 percent over T/O strength,

and the 6th Marine Division arrived at the target with a 5 percent overage. Because they had participated in the training and rehearsal phases of ICE-BERG, the replacements could be assigned to line regiments when required. Most of the replacements who arrived at Okinawa during the later stages of the battle had come directly from Stateside. Since they were not so well trained as the earlier replacements, the infantry units to which they were assigned had to divert some of their efforts to indoctrinate and train the new arrivals for battle rapidly.

Possibly influenced by the Marine replacement system, Tenth Army recommended that, in future operations, a large-sized replacement company should be assigned to and train with an infantry division before an invasion, and then accompany that division to the target area. General Hodge suggested that infantry battalions be permitted to carry a 25-percent-strength overage to the target, and that balanced infantry replacement battalions, each consisting of 1,000 men, be attached to and loaded out with every invasion-bound infantry division.

Both the 1st and 6th Marine Divisions contained a large number of combat veterans who had participated in two or more campaigns in the Pacific.⁸³ As of 30 June 1945, the 1st Marine Division had 205 officers that had served overseas 24 months or more; over half of these had been in the Pacific area for more than 30 months. Nearly 3,200 enlisted Marines had been in the field

⁸² IIIAC AR, p. 195.

⁸³ See pt II, chap 3 above, section entitled "Training and Rehearsals."

for two years or more; almost 800 of these had been in a combat zone for 30 or more months. General del Valle considered that these facts reflected the approach of a serious personnel and morale problem in the division. By the fall of 1945, 1st Marine Division personnel already in or entering the two-year category "will have spent their entire time in a coconut grove or jungle with not a single opportunity for leave or liberty." 84 Steps were taken later, however, which alleviated the situation before it reached a crucial point. 85

The immediate replacement of infantry losses was a problem common to commanders of all assault echelons. They believed that the solution was to be found in the establishment of a smoothly working replacement systems. wherein replacements would be attached to and train with an infantry unit before an invasion. Experienced troop leaders knew that long hours of closely coordinated training were needed before assault and replacement organizations could be considered combat ready. Arduous hours of team training served as the basis of American successes at Okinawa. The final action report of the Tenth Army noted:

The support rendered the infantry by naval gunfire, artillery, air and tanks was adequate in every respect. Without such magnificent support, little progress could have been made by the infantry in their advance against the heavily organized enemy positions in southern Okinawa. Supporting fires enabled the infantry to carry out the tremendous task of repeated

assaults against strongly fortified positions.86

Logistical planning too required teamwork, and the problems facing the logistics planners reflected the magnitude of the Okinawa operation. Consider for example, that in Phase I of ICEBERG alone, a total of almost 183,000 troops and 746,850 measurement tons of cargo had to be loaded into 433 assault transports and landing ships by 8 different subordinate embarkation commands at 11 widely separated ports from Seattle to Leyte over a distance of some 6,000 miles.

The Joint Expeditionary Force alone contained 1,200 ships of all kinds.⁸⁷ By the time that the island was secured, "About 548,000 men of the Army, Navy, and Marine Corps took part, with 318 combatant vessels and 1,139 auxiliary vessels exclusive of personnel landing craft of all types." ⁸⁸ These figures coupled with the long distances over which supplies had to travel, created logistics problems of an immense nature beyond all that which had transpired in earlier Pacific operations.

Some concept of the size of the unloading job at Okinawa may be seen in the table in chapter 7, p. 240, which depicts the amounts of assault and first echelon cargo unloaded in all the Central Pacific campaigns from the Gilberts through Okinawa. This chart dramatically indicates that in the overall tonnage of supplies and equipment unloaded, the total for Okinawa was almost double that for the entire

^{84 1}st MarDiv SAR, PersAnx, p. 4.

^{.85} See pt III below, section dealing with the rotation home of combat veterans.

⁸⁶ Tenth Army AR, chap 11, sec IX, p. 1.

⁸⁷ War Reports, p. 665.

⁸⁸ Ibid., p. 664.

ICEBERG DISSOLVES 391

Marianas operation and three times that for the Iwo Jima campaign. Errors of omission and commission in the logistics program seemed critical at the time that they appeared, but none was grave enough to effect the fighting for long. Some problems arising from the nature of operations began before L-Day and continued thereafter; they were important enough, however, to cause unit commanders to comment on them and make recommendations for improvement in their action reports.

In the logistics planning phase, embarkation officers too often found that ships' characteristics data for assigned ships was incorrect or out of date; at times, it was either not furnished or unavailable. When division staffs began completing loading plans, they found that, for the uninitiated and non-specialist, there were too many forms. These were too complicated and often repetitive. During the loading phase, ships' captains often received confusing and contradictory orders, which on several occasions resulted in their ships arriving in loading areas or appearing at places other than those to which they were to have gone. In most cases, the confusion arose from poor coordination between Marine and Navy staffs.

A sequel to this liaison gap at times appeared in the improper loading of assault transports. The commander of the transport group that lifted the 1st Marine Division to the target from the Russells reported that plans for loading some of his ships were not even begun until the vessels were alongside waiting to take a load. In reference to the loading of his entire group, he also said:

It can be fairly stated that these ships were not combat loaded. It is true that cargo was landed according to priority. However, the 60 per cent combat load as expressed in Transport Doctrine was greatly exceeded. All ships were, in the opinion of the squadron [TQM] 'commercial loaded, according to a definite priority.' This was due to the fact that an inadequate number of vessels were assigned by higher command to lift the First Marine Division. 89

During the preinvasion preparatory period. Marine divisions, especially the 6th, found the Marine Corps supply system on the Pacific overly cumbersome. Two basic factors aggravated the situation. One was the fact that the relations of the Marine Supply Service, FMFPac, to the several combat and service commands in the Guadalcanal area—where the greater portion of strength was based—caused many delays because of the many agencies through which supply requisitions had to pass before the requestor received the items requisitioned. In addition the 6th Division was located too far away from the stocking agency, which in this case was the 4th Base Depot on Banika in the Russells.

General Shepherd believed:

Supply problems, many requiring written correspondence and decisions by high authority, were not simplified by the addition of another senior echelon, the South Pacific Echelon, Fleet Marine Force, Pacific. The recent change in the concept of operations of the Corps, by which administration of divisions is theoretically divorced from the Corps, has not benefited the Division. Supply and administration

so Commander, Task Group 53.2 (Transport Group Baker) rpt in CNO Record, chap 7, p. 32:

cannot, in practice, be separated from command 90

A built-in problem, inherent in the nature of the organization and equipment of a Marine division, appeared on L-Day. The initial lack of resistance beyond the beachhead permitted the landing of many Marines who would otherwise not have gone ashore until scheduled. This caused a shortage of landing craft slated to move cargo to the beaches and in turn brought about a delay in the landing of such selected items of division cargo as motor transport and prime movers, which were ticketed for unloading on L-Day.

The truth is that neither Marine division ever had enough motor transportation either to supply itself adequately or to move its artillery. An allotment of motor vehicles and prime movers which might have been sufficient to the normal small island type of fighting to which Marines were accustomed was insufficient for a long operation such as Okinawa.⁹¹

At the end of the campaign, General del Valle recommended that each infantry regiment be furnished five prime movers with trailers to supplement motor transport already organic to the division. He also recommended that the infantry regiments be given in addition two bulldozers for "initial road, trail, dump clearance..." ⁹² The 1st Division commander noted that motor transport, tractors, and engineering equipment, urgently needed for combat operations were often deadlined for lack of spare parts. To alleviate this situation, he

recommended that, in future logistical planning, provisions should be made for the inclusion of an ample supply of spare parts in resupply shipments.⁹³

According to an officer who was deeply involved in shore party and supply operations at Okinawa:

Logistically, the touchstone of success was . . . interservice cooperation. In many instances, shortages of . . . supplies suffered by one service was made up by another service. It was a unique example of the unification that was developed throughout the campaign through the Central Pacific.94

In the end, hasty field expedients and the overwhelming superiority of American materiel strength, as well as the interservice collaboration, overcame any obstacle to the capture of Okinawa that logistical problems may have caused.

The story of the Okinawa campaign is incomplete without a brief investigation of enemy tactics. Contrary to the Japanese beachhead defense doctrine encountered in earlier Pacific landings, when the enemy strongly defended his beaches or ferociously attacked the invader before he could organize the beachhead, at Okinawa, the Tenth Army met a resistance in depth similar to that experienced by Americans in the Philippines invasion. IGHQ had ordered General Ushijima to fight a long holding action to buy the time necessary for Japan to complete Homeland defenses. If the Americans sustained a high attrition rate while attempting to batter down the Thirty-second Army defenses, so much the better; there would be that fewer Americans in the anticipated in-

^{90 6}th MarDiv SAR, Ph I&II, chap III, p. 6.

⁹¹ Isely and Crowl, Marines and Amphibious War, p. 574.

^{92 1}st MarDiv SAR, chap X, p. 19.

⁹³ Ibid.

⁹⁴ Blakelock ltr 1965.

ICEBERG DISSOLVES 393

vasion of Japan. From the time that the Tenth Army landed over the Hagushi beaches until it encountered the northern outposts of the Shuri line, it was harassed, harried, and delayed by small provisional units and somewhat stronger blocking forces, the latter comprised of veteran regulars.

The fall of Saipan in 1944, if nothing else, brought home to IGHQ the military potential of the United States. This loss caused the Japanese command to accelerate the construction of defense positions in Japan as well as on Iwo Jima and Okinawa. The fast carrier task force air raids on Okinawa beginning in October 1944 spurred General Ushijima's Thirty-second Army on to strengthen Okinawa defenses further. Beginning in mid-April, when the Tenth Army encountered the maze of concentric defense rings encircling Shuri, Americans became painfully aware of the results of these efforts.

The rugged and complex ridgelines in the Shuri area were defended from vast entrenchments, from a wide variety of fortified caves employed as pillboxes, and from elaborate, multi-storied weapons positions and gun emplacements that had been gouged out of the ridges and hills and connected by tunnels, which usually opened on the reverse slopes. "The continued development and improvement of cave warfare was the most outstanding feature of the enemy's tactics on Okinawa." 95

Among other outstanding features of *Thirty-second Army* defense tactics was the use of a considerable amount of reinforcing artillery, mortar, and ma-

chine gun fire. Also, the Japanese made mass *Banzai* charges only infrequently, but with a hopeful view either of exploiting a successful attack or of just keeping the Americans off-balance. The enemy did, however, fritter away his strength and dwindling forces in small-sized counterattacks, which had little chance of success and which were, in most cases, blunted easily by the Americans.

Despite the obvious fact that his *Thirty-second Army* was decisively beaten, General Ushijima must be credited with having successfully accomplished his assigned mission. He did provide Japan with valuable time to complete the homeland defense.

The final act of the Okinawa story unfolded on 26 August 1945, when General of the Army Douglas MacArthurappointed earlier as Supreme Commander for the Allied Powers (SCAP) -authorized General Stilwell to negotiate the surrender of enemy garrisons in the Ryukyus. Responding to orders issued by Stilwell, top enemy commanders reported at the headquarters of the Ryukyus command on 7 September to sign "unconditional surrender documents representing the complete capitulation of the Ryukyus Islands and over 105,000 Army and Navy forces." 96 Witnessing the ten-minute ceremony in addition to those officiating were Army and Marine infantry units and tank platoons, while above it all hundreds of planes flashed by.

⁹⁵ Tenth Army AR, chap 8, p. 4.

⁹⁶ 1st Information and Historical Service, Documents Relating to the Surrender of Japanese Garrison in the Ryukyus and the Occupation of that Area by Elements of the Tenth Army, September and October 1945, dtd Dec45, attached news release.

In a report to the Secretary of the Navy, Fleet Admiral Ernest J. King, CominCh, stated that "the outstanding development of this war, in the field of joint undertakings, was the perfection of amphibious operations, the most difficult of all operations in modern warfare." ⁹⁷ As the next to last giant step

leading to the defeat of Japan, the Okinawa invasion was a prime example of a successful amphibious operation, and the culmination of all that Americans had learned in the Pacific War in the art of mounting a seaborne assault against an enemy-held land mass. This knowledge was to serve well in preparing for the invasion of Japan.

⁹⁷ War Reports, p. 658.

PART III

The End of the War

Future Operations

Following its participation in the sweep of the southern portion of Okinawa in June, on 2 July IIIAC was released from taking part in further mop-up activities. Thereafter, corps units not already in the process of doing so, moved to rehabilitation areas that were either on the island or at bases elsewhere in the Pacific.

IIIAC was detached from Tenth Army and came under the operational control of FMFPac on 15 July, the same day that the corps CP closed on Okinawa and opened on Guam.1 During the period 13-18 July, Corps Troops, less the 1st Armored Amphibian Battalion, a portion of IIIAC Signal Battalion, and a small detachment from the IIIAC staff redeployed to Guam. General Shepherd's 6th Marine Division had begun the move to Guam on 4 July and completed it on the 11th. The 8th Marines (Reinforced) had left Okinawa on the first of the month and by 12 July the whole of the regiment and its reinforcements had rejoined the 2d Marine Division on Saipan. IIIAC Corps Artillery and the 1st Marine Division remained on Okinawa and set up rehabilitation camps on Motobu Peninsula.

About a thousand of General del Valle's 1st Division Marines had been sent to Motobu during the last week of June to begin building campsites for the rest of the division, which had remained in southern Okinawa until the early part of July, when the new camp areas were ready for occupancy. Between 1 and 15 July, some troops and light equipment were moved overland to Motobu; heavy equipment was moved over a water route by way of Oroku in the same period. On the 20th General del Valle opened his CP at the Motobu camp area.²

Originally, the division was to have been rehabilitated in the Hawaiian Islands and a number of units of the rear echelon, which had remained on Pavuvu, had embarked for the new rest area before the Okinawa campaign was over; a few had actually arrived in Hawaii before the remainder was diverted to Okinawa. When the rumor that the division would remain on Okinawa and build its own bivouac area was confirmed, "there was outright dismay and discouragement in high and low ranks." ³ Of the six Marine divi-

¹ IIIAC WarD, Jul45. On 30 June, Major General Keller E. Rockey took over as commander of IIIAC, relieving General Geiger, who shortly thereafter relieved Lieutenant General Holland M. Smith, Commanding General, FMFPac. Brigadier General William A. Worton relieved Brigadier General Merwin H. Silverthorn as IIIAC Chief of Staff. *Ibid.* On the 25th, Major General Thomas E. Bourke had relieved General Rockey as commanding general of the 5th Marine Division. VAC WarD, Jun45.

² 1st MarDiv WarD, Jul45. Major General DeWitt Peck assumed command of the division on 9 August, relieving General del Valle. *Ibid.*, Aug45.

³ McMillan, The Old Breed, p. 424.

sions, the 1st had been away from civilization and in the Pacific for the longest period. As the troops began the displacement to the north:

... the feeling of persecution had begun to go through its classic transformation. 'Well, dammit,' said one man above the rumble of the truck, 'if they can dish it out, I can take it!'

And as he straightened the straps of his pack and turned to look out toward the sea, there were grunts of belligerent agreement behind him.⁴

Even while IIIAC Marines took a breather before preparations for the final operation of the war, the size of the Corps continued to grow. Marine Corps strength on 30 June 1945 was 476,709 men and women, nearly a seventeenfold increase over the size of the Corps in July 1940.5 Over half of the Marines represented by the 1945 total were serving overseas, most of them in the Pacific; 184,800 alone were in FMF ground units. By June, final plans had been initiated to commit them and other forces in the massive assault against Japan.

OPERATIONS OLYMPIC AND CORONET 6

While en route to Hawaii from Iwo Jima, General Harry Schmidt's VAC

was ordered by CinCPac to begin planning for Phase III(c) of Operation ICEBERG, the invasion of Miyako Jima in the Sakishima Gunto, southwest of Okinawa. The VAC command post opened on Maui on 29 March, and on the next day its staff officers flew to Pearl Harbor for a conference at FMFPac headquarters concerning future VAC operations, primarily the Miyako Jima landing. Following their return from Iwo Jima to rest camps on Guam and in the Hawaiian Islands, the 3d, 4th, and 5th Marine Divisions began a period of rehabilitation and filled in their depleted ranks with replacements. Some replacement drafts that had been slated to restore VAC infantry regiments to full strength were diverted to Okinawa, where there was an even greater need for fresh troops. Within a short period of time, other replacements arrived, however, and the three VAC divisions were steadily built up.

When the Iwo Jima veterans were rested and most infantry regiments were again near-T/O strength, General Schmidt's three divisions embarked upon an extensive training program based upon a VAC schedule for the period 23 April to 1 July. By 1 July, all VAC units were to be ready for "amphibious operations involving opposed landings on hostile shores. . . . " 7 Despite the cancellation on 26 April of the Sakishima Gunto operation,8 VAC adhered to the 1 July readiness date, and its divisions keyed their preparations to the requirements of Operation LONG-TOM, which directed assault landings

⁴ Ibid.

⁵ CMC Rpt, 1945.

⁶ Unless otherwise noted, the material in this section is derived from: CinCPac WarDs, Jan-Aug45 (OAB, NHD); USAFMidPac G-5 Hist; IIIAC WarDs, Jun-Aug45; VAC WarDs, Apr-Aug45; War Reports; McMillan, The Old Breed; Johnston, 2d MarDiv Hist; Aurthur and Cohlmia, 3d MarDiv Hist; Proehl, 4th MarDiv Hist; Conner, 5th MarDiv Hist; Cass, 6th MarDiv Hist.

⁷ VAC TrngO 1-45, dtd 15Apr45.

⁸ USAFMidPac G-5 Hist, p. 257.

FUTURE OPERATIONS 399

on the China coast south of Shanghai. The FMFPac warning order issued VAC gave a target date of 20 August, and also said that should this operation be cancelled, another would take place at some date after October.

As reflected in the CinCPOA Joint Staff Study LONGTOM, issued on 27 February 1945,9 Admiral Nimitz' planners assumed that ICEBERG had been completed, Luzon had been captured, and that necessary service forces would be made available for LONGTOM from the United States or sources outside of the Pacific Ocean Areas. The purposes of LONGTOM were "to intensify air attacks against Japan" and "to seize approaches to increase the effectiveness of the blockade against Japan. . . ." 10 The assault forces assigned to LONG-TOM consisted of three Marine divisions in VAC, three Army infantry divisions in IX Corps, and two Army parachute regiments. Once their objective was captured, a garrison air force consisting of three Marine aircraft groups, two Army Air Forces medium bombardment groups, and other naval organizations and Marine aviation would be established. On 16 May, Cin-CPac assigned VAC the duty of developing plans for a future operation based on a Joint Staff study; on 27 May Cin-CPac informed all of the commands concerned that the JCS had ordered Operation OLYMPIC—the invasion of southern Kyushu — executed on 1945. and consequently November LONGTOM was deferred for an indefinite period. It was finally cancelled. On 31 May, CinCPac ordered General Schmidt to report by dispatch to the Commanding General, Sixth Army, for purposes of planning for a future operation—OLYMPIC.

The many changes in strategic planning during the final year of the war with Japan, and particularly in the last six months, reflected the constantly changing aspects of the conflict itself during those 12 months. None of the adjustments that were made, however, deflected from the aims of the Cairo Declaration of 1943, in which the Allies stated their determination to end the war by forcing Japan to surrender unconditionally. At the various major conferences and in their innumerable meetings, the wartime heads of government and the Combined Chiefs of Staff were faced with the problem of deciding just how Japan was to be defeated.

Events during the winter of 1944 and spring of 1945 provided a variety of indications of the course that the war might take in the Pacific in the summer of 1945. The atomic bomb project was near completion but its future was uncertain. It seemed possible that Russia would enter the Pacific battle because Stalin had committed his country to this action at the Yalta Conference in February 1945, but this matter was equally uncertain. Although the successful invasion of Luzon had undoubtedly made the collapse of Japan that much more imminent, American planners were faced with the urgent requirement of deciding the strategy by which the enemy was to be brought to his knees. Two of many alternatives particularly favored by the JCS were: first, to rush the defeat of the Japanese by continuing and intensifying the

⁹ Ibid., p. 263.

¹⁰ Ibid.

existing blockade and bombardment of the Home Islands, and, second, to invade Japan and force the enemy to capitulate when he was left with no other resource. Actually, these two concepts were not so much alternatives as they were parallel steps by which the Allies planned the defeat of Japan.

In July 1944, the JCS had submitted a proposed revision of the SEXTANT timetable of operations against Japan to the Combined Chiefs of Staff for consideration at the OCTAGON Conference to be held at Quebec in September. The American leaders had based their recommendations on one concept, among others, that envisioned an invasion into the industrial heart of Japan following the capture of Formosa. The JCS stated:

While it may be possible to defeat Japan by sustained aerial bombardment and the destruction of her sea and air forces, this would probably involve an unacceptable delay.¹²

The JCS recommendations were accepted at OCTAGON, where the Combined Chiefs approved for planning purposes a new schedule of operations for 1945; Kyushu was to be invaded in October and the Tokyo Plain in December.¹³

The Navy view of an invasion of Japan has been stated succinctly by

Fleet Admiral William D. Leahy, Chief of Staff to Presidents Roosevelt and Truman, who wrote of the Quebec Conference:

... here the coming Battle of Japan was at the top of the agenda. Nothing had happened to alter my conviction that the United States could bring about the surrender of Japan without a costly invasion of the home islands . . . although the Army believed such an offensive necessary to insure victory. 14

Leahy never was in agreement with the proposition that an invasion of Japan was a prerequisite to a final Allied victory, reasoning that:

A large part of the Japanese Navy was already on the bottom of the sea. The same was true of Japanese shipping. There was every indication that our Navy would soon have the rest of Tokyo's warships sunk or out of action. The combined Navy surface and air force action by this time had forced Japan into a position that made her early surrender inevitable. None of us then knew the potentialities of the atomic bomb, but it was my opinion, and I urged it strongly in the Joint Chiefs, that no major land invasion of the Japanese mainland was necessary to win the war. 15

Leahy credits the early pressure for an invasion of Japan to the Army, which:

... did not appear to be able to understand that the Navy, with some Army air assistance, already had defeated Japan. The Army not only was planning a huge land invasion of Japan, but was convinced that we needed Russian assistance as well to bring the war against Japan to a successful conclusion.

¹¹ See pt I, chap 1, *supra*, for a discussion of Allied strategic planning in 1944.

¹² CCS 417/3, 11Jul44, title: Over-All Objective in War Against Japan, cited in Cline, Washington Command Post, p. 339.

¹⁸ CCS 417/8, 9Sep44, title: Op for Defeat of Japan; CCS 417/9, OCTAGON, 11Sep44, title: Over-all Objective in War Against Japan; Min 173d Meeting CCS, 13Sep44, all cited in *Ibid*.

¹⁴ FAdm William D. Leahy, *I Was There* (New York: Whittlesey House, 1950), p. 2, hereafter Leahy, *I Was There*.

¹⁵ Ibid., p. 245.

FUTURE OPERATIONS 401

It did not appear to me that under the then existing conditions there was any necessity for the great expenditure of life involved in a ground force attack on the numerically superior Japanese Army in its home territory. My conclusion, with which the naval representatives [on JCS and JCS planning staffs] agreed, was that America's least expensive course of action was to continue and intensify the air and sea blockade and at the same time to occupy the Philippines.

I believed that a completely blockaded Japan would then fall by its own weight. Consensus of opinion of the Chiefs of Staff supported this proposed strategy, and President Roosevelt approved. 16

Leaders of the Army Air Forces took the Navy view that the Japanese could be forced to surrender-without an invasion of the Home Islands—under the "persuasive powers of the aerial attack and the blockade." 17 It appeared that military planners, however, other "... while not discounting the possibility of a sudden collapse, believed that such a cheap victory was not probable, at least within the eighteen months allotted in the planning tables" established in the revised strategy agreed upon at OCTAGON.18 In the end, the concept that an invasion was necessary prevailed and vigorous efforts were applied in planning and preparing for it.

As the basic directive ordering the invasion of Japan took shape, it became obvious that the command relationship established between MacArthur and Nimitz in the Pacific in 1942 needed revision. Recognizing this need, the JCS designated MacArthur Commander in

Chief, Army Forces in the Pacific (Cin-CAFPac) on 3 April 1945 and gave him control of all Army units in the Pacific except those in the North and Southeast Pacific Areas. This new appointment was in addition to the position he held commander of SWPA. Admiral Nimitz was to retain his position and title as CinCPac-CinCPOA, and would have under his control all naval resources in the Pacific with the exception of those in the Southeast Pacific. The Twentieth Air Force, with its B-29s based in the China-Burma-India Theater as well as in the areas controlled by Nimitz and MacArthur, was to be subject to the requirements of both commanders under the new setup, but would remain under the direction of the JCS.19 In addition, the directive stipulated that the JCS would issue directions for future operations, assign missions, and fix the command responsibility for major operations and campaigns. The JCS also stated that hereafter Mac-Arthur would be responsible for the conduct of land campaigns and Nimitz for naval operations.

On the same day that this directive went out to the Pacific commanders, the JCS sent them another operational directive which among other things, in-

¹⁶ Ibid., p. 259.

¹⁷ Craven and Cate, Matterhorn to Nagaski, p. 703.

¹⁸ Ibid.

¹⁰ JCS 1259/4, dtd 3Apr45, cited in *Ibid*, p. 682; JCS msg to CinCSWPA, CinCPac, and CG, Twentieth AF, dtd 3Apr45 in *Ibid*, and in LtCol Henry G. Morgan, Jr., "Planning the Defeat of Japan: A Study of Total War Strategy" (unpublished MS, OCMH), p. 152. The Twentieth was a strategic air force established in 1944 to operate under the direct control of the JCS. General H. H. Arnold, commanding the AAF, was the executive agent of the JCS to implement its directives concerning the deployment of the very-long-range bombers of the Twentieth.

structed Nimitz to continue and complete the Ryukyus operations in accordance with his earlier orders. Included in this followup message was the provision that the two theater commanders would continue to command forces of the other services then allotted to them and would not transfer these forces except by mutual consent or by order of the JCS. MacArthur was directed to complete the liberation of the Philippines, to plan to occupy North Borneo, and to provide Army forces needed by Nimitz. Both MacArthur and Nimitz were to make plans for the invasion of Japan, cooperating with each other in the task.20

On 30 April, Admiral King proposed to the JCS that they issue the order for the land-sea-air assault of Kyushu.²¹ Less than a month later, on 25 May, the JCS issued the order setting forth the provisions for Operation OLYMPIC and assigned a target date of 1 November 1945 for the invasion.²²

This document presupposed that Japan would be forced to surrender unconditionally as the Allies lowered both its will and its ability to resist, and as the Allies later seized objectives in the industrial heartland of Honshu. The defeat of Japan would be accomplished in two steps. The first, OLYMPIC, was the invasion of Kyushu on 1 November, which was designed to isolate this southernmost island of the Japanese chain,

destroy the enemy forces there, and capture the airfields and bases required to support the second step, Operation CORONET—the invasion of Honshu, tentatively set for March 1946.

At a series of White House conferences following the issuance of the 25 May directive, its contents were discussed but not altered appreciably. The JCS determined at their 14 June meeting that, pending the approval of President Truman, the invasion and seizure of objectives in the Home Islands would constitute the major effort in OLYMPIC and that no other operations would be considered if they did not contribute substantially to the success of the Kyushu landings. On the other hand, the JCS agreed that while preparations for the invasion were taking place, aerial and naval blockades and bombardments of Japan were "to be maintained with all possible vigor." 23

In their meeting with the President on 18 June, both Marshall and King strongly recommended an invasion of Kyushu at the earliest possible date. Admiral King had evidently modified his preference for an invasion of the China coast in the vicinity of Amoy, and decided to go along with Marshall in recommending the landings on Kyushu.24 In accepting Marshall's views. King noted that the more he had studied the matter, the more he was impressed with the strategic location of Kyushu. whose capture he deemed a necessary prerequisite to any siege operations against the rest of Japan.25

²⁰ JCS msg to CinCSWPA, CinCPac, and CG, Twentieth AF, dtd 3Apr45, cited in supra.

²¹ CominCh-CNO Memo to JCS, "Proposed Issue of 'OLYMPIC' Directive," dtd 30Apr45. (OAB, NHD)

²² JCS 1331/3, dtd 25May45, cited in Craven and Cate, *Matterhorn to Nagasaki*, p. 686.

²³ King and Whitehill, King's Naval Record, p. 605.

²⁴ Leahy, I Was There, p. 384.

²⁵ King and Whitehill, op. cit., p. 606.

Despite his concurrence in the plans for the Kyushu landings, King retained his earlier belief that Japan could be defeated by the sea-air power combination and without the necessity of invasion. He was fully aware of the fact that planning for an amphibious operation was a slow and painstaking process, and posed no objection to the preparation of contingency plans for the invasions of Kyushu and the Tokyo Plain. It was apparently for this reason that in June 1945 he joined in the majority decision of the JCS "to make plans for the invasion and seizure of objectives in the Japanese home islands without sharing the Army conviction that such operations were necessary." 26

Marshall advanced the opinion that OLYMPIC "would not cost us more than 63,000 casualties of the 193,000 combatant troops estimated as necessary for the operation." 27 After hearing all arguments and absorbing the estimates, President Truman approved the Kyushu operation, but withheld his approval of a general invasion of Japan for consideration at a later date. He also said that he was in complete favor with any plan that would defeat the enemy with the smallest loss possible of American lives. "It wasn't a matter of dollars. It might require more time—and more dollars—if we did not invade Japan. But it would cost fewer lives." 28 On 29 June, the JCS met again to prepare the military agenda for the impending Potsdam Conference, and firmly set 1 November as the date for OLYMPIC.29

²⁷ Leahy, op. cit., p. 384.

The JCS charged General of the Army MacArthur.30 in his capacity CinCAFPac/CinCSWPA, with the primary responsibility for conducting Operation OLYMPIC including control, in case of exigencies, of the actual amphibious assault through the appropriate naval commander. In addition, Mac-Arthur was to make plans and preparations for continuing the campaign in Japan and to cooperate with Fleet Admiral Nimitz in planning and preparing for the naval and amphibious phases of this aspect of OLYMPIC.

On his part, CinCPac was responsible for the conduct of the naval and amphibious phases of OLYMPIC, subject to the JCS-imposed provision concerning exigencies. Nimitz was required to correlate with and assist MacArthur in the preparation and planning for the campaign in Japan and its conduct. The JCS directive of 25 May enjoined both senior commanders to remember that "The land campaign and requirements ... are primary in the OLYMPIC Operation. Account of this will be taken in the preparation, coordination and execution of plans." 31

Prior to publication of this JCS order, representatives of MacArthur and Nimitz had met in Manila on 16 May 1945 to

²⁶ Ibid., p. 605n.

²⁸ Ibid., p. 385.

²⁹ King and Whitehill, op. cit., p. 606.

³⁰ On 11 December 1944, Congress had authorized President Roosevelt to appoint four Fleet Admirals and four Generals of the Army. The President immediately named King, Leahy, and Nimitz to the naval five-star rank, and Marshall, MacArthur, Eisenhower, and Arnold to the corresponding Army grade. Halsey was named later as the fourth fleet admiral. Ibid., p. 582.

³¹ JCS 1331/3, dtd 25May45, cited in Craven and Cate, Matterhorn to Nagasaki, p. 686.

discuss OLYMPIC plans and preparations. Especially, they were to establish for the record a set of principles or division of responsibilities that would govern whatever action would be taken by either commander or his deputies in organizing for the invasion of Japan. Primarily, these principles concerned impending and future deployments, attachments and detachments from both commands, and logistical plans and troop buildup tasks charged to each commander.32 Upon mutual agreement of these coordinating decisions and after the publication of the JCS implementing order for OLYMPIC, the stage was fairly well set for the moves that would lead to the invasion itself.

Assigned to conduct the Kyushu landings was General Walter Krueger, USA, and his Sixth Army. The following units comprised the OLYMPIC assault force: I Corps, V Amphibious Corps, IX Corps, XI Corps, 40th Infantry Division, 11th Airborne Division, 158th Regimental Combat Team, Sixth Army Troops, and Army Service Command OLYMPIC. Including the personnel in aviation and follow-up echelons, a total of 815,548 troops was to participate in the operation.³³

The fast carrier task groups of Admiral Halsey's Third Fleet were to provide strategic support for the landings while Admiral Spruance's Fifth Fleet conducted the operations immediately concerned with the seizure and occupa-

tion of beaches in southern Kyushu.34 Quite simply, the overall OLYMPIC scheme of maneuver called for three of the four corps assigned to the Sixth Army to make separate landings on the east and west coasts of the southern tip of Kyushu on 1 November, X-Day. (See Map 24.) The fourth corps would not land until at least X plus 3; it was to prepare to make a contingent landing or to reinforce other landing forces on order. After they had captured the beachheads, the landing forces were to fan out, link up, and drive northward to form a line from Sendai to Tsuno. After this deployment had been accomplished, further operations were to be based on expediency influenced by the course of events.35 Because the primary objectives of OLYMPIC forces were airfields and sites for the establishment of bases to be used for staging and mounting CORONET, the conquest of the entire island of Kyushu did not appear necessary. On the other hand, because plans for the conduct of the campaign after the establishment of the Sendai-Tsuno line were fluid, the possibility that all of Kyushu could or should be captured was not excluded.

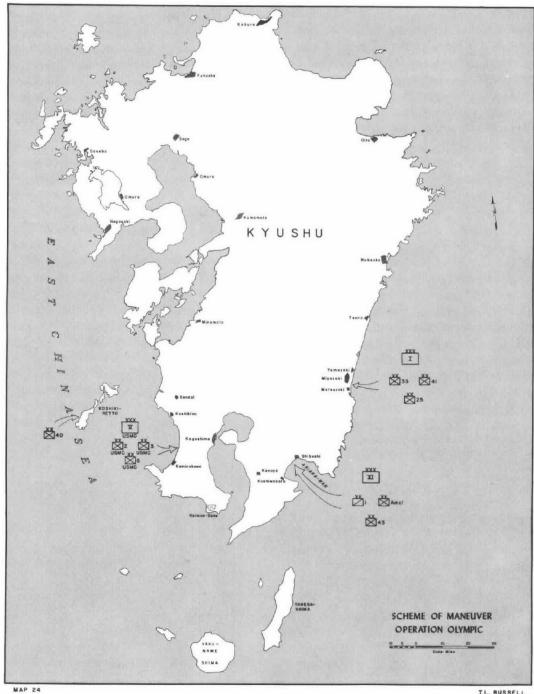
The most critical part of the amphibious phase of OLYMPIC, aside from the

³² CinCPac WarD, May45.

³³ Sixth Army FldO 74, dtd 28May45, Anx 3; CinCAFPac Staff Study—OLYMPIC Operations—Southern Kyushu, dtd 28May45.

³⁴ CinCPac-CinCPOA Joint Staff Study Kyushu Island for OLYMPIC, Ser 0005081, dtd 18Jun45, App C. For OLYMPIC, the Third and Fifth Fleets, which previously had been alternative organizational titles for much the same groupment of ships, became separate entities.

³⁵ A chief source, in addition to the OLYM-PIC plan and the operation orders based on this plan, has been Drs. K. Jack Bauer and Alvin D. Coox, "Olympic vs Ketsu-Go," *Marine Corps Gazette*, v. 49, no. 8 (Aug65), p. 32 ff.



T.L. RUSSELL

assault itself, was thought to be the capture of Kagoshima, near the south-western tip of Kyushu. The importance of this objective lay in the fact that the American planners had selected enormous Kagoshima Bay to become the primary port through which troops and supplies intended for the buildup of CORONET would pass. In addition, Kagoshima and its landlocked bay were to serve as an advanced naval base.

The Kyushu landings were not expected to be easy, for all intelligence estimates had predicted that the island would be heavily defended. Japanese strength on Kyushu was placed at 450,000 troops, of whom nearly half were deployed south of a line between Minamata and Nobeoka, Intelligence agencies believed that another three or four divisions were in the northernmost portion of the island and available as reinforcements, and that other troops could be brought over from Honshu. OLYMPIC planners did not expect that this reinforcement would be a factor to be concerned with, since the enemy would undoubtedly be reluctant to release any of the forces needed on Honshu to defend against future landings there. The Americans also expected that the Japanese would exploit the complex mountainous terrain inland of Kyushu and build formidable defenses to be held by the existing garrison force.

Besides the resistance anticipated from Japanese ground forces, OLYM-PIC intelligence estimates indicated that the enemy had approximately 5,000 Kamikaze planes and pilots available with which to attack the landing forces. Although most of the Special Attack squadrons, like a portion of the ground

units, would be withheld for the defense of Honshu, 60 airfields-and 5 more under construction-had been spotted on Kyushu; 22 of these were located south of the Sendai-Tsuno line. The Japanese response to American air attacks on the Home Islands in the latter period of the Okinawa campaign and following its conclusion indicated that the enemy either did not have the available air strength or the will to fight, or that he lacked both. Another possibility was that Japan was husbanding its resources for a massive air attack on the anticipated American invasion forces. The reported Japanese air strength and the number of fields on which it was based led OLYM-PIC planners to believe that enemy air posed a real threat to the landings. Reports of the presence of numerous suicide submarine and boat bases on the coasts of Kyushu led the Americans to expect trouble from these craft during the assault phase of the operation.

Admiral Spruance's Fifth Fleet, as composed for OLYMPIC, was the largest and most formidable array of its kind yet to appear in the Pacific war. It contained two groups of fast carriers, a gunfire support and covering force, an escort carrier force, and a composite force containing the Third, Fifth, and Seventh Amphibious Forces. This was the first time in the war that three amphibious forces had been assigned to a single operation. The Fifth Fleet also contained a minecraft group and a large assortment of service units.

Admiral Halsey's Third Fleet was comprised of the Second Carrier Task Force and the British Carrier Task Force as well as numerous supporting elements. First of the OLYMPIC forces FUTURE OPERATIONS 407

to go into action before the invasion, the Third Fleet was to make widespread attacks on all of the Home Islands in the period between 28 July and 23 October to destroy the Japanese air potential, interdict communications between Kyushu and Honshu, and to sink anything that was afloat. For 10 days in this preinvasion period, the British contingent would strike at the Hong Kong-Canton area. From X minus 14 to X minus 8, the Third Fleet would concentrate on targets in and around Honshu, Kyushu, and Shikoku to create a diversion and to isolate the scene of the impending invasion. On 23 October, aircraft from two of Halsey's carrier task groups were to join Fifth Fleet planes a series of last-minute against targets in the landing zone while the rest of the Third Fleet would continue to pound installations and targets of opportunity along the Japanese coastlines. When directed by CinCPac after X-Day, Halsey's two groups would be returned to the Third Fleet.36

Third Fleet aircraft were to operate generally east of a boundary drawn down Honshu to the eastern tip of Shikoku. Attacks west of that line and diversionary strikes along the China coast would be flown by the Far East Air Forces (which included the Fifth, Seventh, and Thirteenth Air Forces and the 2d Marine Aircraft Wing) commanded by General George C. Kenney from a forward CP established on Okinawa. In the period following X minus 10, FEAF was to cut communications between the target area and northern Kyushu. When the ground forces had

seized the beachhead and had seized or built airfields inland, and when a sufficiently large garrison force had landed and was ready to maintain airfields and aircraft, Kenney would take over air support of the ground forces from the Navy.

Differing only in the size of the forces and the area involved, preinvasion operations would be conducted along the same successful patterns that had evolved from other Marine and Army landings in the Pacific. Because the invasion of Kerama Retto prior to that of Okinawa had demonstrated the value of obtaining a base on islands that were offshore of the major target, OLYMPIC plans provided for the seizure of Koshiki Retto and other small islands west of Kyushu on X minus 5 by the 40th Infantry Division, The OLYMPIC directive provided also for the capture of the northern portion of Tanegashima south of Kyushu—by the 158th RCT on or after X minus 5 if Japanese guns on the island threatened minesweeping operations. If they did not, the RCT would land as a reinforcing element on X plus 3.

Most of the Army troops assigned to land on X-Day would mount out of, rehearse, and stage in the Philippines; the Marines would hold rehearsals in the Marianas after their units mounted out of that area and the Hawaiian Islands. Because the assault forces were to land on three different and widely separated beaches, there were to be three different H-Hours.

At 0600 on X-Day, Admiral Turner's advance force, after conducting preinvasion operations was to be absorbed by Task Force 40, OLYMPIC Amphib-

³⁶ CinCPac OPlan 1E-45, dtd 8Aug45, p. 8 (OAB, NHD).

ious Force, also commanded by Turner. At some time shortly thereafter,³⁷ the three attack forces would land their landing forces.

The Third Attack Force (Third Amphibious Force, Vice Admiral Theodore S. Wilkinson) was to land XI Corps (1st Cavalry, 43d Infantry, and Americal Divisions) on the east coast of Kyushu on the beaches at the head of Ariake Wan in the Shibushi-Koshiwabaru area. After the consolidation of the beachhead and the capture of Shibushi and its airfield, XI Corps was to drive inland and to the north to make contact with I Corps. Upon establishing contact, the two corps, and VAC also, would form a line and advance northwards to establish the Sendai-Tsuno line. (See Map 24.)

North of the XI Corps beachhead, I Corps (25th, 33d, and 41st Infantry Divisions) was to be landed by the Seventh Attack Force (Seventh Amphibious Force, Vice Admiral Daniel E. Barbey) on beaches in the vicinity of Miyazaki to secure a beachhead in the Yamazaki-Matsuzaki area. I Corps was then to push inland and to the north together with XI Corps.

The third OLYMPIC landing, and the only one to be conducted on the west coast, was that of General Schmidt's VAC (2d, 3d, and 5th Marine Divisions), which was to be lifted to the target by the Fifth Attack Force (Fifth Amphibious Force, Vice Admiral Harry W. Hill). Following its seizure of the Kushikino-Kaminokawa beaches, the assault Marines would fan out to extend

the beachhead to Sendai. In addition, VAC forces were to set up a line between Sendai and Kagoshima to block any Japanese drive down the west coast and the southwestern leg of Kyushu. After consolidating the beachhead, VAC would join the other two corps in the general drive to the north.

Besides the X-Day landings, OLYM-PIC plans called for the reserve force, IX Corps (77th, 81st, and 98th Infantry Divisions), to land in the vicinity of Kaimon-Dake on X plus 3 or later, depending on the situation ashore. Once the whole of IX Corps had landed, it would clear the southwestern shore of Kagoshima Wan and prepare FEAF facilities and installations for other OLYMPIC garrison units.

The 13 assault divisions of the OLYM-PIC force would carry the full burden of the fighting until on or after X plus 22 (23 November), when the 11th Airborne Division, Sixth Army reserve afloat, was scheduled to be off Kyushu and ready to land. General Krueger's planners believed that, based on intelligence estimates of the size of the Japanese defense forces. Sixth Army combat strength would be superior to that of the enemy and would be able to advance to the Sendai-Tsuno line.

The war ended while CORONET was still in the planning stages and there was little material distributed on that operation. A broad outline had been drawn, however, which established that two armies, the Eighth and Tenth, numbering nine infantry and two armored divisions and three Marine Divisions of IIIAC, would land on the Pacific beaches of Honshu leading to the Kanto Plain—between Choshi and Ichinomaya—in

³⁷ The exact time for the three major landings had not yet been determined when OLYM-PIC planning ended.

FUTURE OPERATIONS 409

March 1946. Immediately following the assault armies ashore would be the First Army, redeployed from Europe, with one airborne and ten infantry divisions. The primary objectives of CORONET were to crush Japanese resistance on the plain and to occupy the Tokyo-Yokohama area. If the accomplishment of these objectives did not force the enemy to surrender, the three armies were to fan out and secure the rest of the Home Islands. Ultimately, an air garrison equalling 50 groups was to support these final operations.

On 2 June 1945, shortly after receipt of the OLYMPIC plan, VAC reported to the commander of the Sixth Army for further orders in the impending Kyushu operation. So Even before the actual operation order had been published, enough of the proposed plan had been known and made available to the assault forces to permit them to begin preparations for the landings. Planning and training for OLYMPIC on a division level continued through June and July. Because the tentative mission of the 5th

Marine Division, for instance, originally called for it to be in either the assault or the reserve. General Bourke formed nine BLTs in his division and prepared each one to land at any stage of OLYMPIC. Division artillery and tanks also trained to land on short notice on any designated beach in the VAC target area and to operate under division control. During the summer, 5th Division BLTs rehearsed intensively and made many practice landings. Their training for operations inland stressed the assault of fortified positions, village and street fighting, and the removal of mines and demolitions.39

The 2d and 3d Marine Divisions also prepared vigorously, and like the 5th, rotated their combat veterans home when due, brought their regiments up to strength as they received replacement drafts, including many second-timers, and refurbished their equipment for OLYMPIC. While VAC prepared for this operation and IIIAC awaited its further orders, Marine carrier planes and pilots, along with the Third Fleet and FEAF squadrons, carried the war straight to the heart of the Empire.

³⁸ CG, FMFPac ltr to CMC, dtd 13May46, encl A, Administrative History of FMFPac, p. 7.

³⁹ Conner, 5th MarDiv Hist, p. 130.

The Closing Days

MARINE AIR ON CARRIERS 1

On 18 January 1939, the Secretary of the Navy approved the following mission and organization of Marine Corps aviation:

Marine Corps aviation is to be equipped, organized and trained primarily for the support of the Fleet Marine Force in landing operations and in support of troop activities in the field; and secondarily as replacement squadrons for carrier-based naval aircraft;

The organization, personnel complements, and other details of Marine Corps aviation are to conform as closely as practicable to similar naval aviation organizations;

The Bureau of Aeronautics is to exercise supervision over their respective activities connected with Marine Corps aviation in the manner provided for similar naval aviation units.²

Until carrier-based Marine squadrons supported Tenth Army landings on Okinawa in 1945, Leatherneck pilots had been in a position to support an amphibious assault from its beginning only twice in World War II: at New Georgia and Bougainville. And not until the latter part of 1944, when a few squadrons were assigned to carriers did Marine aviation fulfill its secondary mission.

In all other operations, landings were made so far away from the nearest air base that Marine squadrons had to wait for an airstrip to be completed or a captured one to be put into operation again before they could fly in to begin supporting the ground troops. Assignment to carriers was the only solution by which Marine aviation could carry out the principal missions assigned to it. As soon as it was feasible, Marine squadrons landed on Henderson Field on Guadalcanal, but their basic role was in the air defense of the island, with a secondary emphasis placed on air support. When the American offensive began climbing up the Solomons ladder. Marine pilots flew missions under the control of the Strike Command. Commander Air Solomons.

With the beginning of the Central Pacific campaigns in late 1943, Marine ground commanders became increasingly dissatisfied with the type and amount of air support they received. At Tarawa, defense against air attack and the close support of ground troops were both entrusted to carrier planes flown by Navy pilots. In the opinion of both Navy and Marine officers, the air support at Tarawa left much to be desired in the way of accomplishment. Many apparent shortcomings in this operation indicated that, among other things, truly effective air support was impossible unless the pilots and ground troops had trained as a team.

¹ Unless otherwise noted, the material in this section is derived from: AirIntelBul, Aug-Sep45; Isely and Crowl, Marines and Amphibious War; Sherrod, Marine Air Hist.

² DivAvn OpD, dtd 1Jun45.

THE CLOSING DAYS 411

After the operation General Holland M. Smith recommended that Marine aviators, thoroughly schooled in the principles of direct air support, should be assigned to escort carriers and included in any future amphibious operation undertaken by a Marine division. If this request could not be granted, he continued, the Navy airmen selected for the task should be carefully indoctrinated in the tactics they would employ.³

Granting the validity of General Smith's recommendations concerning the assignment of Marine squadrons to carriers, no one else in the Marine Corps seemed disposed to push for such a program at that time. Earlier in the war, many factors, such as the shortage of manpower and the need to send increasing numbers of air units to inland bases in the Solomons, militated against the employment of Marine air in support of ground operations. The pressure for the employment of Marine Corps planes and pilots in ground support operations increased as the war progressed and the need for such support became apparent.

The criticism of the conduct of air support at Tarawa was later echoed following the end of the Marianas campaign, where Marines believed that the Navy system of controlling close air support missions was too rigid and time consuming. This matter was made an agenda item to be discussed during one of the King-Nimitz Pacific conferences. The item noted that:

During the Saipan operation T.F. 58 was necessarily withdrawn from the immediate area, leaving 8 CVE's to perform a multiplicity of missions, including direct support of ground troops. What are

CinCPac's views as to the following plan to avoid this situation in the future:

- (a) Embark in CVE's Marine aircraft squadrons whose sole duty will be direct support of ground troops.
- (Training in carrier operations will obviously be a preliminary requisite.)
- (b) As soon as airfields are available ashore, transfer those same squadrons ashore to continue direct support of ground troops.⁴

During the 13-22 July 1944 conference, Admiral Nimitz addressed the question of assigning Marines to carriers. In essence, he did not consider the proposal desirable because he believed that "it would require a great deal of extra training and equipping of Marine squadrons for carrier operations, antisubmarine warfare, navigation, etc." 5 In addition, Nimitz believed that the personnel and equipment of the squadrons would have to be revised considerably to make the Marine units suited for both ship-based and advance base operations. He also believed that, if Marines were to be assigned to carriers, there would be a surplus of Navy CVE squadrons. As a final thought, CinCPac stated that the Navy CVE pilots were rapidly gaining experience in ground support operations, and therefore, there was no real need for Marine CVE squadrons.

Admiral King then stated that, in his opinion, the Marine ground forces could be supported adequately without employing Marine aviation squadrons—and "thus prevent two air forces in the Navy." ⁶ For some time, CominCh had

³ VAC AR GALVANIC, dtd 11Jan44, p. 16.

^{&#}x27;Item 68, CominCh Agenda for conference with Adm Nimitz, dtd 10Jul44 (OAB, NHD).

⁵ Minutes, CominCh-CinCPac Conference, 13-22Jul44.

⁶ Ibid.

been concerned that the expansion of Marine Corps aviation strength had exceeded the point where it could be gainfully employed, because there were not that many missions available for Leatherneck pilots. In view of the location of Marine squadrons and the nature and location of U. S. operations in the Pacific, he was right. As of 30 June 1944, Marine Corps aviation strength consisted of 5 wings, 28 groups, 128 squadrons, and 108,578 personnel, of which slightly more than 10,000 were pilots.⁷

Lieutenant General Alexander Vandegrift, who became Commandant of the Marine Corps on 1 January 1944. also was concerned with the status of his air units and had consulted with Admiral King regarding the future employment of those squadrons and pilots sitting in the backwash of the war on South Pacific islands. He proposed that one of the five wings be eliminated, but also argued that to employ the fliers and planes based in the rear areas of the South and Central Pacific gainfully Marine pilots should be assigned to carriers. King agreed in principle to this compromise, but stated that Nimitz' approval had to be gained before any final action could be taken.8

A desire to visit his Marines in the Pacific as well as to determine at first hand the facts surrounding the Saipan command controversy 9 impelled Gen-

eral Vandegrift in late July 1944 to make an inspection trip, in which he covered:

all the force, corps, and division commanders and practically all the regimental and battalion commanders in the field. I went to Saipan, Tinian, and Guam, getting to Guam just before the show was over. Our people did a superb job on all three of those islands, the fighting on all three of them being entirely different. . . .

I went from Guam to Kwajalein to Guadalcanal then up to the Russells to see my old division and to Bougainville to see Ralph Mitchell and his crowd. Then back to Pearl for a three-day session with Nimitz.¹⁰

Accompanying the Commandant were Brigadier Generals Field Harris-the newly appointed Director of Aviationand Gerald C. Thomas, the Director, Division of Plans and Policies. Upon their return to Pearl, they went into conference with Nimitz, Vice Admiral John H. Tower, Deputy CinCPac-CinCPOA. Rear Admiral Forrest P. Sherman, Nimitz' deputy chief of staff and head of his War Plans Division, and Major General Ross E. Rowell, since 1941 head of MAWPac (the forerunner AirFMFPac). The decisions they made in the course of these talks determined the course that Marine aviation was to take in the Pacific for the remainder of the war.

Vandegrift broached the subject of the future employment of Marine squadrons, and informed Nimitz of what had been said in the course of conversations

⁷ FMF Air Status Rpt, 30Jun44.

⁸ Gen Alexander A. Vandegrift comments to Robert Sherrod, dtd Sep49, cited in Sherrod, *Marine Air Hist*, p. 327.

^o For the story of the relief of the 27th Infantry Division commander by Lieutenant General Holland M. Smith, see Shaw, Nalty, and Turnbladh, *The Central Pacific Drive*, pt IV, chap 5.

¹⁰ LtGen Alexander A. Vandegrift ltr to Gen Thomas Holcomb dtd 5Sep44 (Vandegrift Personal Correspondence File, HistBr, HQ-MC).

THE CLOSING DAYS 413

about the matter with CominCh, especially the recommendation that Marines be assigned to carriers. Although Towers argued that there had been no indication in the past that Marines wanted to operate from carriers, Vandegrift and Harris persuaded him that times and attitudes had changed.

It was agreed at this conference that the primary mission of Marine Corps aviation was to support the Marine ground forces and to participate in amphibious assaults. Therefore, in order to focus the activities of Marine aviation on its mission more effectively, the following package of proposals submitted to Admiral King were concurred in by Nimitz with an endorsement stating that it would "more firmly integrate Marine Corps aviation within the Marine Corps and is therefore in the interest of the naval service." ¹¹

Essentially, it was recommended that a complement of Marine squadrons to be employed in the close support of amphibious operations be assigned to one CVE division of six Commencement Bay-class carriers. This complement was to consist of six 18-plane fighter (F4U or F6F aircraft) and six 12-plane torpedo bomber squadrons whose pilots were to be specially trained in the use of rockets with which their planes were to be armed. It was further recommended that a Marine aviator of suitable rank be directed to organize and prepare these squadrons for carrier operations. He later would be assigned to duty on the carrier division staff.

Concerning another aspect of the Marine aviation problem, the conferees agreed that Marine aviation should gradually take over the responsibility for controlling aircraft in direct support of ground troops in amphibious operations. Gradually, and as practicably as possible without impairing the conduct of combat operations then in process, Marine Corps personnel would replace their Navy counterparts in the existing Air Support Control Unit organizations.

One other recommended change was to effect the reorganization of Marine aviation in the Pacific, wherein Marine Aircraft Wings, Pacific, would become Aircraft, Fleet Marine Force, Pacific, in order to identify the Marine air components more closely with the ground elements. This proposal also established the relationship of AirFMFPac with ComAirPac and FMFPac under the overall command of CinCPac.

In addition, the strength and composition of Marine aviation forces in the Pacific was to undergo change. Hereafter, MAGs would be comprised of three 24-plane squadrons instead of four 18-plane squadrons, and the number of Air Warning Squadrons would be cut from 32 to 24 or less in view of the number of Army units of the same type that were scheduled to arrive in the Pacific for future operations.

General Vandegrift signed the basic memorandum listing the proposed recommendations and stated in the last paragraph of this report that "Every effort will be made to increase the mobility and effectiveness of marine aviation by accomplishing such readjustments of personnel and equipment among Headquarters, Service and Tac-

¹¹ CinCPac enforsement, ser 002567, dtd 22Aug44, on CMC secret memo to CominCh, Subj: Marine Aviation in the Pacific, n.d. (OAB, NHD).

tical Squadrons as may be indicated." 12 Admiral King approved the proposals on 10 September 1944 with the proviso that when Army Air Forces units were available in the Pacific to replace certain Marine Corps aviation squadrons, Marine Corps aviation strength would be reduced by or up to the equivalent of one wing.13 In a bucktag comment on the conference proposals, Admiral King wrote: "Good, but does not go far enough towards reducing MarCorps aviation. K." 14 In notifying General Holcomb of what had transpired regarding the future of Marine Corps aviation, General Vandegrift wrote:

Another thing we have done, which I pinch myself now and then to see if I am still awake, we have gotten both Nimitz and King to approve a division of the larger CVEs for use of Marines. That will give us four carriers with a carrier group of Marines aboard, and I can assure you that took some days of hard talking. 15

Following up the approval CominCh for placing Marine planes on carriers, on 28 October 1944, the Chief of Naval Operations directed the formation of the Marine Air Support Division.¹⁶ To comprise this organization, the Commandant of the Marine Corps selected MAG-51, MBDAG-48, and the following squadrons: VMO-351.17 VMF-112, -511, -512, -513, and -514, and VMTB-132, -143, -144, -233, -234, and 454. All of these units were attached to Marine Fleet Air, West Coast, (MarFAirWest) at San Diego and were redesignated as follows: MAG-51 became MASG-48 (Marine Air Support Group), and MBDAG-48 similarly became MASG-51. All of the squadrons attached to these groups were further identified with the following letters "CVS," meaning Carrier Support, as VMF (CVS)-112.

The overall designation given to the all-Marine carrier force was Marine Carrier Groups, Aircraft, Fleet Marine Force, Pacific. The next subordinate echelon to this was the MASG, which was comprised of the fighter and torpedo bomber squadrons for a CVE division of six ships. Each of the escort carriers, in turn, was to have as its air complement a Marine Carrier Group (MCVG) consisting of a Marine Carrier Aircraft

¹² CMC memo to CinCUS [CominCh], Subj: Marine Aviation in the Pacific, n.d. (OAB, NHD).

¹³ CominCh ltr FF1/A4-3 serial 002624 to CinCPac and CMC, Subj: Marine Aviation in the Pacific, dtd 10Sep44 (OAB, NHD).

¹⁴ CominCh bucktag comment dtd 10Sep44 on CinCPac End to *Ibid* (OAB, NHD).

Thomas Holcomb dtd 5Sep44 (Vandegrift Personal Correspondence File; HistBr, HQMC). General Vandegrift was perhaps, being unduly modest, for as General Gerald C. Thomas, former Director of the Division of Plans and Policies and later Assistant CMC, recalled: "General Vandegrift's relations [with King] were pleasant, not familiar, but always on a really good sound basis, and never in my three and a half years with him there [Headquarters Marine Corps], did I see him lose a battle. He won every one of them." Gen Gerald C. Thomas interview with HistBr, HQMC, dtd 26Sep66. (Oral History Collection, HistBr, HQMC).

¹⁰ CNO ltr Op-37-C-fgd serial 08837 to ComAirPac, Chief BuAer, ComFairWest, CGAirFMFPac, and MarFAirWest, Subj: Marine Air Support Division, formation of, dtd 28Oct44 (OAB, NHD).

¹⁷ Although VMO-351 was an observation squadron earlier in the war, its mission was changed later and it became a fighter squadron without a redesignation in its unit identification.

THE CLOSING DAYS 415

Service Detachment (MCASD), a VMF-(CVS), and a VMTB(CVS).

MASG-51 was given four VMFs and four VMTBs to form four active groups, and MASG-48 was given the VMO, a VMF, and two VMTBs, which were to comprise the two replacement groups. Marine Carrier Groups, AirFMFPac, was officially activated on 21 October 1944 at Marine Corps Air Station (MCAS), Santa Barbara, California, with Colonel Albert D. Cooley as commanding officer.

For more than a month before the first MASG squadron went on board its CVE, however, other Marine squadrons had been flying combat missions from the decks of fast carriers on a temporary basis. The appearance of the Kamikaze menace during the Leyte operation in the fall of 1944 created the need for additional fighter-type aircraft aboard the carriers of the Third Fleet. Brigadier General Frank G. Dailey, then a colonel assigned to TF 58 as Vice Admiral Marc A. Mitscher's Marine Air Officer,18 commented that in addition to the requirement for more fighters on the CVs:

putting Marine squadrons aboard with F4Us was due to the fact that the Navy squadrons with their F6Fs did not have the speed or altitude to intercept a Japanese light bomber designated 'Betty,' which appeared about this time. Consequently the Marine squadrons were also used as fleet combat air patrols; in fact, for a time, this was their primary duty. I think it should be emphasized that, prior to this time, the Navy did not consider the

F4U a suitable aircraft for carrier operations because of the known difficulty in take-offs and landings on CVs. When you consider that these [Marine] squadrons were literally picked off the beach with very little CV training to operate under war time conditions, our operational losses were expected and accepted. It is necessary to have experience in carrier operations to appreciate the magnitude of making this transition in such a short time and especially in this type aircraft. The plane crews should also be mentioned, as they were operating under conditions foreign to many of them and kept a high aircraft availability, even by Navy standards.

When the decision was made to put Marine squadrons with F4Us on board the CVEs, it was thought that the operational losses, in view of our experience on fast carriers, would be prohibitive. Here again, we were using aircraft which were not initially considered suitable for the large CVs. And now, we were expected to operate from CVEs. Colonel Albert Cooley was the officer responsible for the successful operations of this venture and proved it could be done. 19

It was not until the end of 1944 that the first of the VMFs boarded a big carrier in the Pacific. Between January and June 1945, 10 Marine fighter squadrons flew from the decks of 5 CVs in major fast carrier task force operations. On 28 December 1944, VMF-124 (Lieutenant Colonel William A. Millington) and -213 (Major Donald P. Frame) boarded the Essex at Ulithi, "equipped with F4U-1D Corsair fighters, the initial introduction of this type aircraft in the Fleet." ²⁰ Two days later, in company with the rest of the Third Fleet, the Essex

¹⁸ Col Frank G. Dailey ltr to Robert Sherrod, dtd 2Jun50, cited in Sherrod, *Marine Air Hist*, p. 343.

¹⁰ BGen Frank G. Dailey ltr to Hd, HistBr, G-3 Div, HQMC, dtd 10Nov65, hereafter Dailey ltr.

²⁰ BGen William A. Millington ltr to Hd, HistBr, G-3 Div, HQMC, dtd 18Nov65.

steamed out of the anchorage bound for a series of strikes on Formosa and Luzon in the period 3-9 January 1945.²¹ The weather during that week of operations was foul and solidly overcast for the greater portion of the time. At the end of their first days aboard the *Essex*, 9 of which were spent at sea, the two Marine squadrons had lost 7 pilots and 13 F4Us solely as a result of operational accidents during instrument flight conditions. One Marine aviator stated: "We just can't learn navigation and carrier operations in a week as well as the Navy does it in six months." ²²

On 10 January, Admiral Halsey's Third Fleet entered the South China Sea to log 3,800 miles in an 11-day series of strikes against targets on the coast of Indochina and on Hong Kong and Formosa.²³ Both Marine squadrons on the Essex participated in the TF 38 raids on Saigon, Hainan, Hong Kong, Swatow, and Formosa. Lieutenant Colonel Millington, the VMF-124 commander, became the air group commander of the Essex on 15 January, when Commander Otto Kinsman, the naval officer holding that position, was killed in action.²⁴

After a last series of strikes on Formosa, the Pescadores, and Sakishima Gunto on 21 January, and following a

photographic mission over Okinawa on the 22d, the Third Fleet retired from the South China Sea and set a course for Ulithi, arriving there on the 25th. At 0001, 27 January, the Third Fleet became the Fifth Fleet when Admiral Spruance assumed tactical command from Halsey.

In their first month of carrier operations, the two Marine squadrons claimed a total of 10 Japanese planes destroyed in the air and 16 on the ground. Marine pilots flew 658 sorties. Operational losses of the squadrons, 7 pilots and 15 aircraft, were considerably greater than the 1 pilot and 2 planes lost in combat.

By 10 February, TF 38—now TF 58 —was ready to sortie against the enemy once more. The target this time was Tokyo, some 1,500 miles due north of Ulithi. Joining the Fifth Fleet were three other large carriers, each with two Marine fighter squadrons in its complement. On the Bennington were VMF-112 (Major Herman Hansen, Jr.) and -123 (Major Everett V. Alward); the Wasp had VMF-216 (Major George E. Dooley) and -217 (Major Jack R. Amend, Jr.); and VMF-221 (Major Edwin S. Roberts, Jr.) and -451 (Major Henry A. Ellis, Jr.) were on the Bunker Hill. Admiral Spruance's fleet now had a total of eight VMFs on four large carriers. Based on the lessons learned in the January operations, all of the Marine pilots "had received intensive navigational training at Ulithi" before boarding the carriers "and would get more en route to Japan ʻin weather not previously considered suitable for CV operations." 25

²¹ For Third Fleet operations in this period, see Samuel E. Morison, The Liberation of the Philippines—History of United States Naval Operations in World War II, v. XIII (Boston: Little, Brown and Company, 1959), pp. 87–92, hereafter Morison, Liberation of the Philippines.

²² Sherrod, Marine Air Hist, p. 333.

²³ Morison, Liberation of the Philippines, pp. 164-174.

²⁴ VMF-124 WarD, Jan45.

²⁵ Col Frank G. Dailey ltr to Robert Sherrod, dtd 2Jun50, op. cit.

THE CLOSING DAYS 417

After the task force had departed Ulithi, all hands learned that their target was to be Tokyo, and that these first carrier-plane raids on the enemy capital were to precede by three days the 19 February invasion of Iwo Jima by VAC troops. It was also announced that the Marine squadrons in TF 58 would furnish air support for the Iwo landing forces beginning on D-Day.

On 16 February, Vice Admiral Marc A. Mitscher's carriers launched their planes to hit the airfields and aircraft factories around Tokyo Bay. Lieutenant Colonel Millington led the first fighter strike from the deck of the Essex as Major David E. Marshall, skipper of VMF-213, took off with his squadron from the same carrier to lead the escort for torpedo and photo-reconnaissance planes headed for the Tokyo area. The other Marine squadrons were given equally important missions. Although the weather on the 16th was abominable. the fifth air sweep of the area launched that day by the Essex and the Bunker Hill found clear weather over their target and had the honor of being "the first Navy [and Marine] fighter planes to arrive over Tokyo." 26 Additional strikes were launched before and shortly after dawn on the 17th, but with the weather worsening rapidly and restricting further flight operations, Admiral Mitscher cancelled the remaining planned strikes, recovered all of his airborne planes, and laid a course for Iwo Jima.

When, on the morning of 19 February, TF 58 was approximately 100 miles away from Iwo, its planes began a series

of prelanding strikes on the target. For 20 minutes, between H minus 55 and H minus 35, 120 fighters and bombers from the fast carriers hit the landing beaches and adjacent areas.²⁷ At 0642, Lieutenant Colonel Millington led a flight of two Marine and two Navy fighter squadrons—flying F4Us and F6Fs, respectively—on a mission to napalm, rocket, and strafe the flanks and high ground along the beaches.

The attacks were delivered from a double-column approach with the divisions of planes breaking to port and starboard, dropping napalm on the first run, pulling out to seaward and repeating attacks with rockets and .50-caliber bullets until the time limit expired. The 48-plane flight then rendezvoused for an H minus 5 strafing attack along the landing beach. These attacks were delivered from north to south in steep dives, all planes pulling out sharply to the right to rejoin the tail element for repeated runs. The attack was moved inland gradually as the landing craft approached the beach so that the bullet-impact area remained 200 yards ahead of the troops. As the troops hit the beach, the bullet-impact area was shifted 500 yards inland to smother the fire from that area against the shore line. Because of naval gunfire in the same area, pull-outs were ordered at 600 feet [altitude]. The flight was ready to stand by for closesupport missions but none was immediately assigned.28

Millington and Marshall had worked out the plan for this low-level attack with the commander of the Landing Force Air Support Control Unit, Colonel Vernon E. Megee, who later said that this was "one of the outstanding examples of

²⁶ Morison, Victory in the Pacific, p. 22.

²⁷ Bartley, Iwo Jima, p. 49.

²⁸ Sherrod, Marine Air Hist, p. 347.

effective precision beach strafing seen during the Pacific War." 29

For several days following D-Day, Marine carrier pilots supported ground operations, and then TF 58 moved on to launch strikes at Chichi Jima. After one day at this target, the fast carriers set a northerly course for a high-speed run to Japan and another round of attacks on Tokyo. The first planes were launched on 25 February when the carriers were approximately 190 miles from the Japanese capital.30 Again the weather was bad, even worse, as a matter of fact. than that which had been experienced during the attacks of 16-17 February. Most of the strikes were diverted to hit secondary targets or targets of opportunity. When flying conditions became impossible before noon. Admiral Mitscher cancelled other sweeps that had been scheduled for later that day. Because weather forecasts for the following day boded no better conditions. Mitscher decided to strike Nagoya and headed the task force in that direction. Early on the 26th, he realized that high winds and heavy seas would prohibit him from launching aircraft. The task force commander then cancelled the strikes, headed for a refueling area, refueled, and then steamed towards Okinawa for a series of attacks on that island on the 1st and 2d of March.

The weather over the Ryukyus was a considerable improvement over that experienced in the Home Islands, and all TF 58 pilots "accomplished the usual pattern of devastation, which now was

almost routine." 31 Following the Okinawa strikes, the carriers returned to Ulithi, arriving there on 4 March, and refitted for an immediate return to sea. The destination of Mitscher's carriers was Kyushu, where TF 58 pilots were to hit the airfields in a series of strikes prior to the invasion of Oknawa. At the Ulithi fleet anchorage, VFM-124 and -213 were detached from the Essex on 10 March and were returned to the United States in the escort carrier Long Island. Three days later, the entire Wasp air group-including VMF-216 and -217-was replaced by an all-Navy group. Upon their detachment, the two Marine squadrons were transferred stateside by way of Ewa.

The ground crewmen of the four VMFs remained on the Wasp and Essex to service the Navy Corsairs, primarily because the Navy crewmen were largely unfamiliar with that type of plane. With the exception of those in the carrierbased VMFs, there were no other F4Us in TF 58 fighter squadrons up to that time. The Essex Marines remained with the carrier until early June: the Marines in the Wasp retired from the fighting much earlier when that ship was hit off Shikoku on 19 March and returned to Ulithi, and then steamed to Bremerton, Washington, via Pearl Harbor, for repairs.32

Although two of Admiral Mitscher's carriers lost their Marine squadrons before TF 58 steamed out of Ulithi on

²⁹ BGen Vernon E. Megee ltr to Dr. Jeter A. Isely, dtd 10Feb50, cited in Isely and Crowl, *Marines and Amphibious War*, p. 507.

so Morison, Victory in the Pacific, p. 57.

³¹ Frederick C. Sherman, Combat Command: The American Aircraft Carriers in the Pacific War (New York: E. P. Dutton & Company, Inc., 1950), p. 342.

³² USS Wasp (CV-18) WarDs, Mar, Apr45 (OAB, NHD).

14 March, the loss was made up when Franklin. carrying VMF-214 (Major Stanley R. Bailey) and -452 (Major Charles P. Weiland), joined the Fifth Fleet. Following a refueling at sea on the 16th, Spruance's fleet began a high-speed run to its target, Kyushu.

The force was within 90 miles of the island when, just prior to dawn on the 18th, the first planes were launched against Kyushu airfields. The TF 58 pilots found few enemy planes on the ground at the target area, and none in the air, and so they bombed hangars and installations instead. Shortly after 0700, the missing Japanese aircraft appeared over the launching areas and began to attack the carriers. The Yorktown, Enterprise, and Intrepid were hit but not damaged badly enough to put them out of commission. The bomb that struck the Enterprise did not explode, and the Intrepid suffered only minor damage from a near miss when a Japanese plane crashed and exploded alongside. Seven crewmen were killed and 69 wounded in the Kamikaze attacks this day.33

On the next day, Mitscher sent his planes against Japanese shipping in the Inland Sea and in the harbors of Kobe and Kure. A short time after the carriers had launched their sweeps, sneak raids began to punish the force. In the case of nearly every carrier that was hit, the damage was caused by a single suicide plane that approached undetected and dove out of the clouds in an attempt to destroy the flattop below. At 0709, a suicider suddenly appeared over the Wasp and landed a bomb which

penetrated the flight deck to the hangar deck, exploded a plane, and caused great damage and many casualties. Within 15 minutes after the attack, damage control parties had repaired vital facilities and put out the fires; by 0800, the Wasp was recovering her planes. A total of 101 men were killed or died of wounds, and 269 were wounded.34 Despite her damage, the Wasp continued to operate with the fleet several more days before limping to Ulithi and on to the States for repair.

Just two minutes before the Wasp was attacked, the Franklin received two bombs from an enemy plane which had approached undetected. The "Big Ben," as she was called by her crewmen, was in the midst of launching her second strike of the morning, and her flight deck was studded with planes warming up and ready to take off. The aircraft were fully armed with bombs and rockets, and their fuel tanks loaded with highly flammable aviation gasoline. The first of the two bombs tore through the flight deck and exploded in the hangar deck, wrecking the forward ele-

³³ Morison, Victory in the Pacific, p. 94.

³⁴ Ibid., p. 95. General Dailey commented on the carriers' Marine guard, "whose duties included manning the 40mm AA batteries, and at least on the Bunker Hill were given credit for several enemy aircraft shot down. They in turn had their casualties by bombings." He also noted that "it was SOP in the fleet that if an interception of an enemy aircraft was made but not completed before coming over the fleet, contact was to be broken and the ships AA fire would take over. At times, both Marine and Navy pilots would be so intent they would follow an enemy aircraft over the fleet regardless of the AA fire and if they didn't get a kill, follow right down until they (the enemy) splashed in the water." Dailey ltr.



VMF(CVS)-511 CORSAIR ready to be launched by catapult from the deck of USS Block Island. (USMC 43750)



AN EXPLOSION rips the critically damaged Franklin as crewmen run for safety. (USN 80-G-237900)

vator; the second bomb hit the flight deck and immediately started fires that spread to the planes that were warming up. The bombs on the planes began exploding, and then the 11.75-inch rockets, "Tiny Tims," with which the aircraft were armed, began going off:

Some screamed by to starboard, some to port, and some straight up the flight deck. The weird aspect of this weapon whooshing by so close is one of the most awful spectacles a human has ever been privileged to see. Some went straight up and some tumbled end over end. Each time one went off the fire-fighting crews forward would instinctively hit the deck.³⁵

Three hours after being hit, the Franklin had lost all way and lay dead in the water. By noon, most of the fires had been extinguished or brought under control and all of the wounded had been evacuated to other ships standing close by. The Pittsburg passed a towline to the carrier and gradually began towing the critically wounded vessel out of the danger area. By 0300 on 20 March, the Franklin had begun to work up her own power and nine hours later she slipped her tow and headed for Ulithi and eventually New York.

In the flaming and exploding inferno following the bombing, *Franklin* lost 724 killed or missing and 265 wounded.³⁶ In these casualty figures, 65 of the dead were pilots and ground crewmen from the two Marine squadrons. Airborne at the time of the attack on the *Franklin*, VMF-214 and -452 pilots landed later

either on the *Hancock* or the *Bennington*, from whose decks they continued attacks on Kyushu until 19 March, when the task force retired from the area. The two Marine squadrons were sent to Marine Corps Air Station, El Centro, California, where they remained until the war ended.

From 23 to 25 March, TF 58 began the last of the softening-up operations on Okinawa before the scheduled invasion. Together with the other squadrons of the *Bennington* air group, VMF-112 and -123 flew many sorties over the target area. On L-Day, only four Marine squadrons—VMF-112 and -123 in the Bennington and VMF-221 and -451 in the Bunker Hill-remained in the task force. All four squadrons together with the Navy pilots napalm bombed and strafed Hagushi beaches on 1 April, and then later in the day hit targets beyond the beachhead. Following the Okinawa ground support missions of the first few days of the operation, TF 58 planes, pilots, and ships were kept busy fending off the destructive Kamikazes. battle against the Japanese suiciders was to keep the Fifth Fleet occupied for the rest of its stay in Okinawa waters. On 11 May, the Bunker Hill became the hapless target of a successful suicide attack, in which the carrier sustained such widespread damage that it was forced to limp to Bremerton for extensive repairs. After three months of VMF-221almost continuous action, and -451 were out of the war. VMF-112 and -123, the last remaining Marine squadrons in TF 38 (the tactical designation changed again on 27 May, when Halsey replaced Spruance and the Fifth

³⁵ Report of the Executive Officer of the Franklin quoted in Morison, Victory in the Pacific, p. 96.

³⁶ *Ibid.*, p. 98.

once more became the Third Fleet),³⁷ operated from the carriers until 8 June, when, following strikes on Kyushu, the *Bennington* was detached from the force and headed for Leyte.

Even before the VMFs had begun operating from the decks of the large carriers with the fleet and the CVE program had gotten underway, other decisions affecting the future role of Marine Corps aviation were being made. Growing out of the deliberations of the Pearl Harbor conferees and the directives of Admiral King, the composition and strength of Marine aviation was to be adjusted.

On 2 November 1944, CominCh issued an order directing the decommissioning of four Marine medium bomber squadrons (VMBs). In reply, the Commandant pointed out that the Marine Corps had, at that time, 12 tactical VMBs and 4 in the replacement training program, and that CinCPac had indicated he needed 8 of these squadrons in the forward area. General Vandegrift further noted that, instead of the 11 agreed upon, 15 Marine squadrons had been recently decommissioned (11 in the 9th MAW and 4 in MarFAirWest) 38 in compliance with Admiral King's directive on 10 September. In view of these facts, the CMC recommended that no

further Marine squadrons should be commissioned at that time.³⁹

Admiral King's senior staff officers agreed with the Commandant's recommendations for several reasons. One was that it had become obvious that the decommissioning of the 15 squadrons had adversely affected the morale of Marine aviation personnel. King's Deputy CNO (Air) stated further that he did not believe it was the proper time to decommission four squadrons arbitrarily in view of the critical shortage of air support in the forward area and especially in the Philippines. He then recommended that no action be taken regarding the VMBs until future requirements for Marine and Army aircraft in the Pacific had been more firmly fixed, because the results of the Leyte campaign could be a determining factor.40 The Deputy CominCh-CNO, Vice Admiral Richard S. Edwards, concurred in these recommendations and further recommended that the matter be studied before a final decision was made.41 Admiral King agreed, directed that the Deputy CNO (Air) and the CMC appoint action officers to conduct the study, and ordered the decommissioning of the VMBs held in abeyance pending a report from these officers.42

A satisfactory solution to this problem, answering both the needs of Marine

³⁷ Regarding these changes in designations, Halsey commented, "Instead of the stagecoach system of keeping the drivers and changing the horses, we changed drivers and kept the horses. It was hard on the horses, but it was effective." Halsey and Bryan, Halsey's Story, p. 197.

³⁸ FMF Air Status Rpts, Oct-Nov44.

³⁰ CMC memo serial 008A30844 to CominCh, dtd 2Nov44 (OAB, NHD).

⁴⁰ Capt Wallace M. Beakley, USN, memo for Adm Cooke, dtd 4Nov44 (OAB, NHD).

⁴¹ Deputy CominCh-CNO memo to Adm King, dtd 7Nov44 (OAB, NHD).

⁴² CominCh memo FF1/A16-3, serial 003246, to Vice CNO and CMC, Subj: Decommissioning of 4 Marine Bombing Squadrons, dtd 8Nov44 (OAB, NHD).

aviation and improving the morale of Marine pilots, was found in the requirements of the CVE program. On 31 January 1945, VMB-621 and -622 of MAG-62, 9th MAW, were redesignated VMTBs and assigned to escort carriers. The next month, on 15 February, VMB-623 and -624 of the same organization were similarly redesignated and reassigned. At the same time, all four squadrons were transferred from the east to the west coast.⁴³

As of 21 December 1944, Marine aviation was organized into 5 wings with 93 tactical squadrons, 29 replacement training squadrons, 3 operational training squadrons, and was assigned 2,342 aircraft as follows:

	CVE	Shore Based	Replacement Training	TOTAL
VMF				
VMFB	108	960	384	1452
VMTB	72	168	96	336
VMB	_	144	48	192
VMF (N)		72	24	96
VMR		120	45	165
VMD		36	12	48
MOTG-81			53	53
TOTAL	180	1500	662	234244

⁴³ DivAvn OpDs, Jan-Feb45; FMF Air Status Rpts, Dec44-Feb45.

Proposed									
	CVE	Shore Based	Replacement Training	Fleet Training	TOTAL	Change			
VMF									
VMFB	540	504	252	34	1330	-122			
VMTB	360	72	36	20	488	+152			
VMB		96			96	- 96			
VMF(N)		72	30		102	+ 6			
VMR		120	45		165				
VMD	12	24	12		48	_			
MOTG-81			65		65	+ 12			
TOTAL	912	888	440	54	2294	— 48 ⁴⁵			

Reflecting the increased emphasis on the Marine CVE program, the Marine Corps proposed an aviation structure which reduced the number of land-based tactical squadrons from 93 to 52 and the replacement and operational training squadrons from 32 to 20. It was also proposed that the squadrons in the CVE program should be increased from 12 to 61, and also that they should be augmented by 2 fleet training squadrons. In effect, while the total Marine aircraft requirement would be reduced by 48 planes, the table above indicates that the fighters and torpedo bombers assigned to the CVE program would be increased from 180 to 912 planes. Al-

[&]quot;Dir, DivAvn, HQMC, memo Op-37-C-fgd for F-15 [AvnSec, Planes Div, CominCh], Subj: Proposed Program of Marine Corps Aviation, dtd 21Dec44 (OAB, NHD).

⁴⁵ Ibid.

though it was also proposed that the 9th Wing, a training unit, be decommissioned, and a Marine Air Training Command, East Coast, formed in its place, this change did not take place until after the war, in early 1946.

In approving the proposed changes, CominCh directed that, hereafter, the training program of Marine Corps squadrons was to emphasize close support of ground troops in amphibious operations. In addition, he stated that a sufficient number of squadrons were to be trained in carrier operations to permit an ultimate total of 16 CVE groups to be embarked simultaneously, and to furnish adequate spare groups." ⁴⁶ February 1946 was the target date set for the completion of the carrier training program.

Concerning other aspects of the Marine aviation program, Admiral King stated that the remaining tactical squadrons were to be organized in two combat wings which would operate from shore bases; their primary mission was to be support of Marine ground troops and defense of bases to which they were assigned. He made it clear that the transition to the new program was not to interfere with the tactical employment of Marine squadrons in current and future operations. Finally, King stated that, when CinCPac so recommended, the 4th MAW was to be decommissioned and its squadrons gradually absorbed into the CVE program.47

Immediately after the formation of Marine Carrier Groups, AirFMFPac, its squadrons began training at the Marine Corps air stations at Mojave and Santa Barbara, California. In accordance with CominCh instructions, a Commencement Bay-class CVE was made available on the west coast to permit the pilots to train for carrier qualification. Four CVEs were to be in operation by 15 February 1945. Each ship was to have an air complement consisting of a VMF(CVS) with 18 Corsairs and Hellcats, and a VMTB (CVS) with 12 Avengers.

This aircraft strength figure was not adhered to, however, for MCVG-1 on the Block Island had "12 TBM, 10 F4U. 8 F6F night fighters and 2 F6F planes. planes, "because the Block Island was equipped with an SP (height finder) radar suitable for night intercepts, hence the day-night character of her assigned air group." 48 The MCVG-4 air complement on the Cape Gloucester consisted of 12 TBMs, 16 F4Us, and 2 F6F photo planes. By careful spotting of the aircraft on the carrier deck, it was found that two additional F4Us could be added to the strength of the group, and when it passed through Hawaii en route to the West Pacific, the Cape Gloucester took on board these two extra planes to give it a total of 32 operating aircraft.49

Before going on board the carriers, the Marine fliers underwent the same

¹⁶ CominCh-CNO memo FF1/A1, serial 00130, to CMC, Subj: Marine Corps Aviation Program, Revision of, dtd 15Jan45 (OAB, NHD).

 $^{^{47}}$ Ibid. The 4th Wing was not disbanded until after the end of the war.

⁴⁸ BGen John F. Dobbin ltr to Hd, HistBr, G-3 Div, HQMC, dtd 3Nov65, hereafter *Dobbin* ltr.

⁴⁰ BGen Donald K. Yost ltr to Hd, HistBr, G-3 Div, HQMC, dtd 30Nov65, hereafter Yost ltr.

type of carrier training that Navy pilots experienced. The training of the Marines additionally emphasized the tactics and techniques to be employed during close support missions. Besides taking part in the regular squadron training program, the new carrier pilots had to learn or refresh their knowledge of the following subjects: communications and flight deck procedures; recognition, survival and first aid; map reading and navigation; ordnance and gunnery; and escape from submerged aircraft procedures effected from a training device called a "Dilbert Dunker." Subjects included in the flight training syllabus were air tactics, night flying, carrier landings, rocket firing, navigation, fixed and free gunnery, and bombing. The flight syllabus for VMTB pilots and crews also included radar search and torpedo drops.50 Once the squadrons were assigned to the CVEs, as part of their shakedown preparations, the pilots had to make eight satisfactory carrier landings to become fully qualified. It was during this period, when the squadrons were training on the CVEs, that a considerable number of operational accidents occurred.

These were caused by a combination of pilot error and aircraft failure arising almost directly out of the design of the F4U-1s and F4U-1Ds, the Corsairs, ⁵¹ flown by Marine fighter squadrons and the flight deck characteristics of the carriers. In comparison with the

much larger and faster CVs, the *Commencement Bay*-class escort carriers made a top speed of only 19 knots, and had flight decks that were only 75 feet wide and 553 feet long.

The length of both Corsair models was slightly more than 33 feet and their wing span was nearly 41 feet. Both F4U types were powered by 2,000-horsepower Pratt and Whitney radial engines. Driving a three-bladed propeller slightly more than 13 feet in diameter, these powerful Corsairs were the first naval aircraft operating in the war with a speed capability in excess of 400 miles per hour. In the opinion of one Marine ace who flew the plane in the Pacific: "The Corsair was a fine carrier plane, and most of us preferred it to the F6F. It was always called 'The Bent Wing Widowmaker.'" ⁵²

The cockpit of the Corsair lay well back in the fuselage, behind a long nose, which severely limited the vision of the pilot while the plane was in a landing attitude. The inverted, low gull wing located forward of and below the pilot restricted his vision during the critical carrier landing approach. The high torque characteristics of the engine, that is, the tendency of the plane to roll to the left and sometimes out of control if power was applied when the plane was travelling at slow speeds, gave the pilot a very small margin of error.⁵³ In landbased operations, hard right rudder and judicious application of full throttle when the plane was taking off, landing, or being waved off were required; aboard the small carriers, these aircraft-han-

⁵⁰ Ibid.

⁵¹ The F4U-1 was assigned to Marine aviation in 1942 and the F4U-1D in 1944. HistBr, G-3 Div, HQMC, Marine Corps Aircraft, 1913-1960—Marine Corps Historical Reference Series, No. 20, reprinted 1964 (Washington, 1962).

⁵² Dobbin ltr.

⁵³ Capt Harvey D. Bradshaw comments to HistBr, G-3 Div, HQMC, dtd 26Apr65.

dling techniques became even more critical.

Despite the aversion of the Navy to use of Corsairs on carriers, many changes had been made in the plane which made it suitable for such employment. These included:

visibility (November 1942), improved aileron action (January 1943), larger bearings in the tail wheels (March 1943), installation of a spoiler on right wing to reduce violence of stalls when under acceleration and to provide new stall warning (November 1943), new oleo strut-filling procedure (May 1944).54

The relative inexperience of the new MCVG pilots in CVE landing operations and the inherent difficulty in flying the Corsair resulted in numerous other training and operational accidents. Although the average number of carrier landings required for pilot qualification was 8, a Corsair pilot had to make a minimum of 20–25 before he could attain a realistic proficiency level.⁵⁵

Takeoffs from the carrier while at sea were the source of another major problem to the Corsair pilots. At best, the top speed of the CVE would provide only 19–19½ knots of headwind on a calm day. Under optimum takeoff conditions, the Corsairs required a minimum headwind of from 20 to 26 knots; a 30-knot headwind was ideal.⁵⁶ Unless optimum wind and speed conditions existed, a Corsair, heavily laden with bombs, rockets, armament, and fuel could not attain flying speed and would drop off the end

of the flight deck into the sea ahead of the carrier. For this reason, the F4Us were launched by catapult in almost every case.

Lieutenant Colonel Royce W. Coln's MCVG-3 pilots on USS *Vella Gulf*, soon found:

... that in practically any external load condition the risk was too unfavorable to try a fly away launch with the F4U. We therefore immediately adopted a SOP that all F4Us and F6Fs [launched] would be catapult shots rather than fly aways. TBMs which were usually spotted all the way aft and under 28-30 knots relative wind with a 2000 pound internal load could fly off with reasonable safety. We also found that with this system we could do a total launch of all aircraft in much less time. 57

MCVG-1 Corsairs on the Block Island were "almost always catapulted," for the carrier "had two Cats. An H4 on the Port and an H2 on the Starboard bow. The H4 gave you a 4G slam and was the greatest feeling a pilot ever had, especially on a black night. You knew you were going all the way the minute you felt it." ⁵⁸

Sometimes the hydraulic-powered catapults failed to accelerate the aircraft to flying speed by the time the Corsair left the flight deck—a "cold-cat shot" in carrier pilot's parlance. In those cases, the pilot often was unable to keep the tail of his plane from dragging. If he could not gain the required flying speed, the plane would "mush" right into the water directly in the path of the sharp-prowed carrier before the

⁵⁴ Sherrod, Marine Air Hist, p. 330.

⁵⁵ Col Louis H. Steman comments to HistBr, G-3 Div, HQMC, dtd 26Apr65.

⁵⁶ Ibid.

⁵⁷ Col Royce W. Coln ltr to CMC dtd 16Nov65, hereafter Coln ltr.

⁵⁸ Dobbin ltr.

pilot could extricate himself from his Corsair. It was in these cases that Dilbert Dunker training proved its worth. More often than not, however, pilot and plane were lost. Despite the occurrence of these shake-down problems, the CVE program was soundly launched.⁵⁹

The first of the Marine escort carriers commissioned was the USS *Block Island*, which embarked Lieutenant Colonel John F. Dobbin's MCVG-1 (VMF (CVS)-511, VMTB (CVS)-233, and CASD-1) at San Diego on 19 March and then headed for Pearl Harbor and duty with the fleet.⁶⁰

On 29 April, the *Block Island* arrived at Ulithi and was ordered to support the Okinawa operation. From 10 May to 19 June, as a component of Task Unit 32.1.3 the carrier alternated between targets in the Sakishima Islands and on Okinawa itself. MCVG-1 planes helped reduce Shuri Castle with 2,000-pound bombs, "and did some close air support work with the Marine Divisions on Okinawa." ("Not as much as we would have liked," Dobbin noted.) 61

In the six-week period of operations in the vicinity of Okinawa, the task unit sortied northward, where its planes conducted strikes against Kagoshima, and as an alternate target when it was weathered in, Amami O Shima. At no time did *Block Island* aircraft encounter opposition over their targets, nor was the carrier itself subject to *Kamikaze* attacks.

Following these operations, the CVE went to Leyte for replenishment. On 25 June, it went to sea again to participate in a three-day series of strikes in support of the landings at Balikpapan, Borneo. Immediately after Japan's surrender, in company with another Marine CVE, the Gilbert Islands, and five destroyer escorts, Block Island participated in a POW rescue operation. These ships steamed to Formosa before the island commander had formally capitulated, and took on board approximately 1,000 Allied POWs who had been imprisoned there.

The USS Gilbert Islands, the second Marine CVE commissioned, embarked Lieutenant Colonel William R. Campbell's MCVG-2 (VMF(CVS)-512, VM-TB(CVS)-143, and CASD-2) on 6 March at San Diego, and left for the Pacific the following month. On 25 May, the carrier arrived off Okinawa and flew its first CAP and close air support strikes. On 1 June, the Gilbert Islands joined the Block Island in TU 32.1.3, then neutralizing enemy installations in the Sakishima Gunto, and later participated in the Balikpapan preinvasion strikes.

Two more Marine CVEs arrived in the Pacific before the end of the war. The *Cape Gloucester*, with Lieutenant Colonel Donald K. Yost's MCVG-4

⁵⁰ Not all Marine aviators were enthused about being stationed aboard carriers, for as General Rogers recalled, he "despised them more than anything in the world. I was scared of them, actually. Well . . . I'd been flying so much longer than almost anyone else, and I would not trust myself to a [landing] signal officer. I couldn't believe that the signal officer was correct. I knew that I was correct." Rogers interview.

^{*}O USS Block Island (CVE-105) WarDs, Mar-Apr45 (OAB, NHD).

⁶¹ Dobbin ltr.

⁶² USS Gilbert Islands (CVE-107) WarDs, Mar-Apr45 (OAB, NHD).

(VMF(CVS)-351, VMTB(CVS)-132, and CASD-4) embarked, arrived at Okinawa on 4 July and was attached to Task Group 31.2 for duty. 63 After spending a few days covering minesweeping operations, the Marine CVE joined three other carriers, and steamed from Okinawa on 1 August to conduct antishipping operations in the East China Sea and to launch strikes against shipping in the Saddle and Parker Island groups near Shanghai at the mouth of Hangchow Bay.

The fighter complements on the Navy CVEs in the task group consisted primarily of FM-2s (the General Motors "Wildcat," a single engine fighter). which did not have the high-altitude performance characteristics οf Marine Corsair. The performance of the Corsair was improved by removal of its rocket rails and one pylon, permitting "VMF-351 pilots to bag four fast high-flying Japanese reconnaissance planes in addition to the one transport they caught on a course between Shanghai and the Japanese homeland." 64

Following the surrender of Japan, the Cape Gloucester debarked its Marine aircraft group at Okinawa and proceeded to Nagasaki where it took on board and transported to Okinawa 260 liberated Australian POWs. MCVG-4 then reboarded the carrier which returned to Japanese waters, over which the Marine pilots provided an air cover for Fifth Fleet minesweeping and occupation forces en route to Sasebo.

While flying a reconnaissance mission over Kyushu, the MCVG commander, Lieutenant Colonel Yost, flew his aircraft into high tension power lines strung across a valley which, because of rain and a low ceiling, he was following back to the coast and the carrier. The engine of his Corsair failed and he was forced to make a wheels-up landing at Omura airfield, "and he became a one-man premature 'invasion' force' 65 which preceded the occupation of Kyushu by approximately a week.

The fourth Marine CVE commissioned was the Vella Gulf, which had Lieutenant Colonel Royce W. Coln's MCVG-3 (VMF(CVS)-513, VMTB (CVS)-234, and CASD-3) on board. It sailed from San Diego on 17 June for Pearl Harbor, where it conducted further training. On 9 July, the carrier left for Saipan by way of Eniwetok and Guam. On 24 and 26 July, the Marine pilots flew strikes north of Guam against Pagan and Rota, two islands which Allied fliers had attacked many times before. The Vella Gulf then proceeded to Okinawa, where it arrived on 9 August, the day that the second atomic bomb was dropped. Following

⁶³ USS Cape Gloucester (CVE-109) WarD, Jul45 (OAB, NHD).

⁶⁴ Yost ltr.

of Ibid. Soon after he landed, a Japanese staff car drove up and an officer notified the Marine that the commanding general of the district wished to see him. The Japanese were very amicable and set up a guard around the plane upon request. At the Japanese head-quarters, Lieutenant Colonel Yost was able to send a message to the American forces in Tokyo and to the Fleet notifying them of his whereabouts. Although the airfield was in poor shape a TBM from the Cape Gloucester was able to land and pick him up the next day. BGen Donald K. Yost comments to HistBr, G-3 Div, HQMC, dtd 14Mar67.

the surrender of Japan, the CVE was assigned to participate in the occupation.

The Salerno Bay, carrying MCVG-5 (VMF(CVS)-514, VMTB(CVS)-144, and CASD-5), and the Puget Sound, carrying MCVG-6 (VMF(CVS)-321, VMTB(CVS)-454, and CASD-6), had not yet arrived in the war zone when the conflict with Japan ended. Thus, only four Marine CVEs saw any action in the Pacific. Although the Marine CVE project had been established to provide Marine fliers for close support of amphibious landings and ground operations, except for a few instances at Okinawa and Balikpapan, the carriers did not fulfill their intended functions.

The Marine CVE program was conceived and activated too late in the war to do more than just begin to prove itself. On the other hand, the *Block Island* and *Gilbert Islands* Marine pilots could probably have been employed to a greater extent in support of ground operations at Okinawa, for both CVEs were in the combat area for a long enough period.

As one of the carrier group commanders observed, the significant aspect of the carrier program was:

The fact that, for the first time, Marine aviation would operate within its ideal 'conceptual' role. This being that Marine Air would perform pre-D-Day operations from carriers, then participate in the amphibious phase. . . . 67

Like many other projects that were born during the last stages of World War II, the concept underlying the program was soundly enough organized and firmly enough established, however, to become an important and integral facet of postwar Marine Corps amphibious warfare doctrine.

FINAL OPERATIONS 68

Allied air and naval pressure on Japan continued unremitting following the fall of Okinawa and in the period that the ground and amphibious forces of both the Central Pacific and Southwest Pacific commands prepared for OLYMPIC. At the 29 June meeting of the JCS, when 1 November was confirmed as the date for the invasion of Kyushu,69 the service chiefs also determined that the blockade from air bases not only on Okinawa and Iwo Jima but also in the Marianas and Philippines was to be intentified. They also agreed upon the following courses of action in the Pacific: defeat of enemy units in all of the Philippines; alloca-

⁶⁶ In addition to those operating squadrons already assigned to carriers, a number of other squadrons, destined for carrier assignment were undergoing training in California at El Toro, Santa Barbara, and Mojave.

⁸⁷ Coln ltr.

^{**}S Unless otherwise noted, the material in this section is derived from: CinCPac Ops, Jun-Aug45; CinCPac WarDs, Jun-Aug 45 (OAB, NHD); USAFMidPac G-5 Hist; USSBS, Japan's Struggle; Butow, Japan's Decision; Herbert Feis, Japan Subdued (Princeton: Princeton University Press, 1961), hereafter Feis, Japan Subdued; Halsey and Bryan, Halsey's Story; King and Whitehill, King's Naval Record; Leahy, I Was There; Harry S. Truman, Year of Decisions—Memoirs, v. I (Garden City, N. Y.: Doubleday & Company, Inc., 1955), hereafter Truman, Memoirs; War Reports.

⁶⁹ On 30 June, CinCPac sent out a warning order for OLYMPIC to his entire command. CinCPac WarD, Jun45 (OAB, NHD).

tion of all of the forces necessary to guarantee the security of Western Pacific sea lanes prior to OLYMPIC; and acquisition of a sea route to Russian Pacific ports, 70 very likely a preparatory measure for the impending entry of Russia into the war with Japan.

During July, further steps were taken to revise and strengthen the preparations and forces for the final operation against Japan. On the 10th, the JCS ordered the China-based XX and XXI Bomber Commands deactivated. The personnel and planes of the former were transferred to Lieutenant General James H. Doolittle's Eighth Air Force, which had deployed from Europe to Okinawa. XXI Bomber Command squadrons were transferred to Lieutenant General Nathan F. Twining's 71 Twentieth Air Force, which was based in the Marianas. The Eighth and Twentieth together would comprise the United States Army Strategic Air Force in the Pacific (USASTAF), commanded by General Carl A. Spaatz. Strategic control of USASTAF would remain with the JCS in the same manner as it had controlled Twentieth Air Force, and similarly General Arnold would be its executive agent.

On 10 July, Nimitz turned over the Seventh Air Force, which had squadrons on Iwo, in the Marianas, and in the Ryukyus, to the commander of the Far East Air Forces (FEAF), General George C. Kenney, who had been air chief of the SWPA throughout the Pacific war. CinCPac also ordered Major General Louis E. Woods' Tactical Air

Force on Okinawa to conduct operations in conjunction with the Eighth Air Force. Kenney's FEAF was expanded on 13 July, and was composed at this time of the Fifth Air Force, which was, for the most part, based in the Ryukyus, and the Thirteenth Air Force, which was based in the Philippines. For OLYMPIC, FEAF was to conduct tactical operations in support of the invasion, and USASTAF was to conduct the strategic bombing of the Home Islands.

Based on the JCS directive of 3 April to Nimitz and McArthur, on 19 July CinCPOA transferred to CinCAFPac the control of U. S.-held areas in the Ryukyus. In turn, Nimitz retained responsibility for the operations of naval units and installations in this area. On 26 July, General Stilwell was ordred to report to MacArthur with the Army forces under his command at 1200 on 31 July, at which time control of the Ryukyus passed from CinCPac-CinCPOA to CinCAFPac.⁷²

While these administrative and command changes were taking place, aircraft from carrier task forces and landbased commands embarked upon an accelerated program of attacks designed to weaken Japan before the invasions of Kyushu and Honshu. From bases in the Marianas, B-29s averaged 1,200 sorties a week in July. These large bombers dropped 42,711 tons of explosives on 39 Japanese industrial centers during the month; a large percentage of the missions were mass incendiary raids.⁷⁸

Okinawa airfields captured during the campaign, and others constructed later

⁷⁰ Leahy, I Was There, p. 385.

⁷¹ General Twining is the brother of retired Marine General Merrill B. Twining.

⁷² CinCPac WarD, Jul45 (OAB, NHD).

⁷³ CinCPac Ops, Jul45, p. 16.

on almost all of the suitable space on the island, were filled to overflowing with aircraft of all types by July. Bombers taking off from Okinawa to hit Japanese targets were often covered by Iwo Jimabased AAF fighters, which also flew fighter-bomber sweeps over the Empire. Kenney's fighters and medium bombers. and Marine F4Us and TBMs (operating with, but not under, the AAF) struck Japan day and night in July, hitting a wide assortment of vital targets on Kyushu, Shikoku, and Honshu in accordance with OLYMPIC preinvasion plans. In completion of the transfer of Okinawa forces from CinCPac to CinCAFPac, on 31 July the Seventh Air Force assumed operational control of the 2d MAW and ADC.

For the Navy, the final phase of the war against Japan opened at dawn on 1 July, when the Third Fleet, stated Halsey:

... sortied from Leyte under a broad directive: we would attack the enemy's home islands, destroy the remnants of his navy, merchant marine, and air power, and cripple his factories and communications. Our planes would strike inland; our big guns would bombard coastal targets; together they would literally bring the war home to the average Japanese citizen.⁷⁴

Halsey's Third Fleet accomplished what it set out to do. Strike day was 10 July, when the fast carrier task force arrived at launching positions and fighter sweeps were sent over Tokyo. Not a single enemy interceptor was in the air; two snooper planes, which investigated the American ships from beyond the ships' AA range, were quickly

shot down by carrier aircraft circling overhead. For the rest of the month in company with TF 37, the fast carrier task force of the British Pacific Fleet which joined on 16 July, TF 38 ranged up and down the Pacific coast of the Japanese islands, maintaining a series of heavy air strikes and surface bombardments against selected targets. "The enemy's failure to hit us implied that he was hoarding his air power against an expected invasion, but most of us believed that he had little air power to hoard." 75

As soon as possible after he had assumed office following the death of President Roosevelt, Truman concentrated his efforts on finding a way to end the war in the Pacific. As the American Commander in Chief, he was kept abreast by his military and civilian advisers of all developments in the war and briefed on plans proposed for future operations. He also faced the problem of getting to know the two other major Allied heads of state and establishing a rapport with them. Truman's heavy workload and the necessity of finding immediate solutions to pressing problems prevented him from leaving Washington for a Big Three meeting. Instead, as an interim measure, he sent Harry L. Hopkins and W. Averell Harriman, the Ambassador to the Soviet Union, to meet with Stalin and his advisers in May.76 Basically, their assignment was to inform Stalin that "we wanted to carry

[&]quot; Halsey and Bryan, Halsey's Story, p. 257.

⁷⁵ Ibid., p. 260.

⁷⁶ Hopkins was sent because, as Roosevelt's trusted advisor, he had met Stalin earlier in the war, when he had made several trips to Moscow to carry out missions for the President.

out the Roosevelt policies." ⁷⁷ Additionally, Harriman and Hopkins were to try to get Stalin to commit himself to Russia's early entry into the war against Japan and to obtain from him a firm date for that event. On 28 May, the two diplomats advised Truman that Stalin had set 8 August as the date he would declare war on Japan.

Stalin also told the Americans that, while he would remain a party to the policy of unconditional surrender, he believed that Japan would not surrender easily if the Allies insisted upon enforcing the provisions of this policy. Stalin concluded that if Japan sued for peace in hopes of obtaining terms that might possibly be less stringent than those implied in an unconditional surrender, the Allies should accept the offer and enforce their will upon the defeated enemy by occupying his homeland.

Truman stated later that he was:

that Stalin had confirmed the understanding reached at Yalta about Russia's entry into the war against Japan. Our military experts had estimated that an invasion of Japan would cost at least five hundred thousand American casualties even if the Japanese forces then in Asia were held on the Chinese mainland. Russian entry into the war was highly important to us. 78

As the Allies drew closer to the heart of the Empire, Truman believed that this Russian action "... would mean the saving of hundreds of thousands of American casualties." ⁷⁹ With further discussion of this matter as one of his more compelling reasons for attending

a conference with Stalin and Churchill, Truman agreed to meet with them on 15 July at Potsdam, a suburb of Berlin.

On the day after the meeting had convened, Truman was informed that the first atomic bomb had been successfully exploded in a test on 16 July at Alamogordo, New Mexico. The next day, Secretary of War Henry L. Stimson flew to Potsdam to give the President the full details of the test. Truman recalled that:

We were not ready to make use of this weapon against the Japanese, although we did not know as yet what effect the new weapon might have physically or psychologically, when used against the enemy. For that reason the military advised that we go ahead with the existing military plans for the invasion of the Japanese home islands.⁸⁰

The atomic bomb project had been kept so secret that the JCS first learned of it as a group only after completion of the test. Marshall, however, had kept King abreast of the progress of the project.⁸¹ On 24 July, Truman casually mentioned to Stalin that the United States had "a new weapon of unusual destructive force. The Russian Premier showed no special interest. All he said was that he was glad to hear of it and hoped that we would make 'good use of it against the Japanese.'" ⁸²

Despite the vast potential suspected of the new weapon—and all the possible implications inherent in its use—and the fact that OLYMPIC preparations and preinvasion operations were well

⁷⁷ Truman, Memoirs, p. 258.

⁷⁸ Ibid., p. 265.

⁷⁹ Ibid.

⁸⁰ *Ibid.*, p. 415.

⁸¹ King and Whitehill, King's Naval Record, p. 621.

⁸² Truman, Memoirs, p. 416.

under way, Admirals Leahy and King and proponents of strategic bombing still held reservations about the need for invading Japan. They were even less in favor of dropping an atomic bomb on that country. They believed that Japan had already been defeated and was ready to surrender. King felt that the President gave his approval for the bomb to be dropped because the Chief Executive feared that too many American troops would be killed in an invasion. King agreed with this estimate, but he thought that:

... had we been willing to wait, the effective naval blockade would, in the course of time, have starved the Japanese into submission through lack of oil, rice, medicines, and other essential materials. The Army, however, with its underestimation of sea power, had insisted upon a direct invasion and an occupational conquest of Japan.83

Faced with the prospect of either invading Japan or destroying that country with atomic bombs, Truman was presented with the suggestion that Japan might choose or even be induced to surrender and end the war sooner than expected. Late in May, Acting Secretary of State Joseph C. Grew, a veteran diplomat who had been American Ambassador to Japan for a 10-year period before the war, suggested that Truman issue a proclamation which called upon the Japanese to submit and guaranteed the continuation of the Emperor as head of state. The President favored the idea and instructed Grew to send his recommendation through regular channels for consideration by the JCS and the StateWar-Navy Coordinating Committee. The latter was a group of senior State, War, and Navy Department officials who assisted their chiefs in handling politico-military matters. When Grew's recommendation was approved in principle, he further recommended that the President's message to the Japanese people be issued at once to coincide with the fall of Okinawa. The JCS demurred. for they wanted to wait until the United States was ready to follow up a Japanese refusal of the peace offer with an actual invasion. Truman then decided not to publish the proclamation until after the Potsdam Conference had begun in order to give his declaration greater weight by including Great Britain and China,84 two of our cobelligerents in the war against Japan, as the joint issuing powers, and by issuing it from the scene of a conference of victorious Allies.

After he had become President, and when he first learned of the development of the atomic bomb, Truman determined that the bomb was to be employed strictly as a weapon of war against purely military targets. The final decision to drop the bomb was to be his alone. Before the Potsdam Conference, he had been given a list of suggested targets and the choice was finally narrowed to four cities in which were located important industrial and military complexes, according to intellireports. gence Hiroshima, Kokura. Niigata, and Nagasaki were chosen in that order, and on 24 July, General Spaatz was directed to send the B-29s of his USASTAF against one of the

⁸³ King and Whitehill, King's Naval Record, p. 621.

⁸⁴ China was neither a party to nor present at the Potsdam Conference.

targets on the first day after 3 August 1945 that weather conditions would permit visual bombing.

On 26 July, the United States, in company with the United Kingdom and the Republic of China, issued what has come to be known as the Potsdam Declaration.85 This surrender ultimatum gave Japan the opportunity to end the war voluntarily or to face utter destruction. The terms offered the Japanese government included assurances that its people would not be enslaved by the victors. On the other hand, Japan's leaders were told that their country was to be disarmed, shorn of its conquests of 50-years' standing, and deprived of its war-making potential in all sectors. The authority and influence of the militarists were to be eliminated, and "until a new order is established and until there is conclusive proof that Japan's war-making power is destroyed, Japan shall be occupied by the Allies." 86 Further, the enemy was told that his countrymen would be permitted access to sources of raw materials and be given an opportunity to develop their own form of democratic self-government. Upon receipt of the Potsdam Declaration, Japan could choose to surrender unconditionally or face complete annihilation. Disregarding all reality by not accepting the terms of the declaration, Japan chose the suicidal course. On 28 July, Radio Tokyo broadcast Prime Minister Suzuki's statement that he believed:

... the Joint Proclamation by the three countries is nothing but a rehash of the

Cairo Declaration. As for the Government, it does not find any important value in it, and there is no other recourse but to ignore it entirely and resolutely fight for the successful conclusion of this war.⁸⁷

With this tacit rejection, Truman decided that the fastest way of ending the war with a minimum of U. S. casualties was to drop the bomb.

The Potsdam Conference was recessed briefly from 26 to 28 July, while Prime Minister Churchill left for London to learn that, following the counting of the absentee ballots holding the vote of British servicemen, he had been defeated in the general elections and had been replaced by Clement Atlee. At the first evening session following the end of this recess. Stalin stated that on 13 July, Japan had approached the Soviet Union with a request that it mediate an end to the Pacific War, but that Russia would refuse to do so. Truman thanked him in the name of the signatories to the Potsdam Declaration, and restated their determination to hew to the ultimatum delivered in that document.

This was not the first time that Japan made peace overtures. In September 1944, the Swedish Minister in Tokyo had been approached by an unnamed high-level Japanese official, who said that, in order to obtain peace, Japan was prepared to surrender territories that were taken from Great Britain and would recognize all former British investments in East Asia. The Tokyobased Swedish foreign officer passed word of this encounter to his seniors in Stockholm, ending his report with the comment: "Behind the man who gave me this message there stands one of the

⁸⁵ See Butow, Japan's Decision to Surrender pp. 243-244, for full text.

 $^{^{80}}$ Ibid., Article 3 (b) of the Potsdam Declaration.

⁸⁷ Quoted in Feis, Japan Subdued, p. 97.

best known statesmen in Japan and there is no doubt that this attempt must be considered as a serious one." 88 Stockholm passed the information on to London, which had Lord Halifax, the British Ambassador to the United States, notify Secretary of State Cordell Hull of the conversation.

Hull concurred both with a British proposal to make no reply to the indirect Japanese approach and with London's suggestion to the Swedish Minister for Foreign Affairs that he "reply, if he so wishes, that the Swedish Government considered it useless to deliver such a message to His Majesty's Government in the United Kingdom." 89 Although nothing further came from this attempt of the Japanese another message was received in Stockholm from its Minister in Tokyo to the effect "that he had been advised that the Japanese Foreign Minister was himself preparing to apthe British Government." 90 proach Despite the fact that no additional material on this matter has appeared, it is safe to assume that the reaction of the Allies to this second approach would have been the same as it was to the first.

On 6 August, the first atomic bomb was dropped on Hiroshima. When the apparently heavy loss of life and widespread damage caused by this bombing did not impel the Japanese government to take any steps to end the war, General Spaatz was ordered to continue operations as planned. A second atomic bomb was dropped on Nagasaki on 9 August. During the interval between these atomic attacks, 550 B-29s and carrier aircraft struck at Japan in day and night raids, and on 8 August the Soviet Union delivered a declaration of war on Japan, effective the next day. On 10 August, Japan sued for peace on the basis of the terms enunciated in the Potsdam Declaration.

The next day, in reply to the Japanese suit, President Truman told the defeated power that a supreme commander would accept its surrender. In addition, Japan was told that the Emperor and the Japanese High Command would have to issue a cease fire to all Japanese armed forces before the Allies could accept its capitulation. Three days of frantic discussions ensued in Tokyo before the Mikado's government could agree on how best to accept Potsdam terms and what reply to give to Truman's note of the 11th.

Meanwhile, on 13–14 August, B–29s dropped 5½ million leaflets, printed in Japanese, which contained a text of the Japanese surrender offer, the American reply, and the terms of the Potsdam Declaration. Other leaflet drops were scheduled for 15 and 16 August.

Up to 13 August, the Japanese people were only vaguely aware of the fact that their country was losing the war, and had no idea that the government was suing for peace. Now that this was common knowledge, the Emperor's hand was strengthened and he could take final

ss Paraphrase of a telegram from the Swedish Minister of Foreign Affairs to the British Foreign Office, dtd 24Sep44, quoted in Department of State, Foreign Relations of the United States: Diplomatic Papers, 1944. The Near East, South Asia, and Africa. The Far East, v. V (Washington: GPO, 1965), p. 1184.

^{°°} Chief, Div of British Commonwealth Affairs, U. S. Department of State, memo to Adm William D. Leahy, CofS, U. S. Army and Navy, dtd 10Oct44, cited in *Ibid.*, p. 1186.

action without worrying about extremists, who might have otherwise attempted to keep Japan in the war. Further strengthening the Emperor's position was the fact that Japan was to be permitted a conditional surrender, the condition being that the institution of the Emperor would be retained.

On 14 August, Hirohito asked the Swiss government to relay to the Allies a message stating that he had issued an Imperial Rescript that denoted Japanese acceptance of the provisions of the Potsdam Declaration. The message also stated that he was ordering his commanders to cease fire and to surrender their forces to, and to issue such orders as might be required by, representatives of the Supreme Commander for the Allied Powers, General MacArthur.

President Truman then notified the Japanese government that he regarded this message as a full acceptance of the Potsdam Declaration and ordered the Emperor to command all Japanese forces everywhere to cease fire immediately. The Japanese were ordered also to send envoys to Manila to discuss arrangements for the formal surrender with MacArthur and his aides. On 14 August, CinCPOA issued the following message to all of his forces in the Pacific Ocean Areas: "OFFENSIVE OPERATIONS AGAINST JAPANESE FORCES WILL CEASE AT ONCE X CONTINUE SEARCHES AND PA-TROLS X MAINTAIN DEFENSIVE AND INTERNAL SECURITY MEAS-URES AT HIGHEST LEVEL AND BEWARE OF TREACHERY." 91 At

1900 that same day, President Truman announced that a cease fire was in effect, and that the war was over.

THE SILENT GUNS 92

Almost immediately after announcing the capitulation of Japan, President Truman issued a directive to General MacArthur, designating him Supreme Commander for the Allied Powers (SCAP) and giving him the power to accept the surrender of Japan for the governments of the United States, Republic of China, United Kingdom, and Union of Soviet Socialist Republics. Each of the heads of state of these governments was to designate a representative to be with MacArthur at the surrender ceremony and to sign the instrument of surrender for his country; Truman chose Admiral Nimitz as the American signatory. From the moment that the Japanese signed the surrender document, the authority of the Emperor and Japanese government to rule was subject to MacArthur, who, as SCAP, had supreme command over all Allied land, sea, and air forces that were to be allocated for employment on occupation duty in Japan.

On 20 August, when the Japanese emissaries arrived in Manila to review the instructions relating to the surrender, they received MacArthur's General Order No. 1, which had been prepared earlier in expectation of the end

⁶¹ Quoted in Halsey and Bryan, Halsey's Story, p. 272.

⁰² Unless otherwise noted, the material in this section is derived from: CinCPac Ops, Aug-Sep45; CinCPac WarDs, Aug-Sep45; USAFMidPac G-5 Hist; Butow, Japan's Decision; Feis, Japan Subdued; Halsey and Bryan, Halsey's Story; Truman, Memoirs; War Reports.

of the war. Under the terms of this document. Japanese commanders forces in the Pacific islands south of Japan were to surrender to Nimitz or his representatives, and commanders of forces in Japan proper, the Philippines. and the southern section of Korea were to surrender to MacArthur or to his representatives. On 15 August, the JCS amplified General Order No. directing the occupation of the key areas of Japan, Korea, and the China coast. Under a system of priorities, the swift occupation of Japan was to be regarded as the supreme operation and would have first call on all available resources. Next in order was the early occupation of Seoul and acceptance of the surrender of Japanese forces in that area. Operations to be undertaken on the coast of China and on Formosa were to follow when forces and transport were available.

The immediate purpose of occupying the China coast by gaining control of key ports and communications centers was to extend such assistance to Chiang Kai-shek's Nationalist forces in China as was practicable without American involvement in a major land campaign. As the first of the Allies to go to war against Japan, the Chinese government was expected to accept the surrender of the Japanese on the mainland. The situation on Chinese soil, and especially in those great sections of the nation under Japanese control, was so confused, however, that it appeared impracticable, if not altogether impossible, for the Nationalist Government to fulfill its function as stated in MacArthur's General Order No. 1, viz., to take the Japanese surrender. Although the Chinese Communists had fought the Japanese, they had been fighting the Nationalists as well, and were in fact, still trying to gain the upper hand in China when the war against Japan ended. To prevent large stores of Japanese arms and equipment from falling into the hands of the Communists, the Japanese forces in China were instructed to surrender only to Chiang Kai-shek or his representatives.

The conflict between the Communists and the Nationalists had been going on for many years before and slackened only slightly during World War II, when in the interests of national unity, both parties turned their attention to ousting the Japanese from the country. With the end of the war and the impending surrender of large Japanese forces, the Chinese civil war threatened to break out anew and on a larger scale than before, but this time with international implications which threatened the newly won peace. This, then, was what faced the Allies in China.

When Lieutenant General Albert C. Wedemeyer, commander of U.S. forces in China, apprised Washington of the explosive situation then existing in China and of the need to take vigorous action there to assist Chiang Kai-shek in re-establishing the authority of his government, he was directed to arrange for the movement of Chinese troops on American transport planes and ships into all areas in China and Formosa held by the Japanese in order to disarm and repatriate the defeated enemy. Previously prepared plans were then approved for sending in Marines and soldiers to help Nationalist forces secure key Chinese ports and communication centers.⁹³ At this time, while attention was focused on the situation in China briefly, MacArthur's head-quarters in Manila prepared for the surrender ceremony in Tokyo Bay and prepared to implement plans approved earlier for the occupation of Japan.

At Manila, the Japanese delegation was informed that MacArthur would formally accept the surrender of Japan in Tokyo Bay on 31 August on board the USS *Missouri*. According to the preliminary plans, 150 AAF technicians were to land on 26 August at Atsugi Airdrome, 14 miles southwest of Tokyo, to prepare the way for a subsequent large-scale landing two days later by the 11th Airborne Division and advance headquarters of the Eighth Army, FEAF, and Army Forces, Pacific—a total of approximately 7,500 men in all.

Elements of the Third Fleet were to enter Sagami Bay on the 26th also, while Japanese harbor pilots were to maneuver other naval units directly into Tokyo Bay on the same day.

Two days later, the Fleet Landing Force (TG 31.3), comprised of the 4th Marines (Reinforced) and commanded by Brigadier General William T. Clement, ADC of the 6th Marine Division, was to go ashore on Miura Peninsula, 30 miles southwest of Tokyo, and take over the Yokosuka Naval Base. On the same day, MacArthur was to land at Atsugi to discuss the conduct of the full occupation with mem-

bers of the *IGHQ*. Further airborne and naval landings were to continue on the 29th and 30th, and on the 31st, as additional occupation forces landed, the surrender ceremony was to take place on the *Missouri*. Because a typhoon struck the Home Islands during the latter part of August, the entire schedule for the occupation was postponed two days, and the surrender ceremony was rescheduled for 2 September.

On 27 August, however, the transports carrying the Fleet Landing Force and its components had already arrived in Sagami Bay to find it congested with the warships making up the Fleet Flagship Group, which was waiting to enter Tokyo Bay for the surrender ceremonies. To relieve the congestion, Missouri and three destroyers steamed towards the channel leading to Tokyo Bay in order to pick up the Japanese pilots who would navigate the ships to their anchorages in the bay. After the Fleet Flagship Group had entered the bay, TG 30.2 (British Flagship Group), TF 35 (including TG 35.90 (Support Force), TF 37 (British Support Force), and TF 31 (Yokosuka Occupation Force) followed in that order. While an air umbrella of hundreds of planes from TF 38 carriers covered the task forces and groups slowly moving in Sagami Wan. many more land-based fighters and bombers from Okinawa and Iwo Jima patrolled the skies over Japan proper.

The 150 technicians from the Fifth Air Force landed at Atsugi on the 28th with their emergency communications and airfield engineering equipment and began operations preparatory to subsequent landings. On the 30th, the 11th Airborne Division and the various ad-

 $^{^{\}rm 93}$ See pt V below, "North China Marines," for a continuation and fuller exposition of this story.

⁹⁴ The occupation of Yokosuka by the 4th Marines will be treated in fuller detail in pt IV, "Occupation of Japan," below.

vance headquarters staffs arrived at Atsugi from Okinawa. Meanwhile, in conjunction with the arrival of the airborne division, an amphibious landing force comprising U. S. Marines and sailors, British sailors, and Royal Marines went ashore at Yokosuka and occupied the harbor forts off Miura Peninsula.

During the last day of the month, Fleet Landing Force troops consolidated their hold on the occupied naval base and prepared to send patrols down the peninsula to demilitarize outlying installations. By the close of 1 September, as the hour for the Japanese surrender approached, Allied troops had gained control of most of the strategic area along the shores of Tokyo Bay, excepting Tokyo itself.

At 0908, the instrument of surrender was signed on board the Missouri. Signing first for Japan on behalf of the Emperor and the Japanese Government was Foreign Minister Mamouri Shigemitsu. Next was General Yoshijiro Umezu, Chief of Staff of the Army, who signed for the Imperial General Headquarters. General MacArthur then signed as Supreme Commander for the Allied Powers. Flanking him were two officers who had been recently released from a prison camp near Mukden and invited by him to witness the surrender: Lieutenant General Jonathan M. Wainwright, the defender of Bataan and Corregidor, and Lieutenant General Arthur E. Percival, the British commander of Singapore at the time of its capture. Following his signing, MacArthur called upon the representatives of the Allied Powers to sign in the following order: the United States, the Republic of China, the United Kingdom, the Union of Soviet Socialist Republics, the Commonwealth of Australia, the Dominion of Canada, the Provisional Government of the French Republic, the United Kingdom of the Netherlands, and the Dominion of New Zealand. As these signatories fixed their names to the two documents-one for the Allies, and a duplicate for Japan-a mass flight of 450 aircraft from TF 38 "roared over the Missouri masthigh." 95 After all had signed, General MacArthur ended the ceremonies, saying :"Let us pray that peace be now restored to the world and that God will preseve it always. These proceedings are now closed." 96

In addition to the principals and the signatories present at the signing many Allied flag and general officers who had participated in the war against Japan were witnesses. Ship's personnel from the Missouri and Marines from her detachment manned every possible vantage point. The Marine officers present were Lieutenant General Roy S. Geiger and his aide, Major Roy Owsley from FMFPac: Brigadier General William T. Clement, commander of the Fleet Landing Force: Brigadier General Joseph H. Fellows, from the staff of CinCPac-CinCPOA; and the officers of the Marine detachment of the Missouri, Captain John W. Kelley, and First Lieutenants Francis I. Fenton, Jr., Alfred E. W. Kelley, and Josiah W. Bill. 97

Although the signing of the surrender document formally ended the war in the

⁹⁵ Halsey and Bryan, Halsey's Story, p. 283.

⁹⁶ Morison, Victory in the Pacific, p. 366.

⁹⁷ Records Group 24, Records of the Bureau of Naval Personnel, Log of USS *Missouri*, entry of 2Sep45 (National Archives).



AMONG THE FEW MARINES present at the surrender ceremony on USS Missouri are (1) Lieutenant General Roy S. Geiger and (2) Brigadier General Joseph H. Fellows. (USA SC211066)



CORSAIRS AND HELLCATS fly in formation over Tokyo Bay during the surrender ceremonies. In the left foreground is the Missouri. (USN 80-G-421130)

Pacific, it did not mean that the world would return to normalcy or that all Marines would once again take up peacetime types of duty. A drastic reduction in Marine Corps strength in the immediate postwar era did not necessarily mean a commensurate reduction in the number and types of responsible missions assigned the Corps, for the increased role of the United States in international affairs after the war had a direct bearing on what Marines were to do and where they were to do it. In addition to the assignment of part of the VAC to occupation duty in Japan and the deployment of IIIAC troops to China, some Marines participated in the surrender of Japanese-held islands and their later occupation, other Marines were assigned to reactivated peacetime garrisons in the Pacific Ocean Areas, and the majority was rotated back to the United States and released or discharged from active duty.

THE MARINE CORPS AT THE END OF THE WAR 98

By V-J Day, the day that the surrender was signed, the Marine Corps had reached a peak strength of 485,833. Of this figure, 242,043 Marines were

serving overseas. The major portion of the overseas figure—190,945—consisted of ground forces in six Marine divisions. a Fleet Marine Force headquarters, three amphibious force headquarters. and supporting service and tactical units. Total Marine Corps aviation strength 31 August 1945 was on 101,182; 61,098 Marines in this figure were serving overseas in four Marine aircraft wings, an Air, Fleet Marine Force headquarters, and supporting service and headquarters squadrons.

The major Marine ground commands in the Pacific at this time consisted of FMFPac at Oahu, IIIAC on Guam, and VAC on Maui. The Marine divisions were located as follows: 1st on Okinawa, 2d on Saipan, 3d on Guam, 4th on Maui, the 5th at sea en route to Japan. and the 6th, less the 4th RCT at Yokosuka, on Guam. Of the Marine aviation organizations, AirFMFPac was based at Ewa, the 1st MAW was at Mindanao, the 2d on Okinawa, the 3d at Ewa, and the 4th on Majuro. The groups and squadrons of these four wings were based either with the wing headquarters or on various islands throughout the Pacific. Attached to the 3d Wing was a Marine carrier group in four escort carriers that were under the operational control of Carrier Division 27.

Fleet Marine Force ground and training-replacement activities on the east coast of the United States in August 1945 consisted of the Marine Training Command and the 7th Separate Infantry Battalion at Camp Lejeune, the Marine Corps Base Depot at Norfolk, and the Training Battalion and the Field Artillery Training Battalion at the Marine Corps Schools, Quantico. On the west

os Unless otherwise noted, the material in this section is derived from: CMC Rpt, 1946; FMFPac Hist; FMF Grd and Air Status Rpts, Aug45; USMC HistDiv, Administrative History of the United States Marine Corps in the Post-war Period (1Sep45-1Oct46), dtd 19Aug-47, hereafter USMC Admin Hist; CG, FMF-Pac, Administrative Activities of the Fleet Marine Force, Pacific, 1Sep45-1Oct46, encl A to CG, FMFPac ltr to CMC, ser 2863, dtd 24May47, hereafter FMFPac Admin Hist, 1945-1946.

coast, the Marine Training and Replacement Command, San Diego Area, was responsible for training and replacement functions at Camps Pendleton and Elliott.

Marine aviation operations in the United States were under the control of two commands. The 9th MAW, with headquarters at the Marine Corps Air Station, Cherry Point, N.C., was responsible for aviation training and replacement activities on the east coast. Marine Fleet Air, West Coast, with headquarters at the Marine Corps Air Station, Miramar, Calif., held similar responsibilities on the west coast.

Besides these Marine air and ground training and replacement commands in the United States were Marine Corps recruit depots at Parris Island, S. C., and San Diego, California, and numerous posts, stations, and independent guard detachments attached to various naval facilities. All of these, as well as the FMF organizations, were to face drastic revision as the Marine Corps began to revert to a peacetime status.

Four major personnel problem areas facing the Marine Corps, like the other Services at the beginning of the postwar period, concerned demobilization, disbandment of activities and suspension program; personnel procurement; and postwar, fiscal, and mobilization planning. The most immediate problem facing the Commandant in the period 1 September 1945 to 1 October 1946 when wartime and immediate postwar exigencies had eased—was the rapid demobilization of his Corps, for, in effect, all of the personnel problems of the Marine Corps related in one way or another to demobilization.

On 11 August 1945, the Commandant submitted to the Secretary of the Navy a general plan, commonly known later as the Point System, which governed the discharge and separation of enlisted Marines.⁹⁹ Approved on the 15th, this plan was intended to supplement, but not replace, existing Marine Corps policy and directives concerning discharges and releases. It also provided the most equitable means of establishing the priority in which Marines 100 were to be released by computing their service credits. Each Marine received 1 point for each month of service from 16 September 1940; 1 point for each month overseas or on duty afloat from 16 September 1940; 5 points for each decoration and for each campaign or engagement for which a battle star was awarded; and 12 points for each child under 18 years of age, but not more than 36 points for children. With 12 May 1945 as the cutoff date for computations, the critical score to be used when the plan first went into effect on 1 September was 85 points for male Marines and 25 points for Women Reservists. The original plan provided that the critical scores would be reduced to reflect changes in the missions, and therefore the personnel requirements, of the Marine Corps. The plan also provided that enlisted personnel with sufficient discharge points could remain on active duty for as long as they wanted to, and for the time that their services were required, without their having to sign an enlistment contract. Conversely, the Marine Corps found it necessary to

⁹⁹ G-1 OpD, Aug45; USMC Admin Hist, p. 2. ¹⁰⁰ The provisions of this plan did not apply to regular enlisted Marines serving under a four-year contract or the extension thereof.

retain on active duty, until their reliefs were procured and trained, certain key personnel who otherwise had amassed the required score for release and discharge.

Since the number of officers to be released was relatively smaller than the number of enlisted men involved, the Marine Corps gave individual consideration to the case of each officer. Because it had obtained its officers from various sources during the war, the Corps had to provide for either the demobilization, integration into the regular component, or return to enlisted ranks of each officer concerned.

On 10 October 1945, Marine Separation Centers were activated at the United States Naval Training Centers at Bainbridge, Maryland, and Great Lakes, Illinois. Initially, the Bainbridge center was set up to handle a maximum of 400 discharges a day, but by 19 November its quota had been exceeded, and two months later the center was processing 500 discharges a day.¹⁰¹

From time to time, as the current situation permitted, the Marine Corps demobilization plan was revised to increase the flow of discharges. In effect, the speed-up was accelerated by reducing the number of points required for separation. On 8 October, barely more than a month after the program had begun, the critical score was lowered to 60 points and all enlisted personnel with three or more dependent children under 18 years of age could request discharge. The point score was further reduced to 50 on 1 November and 45 on 1 February 1946. By 1 July 1946, the Marine Corps

made it possible for inductees or reservists with 30 months of active duty to become eligible for discharge, regardless of the number of points each of them had acquired. The required discharge score for Women Reservists was comparably reduced each time that the score for male Marines was revised. Finally on 1 October, all reservists and selectees became eligible for discharge regardless of length of service time. 102

By the end of June 1946, the Marine Corps demobilization program was entering its final stages and the strength of the Corps had been reduced to 155.-592 Marines. This was a decrease of 68 percent from the September 1945 figure and 87 percent of the entire net decrease required to bring the Corps to the planned postwar limit of 108,200. The Fleet Marine Force, which had carried the offensive combat burden of the Corps during the war, was the hardest hit of all Marine activities during the demobilization. At the end of the fighting, FMFPac immediately took steps to begin reducing the strength of its forces commensurate with its commitments. On 1 October 1946, FMFPac was approximately 8 percent of its 1 September 1945 size, or to put it another way, there was a total of 21,343 Marines in air and ground units in the Pacific in late 1946.103

During the 13-month period from 1 September 1945 to 1 October 1946, FMFPac received 30,071 replacements. In turn, 102,115 Marines were returned to the United States from the Pacific

¹⁰¹ USMC Admin Hist, p. 4.

¹⁰² ALMAR 117, dtd 16Aug46.

 $^{^{103}\,}FMF$ Air and Grd Status Rpts, Aug45, Sep46.

and Far East. This unusually rapid rate of demobilization stripped FMFPac units of the majority of their experienced personnel—officer and enlisted—and caused a situation in which an insufficient number of trained regulars remained overseas to perform specialist duties properly. On-the-job training of remaining Marines and the arrival of replacement drafts containing some experienced personnel partially, but not sufficiently, alleviated the situation.

Nonetheless, FMFPac faced a particularly acute situation in this period because it was heavily committed with units carrying out either occupation, garrison, or repatriation duties in China and Japan, and on many of the Pacific islands, such as Truk, Guam, Kwajalein, and Eniwetok. During the immediate postwar months, many Marine units had been disbanded, some new ones activated on either a temporary or a permanent basis, and some garrison detachments formed and transferred to island and area commanders for operational control. 104 All units under FMFPac were reorganized to reflect currently effective tables of organization and prescribed personnel ceiling strengths. In the face of the various administrative and organizational changes occurring during this time, all units found it most difficult to perform their missions properly because of the excessive personnel turnover. Moreover, insufficient transportation to rotate home eligible Marines, who were scattered throughout the Pacific, created additional problems. Instances occurred when the return home of many of these Marines, whose early discharge was desired by the Marine Corps because of existing postwar plans, was delayed because troop transports were not immediately available.

The second major problem facing the Marine Corps in the postwar era was to convert a greatly expanded wartime organization into a competent peacetime instrument of national security. This changeover resulted ultimately in the consolidation or disbandment of many Marine activities, and a reduction in the mission of others to reflect their lessened size. From 1 September 1945 to 30 September 1946, 368 Marine organizations were disbanded and 104 activated. A majority of the latter, such as replacement or rotation drafts, had been activated on a temporary basis only, and some of the others actually were redesignated rather than activated. One of the most important aspects of the disbandment of activities and suspension program was its sensitivity to the progress of the de-

two detachments named were to revert to the Post-War Shore Establishment upon order. FMF Grd Status Rpt, Apr46. Appearing in the May status report was a provisional detachment on Bikini. By October, only the Kwajalein, Truk, and Eniwetok detachments remained, and the time left to them was limited. A more complete review of the organization and deployment of Marine security forces in the Pacific will be found in the next chapter, "Back to the Islands."

¹⁰⁴ As an example, appearing in FMF ground status reports for the first time in April 1946 are the following units: Marine Detachment (Provisional), Headquarters, Commander, Philippine Sea Frontier, which was attached to the FMFPac Representative, Marianas Area for operations; Marine Detachment (Provisional), Eniwetok, attached to Atoll Commander, Eniwetok, for operations; and Marine Detachment (Provisional), Samar, attached to FMFPac for operations. The last

mobilization program. Because of this, close coordination in the conduct of both programs was essential, and Marine Corps personnel allowances had to be constantly revised in order to maintain a proper balance between Marine Corps missions and the number of Marines available to conduct those missions successfully.

An example of how one program affected the other may be seen in the close relationship of demobilization with the base roll-up program in FMFPac. That headquarters held the mission of closing down Marine supply installations and bases in the Pacific, and of disposing of millions of dollars of surplus property and goods therein. The early loss of large numbers of experienced supply, service, and clerical personnel from FMFPac logistics agencies imposed a particular hardship on those units which had the actual duty of closing out scattered bases and receiving from disbanding line organizations vast quantities of material which had to be stored, maintained, safeguarded, and finally disposed of.105 Attesting to the enormity of the task is the fact that on 1 July 1945, the Marine Corps had on hand in the Pacific property valued in excess of \$400 million at cost. In the following year, Marine Corps supply activities had disposed of some \$207 million worth of items. At the end of the fiscal year, on 1 July 1946, the Marine Corps still had \$68 million of surplus property to dispose of, but fewer Marines were available to do the job. 106

Personnel procurement was the third problem to confront the Marine Corps at the end of the war. Even with a massive separation and discharge program underway, the Corps had to return to a peacetime status almost immediately, and to reach its required manning level of 108,200 Marines. The officer procurement program in the postwar period featured the cessation of the mass officer candidate programs of the war years and the return to peacetime methods for the recruitment and training of regular personnel. The huge task of selecting 4,400 outstanding reserve and temporary officers for transfer to the regular establishment began after V-J Day, and was in its final stages by 30 September 1946.

One of the important sources for Marine Corps officers had been the Navy V-12 College Program, which provided a number of billets for Marines. At the end of the war, approximately 1,900 men remained on active duty in the Marine Corps portion of the V-12 program. The Corps, however, had no desire to bear the expense of educating officer candidates who would not be part of the peacetime establishment. Finally, after considerable study, the Marine Corps offered individuals who had completed seven or eight semesters of study an opportunity to accept reserve commissions and choose between immediate release to inactive duty or a brief tour of active service. Those who chose the latter might apply for a regular commission if they so desired. Undergraduates not eligible for a commission were permitted either to resign, transfer to general duty, or transfer to an NROTC unit. On 30 June 1946, the Marine Corps

¹⁰⁵ FMFPac Admin Hist, p. 5.

¹⁰⁶ CMC Rpt, 1946.

phase of the V-12 program was deactivated. 107

Another source for officers along with the V-12 program was the wartime officer candidate course at Quantico. This, too, was allowed to lapse and so the principal postwar sources of permanent Marine officers were both the vast number of men who had been temporarily commissioned during the war and reservists mobilized at its beginning.

One important goal in the postwar period was to build up enlisted strength by recruiting as many enlisted regular Marines as possible and by reenlisting all of the regulars whose enlistment contracts had been or were about to be completed. On V-J Day, 72,843 Marines were serving on regular enlistment contracts; by 30 June 1946, however, 60 percent of these contracts were scheduled to expire. Since a postwar level of 100,000 male regular Marines had already been established, the Marine Corps found it necessary to initiate an intensive procurement program to recruit replacements for men scheduled for discharge and to acquire an additional number so that the postwar manning level could be achieved. By 1 October 1946, this goal had nearly been reached with a total of 95,000 regulars on active duty, and very few of them due for discharge until 1948. As a result of all of this sound planning, the Marine Corps personnel picture was consonant with postwar plans that had been developed.

The establishment of postwar, fiscal, and mobilization plans was the fourth

major problem with which the Marine Corps had to contend. There were two distinctive phases in this planning—the recession phase and the postwar developmental phase. The first of these concerned the period September 1945-March 1946, when most of the measures adopted for expediency during the war by the Marine Corps expired. The second phase was a period in which the entire Marine Corps began to function in accordance with its established postwar roles and missions. The most important event of 1946 insofar as those objectives were concerned was the publication of the Navy Basic Post-War Plan No. 2.108 This plan was to be used for planning purposes only, but Admiral Nimitz, who replaced Admiral King as CNO on 15 December 1945, indicated in his covering letter that, the Marine Corps would be fairly well established along the lines of the plan as it then stood. A note of the future was sounded in the final paragraph of CNO's covering letter, which read: "In all planning, it is essential that an effective, balanced, mobile fleet, including air components, have first priority. Economy in men, money, and materials is mandatory." 109

General Vandegrift, Commandant of the Marine Corps since 1 January 1944, determined from this plan that the general task of the Marine Corps would be to perform the following functions:

(a) To provide a balanced Fleet Marine Force, including its supporting air com-

¹⁰⁷ For a fuller story on the Marine Corps V-12 program, See Condit, Diamond, and Turnbladh, *Marine Corps Training*, chap 15, pp. 288-316.

¹⁰⁸ CNO ltr to distr list, dtd 21Mar46, Op-001/mac, (SC) A16-3/EN, Ser: 051P001, Subj: Basic Post-War Plan No. 2 (OAB, NHD).

¹⁰⁹ Ibid.

ponent, for service with the Fleet in the seizure or defense of advanced Naval Bases or for the conduct of such limited land operations as are essential to the prosecution of a Naval campaign.

- (b) To continue the development of those aspects of amphibious operations which pertain to the tactics, technique, and equipment employed by landing forces.
- (c) To provide detachments and organizations for service on armed vessels of the Navy.
- (d) To provide security detachments for protection of Naval property at Naval stations and bases.¹¹⁰

To ensure that the Marine Corps would adequately perform these functions, it was determined that the strength of the Corps would be 108,200, or approximately 22 percent of the overall Navy postwar strength of 487,700. With this number, the Marine Corps was to maintain the Fleet Marine Force, ships' detachments, security forces for the naval establishment, Headquarters Marine Corps, and Marine supporting activities.

In his annual report for the fiscal year 1946 to the Secretary of the Navy, the Commandant expounded on the functioning of these four tasks as follows:

(a) Fleet Marine Force:

Experience in the war gives incontrovertible evidence that amphibious warfare is an essential adjunct of naval warfare. . . . In the war in the Pacific, the Fleet was able to play its historic role . . . only because of the existence of the Fleet Marine Force. . . .

The Fleet Marine Force, in conjunction with Headquarters Marine Corps and the Marine Corps Schools, will continue its role in the development of these aspects of amphibious operations which pertain to the tactics, techniques, and equipment employed by landing forces.

(b) Detachments Afloat:

On carriers, battleships, and cruisers, Marine detachments will provide a trained nucleus for the ship's landing force, gun crews as required, and local security for the vessels. On amphibious command ships, Marines will perform duty on staffs under the direction of amphibious force commanders, and communications duties as directed by the commanding officer of the vessel. Marine detachments on transports will perform transport quartermaster functions and provide local security as directed.

(c) Security Forces:

Marine Corps personnel will be assigned the task of providing necessary internal security for Naval Shore Establishments within and beyond the continental limits of the United States, and of providing external security in accordance with specifically assigned missions in such establishments outside the United States.

(d) Supporting Activities:

In order to maintain the Corps, it will be necessary to procure, equip, train, and administer Marine personnel in such a manner that assigned missions can be accomplished. Marines within supporting activities will therefore be serving at Logistic Establishments, Recruit Training Depots, Personnel Procurement offices, Headquarters establishments, training activities, and in non-available duty status.¹¹¹

According to Basic Post-War Plan No. 2, the Fleet Marine Force was to consist of two Marine divisions and one Marine brigade, reinforced, and supporting naval units when and as re-

¹¹⁰ CMC Rpt, 1946. Also see Col Thomas G. Roe, et. al. A History of Marine Corps Roles and Missions: 1775-1962—Marine Corps Historical Reference Series, No. 30 (Washington: HistBr, G-3 Div, HQMC, 1962) for a survey of these functions during the period indicated in the title.

¹¹ CMC Rpt, 1946.

quired. Normal locations would be: one division at Camp Lejeune and one at Guam, and the brigade on the west coast at Camp Pendleton. Marine aviation was to consist of two aircraft commands: one, AirFMFPac, with responsibility in the West Coast-Hawaii-Marianas area; and the other in overall command of six Marine carrier groups aboard as many escort carriers. The final components of the FMF were to be Headquarters, Fleet Marine Pacific, and Headquarters, Fleet Marine Force, Atlantic (FMFLant), with Force Troops assigned to each command.

Ships' detachments were to consist of Marine detachments assigned to the larger combatant naval vessels, amphibious command ships, transports of the Atlantic and Pacific Fleets, and transports of the Naval Transportation Service. Small Marine aviation service detachments were to be assigned to the CVEs that had Marine carrier squadrons in their air complements. The security forces would consist of interior guards for naval establishments within and outside of the continental United States, and air warning and antiaircraft artillery units. Headquarters

Marine Corps and supporting establishments were to be composed of the Marine headquarters at Washington, the recruit depots at Parris Island and San Diego, school activities, logistics activities, Marine barracks and camps located outside of naval establishments, Marine air stations in the continental United States, and Marine air stations in the Hawaiian area and the Marine Air Facility (in caretaker status) at St. Thomas, Virgin Islands.

These then, were the first postwar plans of the Marine Corps, and the forces with which they were to be accomplished. In the months immediately following V-J Day, Marine plans had frequently been revised to reflect new requirements, and the plans were changed even more drastically as each postwar year passed. Necessary steps were taken to reorganize the Marine Corps each time that the need arose. As the situation changed, the continuing reduction in the strength of the Corps overall had to be considered before new missions were assigned. As best it could, the Marine Corps built up its forces in the Pacific, the area where new peacetime responsibilities were waiting.

Return to the Islands

At war's end, Marine units not destined for an occupation assignment or deactivation went ashore to accept the surrender of Japanese forces on islands throughout the Pacific. After supervising the demilitarization and repatriation of the former enemy, the Marine units involved in these activities either were returned to the control of parent organizations, redesignated to reflect new duties as barracks or guard detachments, or deactivated.

Primarily, the story of the Marine Corps in the Pacific following the end of the war concerns Marine surrender and occupation duty, the activation of postwar garrison forces, and the many changes that the FMF underwent before the Marine Corps attained a peacetime stance.

$\begin{array}{cccc} SURRENDER & AND & OCCUPATION \\ DUTY & ^{1} \end{array}$

Long before Japan had indicated a willingness to sue for peace, staffs in

Washington and at Pearl Harbor were specially constituted to work on plans for implementing the surrender of isolated Japanese garrisons on the many islands and occupied areas in the Pacific. The question facing these staff planners was whether the Japanese island and area commanders would follow the lead of their government and surrender or whether they would put up fanatic resistance that could continue long after V-J Day. On 14 August, the Emperor had issued an Imperial Rescript calling upon his commanders to surrender and cooperate with the victors. After they had received their Emperor's orders and were convinced of their authenticity, the outlying garrison commanders were more than willing to comply with them.

To provide for an orderly and systematic program of accepting the surrender of Japanese island garrisons and later occupying the islands, CinCPOA organized two task forces from the Marianas and Marshalls-Gilberts Area commands. These were: TF 94 (Commander, Marianas), established to operate the bases of that area and to occupy the East, Central, and Western Carolines (notably Truk, Yap, the Palaus, and the Bonins), and to evacuate enemy nationals from the Marianas; and TF 96 (Commander, Marshalls-Gilberts), organized for the same pur-

¹ Unless otherwise noted, the material in this section is derived from: CinCPac Rpt of Surrender and Occupation of Japan, dtd 11Feb46, hereafter CinCPac Surrender and Occupation Rpt (OAB, NHD); FMF Grd Status Rpts; Guam Island Comd WarDs, Aug45-May46; Peleliu Island Comd WarDs, Sep44-Feb46; Occupation For, Truk and Central Caroline Islands, WarDs, Dec46-Apr46, hereafter Truk WarD, with date; MarDet, Truk and Eastern Caroline Islands, AnnRpt of Activities, 1946.

poses as TF 94, but scheduled to operate in the Marshalls-Gilberts Area.²

Prior to V-J Day, American forces in the Marshalls and Gilberts had gained control of Eniwetok, Kwajalein, Majuro, and Tarawa Atolls. Japan surrendered, Task Force 96 units had to set up occupation forces on such bypassed atolls and islands as Mille, Jaluit, and Wake, following the capitulation of the former enemy garrisons located there. In the Carolines, Ulithi, Peleliu, and Angaur had been in American hands since late 1944. Facing Cin-CPac elsewhere in the Pacific at the beginning of September 1945 was the surrender of Japanese forces in the Bonins, the rest of the Marianas and Palaus, and the formerly important strongholds of Yap, Truk, and Woleai, and their lesser satellite island garrisons. The occupation of some of these places, their demilitarization, and the evacuation of Japanese nationals was the responsibility of units of the Fleet Marine Force and small naval surface forces assigned to support them. As their tasks were accomplished, Marine units either were gradually reduced in size until disbanded, withdrawn, or eventually replaced by small naval and Marine garrison forces. (See Map 25.)

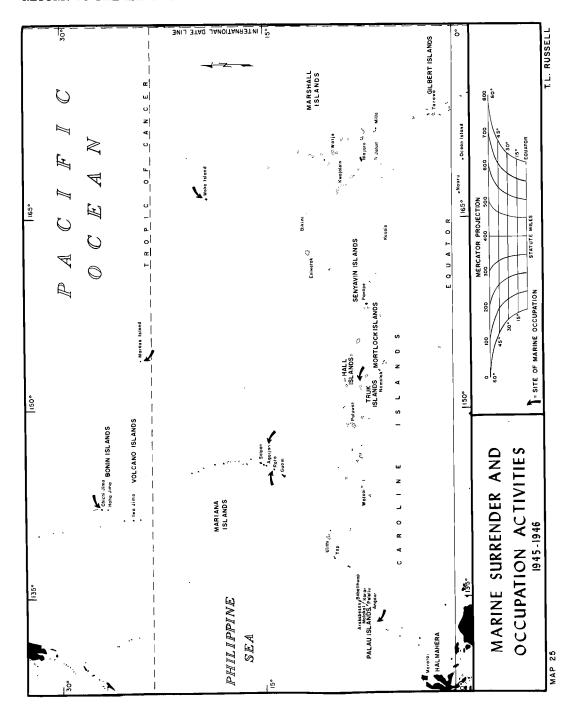
The job of evacuating and repatriating Japanese military personnel and civilians was almost overwhelming. The enormity of the problem is best described by the numbers involved—100,000 military and 50,000 civilians. Aggravating the situation was the fact that most American and other shipping was employed to return home liberated Allied POWs and veterans scheduled for demobilization, and to carry back to the Far East replacement drafts and material required by the occupation forces in Japan and China. The solution to the shipping problem was eventually found in the employment of war-weary LSTs and demilitarized Japanese ships, none of which were suitable for other transportation requirements.

The vast majority of the island garrisons that were to surrender were in the area under the control of Vice Admiral George D. Murray, Commander, Marianas. To standardize the conduct of the surrender and occupation program, on 20 August he organized from within his force the Marianas Surrender Acceptance and Occupation Command (TG 94.3).Comprising this group were the following task units and their commanders: Truk Occupation Unit, Brigadier General Robert Blake; Bonins Occupation Unit, Colonel Presley M. Rixey; Palau Occupation Unit, Brigadier General Ford O. Rogers; Guam Evacuation Unit, Major General Henry L. Larsen; and three other units commanded by naval officers.3

A plan was devised standardizing the operations of these units and standardizing such specifics as the format of the

² On 5 January, Task Force 96 was dissolved as a separate command under CinCPOA. The subordinate commands formerly under TF 96 were absorbed by the Marianas command.

³ ComMarianas OPln 4-45, dtd 20Aug45 (OAB, NHD).



surrender document ⁴ and the conduct of the surrender ceremony, the American flag raising, and the demilitarization of enemy forces, which were to be called thereafter "disarmed military personnel." In addition, the directive ordered each task unit commander to determine whether any Allied or American prisoners were present on the island being surrendered or if any had been kept there. The commanders also were to conduct spot interrogations and investigations to determine whether any war crimes or atrocities had been committed during the Japanese occupation.

According to the task force directive, relations between the victors and the vanquished were to be properly conducted at all times and all military

courtesies were to be observed both before and after each surrender and flagraising ceremony had been completed. Japanese interpretation of these orders often resulted in more than one enlisted Marine or sailor being saluted by all Japanese ranks.

The garrison on Mille Atoll, southwest of Majuro in the Marshalls, surrendered on 22 August—11 days before the Japanese government signed the surrender on the *Missouri*—and thus became the first enemy group in the Pacific Ocean Areas to do so. On the same day that Mille gave in, the garrison commander on Aka Shima in the Ryukyus surrendered to elements of the Tenth Army, which also accepted the surrender of the forces on Tokashiki Shima in the same island group the next day. On 29 August, the Japanese commander on Morotai, who controlled the garrisons of the entire Halmahera group, capitulated to the commander of the 93d Infantry Division.

Two days later, the garrison on Marcus Island, located between Wake and the Bonins, was the next major Japanese group to give up. Marcus figured prominently in Navy postwar plans. It was estimated that when the naval air base and terminal proposed for the island began operations, it would shorten the Honolulu-Tokyo air route by 1,049 miles. To administer the air base, CinCPac planned to establish a Marcus Island Command, but the numerous Japanese on the island had to be repatriated before the island could be developed. At the time of the surrender, there were 2.542 Japanese Army and Navy personnel and a number of Japanese civilians remaining—the majority suffering from all forms of tropical maladies and most of them severe malnutrition cases.

⁴ Brigadier General Ford O. Rogers became Peleliu Island Commander on 7 August 1945, the day after the first atomic bomb was dropped on Japan. He recalled that his first conclusion after hearing of this bombing was that the war was all but over. Because he had not at that time received instructions from Com-Marianas regarding how he was to conduct the surrender of Japanese forces in the Palaus, General Rogers directed his Chief of Staff, Colonel Charles L. Fike, and his Assistant Chief of Staff for Operations, Captain Melvin H. Bassett, USN, to prepare a surrender document to be used for that purpose. When the end of the war was announced, Rogers flew to Guam and submitted to Admiral Murray for approval the document his staff had prepared. "He took my surrender procedure word for word, and used it in all the other surrenders conducted under his command." Rogers interview. After ComMarianas had approved this document, Colonel Fike flew a spotter-type plane over Babelthuap, the headquarters of the Japanese Palaus command, and dropped a copy of the surrender terms to the enemy below. Fortunately, he was not shot at, although he had expected to receive ground fire. RAdm Melvin H. Basset, USN, comments to HistBr, G-3 Div, HQMC, dtd 27Oct66.

Not only were they unfit as laborers, their continued presence on the island presented a threat to the health of the occupation forces.

In order to evacuate the Japanese garrison as quickly and expeditiously as possible, the Marine 11th Military Police Company (Provisional), of the 5th Military Police Battalion, Island Command, Saipan, was sent to Marcus on 2 September. Arriving two days later, the unit remained on Marcus as the island guard until it was disbanded on 16 April 1946.5 Two months earlier, on 18 February, the Heavy Antiaircraft Artillery Battery (Provisional) had been formed on the island. It was redesignated Marine Barracks, Marcus, on 10 April and passed to the administrative control of the Department of the Pacific (MarPac) that same day. 6 On 12 May, the Marine Barracks was disbanded, the same day that the Naval Air Base, Marcus, was deactivated.

The next Japanese area commander to yield was Lieutenant General Sadae Inoue, who surrendered on 2 September 1945 the entire Palau Group and all forces under his command, including those on Yap, to Brigadier General Ford O. Rogers, island commander on Peleliu.⁷ The Peleliu Island Command had been organized on 16 July 1944, as the 3d Island Base Headquarters under the

command of Brigadier General Harold D. Campbell; it was redesignated Island Command, Peleliu, on 16 November. Brigadier General Christian F. Schilt relieved General Campbell as Island Commander on 19 March 1945, and he was in turn relieved on 7 August by General Rogers.

Beginning 15 September, elements of the 111th Infantry occupied Koror, Malakal, and Arakabesan, and liberated 539 Indian and Javanese POWs, most of them suffering from marked malnutrition and beri-beri. By 5 October, all Japanese had been removed to Babelthuap, the largest island of the Palau group. A month later, the Indian and Javanese troops were repatriated. At the end of September, General Rogers sent a small force to reconnoiter islands and atolls in the vicinity of the Palaus to search for missing Allied personnel; none was found.8

⁵ FMFPac Admin Hist, pt I, encl A, Schedule of Demobilization of FMFPac, 1Aug45-1Oct46, p. 1.

⁶ See section, "Peacetime Garrison Forces," below for further information concerning this and other provisional and barracks detachments in 1946 and later.

⁷ See also Garand and Strobridge, "Western Pacific Operations," pt III, "The Peleliu Campaign."

⁸ General Rogers knew that the Japanese had taken one prisoner, the member of a B-24 crew which had been shot down. This man had jumped and crewmen of another plane in the raid had observed a Japanese boat picking up the American, who appeared alive and well. Rogers' first question to General Inoue after the surrender had been signed was: "You have one prisoner, where is he?" The Marine general was told that the prisoner had been killed by a Japanese officer, the commander of an antiaircraft battery, who had been given custody of the flyer in order to practice his English in conversations with him. Japanese took the American "out to where our bombers had killed almost his entire antiaircraft command, began to brood over that, decided to punish him, and he shot him, buried him on the spot, and prayed over him." General Rogers ordered Inoue to produce the officer, but on the next day all he received was a picture of that individual laying on the ground with a hole in his head. He had committed suicide. Rogers interview.

On 26 October, less its 2d Battalion which had been disbanded, the 26th Marines arrived to relieve the 111th Infantry as the Peleliu garrison force. The following March, the Marine Detachment (Provisional), Peleliu, was activated and on the 15th, the 26th Marines was disbanded. The provisional force was redesignated Marine Barracks, Peleliu, on 15 April 1946, when administrative control of the unit passed to the Department of the Pacific.

On the same day that the Palaus surrendered, the commander of Japanese forces on Rota, located northeast of Guam, capitulated to Colonel Howard N. Stent, the representative of the Island Commander of Guam, Major General Henry L. Larsen. Rota was formally occupied on the 4th, and shortly thereafter all of the 2,651 disarmed Japanese military personnel, except for 5 patients. were transferred to POW stockades on Guam. Colonel Gale T. Cummings was appointed the temporary island commander of Rota, and Marine and Seabee forces under his command immediately began to repair the airstrip on the island, completing the task by the 1st of October.

The largest enemy force in the Central Pacific submitted on 2 September, when senior Japanese Army and Navy officers on Truk signed the instrument of surrender. Preparations for this act and the occupation of the former enemy territory were initiated on 30 August, when Brigadier General Leo D. Hermle, Deputy Island Commander, Guam, discussed with Vice Admiral Chuichi Hara, commander of the Fourth Fleet, and Lieutenant General Shunsaburo Mugikura, the Thirty-first Army commander,

the steps to be taken for the surrender of all personnel and areas under their command.

Regarding his part in the presurrender discussions with the Japanese, General Hermle recalled:

I carried out this mission under the orders of Vice Admiral Murray who furnished me a staff of about 12 officers, mostly technicians such as aviators, harbor defense [experts], engineers and two interpreters, etc. Contact with the Japanese on Truk was made from Guam via radio. We left Guam in the evening, one half the staff with me aboard a destroyer and the other half aboard a D.E. [destroyer escort]. We anchored off Dublon, Truk, the next morning.

Japanese officials had been instructed, via radio, to approach the destroyer aboard a small boat displaying a white flag. An admiral and a general came aboard accompanied by a small staff. None of the Japanese would admit that they understood English, so all negotiations were conducted through the interpreters. I informed the Japanese that Vice Admiral Murray would take their formal surrender aboard his flagship and that they would receive further instructions concerning this matter by radio. They were informed that at the surrender they would be required to furnish lists of personnel, ships, planes, harbor defenses, etc. . . . At all times, they were very cooperative and the conference proceeded to a satisfactory conclusion in a few hours. During the conference, the captain of the destroyer gave them a light lunch for which they expressed great satisfaction.9

By signing the terms of surrender on 2 September on board USS *Portland*, Admiral Murray's flagship, General Mugikura committed the troops on the following islands under his control to

^o LtGen Leo D. Hermle ltr to Hd, HistBr, HQMC, dtd 1Nov65.

lay down their arms and await American occupation: Truk, Wake, the Palaus, Mortlake (Nomoi), Ponape, Kusaie, Jaluit, Maloelap, Wotje, Puluwat, and Woleai, and Mille, Rota, and Pagan, which had already capitulated. In addition to these Army-controlled islands, the following bases under the control of the Navy were pledged to surrender at the same time by the signature of Admiral Hara: Namoluk, Nauru, and Ocean. When the military capitulated, Rear Admiral Aritaka Aihara, IJN (Retired), head of the Eastern Branch of the South Seas Government-a Japanese agency with headquarters on Truk —signed for the 9,000 civilians there and for those on the other islands within his jurisdiction.10

When an actual survey of the forces on Truk was made later, a total of 38,355 soldiers and sailors—including 3,345 Korean military personnel—was counted. In addition, a census of the civilians in the islands totalled 11,486, of which 1,338 were Japanese, 252 Korean, 9,082 native Caroline Islanders, 793 natives of Nauru, 8 Germans, 7 Spaniards, and 6 Chinese.

On the larger islands of Truk were such major Japanese military installations as bomber and fighter strips, seadromes, submarine and torpedo boat bases, ammunition magazines for weapons of all calibers and types, coast artillery defense installations, and other military facilities. All of these had to be demilitarized, dismantled, or destroyed. But first, the many sick Japanese on

them had to be either treated and repatriated or evacuated.

Except for receipt of their regular share of American naval and air bombardments, some of the bypassed Japanese island garrisons did not fare too badly, especially if they had been based on one of the lush and fertile Pacific islands where they could raise their own food. There are some cases on record where Japanese commanders upon surrendering refused offers of food from the Americans because the garrison had a supply that was sufficient to maintain its members until they were embarked for return to the Home Islands.

Moen, one of the chief islands of Truk, was not a tropical paradise. When the occupation forces went ashore there, they found that bugs and worms had so ravaged the sweet potato crop, on which the Japanese garrison had so largely depended for subsistence, that all of the troops were suffering from malnutrition.

Rank upon rank of 'living scarecrows lined up along the route of the inspecting party—men with ankles as thin as skinny wrists, with sunken cheeks, and with every rib showing sharply.' 11

Three days before the surrender date, Brigadier General Robert Blake was designated Prospective Island Commander, Truk, a designation which was changed on 27 September to Prospective Commanding General, Occupation Forces, Truk and Central Carolines. The mission of his command was to occupy and develop Truk "as a fleet anchorage with facilities ashore limited to recreational purposes and for the support of

¹⁰ CinCPac Surrender and Occupation Rpt, pp. 180-181.

¹¹ *Ibid.*, p. 181.

assigned aircraft and the servicing of transient aircraft." 12 With the aid of a small staff under the jurisdiction of the Island Commander, Guam, General Blake organized the unit that was to comprise the Truk Occupation Force. Because of the urgency of the Marine Corps demobilization program, the unit was formed slowly. Initial administrative duties were undertaken by the staff of the 2d Provisional Antiaircraft Artillery Group before it was disbanded. The headquarters of this group, however, provided the nucleus for the staff of the occupation force. The first detail of the new force to report in was the military government unit. A Base Headquarters Company (Provisional), was activated on 1 October 1945. It was formed according to the T/O of a Provisional Brigade Headquarters Company, and did not reach full strength until shortly before it departed for Truk.

In keeping with the future tasks of the force, elements of the 29th Naval Construction Battalion and Acorn 52 ¹³ were assembled from bases all over the western Pacific. Both of these units also suffered from the loss of skilled and experienced artisans.

On 14 November, the 2d Battalion, 21st Marines, 3d Marine Division (then still on Guam), came under the control of the occupation force. The commander of 2/21, Lieutenant Colonel Lyman D. Spurlock, and a small detachment of Marines from the battalion had been sent

to Truk in September to supervise the evacuation of Japanese personnel and Koreans, Okinawans, and Formosans, who had been members of Japanese-controlled forces. On 28 October, Spurlock was relieved by his executive officer, Major Robert J. Picardi, who remained in charge of the evacuation program until Lieutenant Colonel Spurlock returned to Truk on 25 November with the rest of 2/21 and the occupation force.

To that date, 6,696 Japanese civilian and military and Japanese-controlled forces, and their wives and children, had been repatriated; by December, this number had risen to 20,410, leaving 19,575 remaining in the islands. In January, 14,298 more evacuees left Truk, and in February, 1,426. At the end of April 1946, only 3,811 disarmed military personnel and their families remained, most of them working as laborers and assisting in the destruction of Japanese arms, fortifications, and munitions. The remarkable factor in the history of all of the former Japanese possessions in the Pacific that were surrendered to and occupied by American forces is the high degree of cooperation, docility, and lack of rancor on the part of the losers. There were few incidents of Japanese intransigence; those that did occur took place among the accused war criminals, who were usually more confused and contrite than sullen and unremitting.

One mission common to all Allied occupation and surrender groups was to investigate alleged Japanese war crimes and atrocities, and hunt down and imprison until their trial those accused of such acts.¹⁴ By the time that war crimes

 $^{^{12}}$ G-3 WarD, encl (B) to Truk WarD, Dec45.

¹³ An acorn was a naval unit designed to construct, operate, and maintain an advanced landplane and seaplane base and to provide facilities for operations.

¹⁴ See below, this chapter, for Marine involvement in the conduct of war crimes trials.

tribunals had been convened, a considerable number of accused Japanese were being held in stockades on the various islands under Allied control throughout the Pacific. If evidence of an alleged crime was discovered after the accused had been repatriated to Japan, depositions were taken and presented to Allied tribunals convened in that country. During the first few months of the Truk occupation, General Blake's investigators had uncovered evidence sufficiently damning to warrant apprehension and detention of 42 individuals. Since no tribunals were held on Truk, the detainees were tried elsewhere, depending upon which of the Allied governments had paramount jurisdiction. 15

Following the raising of the American flag on 25 November over the island group formerly held by the Japanese, General Blake's forces conducted a search of Truk and its neighboring islets for missing Allied personnel; none were found.

On 26 February 1946, the Base Headquarters Company, Occupation Forces, Truk and Central Caroline Islands, was redesignated the Marine Detachment (Provisional), Truk. Personnel to expand the new detachment to its authorized strength were low-point personnel transferred from 2/21. The next day, the battalion was detached from General Blake's command and returned to Guam, where it was disbanded on 5 March. On 15 April, the occupation forces command designation was changed to Commander, Truk and Central Caroline Islands. Exactly one month later, General Blake was relieved by a naval officer, who had the additional duties and title of Commander, Naval Air Base, Truk. In July 1946, the complement of the provisional Marine detachment was reduced from a strength of 256 to 42 men. On 12 October, administrative control of the detachment passed to MarPac.

Wake Island, which had been captured by the Japanese on 24 December 1941, was regained by the Americans on 4 September 1945, when Rear Admiral Shigematsu Sakaibara surrendered the forces under his command to the commander of the 4th MAW, Brigadier General Lawson H. M. Sanderson, who was the representative of the Commander, Marshalls-Gilberts Area, for the ceremony. 16

Following his appearance on the Levy (DE-162) on 4 September to receive and sign the surrender documents, Admiral Sakaibara departed from the ship to make preparations ashore for the American flag to be raised that same afternoon. The first American again to set foot on Wake when General Sanderson's party arrived was Colonel Walter L. J. Bayler, famed as the "last man off Wake Island." ¹⁷ At 1330:

¹⁵ Truk WarDs, Dec45, Jan-Apr46.

¹⁶ This narrative of the Wake surrender and occupation is derived from: Comdr, Wake Island Surrender Acceptance Unit, ltr to CTG 96.14, dtd 7Sep45, Subj: Surrender Acceptance of Wake Atoll on 4Sep45, Narrative of (OAB, NHD), hereafter Wake Island Surrender Rpt; CinCPac Surrender and Occupation Rpt, pp. 186-187; ComMarianas ltr to Dir, Naval History, dtd 1Jan47, Subj: Narrative of the Marshalls Area Comd, 1Sep45-1Oct46, Anx V, Wake Island Comd Rpt for same period, hereafter Marshalls Area Comd Hist (OAB, NHD).

¹⁷ See LtCol Walter L. J. Bayler, *Last Man Off Wake Island* (New York: Bobbs-Merrill, 1943).



TO THE COLORS sounds as the American flag is raised over Wake Island for the first time since December 1941. (USMC 133686)

With the platoon at 'Present Arms,' with both American and Japanese saluting, the Colors were then hoisted and two-blocked while the notes of 'To the Colors' were sounded on the bugle. As the Colors reached the peak of the flag pole, the Levy commenced and completed firing a twenty-one gun salute. 18

Although a Japanese garrison of 609 Army and 653 naval personnel had surrendered, this total was only a small fraction of the total number of Japanese that were isolated on the island from the time it was first bypassed by the Americans. Since that time, American bombs and shells had killed 600 of the enemy, 1,288 had died of malnutrition and disease, and 974 had been evacuated to the Home Islands as hospital cases. Of those remaining when the Americans arrived, 405 were ill—200 of these bedridden. Immediately upon occupying the island, American authorities sent food and medical supplies to succor the garrison.

In accordance with CinCPac plans, Wake was designated a Naval Air Facility on 4 September. Occupation forces arrived beginning the 7th, including a Marine detachment consisting 2 officers and 54 enlisted from Engebi. These forces at once concentrated on repairing the airstrip, disposing of mines, destroying Japanese ammunition and bombs, and establishing a shore-based communication establishment. An inspection of existing air facilities disclosed that the east-west strip of the airfield was in good condition and capable of landing planes of any type or size. The seaplane lane formerly used by Pan American Airways flying clippers was re-marked during the first few weeks of the reoccupation, and mooring buoys for seaplanes were also placed during this period.

By the middle of September, all Japanese had been removed from Wake, the chief island of the atoll, to Peale and Wilkes Islands. 19 All Japanese, with the exception of Admiral Sakaibara and 16 commissioned and noncommissioned officers, were repatriated by 1 November 1945. The admiral and the others were temporarily detained before their transfer to Kwajalein for further investigation in their responsibility in the alleged execution of approximately 100 American civilian workers in October 1943.

Wake was officially commissioned as an Island Command and a Naval Air Base on 1 November, with a naval officer installed as the commander of both the island and the air base. On 14 January 1946, the Marine Detachment (Provisional), Wake, consisting of 5 officers and 110 enlisted was established. Less than a month later, on 10 February, the unit was redesignated Marine Detachment (Provisional), Eniwetok, and transferred there with orders to disband on conclusion of Operation CROSSROADS, the atomic bomb tests at Bikini Atoll. On 10 December, the detachment was disbanded.

Eight days after the provisional detachment left Wake, a Marine Heavy Antiaircraft Artillery Battery (Provisional), Wake, was activated. Like other provisional units formed in this period, the strength of the battery was 5 officers and 110 enlisted Marines. In

¹⁸ Wake Island Surrender Rpt, p. 4.

¹⁰ See Hough, Ludwig, and Shaw, Pearl Harbor to Guadalcanal, map on p. 97.

view of the decreasing importance of Wake in postwar plans, the battery was disbanded on 19 August 1946.

Another important Japanese capitulation occurred on 3 September 1945, when Lieutenant General Yosio Tachibana, senior commander of the Japanese forces in the Ogasawara Gunto (Bonin surrendered to Commodore Islands) John H. Magruder, Jr. aboard USS Dunlap, outside the harbor of Chichi Jima. Until the fall of Iwo Jima and his death, the former commander of the Bonins forces. Lieutenant General Tadamichi Kuribayashi had made his headquarters on that volcanic island. After Kuribayashi's death, the subcommander of the Bonins succeeded to command and moved the headquarters to Chichi Jima.

Approximately 140 nautical miles northeast of Iwo Jima, Chichi Jima was seriously considered by American planners as a potential target for an amphibious landing.²⁰ Chichi Jima was dropped in favor of Iwo Jima, because, although it had a good protected harbor, its terrain was too rugged to permit the rapid construction of airfields. Even more condemning were the results of photo-reconnaissance missions which showed Chichi Jima to have been more heavily fortified than Iwo.21 Confirming this evaluation after the war was the report of the Bonin Occupation Forces Commander. Following some preliminary comments, Colonel Rixey wrote:

This writer has seen Jap defenses from Tarawa to Iwo. Nothing previously seen can compare with coast and artillery defenses . . . surrounding Chichi harbor.

Concrete emplacements, high in the mountains with steel door openings are too numerous to count. Artillery and machine gun fire which could have been placed on the airfield would have prevented any [force commander's italics] attempt at a landing there. With camouflage, as practiced by the Japs, in place, NGF spotters would have had a very difficult time locating these cleverly placed positions. . . . The location of many of the emplacements, which have to be seen to be appreciated indicate that the Jap plan was to permit an entrance into the harbor or onto the airfield, then to give us the 'works.' Most of these positions are inaccessible and many could not have been reached by NGF as they are situated on reverse slopes facing east.22

Survivors of the Japanese garrison on Chichi and Haha Jimas comprised 20,656 Army and Navy personnel and 2,285 civilian laborers who had been transported to and employed in the islands by the military. Additional Japanese garrison troops located on other islands near the Bonin group were evacuated by the U. S. Navy.

In mid-September 1945, at the same time that 2/21 was designated as the military element of the Truk Occupation Force, the 1st Battalion, 3d Marines, 3d Marine Division, was designated the military element of the Bonins Occupation Force. Immediately upon receipt of the orders detaching them from parent organizations, both battalions began reorganizing for the move and filling their ranks with volunteers, regulars, and low-point Marines.

On 10 October, the advance echelon of 1/3, consisting of Rixey's small staff

²⁰ See pt I, chap 1, supra.

²¹ Morison, Victory in the Pacific, pp. 5-6.

²² Bonins EvacRpt of Inspection 10-11Oct45, by Col Presley M. Rixey, encl (A) to Com-Marianas ltr to CinCPac-CinCPOA, dtd 6Nov-45, subj: Bonins EvacRpt (OAB, NHD).

and 20 military policemen, landed and met the Japanese liaison group headed by Major Yoshitaka Horie. When Colonel Rixey discovered that General Tachibana and Vice Admiral Kunizo Mori, the senior officer in tactical command at Chichi Jima, were not present in the group, he "sent for them to report to me at the dock, which they, of course, complied with." ²³

The Marines were the first American troops to set foot in the Bonins since Commodore Perry's expedition there in 1853.²⁴ Rixey's group had a primary mission of evacuating and repatriating the Japanese. A secondary task was to destroy the extensive Japanese defenses existing on the island. When the remainder of the battalion arrived on 13 December, it carried with it a large supply of explosives with which to accomplish this mission.

This main body had been designated the Bonins Occupation Force at Guam on 1 December. When it landed on Chichi Jima 12 days later, Colonel Rixey ordered the American flag raised over the former Japanese stronghold. After he had originally landed on 10 October, Colonel Rixey determined that the entire 1st Battalion, 3d Marines, would not be required to garrison the island, to supervise repatriation, and to demilitarize the defenses. He therefore recommended that the Occupation Forces be reduced in strength to 400 men only. He later found that even less troops could

have been used because the Japanese were most cooperative and willing to please. It was not necessary to establish a manned boundary between the American and Japanese zones on the island; "A drawn line on a map was sufficient." ²⁵ On 1 June 1946, after fulfilling its assigned mission, 1/3 was disbanded on Chichi Jima, and its Marines were transferred to other FMFPac units in the Pacific and the Far East.

During the several visits to the Bonins by American fast carrier task forces in 1944 and 1945 and the subsequent air and naval gunfire bombardments of those islands, one Marine and several Navy aviators were shot down and listed as missing in action. After Colonel Rixey had assumed his role as the commander of the Bonins, he instituted an investigation to determine the fate of these downed pilots. Soon, Rixey began hearing rumors and receiving anonymous reports concerning the inhumane and barbaric treatment American POWs had received at the hands of their Japanese captors.

Shortly after Colonel Rixey's arrival on Chichi Jima, a Japanese Coast Guard cutter entered the harbor. On board were Frederick Arthur Savory and his three uncles, all of whom were descendants of Nathaniel Savory, a Massachusetts whaler who had settled in the Bonin Islands in the 1830s. After the fall of Saipan, the Japanese had evacuated the American-Chamorro-Hawaiian family to the Home Islands. While in Japan, Fred Savory had heard rumors spread by soldiers repatriated from Chichi Jima regarding cannibalism on

²³ BGen Presley M. Rixey ltr to Hd, HistBr, HQMC, dtd 10Nov65, hereafter *Rixey ltr*.

²⁴ Aurthur and Cohlmia, 3d MarDiv Hist, p. 334. It should be noted that Iwo Jima is in the Volcano Islands.

²⁵ Rixey ltr.

that island. He passed these stories on to Colonel Rixey.

The morbid story of the Chichi Jima garrison was related in full at the warcrimes trials held later at Guam. Two naval aviators—one captured in March 1944 and the other in August after they had parachuted from their disabled aircraft—were bayoneted to death at General Tachibana's orders following their interrogation. Five more American airmen, one a Marine, were executed after they, too, had been captured when they bailed out of their aircraft. Three were beheaded. one was bayoneted. another beaten to death. It was upon the flesh of these five that certain members of the Japanese garrison fed. Testimony exonerated the majority of the Chichi Jima command from having been involved in this disgusting incident, and indicated that with the exception of the perpetrators of this foul deed, those who ate the flesh did not know what they were eating.

Reporting his reaction upon learning of the uncivilized actions of the guilty parties, Colonel Rixey wrote: "We were flabbergasted at first. We had expected beheadings, of course. But never cannibalism! What manner of men were these?" 26 The war crimes trials of 21 Chichi Jima officers and men were held on Guam during the fall of 1946, and entailed more than 1,000 pages of testimony and exhibits. Of the 21 accused, one officer who had no knowledge of the cannibalism was acquitted. The other 20 were found guilty and given various sentences ranging from death by hanging to life imprisonment and lesser penalties. One was hanged in June; General Tachibana and three of his other officers were executed at Guam on 24 September 1947.²⁷

In quick profusion, the following former Japanese-garrisoned islands in the Central and Western Pacific islands were surrendered to CinCPac representatives in September 1945: Aguijan. Yap, Wotje, Jaluit, Maloelap, Ryukyus, Kusaie, Ponape, Nauru, Lamotrek, Woleai; 28 and in October, Ocean. Some of these little-known islands with unfamiliar names were small and held nothing but a weather station manned by a few Japanese civilians and a slightly larger native population. Military garrisons of various sizes were on some of the larger islands, the size of the force determined by the strategic value that the Japanese had given the island. Regardless of the location or size of the former enemy garrison, the terms of the Potsdam Declaration bound the Allied Powers to permit, and by inference to assist, all Japanese military personnel to return to their homes after they and their organizations had been completely demilitarized. Because American shipping

²⁶ Cited in Sherrod, Marine Air Hist, p. 352.

²⁷ CO, MarBks, Guam, ltr to CMC, dtd 27May 48, Subj: Hist Narrative of Special War Crimes duties performed by personnel of the MarBks, Guam, hereafter, MarBks, Guam, Hist Narrative.

²⁸ Representing the Island Commander, Guam, Lieutenant Colonel Parker R. Colmer accepted the surrender of the Woleai Atoll Commander, Major General Kitamura, on 19 September. Two days earlier, a small Marine detachment under Lieutenant Colonel Colmer had landed on this tiny atoll in the Central Carolines to arrange for the demilitarization of the islet and the evacuation of its personnel. Island Comd, Guam, WarD, Sep45.

was fully committed to the support of MacArthur's occupation and surrender forces and in the return of U. S. servicemen to the States, until they could be repatriated, the disarmed enemy garrisons on the various atolls were supervised, but generally left undisturbed. The Japanese were allowed to fend for themselves from their own gardens until such time that Japanese shipping could be made available to transport them home.

Although American shipping was thoroughly involved in "Magic Carpet," the return home of combat veterans from the Pacific, and in operations in the Far East, the Japanese had 21 tankers. 101 transports, and 211 freighters still in operating condition after the war. General MacArthur said. however, that there was a more pressing need for these vessels to ship food and clothing to the Home Islands than to repatriate troops from outlying islands. "As of 7 October, according to Domei [the Japanese news agency]. only 38.645 troops had been returned from overseas, including the continent of Asia, which meant that some 3.320,-000 Japanese Army and 300,000 Navy personnel still remained outside the home islands." 29 CinCPac alleviated the situation somewhat in November, when it began to use amphibious vessels not suited for "Magic Carpet" in the repatriation of Japanese from the Marshalls-Gilberts and Marianas Areas. Liberty ships and LSTs in Philippines ports and at others in the Pacific were assigned to duty as Japanese repatriation vessels. By the end of December 1945, all Japanese military personnel had been evacuated from the Marshalls-Gilberts Area. By 10 January 1946, 73.9 percent of the Japanese nationals, military and civilian, on the islands in the Marianas had been evacuated to Japan. Not included in these groups were the Japanese who had been detained on either Guam or Kwajalein awaiting trial as war criminals or waiting to appear as witnesses at these trials. Nonetheless, before the middle of 1946, most disarmed military personnel had been returned to their homes in Japan, Korea, Okinawa, or Formosa, and thus many of the provisional Marine detachments that had been formed to supervise their repatriation could be deactivated. The Marine forces in the Pacific were ready then to phase into their postwar garrison programs.

PEACETIME GARRISON FORCES 30

By 1 October 1946, of the 10 provisional Marine detachments and the military elements of occupation forces that

²⁹ CinCPac Surrender and Occupation Rpt, p. 168.

³⁰ Unless otherwise noted, the material in this section is derived from: CMC Rpts, 1946-1948; USMC Admin Hist; G-1 and G-3 OpDs, 1Aug45-31Dec47; FMF Air and Grd Status Rpts, Aug45-Dec47; FMFPac Admin Hist, 1945-1947; CofS, MarPac, ltr to CG, MarPac, dtd 5Mar46, Subj: Hist of Hq, MarPac, During World War II, hereafter MarPac WW II Hist; CG, MarPac, ltr to CMC, dtd 20Mar47, Subj: Narrative of MarPac 1Sep45-1Oct46; CG, MarPac, ltr to CMC, dtd 15Apr47, Quarterly Summary of MarPac, 10ct46-1Apr47; CG, MarPac ltr to CMC, dtd 10Jul47, same subject, period 1Apr-1Jul47, all hereafter MarPac Hist, with inclusive dates; MarGarForPac OpDs, for periods 1Sep45-1Oct46, 1Oct46-1Apr47, and 1Apr-1Jul47, all hereafter Mar-GarForPac OpD, with inclusive dates.

had been formed since the end of the war,31 all except the ones on Wake, Kwajalein, and Eniwetok were disbanded, redesignated a Marine Barracks, or made a permanent Marine detachment.³² Between April and July 1946, the following redesignations took place on the dates noted: 15 April, Marine Detachment (Provisional). Peleliu, became the Marine Barracks, Peleliu; 20 May, 8th Military Police Battalion (Provisional), became the Marine Barracks, Guam; 10 June, 5th Military Police Battalion (Provisional). became the Marine Barracks, Saipan; 20 June, Marine Detachment (Provisional), Samar, became the Marine Barracks, Samar; and 4 July, Marine Detachment (Provisional). Headquarters, Commander, Philippine Sea Frontier, became the Marine Detachment, Commander, Naval Forces, Philippines. The last-named organization was reorganized on 1 January 1947 as the Marine Barracks, Sangley Point, Philippine Islands.

The realignment and reduction of FMF units in the Far East also affected the organization of the garrison forces in the Pacific. For instance, in January 1946, CinCPac notified CNO that he anticipated a drastic reduction in the size and scope of fleet activities at Yoko-

suka for the remainder of the American occupation of Japan, and recommended that the 3d Battalion, 4th Marines—part of the Yokosuka Occupation Force—be redesignated as the 2d Separate Guard Battalion (Provisional), FMF, and remain there for interior guard duty. The change in title took place on 15 February 1946. Five months later, the size of the provisional battalion was reduced and on 15 June it became Marine Detachment, Fleet Activities, Yokosuka, and was placed under the administrative control of MarPac.

Based on the provisions of the post-war plans, all of these Marine units were given missions consisting of maintaining internal security and standing interior guard duty at the naval activities to which they had been assigned. In addition, the Marines on Truk, Marcus, and Peleliu islands manned antiaircraft artillery positions, while the garrisons on Guam, Saipan, and Truk had the important and difficult task of guarding and supervising nearly 7,000 Japanese war crimes prisoners and disarmed military personnel.

From 1 June 1946 until 5 May 1949, when the War Criminal Stockade was closed, the Guam garrison was responsible for the custody, discipline, feeding, clothing, and, in some cases, execution of Japanese war criminals confined in its custody. A total of 13 inmates was executed by hanging following their trial and conviction by the War Crimes Commission convened on Guam. Eleven executions were conducted by an Army Officer, a member of the Military Police Corps, who was an official hangman.

³¹ See previous chapter, section entitled "The Marine Corps at the End of the War," p. 444n.

³² On 10 December 1946, the provisional detachments on Wake and Eniwetok were disbanded. The Kwajalein unit was redesignated Marine Barracks, Kwajalein, and came under the administrative control of Marine Garrison Forces, Pacific. *FMFPac Admin Hist*, 10ct46–1Apr47.

During the period he was attached to the Marine Barracks in order to carry out his duties, he trained two enlisted Marines "in the technique of execution by hanging." They executed the last two war criminals condemned to die after he left.³³

On the date that the designations of the various garrisons changed, they were detached from FMFPac and placed under the administrative control of the Department of Pacific, or MarPac as it was both officially and familiarly abbreviated. Operational control of the Pacific garrisons was vested either with the naval activity or the senior naval command on the island to which the Marine unit was assigned.

On the effective date of attachment of the barracks and detachments, Mar-Pac in turn placed them under the control of Marine Garrison Forces (Mar-GarFor), 14th Naval District, in Honolulu. MarGarFor had been formed on 13 December 1941 in order that all of the various Marine garrison forces in the 14th Naval District could be centrally administered.

Headquarters Marine Corps directed Brigadier General Harry K. Pickett to assume command as Commanding General, MarGarFor, 14th Naval District. Although General Pickett and subsequent commanders functioned as deputies of the commanding general of MarPac, they did not carry the title. At the end of the war, because of the increasing importance of the Honolulu-based command and to ensure an effi-

cient administrative control of the widely separated Marine Corps posts in the Pacific, the MarPac commander recommended that the title of the Mar-GarFor commander be changed to Commanding General, Pacific Ocean Marine Garrison Force, and that he be assigned as the deputy commander of MarPac.³⁴ The Commandant approved the redesignation, and it became effective on 15 October 1946, when the new title, Commanding General, Marine Garrison Forces, Pacific, appeared.35 The first officer assigned to this command was Brigadier General William A. Worton, who established his headquarters at the Marine Barracks, Pearl Harbor, T.H., and reported his assumption of command on the 15th to both CinCPac and MarPac.36

When the Marine Garrison Forces was first organized in 1941, there were only a few barracks and detachments under its command, and all of these were in the Hawaiian Islands and on Johnston and Palmyra Islands. At the end of the war, the number of subordinate units increased considerably; the mission assigned MarGarForPac at the time of its redesignation in 1946 made it responsible for all posts, detachments, offices, and other Marine Corps organizations in the Pacific Ocean Areas with the exception of FMF units, Marine Corps air stations, and shore-based air warning

³³ MarBks, Guam, Hist Narrative.

³⁴ MarPac WW II Hist, p. 4.

³⁵ CMC Spdltr ser MC-819560, dtd 27Sep46; MarGarForPac GenO 2-46.

³⁸ MajGen William A. Worton ltr to Hd, HistBr, HQMC, dtd 25Oct65.

units.³⁷ On 23 May 1947, MarGarForPac became an administrative command directly under the control of Headquarters Marine Corps. As before, CinCPac had operational control of the Marine posts and stations in the Pacific. The Marine Garrison Forces, Pacific, command was deactivated on 31 August 1948, and the Commanding General, FMFPac, assumed administrative control of all Marine security forces and supporting establishments in the Pacific formerly under the control of MarGarForPac.³⁸

Although it was purely an administrative command throughout seven years of existence, MarGarForPac played an increasingly important role in supervising the constant change in the composition, designation, and number of Marine garrisons in the Pacific during the period 1945–1948. The assumption of control over these Marine outposts by FMFPac meant that the Marine Corps transition to peacetime status had been accomplished and security forces and

supporting establishments in the Pacific were stabilized—for the time being, at any rate. Closely paralleling the steps leading to stabilization of these non-Fleet Marine Force organizations were the day-to-day changes that carried FMF units from a war to peacetime character.

STABILIZATION OF THE FMF 39

By the beginning of 1947, the Marine Corps had adjusted to operating on a peacetime level with a complement drastically reduced from a peak strength; there were 92,222 Marines on active duty on 30 June 1947.40 Because of major organizational changes and the constant turnover of personnel in activities where trained and experienced Marines were needed, the retention of key Marines was especially critical in Marine logistical, aviation, and recruit training units. The problem was all the more grave in face of the missions assigned to the Marine Corps for Fiscal Year 1947.41 These missions were a combination of those previously assigned in accordance with the postwar program of the Corps and those foreshadowing what the National Security Act of 1947 and later amendments would assign.

³⁷ MarGarForPac consisted of the following in October 1946: H&S Co, MarGarForPac; MB, USNB, Pearl Harbor, T.H.; MB, NAD, Oahu, T.H.; MB, NAS, Ford Island, Pearl Harbor, T.H.; MB, NAS, Barber's Point, Oahu, T.H.; MB, NAF, Honolulu, Oahu, T.H.; MB, NAS, Kaneohe Bay, Oahu, T.H.; MB, NAS, Kahului, Maui, T.H.; MB, NOB, Midway Island; MB, NAS, Johnston Island; MB, Guam; MB, Saipan; MB, NOB, Okinawa; MB, NOB, Subic Bay, P.I.; MB, Peleliu, Palau Islands; MD, (Prov), USNBS, Marcus Island; MD, Truk; MD, Fleet Activities, Yokosuka; MD, Commander, Naval Forces, Philippines; MB, Kwajalein; MD, Fita-Fita Guard, Samoa. Muster Rolls, MarGarForPac, Oct46 (Diary Unit, Files Sec, Pers Dept, HQMC).

³⁸ CMC Spdltr ser MC-1034430, dtd 19Aug48, cited in *Ibid.*, Aug48.

³⁰ Unless otherwise noted, the material in this section is derived from: CMC Rpts, 1946–1949; USMC Admin Hist; G-1, G-3, and Div-Avn OpDs; FMF Air and Grd Status Rpts; FMFPac Admin Hist.

⁴⁰ CMC Rpt, 1947.

⁴¹ As other agencies of the Federal government do, the Marine Corps operates on a fiscal rather than a calendar year, or from 1 July of one year to 30 June of the following year. Fiscal year 1947 then would have been from 1 July 1946 to 30 June 1947.

In essence, the Marine Corps was:

- (a) To provide fleet marine forces of combined arms, together with supporting air components for service with the fleet in the seizure or defense of advance naval bases and for the conduct of such land operations as may be essential to the prosecution of naval campaigns.
- (b) To develop in coordination with other armed services, those phases of amphibious operations which pertain to the tactics, techniques and equipment employed by landing forces.
- (c) To provide detachments and organizations for service on armed vessels of the Navy.
- (d) To provide security detachments for the protection of naval property at naval stations and bases.
- (e) To be prepared in accordance with integrated joint mobilization plans for the expansion of the peacetime components to meet the needs of war.
- (f) In addition, to maintain such activities as necessary to insure the adequate administration, supply, training and technical directions of personnel and units engaged in accomplishment of the basic missions.⁴²

To meet the challenges engendered by these missions and at the same time to reduce its size to reflect peacetime tasks, the Marine Corps reviewed and revamped the assignments given to its major components. In conjunction with Headquarters Marine Corps and the Marine Corps Schools, the Fleet Marine Force was to continue its role as stated in paragraph (b) quoted above. Marine detachments afloat on carriers, battleships, and cruisers were to provide a trained nucleus for the ships' landing forces, gun crews as required, and local security for the vessels. Marine detachments on transports would perform the

functions of transport quartermasters and local security as directed. Marines in security forces assigned to naval shore establishments within and outside of the continental limits of the United States would provide necessary internal security; those detachments assigned to such establishments outside of the United States would provide external security in accordance with specifically assigned missions. In order to maintain the Marine Corps and to assist it in accomplishing its missions, Marine supporting activities, such as logistic establishments. recruit training depots. personnel procurement offices, headquarters establishments, and training activities, would procure, equip, train, and administer Marine personnel.43

During the last two war years, the FMF had been organized in accordance with the F-Series Tables of Organization, by which a Marine division consisted of a headquarters battalion, tank, engineer, and pioneer battalions, service troops, an artillery regiment, and three infantry regiments, totalling 843 officers and 15,548 enlisted, or 16,391 Marines overall. A reinforced regiment, or RCT, consisted of the infantry regiment itself, an artillery battalion, engineer, pioneer, transportation, ordnance, service and supply, medical, and tank companies, a reconnaissance platoon, and a band section, all totalling 4,585 Marines. Under the G-Series T/O (peace),44 approved 4 September 1945, the Marine Corps reorganized to reflect its postwar size and conditions at that time. A Marine division consisted of the same components

⁴² CMC Rpt, 1947.

⁴³ CMC Rpt, 1946.

⁴⁴ See App H for this T/O.

as before, but its strength was increased to 962 officers and 17,182 enlisted Marines, or a total of 18,144. While the size of the division was increased, the number of Marine divisions scheduled for active service according to postwar plans had dropped to two. As soon as the G-Series T/O was authorized, all Marine organizations affected by it were reconstituted. Many units, because of their missions as well as their depleted states. could be reorganized at only 90 percent of their authorized strength. During the period February-April 1946, the 1st Marine Division in China and a few other units had dropped down to 80 percent of authorized strength. To rectify the situation, the Commandant ordered them to organize on the basis of the prevailing G-Series T/O, and beefed up their strengths slightly to reflect their current assignments.

In late 1945, two of the Marine divisions that had served so spectacularly in the Pacific during their tours in combat were disbanded. The 4th Marine Division, which had been formally activated on 16 August 1943 at Camp Pendleton, returned to the United States from Maui on 3 November 1945 and its units disbanded that month, again at Camp Pendleton. Following the earlier formation of some of its organic units, the 3d Division had been activated on 16 September 1942, also at Camp Pendleton like the 4th Division. A little more than three years later, on 28 December 1945, the 3d—less 1/3 in the Bonins and 2/21 on Truk—was disbanded on Guam. Replacement drafts consisting of lowpoint men boarded CVEs for the trip to China, where they were to join the 1st Marine Division; high-point Marines scheduled for discharge or reassignment were transferred to a transient center on Guam, where they awaited transportation to the States.

From September 1945 to June 1947, FMFPac was reduced in size until it approached the postwar form it would take. Many changes in the composition and designation of FMFPac units occurring in this period will be discussed later when the occupations of Japan and North China are considered. On 30 June 1947, FMFPac strength was 19,125 Marines in units at Camp Pendleton, the Hawaiian Islands, China, and Guam. In the months leading to this date, other major Marine commands, FMF and non-FMF, were formed.

On 22 January 1946, the Commandant directed the Commanding General, Marine Barracks, Quantico, to form a special infantry brigade to be prepared for expeditionary service and maintained in a state of readiness. The headquarters and two battalions of the 1st Special Marine Brigade was formed at Quantico, and the 3d Battalion was formed at Camp Lejeune. The following month, on 4 February, administrative and operational control of the brigade passed to the brigade commander, Brigadier General Oliver P. Smith. Four days later, General Smith was directed to maintain his command on two weeks readiness, and to report to the Commander in Chief, Atlantic (CinCLant), for planning purposes. Although organized along the basic lines of a FMF team, the brigade was not part of the Fleet Marine Force. In May 1946, it conducted the only major Marine Corps training mission undertaken during that fiscal year, a joint amphibious

exercise in the Caribbean area. At the end of July, General Smith was directed to disband the 1st Battalion at Quantico on 10 August. The brigade headquarters and the 2d Battalion, which had joined the 3d Battalion at Camp Lejeune in March, were disbanded on 31 August.⁴⁵

Another significant event occurring in 1946 was the activation on 16 December of Fleet Marine Force, Atlantic (FMFlant), under the operational control of CinCLant. Three days before its formation, the Commanding General, 2d Marine Division, at Camp Lejeune, was directed to activate FMFLant and to act as its commanding general in addition to his duties as head of the 2d Division. He was to assume command of the ground units comprising the force on the 16th, and to take over the aviation units on 2 January 1947.

In December 1946, Marine aviation commands in the Atlantic and Pacific areas were designated as subordinate units of the Fleet Marine Force, Atlantic and Pacific, respectively. In the process of this change, the 2d Marine Aircraft Wing at Cherry Point was redesignated Aircraft, Fleet Marine Force, Atlantic.

Marine aviation went through as many changes as the ground component following the end of hostilities, and was likewise concerned with reaching its postwar level as quickly as possible. These transitions required the rapid but controlled demobilization of personnel and deactivation of units and stations without the loss of a high state of combat readiness. The first phase of the

program relating to the withdrawal of overseas units depended on future requirements of Marine aviation in the Pacific.

The deployments of the 1st Marine Aircraft Wing and its four groups to China and MAG-31 to Japan were the last World War II tactical operations of AirFMFPac. It then became possible for the aviation command to plan for the rotation of excess units and personnel to the States, and the redeployment began when transportation became available. The strength of AirFMFPac on 1 September 1945 totalled 43,819 Marines; 13 months later, this force had been reduced 90 percent to a total of 4,693. The loss of experienced personnel created as much of a problem in the air units as it had in the ground organizations. As demobilization progressed, mately 80 percent of the replacements sent to AirFMFPac to fill in the gaps were inexperienced and untrained insofar as the technical requirements of that command were concerned. As a result. the squadrons and groups soon reached the point where they had insufficient numbers of experienced key personnel, not only for maintaining operational functions but also for training the inexperienced Marines. This situation was eased somewhat when the Commandant immediately ordered overseas a large number of fully qualified noncommissioned officers. As a result, AirFMFPac was able to continue essential operations with some degree of efficiency and, in effect, improve them as the new personnel were trained and became more fully qualified.

A second personnel problem engendered by demobilization was the

⁴⁵ The material concerning the formation and disbandment of the 1st Special Marine Brigade was derived from *CMC Rpts*, 1946 and 1947; *G-3 OpDs*, Jan-Jul46.

acute shortage of personnel to fill the jobs formerly held by aviation ground officers. During the war, most aviation ground billets were filled by non-flying officers specifically trained for those positions which could be filled by a ground officer. This practice permitted the fulltime assignment of pilots to flying duties. Since the postwar aviation T/Os did not include provisions for the assignment of ground officers to the wings and their subordinate commands, those organizations had to set up extensive training programs to requalify pilots for the ground billets. Once they were trained in and fulfilling the functions of communications, ordnance, engineering, and air combat intelligence officers, the pilots continued regular flight duties in order to maintain proficiency in their primary assignment.

Owing to the constant transfer of pilots and skilled maintenance personnel, the operations of the fighter squadrons were reduced to a bare minimum. Even harder hit were the transport squadrons, whose pilots were released faster than those of the other tactical squadrons. When the workloads of the transport squadrons increased greatly because they were employed to carry supplies to the units in the Western Pacific and the Far East-and to transfer personnel scheduled for discharge back to the States—the demand for the services of transport pilots increased accordingly. To meet the demand, pilots qualified to fly other types of aircraft were transferred from overseas and Stateside tactical squadrons to the transport units for immediate retraining.

Concurrent with the release and transfer of aviation personnel were the deactivation and transfer of many major and subordinate aircraft organizations. On 31 December 1945, the 3d Marine Aircraft Wing was decommissioned at Ewa. The 2d MAW transferred from Okinawa to Cherry Point, where it was to be based, on 15 February 1946. The next month, on 13 March, the 4th MAW closed its headquarters on Guam and departed for the west coast, where it was to be based. The units attached to these Stateside-bound wings were transferred to the headquarters of other Marine organizations in the islands, and returned to the United States when transportation became available for their redeployment.

Completing the postwar roll-up of Marine aviation in the Pacific was the departure of MAG-31 from Yokosuka for the United States on 20 June. The 1st MAW remained in China with one transport and two observation squadrons and MAG-24, which was composed of three VMFs and one VMF(N). MAG-15, the only Marine aviation command remaining in the Hawaiian Islands, was based at Ewa with two VMRs; the group also had a fighter squadron based at Midway. With its peacetime functions stabilized by October 1946, AirFMFPac operations in the latter part of the year consisted mainly of training replacements and routing trans-Pacific supply and replacement personnel passenger flights.

In the 22 months following the signing of the Japanese surrender at Tokyo Bay, the strength of the Marine Corps was reduced from a peak of 485,837 on 1 September 1945 to a low of 92,222 on

30 June 1947. While this decrease represented a drop of 82 percent, the 1947 figure was considerably greater than 28,277, the size of the Corps on 1 July 1940. Although some problems occurred

during the transition from war to peace, Marine units adjusted to the various situations with which they were confronted and continued to operate on a relatively high level of efficiency.



PART IV

Occupation of Japan



Initial Planning and Operations

The war was over, but the victory was not yet secure. Foremost among the multitude of new and pressing problems confronting Allied planners was the question of how the Japanese military would react to the sudden peace. On bypassed islands throughout the Pacific, on the mainland of Asia, and in Japan itself, over four million fighting men were still armed and organized for combat. Would all of these men, who had proven themselves to be bitter-end, fanatical enemies even when faced with certain destruction, accept the Emperor's order to lay down their weapons? Or would some of them fight on, refusing to accept or believe in the decision of their government? Would the tradition of fealty to the wishes of the Emperor overbalance years of conditioning that held surrender to be a crushing personal and national disgrace?

Logically, the focal point of Japanese physical and moral strength was the seat of Imperial rule. If Tokyo could be occupied without incident, the chances for a successful and bloodless occupation of Japan and the peaceful surrender of outlying garrisons would be greatly enhanced. Plans for seizure of ports of entry in the Tokyo Bay area by occupation forces received top priority. Speed was essential and the spearhead troops of the occupying forces were selected from those units with the highest state of combat readiness.

From General MacArthur's command, the 11th Airborne Division was to stage from Luzon through Okinawa

to an airfield outside of Tokyo. Admiral Nimitz ordered the Third Fleet, cruising the waters off Japan, to form a landing force from ships' complements to supplement the force that was to seize Yokosuka Naval Base in Tokyo Bay. To augment this naval force, FMFPac was directed to provide a regimental combat team for immediate occupation duty. These Marines, and others who followed them, were destined to play an important role in the occupation of Japan.

THE YOKOSUKA OPERATION 1

Months before the fighting ended, preliminary plans and concepts for the

¹ Unless otherwise noted, the material in this section is derived from: Eighth U. S. Army in Japan Occupational Monograph, v. I. Aug45-Jan46, n.d., hereafter Eighth Army Monograph I (Army Sec, WWII RecDiv, NA); CinCPac WarDs, Aug-Sep45; CinCPac Surrender and Occupation Rpt; CTF 31 AR, Occupation and Securing of the Yokosuka Naval Base and Airfield, 18Aug-8Sep45, dtd 8Sep45, hereafter Yokosuka Occupation Force AR; CTG 31.3 AR, Initial Occupation of Yokosuka Naval Base Area, Japan dtd 7Sep45, hereafter Fleet Landing Force AR (OAB, NHD); CTU 31.3.2 Record of Events, dtd 6Sep45; CTU 31.3.3 AR, Initial Landings Incident to the Occupation of Tokyo, 20Aug-4Sep45, dtd 5Sep45; MAG-31 WarDs, Sep-Dec45; WarD, Jan46; 2d SepGdBn (Prov) WarDs, Feb-Jun46; Kenneth W. Condit and Edwin T. Turnbladh, Hold High The Torch: A History of the 4th Marines (Washington: HistBr, G-3 Div, HQMC, 1960); Henry I. Shaw, Jr., The United States Marines in the Occupation of Japan-Marine Corps Historical Reference Series No. 24 (Washington: HistBr, G-3 Div, HQMC, 1961), hereafter Shaw, Marine Occupation of Japan.

occupation of Japan had been formulated at the headquarters of Mac-Arthur and Nimitz. Staff studies, based on the possibility of swift collapse of enemy resistance, were prepared and distributed at army and fleet level for planning purposes. In the early summer of 1945, as fighting raged on Okinawa and in the Philippines, dual planning went forward for both the assault on Japan (OLYMPIC and CORONET) and the occupation operation (BLACK-LIST). (See Map 26.)

Many essential elements of the two plans were similar, and the Sixth Army, which had been slated to make the attack on Kyushu under OLYMPIC, was given the contingent task of occupying southern Japan under BLACKLIST.² In like manner, the Eighth Army, utilizing the wealth of information it had accumulated regarding Honshu in planning CORONET, was designated the occupying force for northern Japan. The Tenth Army, also scheduled for the Honshu assault by CORONET, was given the mission of occupying Korea in BLACKLIST plans.³

When, in the wake of atomic bombings and Russian entry into the war, the Japanese government made its momentous decision to surrender, the "only military unit at hand with sufficient power to take Japan into custody at

short notice and enforce the Allies' will until occupation troops arrived" 4 was Admiral William F. Halsey's Third Fleet, at sea off the enemy coast. Advance copies of Halsey's Operation Plan 10-45 for the occupation of Japan, which set up Task Force 31, the Yokosuka Occupation Force, were distributed on 8 August. Two days later, Rear Admiral Oscar C. Badger (Commander, Battleship Division 7) was designated the commander of TF 31, and all commanders of carriers, battleships, and cruisers in the Third Fleet were alerted to organize and equip blue jacket and Marine landing forces from amongst their crews. At the same time, FMFPac directed the 6th Marine Division to furnish one RCT to the Third Fleet for early occupation possible Japan.5

General Shepherd, the division commander, without hesitation selected the 4th Marines. This was a symbolic gesture on his part, as the old 4th Marine Regiment had participated in the Philippine Campaign in 1942 and had been captured with other U. S. forces in the Philippines. Now the new 4th Marines would be the main combat formation taking part in the initial landing and occupation of Japan.⁶

Brigadier General William T. Clement, Assistant Division Commander, was named to head the Fleet Landing Force.

On 11 August, IIIAC prepared preliminary plans for the activation of Task Force Able, which consisted of a skeletal headquarters detachment, the

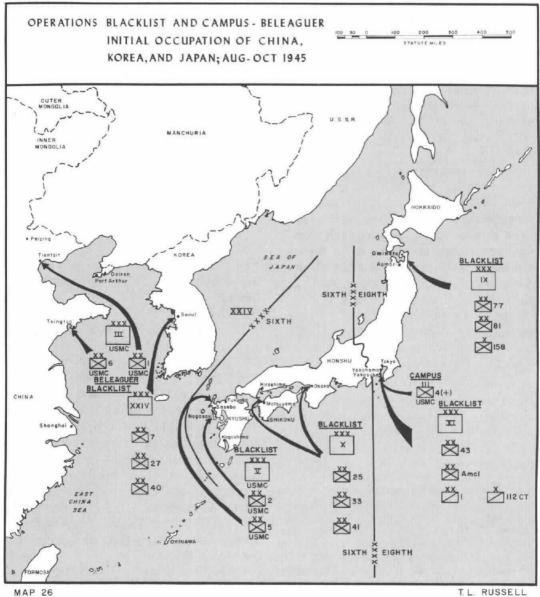
² Sixth Army Rpt of the Occupation of Japan, 22Sep-30Nov45, n.d., p. 10, hereafter Sixth Army Rpt (Army Sec, WWII RecDiv, NA).

³ On 13 August 1945, MacArthur's headquarters substituted XXIV Corps for Tenth Army as the Korean Occupation Force. *Ibid.*, p. 11.

^{&#}x27;Halsey and Bryan, Halsey's Story, p. 247.

⁵ IIIAC WarD, Aug45, p. 3.

⁶ BGen Louis Metzger ltr to Hd, HistBr, G-3 Div, HQMC, dtd 6Jan66, hereafter Metzger ltr.



T. L. RUSSELL

4th Marines, Reinforced, an amphibian tractor company, and a medical company. Concurrently, officers designated to form General Clement's staff were alerted and immediately began planning to load out the task force. Warning orders, directing that the RCT with attached units be ready to embark within 48 hours, were passed to the staff.

The curtain of secrecy surrounding the proposed operation was lifted at 0900 on 12 August so that task force units could deal directly with the necessary service and supply agencies without processing their requests through the corps staff. All elements of the task force were completely reoutfitted, and the 5th Field Service Depot and receiving units went on a 24-hour day to complete the resupply task. The 4th Marines ioined 600 replacements from FMFPac Transient Center, Marianas, to fill the gaps in its ranks left by combat attrition and stateside rotation.

Dump areas and dock space were allotted by the Island Commander, Guam, to accommodate the five transports, a cargo ship, and an LSD of Transport Division 60 assigned to lift Task Force Able. The mounting-out process was considerably aided by the announcement that all ships would arrive in port on 13 August, 24 hours later than they were originally scheduled. On the evening of the 14th, however, "all loading plans for supplies were thrown into chaos" 8 by news of the substitution of a smaller type of transport for one of those of the original group. The resultant reduction of shipping space was partially made up by the assignment of an LST to the transport force. Later, after the task force had departed Guam, a second LST was allotted to lift most of the remaining supplies, including the tractors of Company A, 4th Amphibian Tractor Battalion.

Loading began at 1600, 14 August, and continued throughout the night. The troops boarded ship between 1000 and 1200 the following day, and that evening, the transport division sailed for its rendezvous at sea with the Third Fleet. "In a period of approximately 96 hours the Fourth Regimental Combat Team, Reinforced, had been completely re-outfitted, all equipment deficiencies corrected, all elements provided an initial allowance to bring them up to T/O and T/A [Table of Allowance] levels, and a thirty-day re-supply procured for shipment." 9

Two days prior to the departure of the main body of Task Force Able, General Clement and a nucleus of his headquarters personnel left Guam on the LSV (landing ship, vehicle) USS *Ozark* to join the Third Fleet. There had been

The 4th Marines was reinforced by the following units: 1st Battalion, 15th Marines; Company C, 6th Tank Battalion; Tank Maintenance Section. 6th Service Battalion: Company A, 6th Engineer Battalion; Company A, 6th Pioneer Battalion; Company A, 6th Medical Battalion; Truck Company, 6th Motor Transport Battalion; 1st Platoon, Ordnance Company, 6th Service Battalion; Service Platoon, 6th Service Battalion; Supply Platoon, 6th Service Battalion; Band Section, 6th Marine Division Band; and a Shore Party Communication Team, Ships Fire Control Party, and Air-Ground Liaison Team of the 6th Assault Signal Company. Fleet Landing Force AR, p. 2.

⁸ Fleet Landing Force AR, p. 6.

⁹ Ibid.

no opportunity for preliminary planning, and no definite mission had been received, so the time en route to the rendezvous was spent studying intelligence summaries of the Tokyo Bay area. Halsey's ships were sighted and joined on 18 August. The next morning, Clement and key members of his staff transferred to the battleship *Missouri* for the first of a round of conferences on the coming operation.¹⁰

Admiral Badger formed TF 31 on 19 August from the ships assigned to him from the Third Fleet. The transfer of men and equipment to designated transports by means of breeches buoys and cargo slings began immediately. Carriers, battleships, or cruisers were brought along both sides of a transport to expedite the operation. In addition to the landing battalions of blue jackets and Marines. Third Fleet units formed base maintenance companies, a naval air activities organization to operate a Yokosuka airfield, and nucleus crews to take over captured Japanese vessels. Vice Admiral Sir Bernard Rawlings' British Carrier Task Force contributed a landing force of seamen and Royal Marines. In less than three days, the task of transferring at sea some 3,500 men and hundreds of tons of weapons, equipment, and ammunition was accomplished. The newly formed units, as soon as they reported on board their transports, began an intensive program of training for ground combat operations and occupation duties.

On 20 August, the ships carrying the RCT arrived and joined burgeoning task force. General Clement's command now included the 5,400 men of the reinforced 4th Marines, a three-battalion regiment of approximately 2,000 Marines taken from 33 ships' detachments,12 a naval regiment of 956 men organized from the crews of 10 ships into a regimental headquarters, landing battalions, and 8 nucleus crew units to handle captured shipping, 13 and a British battalion of 250 seamen and 200 Royal Marines. To act as a floating reserve for the landing force, five additional battalions of bluejackets were organized and appropriately equipped from within the carrier groups.

Clement and his small staff were assigned a destroyer escort for several days" to be used as a "taxicab" for visiting and holding conferences on the flagships of the key commanders involved in the landing. "Transfers of the General and staff were made in breeches buoys ranging in quality from mail pouches to Admiral Halsey's fancy fringed model." Col Orville V. Bergren ltr to Hd, HistBr, G-3 Div, HQMC, dtd 14May66, hereafter Bergren ltr.

¹¹ "It was quite a sight to see a transport ship under way in open sea with an aircraft carrier on one side and a battleship or cruiser on the other transferring their Marine detachments or bluejackets to the transport." *Ibid.*

¹² This regiment, commanded by Lieutenant Colonel William T. Lantz, came from the Marine Detachments of the following Third Fleet ships: USS Alabama, Indiana, Massachusetts, Missouri, North Carolina, South Dakota, Wisconsin, Bataan, Belleau Wood, Bennington, Bon Homme Richard, Cowpens, Hancock, Independence, Lexington, Monterey, Randolph, San Jacinto, Ticonderoga, Wasp, Yorktown, Amsterdam, Atlanta, Boston, Chicago, Dayton, Duluth, Oklahoma City, Pasadena, Quincy, Springfield, Topeka, and Wilkes Barre. CTU 31.3.2 Rec of Events, dtd 6Sep45, passim.

¹³ CTU 31.3.3 AR—Initial Landings Incident to the Occupation of Tokyo—Period 20Aug-4Sep45, dtd 5Sep45, pp. 3, 6 (OAB, NHD).



FLEET LANDING FORCE personnel are transferred from USS Missouri to USS Iowa somewhere at sea off the coast of Japan prior to the initial occupation landings. (USN 80-G-332826)

Halsey had assigned TF 31 a primary mission of seizing and occupying the Yokosuka Naval Base and its airfield. (See Map 27.) Initial collateral missions included the demilitarization of the entire Miura Peninsula, which formed the western arm of the headlands enclosing Tokyo Bay, and the seizure of the Zushi area, tentative headquarters for MacArthur, on the southwest coast of the peninsula. To accomplish these missions two alternative schemes of maneuver were considered. The first contemplated a landing by assault troops on beaches near the town of Zushi, followed by an overland drive east across the peninsula to secure the naval base for the landing of supplies and reinforcements. The second plan involved a direct landing from within Tokyo Bay on the beaches and docks of Yokosuka Naval Base and Air Station, followed on order by the occupation of Zushi and the demilitarization of the entire peninsula. All planning by TF 31 was coordinated with that of the Eighth Army, whose commander. Lieutenant General Robert L. Eichelberger, had been appointed by MacArthur to command the forces ashore in the occupation of northern Japan.

On 21 August, General Eichelberger, who had been informed of the alternative plans formulated by TF 31, directed that the landing be made at the naval base rather than in the Zushi area. Admiral Halsey had recommended the adoption of the Zushi landing plan since it did not involve bringing shipping into restricted Tokyo Bay until assault troops had dealt with "the pos-

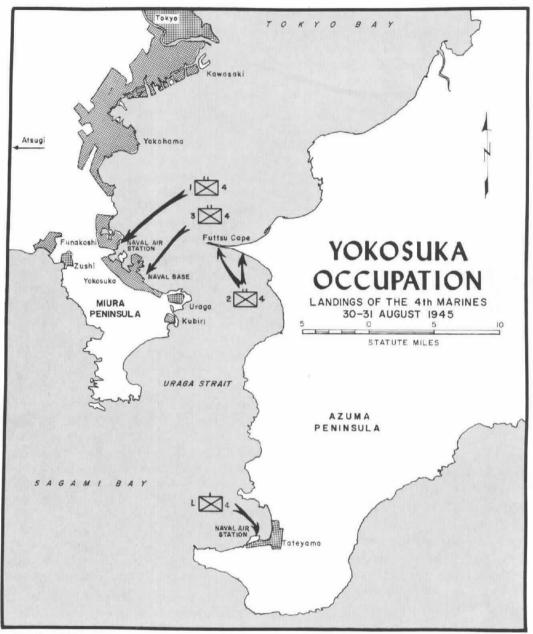
sibility of Japanese treachery." 14 The weight of evidence, however. rapidly swinging in support of the theory that the enemy was going to cooperate fully with the occupying forces and that some of the precautions originally thought necessary could now be held in abeyance. But the primary reason for the selection of Yokosuka rather than Zushi for the landing area was the problems that would arise in moving the landing force overland from Zushi to Yokosuka. "This overland movement would have exposed the landing force to possible enemy attack while its movement was restricted over narrow roads and through a series of tunnels which were easily susceptible to sabotage. Further, it would have delayed the early seizure of the major Japanese naval base." 15

Eichelberger's directive also included the information that the 11th Airborne Division was to establish its own airhead at Atsugi airfield a few miles northwest of the north end of the Miura Peninsula. The original plans of the Fleet Landing Force, which had been made on the assumption that General Clement's men would seize Yokosuka Air Station for the airborne operation, had to be changed to provide for a simultaneous Army-Navy landing. A tentative area of responsibility including the cities of Uraga, Kubiri, Yokosuka, and Funakoshi was assigned to Clement's force, and the rest of the peninsula became the responsibility of the 11th Airborne Division.

To ensure the safety of Allied warships entering Tokyo Bay, Clement's

¹⁴ Halsey and Bryan, Halsey's Story, p. 275.

¹⁵ Metzger ltr.



MAP 27

T. L. RUSSELL

operation plan detailed the British Landing Force to land on and demilitarize four small island forts in the Uraga Strait at the entrance to Tokyo Bay. To erase the threat of shore batteries and coastal forts, the reserve battalion of the 4th Marines (2/4) was given the mission of landing on Futtsu Saki, a narrow point of land jutting into the eastern side of Uraga Strait. After completing its mission, 2/4 was to reembark in its landing craft and rejoin its regiment. Nucleus crews from the Fleet Naval Landing Force were to enter the inner Yokosuka Harbor prior to the designated H-Hour and take over the damaged battleship Nagato, whose guns commanded the landing beaches.

The 4th Marines, with 1/4 and 3/4in assault, were scheduled to make the initial landing at Yokosuka on L-Day. The battalions of the Fleet Marine and Naval Landing Forces were to land in reserve and take control of specific areas of the naval base and air station, while the 4th Marines pushed inland to link up with elements of the 11th Airborne Division landing at Atsugi airfield. The cruiser San Diego, Admiral Badger's flagship, 4 destroyers, and 12 gunboats were to be prepared to furnish naval gunfire support on call. Although no direct support planes were assigned, approximately 1,000 fully armed aircraft would be airborne and available if needed. Despite the hope that the Yokosuka landing would be uneventful, TF 31 was prepared to deal with either organized resistance or individual acts of fanaticism on the part of the Japanese.

L-Day had been originally scheduled for 26 August, but on 20 August, a

threatening typhoon forced Admiral Halsey to postpone the landing date to the 28th. Ships were to enter Sagami Wan, the vast outer bay, on L minus 2. On 25 August, word was received from MacArthur that the anticipated typhoon would delay Army air operations for 48 hours, and L-Day was consequently set for 30 August and the entry of the Sagami Wan ordered for the 28th.

The Japanese had been warned as early as 15 August to begin minesweeping in the waters off Tokyo to facilitate the operations of the Third Fleet. On the morning of the day stipulated for American entry into Sagami Wan, Japanese emissaries and pilots were to meet with Rear Admiral Robert B. Carney. Halsey's Chief of Staff, and Admiral Badger on board the Missouri to receive instructions relative to the surrender of the Yokosuka Naval Base and to guide the first Allied ships into anchorages. Halsey was not anxious to keep his ships, many of them small vessels crowded with troops, at sea in typhoon weather, and he asked and received permission from MacArthur to put into Sagami Wan one day early.16

The Japanese emissaries reported on board the *Missouri* early on 27 August. They said a lack of suitable minesweepers had prevented them from clearing Sagami Wan and Tokyo Bay, but the movement of Allied shipping to safe berths in Sagami Wan under the guidance of Japanese pilots was accomplished nonetheless without incident. By late afternoon, the Third Fleet was anchored at the entrance of Tokyo Bay. American minesweepers checked the

¹⁶ Halsey and Bryan, Halsey's Story, p. 275.

channel leading into the bay and reported it clear.

On 28 August, the first American task force, consisting of combat ships of Task Force 31, entered Tokyo Bay and dropped anchor off Yokosuka at 1300. Vice Admiral Totsuka, Commandant of the First Naval District and the Yokosuka Naval Base, and his staff reported to Admiral Badger in the San Diego for further instructions regarding the surrender of his command. Only the absolute minimum of maintenance personnel, interpreters, guides, and guards were to remain in the naval base area; the guns of the forts, ships, and coastal batteries commanding the bay were to be rendered inoperative; the breechblocks were to be removed from all antiaircraft and dual-purpose guns. Additionally, the Japanese were told to fly a white flag over every gun position and to station at each warehouse and building an individual who had a complete inventory of the building and keys to all the spaces. "Both of the above were meticulously carried out." 17

As the naval commanders made arrangements for the Yokosuka landing, a reconnaissance party of Army troops landed at Atsugi airfield to prepare the way for the airborne operation on L-Day. Radio contact was established with Okinawa, where the 11th Division was waiting to execute its part in BLACKLIST. The attitude of the Japanese officials, both at Yokosuka and Atsugi, was uniformly one of docility and cooperation, but bitter experience caused the Allied commanders and troops to view with a jaundiced eye the

picture of the Japanese as meek and harmless.

On the evening of 27 August appeared a reminder of another aspect of the war. At that time, two British prisoners of war hailed one of the Third Fleet picket boats in Tokyo Bay and were taken on board the San Juan, command ship of a specially constituted Allied Prisoner of War Rescue Group. Their harrowing tales of life in the prison camps and of the extremely poor physical condition of many of the prisoners prompted Halsey to order the rescue group to stand by for action on short notice. On 29 August, the Missouri and the San Juan task group entered Tokyo Bay. At 1420, Admiral Nimitz arrived by seaplane and authorized Halsey to begin rescue operations immediately.18 Special teams, guided and guarded by carrier planes overhead. immediately started the enormous task of bringing in the prisoners from the many large camps in the Tokyo-Yokohama area. By 1910 that evening, the first RAMPs (Recovered Allied Military Personnel) arrived on board the hospital ship Benevolence, and at midnight 739 men had been brought out.19

Long before dawn on L-Day, the first group of transports of TF 31 carrying 2/4 began moving into Tokyo Bay. All

¹⁷ Metzger ltr.

¹⁸ General MacArthur had directed that the Navy role in the POW rescue operations be held up until it could be coordinated with the work of specially constituted Eighth Army rescue teams. Admiral Nimitz, however, realized that MacArthur would understand the urgency of the situation, and gave the go-ahead signal to Halsey. Halsey and Bryan, *Halsey's Story*, p. 278.

¹⁹ Ibid.

the plans of the Yokosuka Occupation Force had been based on an H-Hour of 1000 for the main landing, but last-minute word was received from Mac-Arthur on 29 August that the first serials of the 11th Airborne Division would be landing at Atsugi airfield at 0600. Consequently, to preserve the value and impact of simultaneous Army-Navy operations, TF 31 plans were changed to allow for the earlier landing time.

The first landing craft carrying Marines of 2/4 touched the south shore of Futtsu Saki at 0558; two minutes later, the first transport plane rolled to a stop on the runway at Atsugi, and the occupation of Japan was underway. In both areas, the Japanese had followed their instructions to the letter. On Futtsu Saki the coastal guns and mortars had been rendered useless, and only the bare minimum of maintenance personnel, 22 men, remained to make a peaceful turnover of the forts and batteries. By 0845, the battalion had accomplished its mission and was reembarking for the Yokosuka landing, now scheduled for 0930.

With first light came dramatic evidence that the Japanese would comply with the surrender terms. On every hand, lookouts on TF 31 ships could see white flags flying over abandoned and inoperative gun positions. Nucleus crews from the Fleet Naval Landing Force boarded the battleship Nagato at 0805 and received the surrender from a skeleton force of officers and technicians; the firing locks of the ship's main battery had been removed and all secondary and AA guns had been dismounted. On the island forts, occupied by the British Landing Force at 0900,

the story was much the same—the coastal guns had been rendered ineffective, and the few Japanese remaining as guides and interpreters amazed the British with their cooperativeness.

The Japanese had not only cleared the naval yard and the airfield areas as directed, but had removed from the immediate area all Japanese whom they considered 'hot-headed' or whom they believed would not abide by the Emperor's decree. Additionally, uniformed police from Tokyo had been brought down and were stationed outside of the Initial Occupation Line which effectively cordoned the occupation forces from the Japanese population. It was obvious that the Japanese fully intended to carry out the terms of the surrender.²⁰

The main landing of the 4th Marines, commanded by Lieutenant Colonel Fred D. Beans, was almost anticlimactic Exactly on schedule, the first waves of 1/4 and 3/4 crossed the line of departure and headed for their respective beaches. At 0930, men of the 1st Battalion landed on Red Beach southeast of Yokosuka airfield and those of the 3d Battalion on Green Beach in the heart of the Navy yard. There was no resistance. The Marines moved forward rapidly, noting that the few unarmed Japanese present wore white armbands, according to instructions, to signify that they were essential maintenance troops, officials, or interpreters. Leaving guards at warehouses, primary installations, and gun positions, the 4th Marines pushed on to reach the designated Initial Occupation Line.

General Clement and his staff landed at 1000 on Green Beach and were met by a party of Japanese officers, who

²⁰ Metzger ltr.



MEMBERS of the Yokosuka Occupation Force inspect a Japanese fortification on Futtsu Saki. (USMC 134741)



GENERAL CLEMENT looks over Yokosuka Naval Base after its surrender by the former commander (r.). (USMC 133863)

formally surrendered the naval base area. "They were informed that non-cooperation or opposition of any kind would be severely dealt with." ²¹ Clement then proceeded to the Japanese headquarters building, where an American flag presented by the 6th Marine Division was officially raised.²²

Vice Admiral Totsuka had been ordered to be present on the docks of the naval base to surrender the entire First Naval District to Admiral Carney, acting for Admiral Halsey, and Admiral Badger. The San Diego, with Carney and Badger on board, tied up at the dock at Yokosuka at 1030. The surrender took place shortly thereafter with appropriate ceremony, and Badger, accompanied by Clement, departed for the Japanese Naval Headquarters building to set up the headquarters of TF 31.

With operations proceeding satisfactorily at Yokosuka and in the occupation zone of the 11th Airborne Division, General Eichelberger took over operational control of the Fleet Landing Force from Halsey at 1200. Both of the top American commanders in the Allied drive across the Pacific set foot on Japanese soil on L-Day; General MacArthur landed at Atsugi airfield at 1419 to begin *de facto* rule of Japan, which was to last more than five years, and Admiral Nimitz, accompanied by Halsey,

came ashore at Yokosuka at 1330 to make an inspection of the naval base.

Reserves and reinforcements landed at Yokosuka during the morning and early afternoon according to schedule. The Fleet Naval Landing Force took over the area that had been secured by 3/4, and the Fleet Marine Landing Force occupied the airfield installations seized earlier by 1/4. The British Landing Force, after evacuating all Japanese personnel from the island forts, landed at the navigation school in the naval base and took over the area between the sectors occupied by the Fleet Naval and Marine Landing Forces. Azuma, a large island hill mass, which had been extensively tunnelled for use as a small boat supply base, was part of the British occupation area. It was investigated by a force of Royal Marines and found deserted.

The 4th Marines, relieved by the other elements of the landing force, moved out to the Initial Occupation Line and set up a perimeter defense for the naval base and airfield. Patrol contact was made with the 11th Airborne Division, which had landed 4,200 men during the day.

The first night ashore was uneventful, marked only by routine guard duty. General MacArthur's orders to disarm and demobilize had been carried out with amazing speed. There was no evidence that the Japanese would do anything but cooperate with the occupying troops. The Yokosuka area, for example, which had formerly been garrisoned by about 50,000 men, now held less than a tenth of that number in skeletal head-

²¹ Fleet Landing Force AR, p. 18.

²² This was the same flag that had been raised by the 1st Provisional Marine Brigade at Guam and the 6th Marine Division at Okinawa. Cass, 6th MarDiv Hist, p. 203.

quarters, processing, maintenance, police, and minesweeping units. It was clear that, militarily at least, the occupation was slated for success.

On 31 August, the Fleet Landing Force continued to consolidate its hold on the naval base area. Company L of 3/4 sailed in two destroyer transports to Tateyama Naval Air Station on the northeastern shores of Sagami Wan to reconnoiter the beach approaches and to cover the 3 September landing of the 112th Cavalry RCT. Here again, the Japanese were waiting peacefully to carry out their surrender instructions.

Occupation operations continued to run smoothly as preparations were made to accept the surrender of Japan on board the Missouri. Even as the surrender ceremony was taking place, advance elements of the main body of the Eighth Army occupation force were entering Tokyo harbor. Ships carrying the headquarters of the XI Corps and the 1st Cavalry Division docked at Yokohama. **Transports** with the Cavalry RCT on board moved to Tateyama, and on 3 September, the troopers landed and relieved Company L of 3/4, which then returned to Yokosuka.

As the occupation operation proceeded without the discovery of any notable obstacles, plans were laid to dissolve the Fleet Landing Force and TF 31. The 4th Marines was selected to take over responsibility for the entire naval base area. By 6 September, ships' detachments of bluejackets and Marines had returned to parent vessels and the provisional landing units were disbanded.

While a large part of the strength of the Fleet Landing Force was returning to normal duties, a considerable augmentation to Marine strength in northern Honshu was being made. On 23 August, AirFMFPac had designated Marine Aircraft Group 31, then at Chimu airfield on Okinawa, to move to Japan as a supporting air group for the northern occupation. Colonel John C. Munn, its commanding officer, had reconnoitered Yokosuka airfield soon after the initial landing, and on 7 September the first echelon of his headquarters and the planes of Marine Fighter Squadron 441 flew in from Okinawa, Surveillance flights over the Tokyo Bay area began the following day as additional squadrons of the group continued to arrive. Initially, Munn's planes served under Third Fleet command, but on 16 September, MAG-31 came under operational control of Fifth Air Force.

Admiral Badger's TF 31 had been dissolved on 8 September when the Commander, Fleet Activities, Yokosuka, assumed responsibility to SCAP for the naval occupation area. General Clement's command continued to function for a short time thereafter while most of the reinforcing units of the 4th Marines loaded out for return to Guam. On 20 September, Lieutenant Colonel Beans relieved General Clement of his responsibilities at Yokosuka, and the general and his Task Force Able staff flew back to Guam to rejoin the 6th Division. Before he left, however, Clement was able to take part in a ceremony in which 120 RAMPs of the "old" 4th Marines captured at Corregidor, received the colors of the "new" 4th from the hands of the men who had carried on the regimental tradition in the Pacific war.23

After the initial major contribution of naval land forces to the occupation of northern Japan, the operation became more and more an Army task. As additional troops arrived, the Eighth Army area of effective control was enlarged to include all of northern Japan. In October, the occupation zone of the 4th Marines was reduced to include only the naval base, airfield, and town of Yokosuka. In effect, the regiment became a naval base guard detachment, and on 1 November, control of the 4th Marines passed from Eighth Army to the Commander, U. S. Fleet Activities, Yokosuka.24

In addition to routine security and military police patrols, the Marines also carried out Eighth Army demilitarization directives, and collected and disposed of Japanese military and naval material. Detachments from the regiment supervised the unloading at Uraga of Japanese garrison troops returning from bypassed Pacific outposts.

On 20 November, the 4th Marines was detached from the administrative control of the 6th Division and placed

directly under FMFPac. Orders were received directing that preparations be made for 3/4 to relieve the regiment of its duties in Japan, effective 31 December. In common with the rest of the Armed Forces, the Marine Corps faced great public and Congressional pressure to send its men home for discharge as rapidly as possible. Its world-wide commitments had to be examined with this in mind. The Japanese attitude of cooperation with occupation authorities fortunately permitted considerable reduction of troop strength.

In Yokosuka, Marines who did not meet the age, service, or dependency point total necessary for discharge in December or January were transferred to the 3d Battalion, and men with the requisite number of points were concentrated in the 1st and 2d Battalions. On 1 December, 1/4 completed loading out and sailed for the States to be disbanded. The 3d Battalion, reinforced by the regimental units and a casual company formed to provide replacements for ships' Marine detachments, relieved 2/4 of all guard responsibilities on 24 December. The 2d Battalion, with the

garrison at New Georgia Island and had headed the SNLP [Special Naval Landing Party] that was occupied, among other things, in trying to locate and capture the Marine Coast-Watcher who had been providing intelligence from New Georgia Island for some time. The Coast-Watcher happened to be Major Clay Boyd, who was present at the party. It was interesting to hear these two former enemies describing their experiences and exchanging questions regarding their New Georgia activities. It provided an interesting [situation] whereby two officers of different countries could exchange such friendly conversation after having been such deadly enemies only months before." Bergren ltr.

²³ Ibid., p. 205. This was an occasion of deep personal significance to General Clement, who had been present in Manila as Marine officer on the staff of the Commander, Asiatic Fleet, at the outbreak of the war. He had volunteered to serve with the 4th Marines on Corregidor when fleet headquarters withdrew from the area, but he was ordered to leave the island fortress by submarine just before the American surrender.

²⁴ Shortly after the 4th Marines occupied the Yokosuka naval base, the small Japanese naval garrison there entertained a group of officers from the regiment. During the course of the gathering, "it developed that a Japanese Lieutenant Commander present had been in the

Regimental Weapons and the Headquarters and Service Companies, loaded out between 27–30 December and sailed for the United States on New Year's Day.

The 3d Battalion, 4th Marines, assumed the duties of the regiment at midnight on 31 December, although a token regimental headquarters remained in Yokosuka to carry on in the name of the 4th Marines. On FMFPac order, this headquarters detachment left Japan on 6 January to join the 6th Marine Division at Tsingtao, in North China.

On 15 February 1946, 3/4 was reorganized and redesignated the 2d Separate Guard Battalion (Provisional), FMFPac. Its military police and security duties in the naval base area remained the same. Most of the occupation tasks of demilitarization in the limited area of the naval base had been completed, and the battalion settled into a routine of guard, ceremonies, and training that was little different from that of any Navy yard barracks detachment in the United States.


The continued cooperation of the Japanese with SCAP occupation directives and the lack of any overt signs of resistance considerably lessened need for the fighter squadrons of MAG-31. On 7 October, Fifth Air Force returned control of the group to the Navy. Regular reconnaissance flights in the Tokyo area were discontinued on 15 October, and the operations of MAG-31 were confined largely to mail, courier, transport, and training flights. Personnel and unit reductions similar to those imposed on the 4th Marines also occurred in the air units. By the spring of 1946, the need for Marine participation in the occupation of Japan had

diminished, and early in May, MAG-31 received orders to return to the United States. By 20 June, all serviceable aircraft had been shipped out and on that date, all group personnel were flown out of Japan. The departure of MAG-31 marked the end of Marine occupation activities in northern Japan and closed the final chapter of the Yokosuka operation.

SASEBO-NAGASAKI LANDINGS 25

The favorable reports of Japanese compliance with surrender terms in northern Japan allowed a considerable number of changes to be made in the operation plans of Sixth Army and Fifth Fleet. Prisoner of war evacuation groups could be sent into ports of southern Honshu and Kyushu prior to the arrival of occupation troops, and the main landings could be made administratively without the show of force originally thought necessary. In fact, before the first troop echelon of Sixth Army arrived in Japan, almost all of the RAMPs and civilian internees had been

²⁵ Unless otherwise noted, the material in this section is derived from: CinCPac WarDs, Sep-Oct45; CinCPac Surrender and Occupation Rpt; ComFifthFlt AR-The Occupation of Japan, 15Aug-8Nov45, n.d., hereafter Com-FifthFlt AR; Sixth Army Rpt; ComPhibGru 4 Rpt of Occupation of Sasebo and Nagasaki and of Fukuoka-Shimonseki Areas, dtd 11Nov-45; VAC OpRpt, Occupation of Japan, dtd 30Nov45, hereafter VAC OpRpt; VAC WarD, Sep45; 2d MarDiv OpRpt, Occupation of Japan, dtd 1Dec45, hereafter 2d MarDiv OpRpt; 5th MarDiv OpRpt, Occupation of Japan, dtd 5Dec45, hereafter 5th MarDiv OpRpt; 5th MarDiv WarD, Sep45; MAG-22 WarD, Sep45; Shaw, Marine Occupation of Japan.



THE "NEW" 4TH MARINES passes in review for members of the "old" 4th, recently liberated from prison camps. (USMC 135287)



26TH MARINES moves into Sasebo. (USMC 139128)

released from their prisons and processed for evacuation by sea or air.

Japanese authorities received orders from SCAP to bring Allied prisoners into designated processing centers on Honshu and Kyushu. In the Eighth Army occupation zone, Yokohama was the center of recovery activities, and by 21 September, 17,531 RAMPs and internees (including over 7.500 from the Sixth Army area) had been examined there and hospitalized or evacuated. 26 On 12 September, after Fifth Fleet minesweepers had cleared the way, a prisoner recovery group put into Wakayama in western Honshu and began processing RAMPs. In less than three days, the remainder of the prisoners in the Sixth Army area on Honshu and those from Shikoku—in all 2,575 men—had been embarked in evacuation ships.

Atom-bombed Nagasaki, which has one of the finest natural harbors in Japan, was chosen as the evacuation port for men imprisoned in Kyushu. Minesweeping of the approaches to the port began on 8 September, and the RAMP evacuation group was able to enter on the 11th. The operation was essentially completed by the time occupation troops began landing in Nagasaki; over 9,000 prisoners were recovered.

At the time that the Eighth Army was extending its hold over northern Japan, and the recovery teams and evacuation groups were clearing the fetid prison compounds, preparations for the Sixth Army occupation of western Honshu, Shikoku, and Kyushu continued. The occupation area contained 55 percent of

the total Japanese population, including half of the presurrender home garrisons. three of the four major naval bases in Japan, all but two of its principal ports. four of its six largest cities, and three of its four main transportation centers. Kyushu, which was destined to be largely a Marine occupation responsibility, supported a population of 10 million in 15,000 square miles of precipitous terrain. Like all of Japan, every possible foot of the island was intensively cultivated, and enough rice and sweet potatoes were produced to allow inter-island export. The main value of Kyushu to the Japanese economy, however, was its industries. The northwest half of the island contains extensive coal fields, the greatest pig iron and steel producing district in Japan, and most important shipyards, plus a host of smaller industrial facilities.

The V Amphibious Corps, initially composed of the 2d, 3d, and 5th Marine Divisions, had been given the task of occupying Kyushu and adjacent areas of western Honshu and Shikoku in Sixth Army plans, at the same time that the I and X Corps of the Eighth Army took control of the rest of western Honshu and Shikoku. The Fifth Fleet, under Admiral Raymond A. Spruance, was responsible for collecting, transporting, and landing the scattered elements of General Walter Krueger's army.²⁷ Because of a lack of adequate shipping, the Marine amphibious corps was not able to

²⁸ Eighth Army Monograph I, pp. 23-28.

²⁷ On 19 September, Admiral Spruance as Commander, Fifth Fleet, relieved Admiral Halsey of his responsibilities in the occupation of Japan and assumed command of all naval operations in the Empire.

move its major units to the target simultaneously.²⁸ Therefore, it was necessary that the transport squadron that lifted the 5th Marine Division and VAC Headquarters from the Hawaiian Islands be sent to the Philippines to load out the 32d Infantry Division, which was substituted on 6 September for the 3d Marine Division in the occupation force.²⁹

The first objective to be secured in the VAC zone under Sixth Army plans was the naval base at Sasebo in northwestern Kyushu. (See Map 28.) Its occupation by the 5th Marine Division was to be followed by the seizure of Nagasaki 30 air miles to the south by the 2d Marine Division. When the turn-around shipping arrived, the 32d Infantry Division was to occupy the Fukuoka-Shimonoseki area, either by an overland move from Sasebo or a direct landing, if the mined waters of Fukuoka harbor permitted. Once effective control had been established over the entry port area, the subordinate units of VAC divisions would gradually spread out over

the entire island of Kyushu and across the Shimonoseki straits to the Yamaguchi Prefecture of Honshu to complete the occupation tasks assigned by SCAP.³⁰

Major General Harry Schmidt, VAC commander, opened his command post on board the Mt. McKinley off Maui in the Hawaiian Islands on 1 September and sailed to join the 5th Division convoy, already en route to Saipan. LST and LSM groups left the Hawaiian area on 3 September with corps troops and the numerous Army augmentation units necessary to make the combat units an effective occupation force. At Saipan, the various transport groups rendezvoused and units of the 2d Marine Division embarked. Conferences were held to clarify plans for the operations, and advance reconnaissance parties were dispatched to Japan. One, led by Colonel Walter W. Wensinger, VAC Operations Officer, and consisting of key staff officers of both the corps and the 2d Division, flew to Nagasaki, where it arrived on 16 September. The second party of similar composition, but with beachmaster representatives and 5th Division personnel included, left for Sasebo by high speed transport (APD) on 15 September. The mission of the parties was:

... to facilitate smooth and orderly entry of U. S. forces into the Corps zone of responsibility by making contact with

²⁸ Had there been sufficient shipping, other problems would have arisen, for unloading facilities were either primitive or badly damaged by bombing. At Sasebo, there were only two or three docks available, no unloading equipment, and inefficient loading crews. MajGen William W. Rogers ltr to Hd, HistBr, G-3 Div, HQMC, dtd 12Jan66, hereafter Rogers ltr.

²⁰ In order to guard against any possible treachery on the part of the thousands of Japanese troops on bypassed Central Pacific islands, the Navy "requested that one full Marine Division remain in the Marianas prepared for any eventuality." Aurthur and Cohlmia, 3d MarDiv Hist, p. 331. The 3d Marine Division was given the stand-by job, and consequently the 32d Infantry Division was attached to VAC as a replacement unit.

³⁰ There are seven prefectures or *kens* on Kyushu: Fukuoka, Oita, Miyazaki, Kagoshima, Kumamoto, Nagasaki, and Saga. The prefecture very much resembles the American county in political form. Each of the seven takes its name from the largest city in the *ken*, the location of the prefectural headquarters.

MAXIMUM DEPLOYMENT OF VAC ON KYUSHU AS OF 14 OCTOBER 1945 0 X 0 (3(-) (A) 26(-) (B) (D) (C) V X X (E) MIYAZAKI KUMAMOTO KAGOSHIMA NAGASAKI

MAP 28

T. L. RUSSELL

key Japanese civil and military authorities; to execute advance spot checks on compliance with demilitarization orders; and to ascertain such facilities for reception of our forces as condition and suitability of docks and harbors, adequacy of sites selected by map reconnaissance for Corps installations, condition of airfields, roads, and communications.³¹

After issuing instructions to Japanese officials at Nagasaki, Colonel Wensinger and the corps staff members proceeded by destroyer to Sasebo where preliminary arrangements were made for the arrival of the 5th Division. On 20 September, the second reconnaissance party arrived at Sasebo, contacted Wensinger, and completed preparations for the landing.

At dawn on 22 September (A-Day), the transport squadron carrying Major General Thomas E. Bourke's 5th Marine Division and corps headquarters troops arrived off Sasebo. Members of the advance party transferred from an APD which had met the convoy, and reported to their respective unit command ships. At 0859, after Japanese pilots had directed the transports to safe berths in the inner harbor of Sasebo, the 26th Marines (less 3/26) began landing on beaches at the naval air station. As the men advanced rapidly inland, relieving Japanese guards on naval base installations and stores, ships carrying other elements of the division moved to the Sasebo docks to begin general unloading. The shore party, reinforced by the 2d Battalion, 28th Marines, was completely ashore by 1500 and started cargo unloading operations which continued through the night.

The rest of the 28th Marines, in division reserve, remained on board ship on A-Day. The 1st Battalion of the 27th Marines landed on the docks in late afternoon and moved out to occupy the zone of responsibility assigned its regiment. Before troop unloading was suspended at dusk, two artillery battalions of the 13th Marines and regimental headquarters had landed on beaches in the aircraft factory area, and the 5th Tank Battalion had disembarked at the air station. All units ashore established guard posts and security patrols, but the first night of the division in Japan passed without any noticeable event.

On 23 September, as most of the remaining elements of the 5th Division landed and General Bourke set up his command post ashore, patrols started probing the immediate countryside. Company C (reinforced) of the 27th Marines was sent to Omura, about 22 miles southeast of Sasebo, to establish a security guard over the naval air training station there. Omura airfield had been selected as the base of Marine air operations in southern Japan.

A reconnaissance party, led by Colonel Daniel W. Torrey, Jr., commanding officer of MAG-22, had landed and inspected the field on 14 September, and the advance flight echelon of his air group had flown in from Okinawa six days later. Corsairs of VMF-113 reached Omura on 23 September, and the rest of the group flight echelon arrived before the month was over. The primary mission of MAG-22 was similar to that of MAG-31 at Yokosuka: surveillance flights in support of occupation operations.

³¹ VAC OpRpt, p. 7.

As flight operations commenced at Omura and the 5th Division consolidated its hold on Sasebo, the second major element of VAC landed in Japan. The early arrival at Saipan of the transports assigned to lift the 2d Division, coupled with efficient staging and loading, had enabled planners to move the division landing date ahead two days. When reports were received that the approaches to the originally selected landing beaches were mined but that the harbor at Nagasaki was clear, the decision was made to land directly in the harbor area. At 1300 on 23 September, the 2d and 6th Marines landed simultaneously on the east and west sides of the harbor.

The two regiments moved out swiftly to occupy the city and curtain off the atom-bomb-devastated area. The Marine detachments from the cruisers *Biloxi* and *Wichita* were relieved by 3/2, which took up the duty of providing security guards in Nagasaki for RAMP operations. Ships were brought alongside of wharfs and docks to facilitate cargo handling, and unloading operations were well underway by nightfall. A quiet calm ruled the city to augur a peaceful occupation.

On 24 September, as the rest of Major General LeRoy P. Hunt's 2d Division began landing, the corps commander arrived from Sasebo by destroyer to inspect the Nagasaki area. General Schmidt had established his CP ashore at Sasebo the previous day and taken command of the two Marine divisions. The only other major Allied unit ashore in Kyushu, an Army task force that was occupying Kanoya airfield in the south-

ernmost part of the island, was transferred to General Schmidt's command from the Far East Air Forces on 1 October. This unit, which was built around a reinforced battalion (1/127) of the 32d Infantry Division, had been flown into Kanoya on 3 September to secure an emergency field on the aerial route to Tokyo from Okinawa and the Philippines.

General Krueger, well satisfied with the progress of the occupation in the VAC zone, assumed command of all forces ashore at 1000 on 24 September. The first major elements of the other corps of the Sixth Army began landing at Wakayama the next day. On every hand, there was ample evidence that the occupation of southern Japan would be bloodless.

Among the VAC troops, whose previous experience with the Japanese in surrender had been "necessarily meager," considerable speculation developed regarding:

... to what extent and how, if at all, the Japanese nation would comply with the terms of surrender imposed.... The only thing which could be predicted from the past was that the Japanese reaction would be unpredictable.³²

And it was. In fact, the eventual key to the pattern and sequence of VAC occupation operations was "the single outstanding fact that Japanese compliance with the terms was as nearly correct as could be humanly expected." ³³

³² *Ibid.*, pp. 11-12.

³³ Ibid.

Kyushu Deployment to December 1945

KYUSHU OCCUPATION 1

Original plans for the occupation of Japan had contemplated military government of the surrendered nation, coupled with close operational control over the disarmament and demobilization of the Japanese armed forces. During the course of conferences with enemy surrender emissaries at Manila, radical modifications of these plans were made, however, "based on the full cooperation of the Japanese and [including] measures designed to avoid incidents which might result in renewed conflict." ²

Instead of instituting direct military rule, the responsible occupation force commanders were to supervise the execution of SCAP directives to the Japanese government, keeping in mind MacArthur's policy of using, but not supporting, that government.³ An important element of the surrender was the clear statement by the Allied powers that from the moment of capitulation,

the Emperor and the Japanese Government would be under the absolute authority of SCAP. The Japanese military forces were to disarm and demobilize under their own supervision, and the Allied forces were to occupy assigned areas at the same time that Japanese demobilization was underway.

The infantry regiment (and divisional artillery operating as infantry) was to be "the chief instrument of demilitarization and control. The entire plan for the imposition of the terms of surrender was based upon the presence of infantry regiments in all the prefectures within the Japanese homeland." 4 In achieving this aim, a fairly standard pattern of occupational duties was established with the division of responsibilities based on the boundaries of the prefectures so that the existing Japanese government structure could be utilized. In some instances, especially in the 5th Marine Division zone, the vast size of certain prefectures, the density of civilian population, and the tactical necessities of troop deployment combined to force modifications of the general scheme of regimental responsibility for a single prefecture.

Generally speaking, the method of carrying out the regimental mission varied little between zones and units, whether Army or Marine. After selected advance parties of staff officers from higher headquarters and the unit con-

¹ Unless otherwise noted, the material in this section is derived from: CinCPac WarDs, Sep-Nov45; Sixth Army Rpt; VAC OpRpt; VAC WarDs, Sep-Nov45; 2d MarDiv OpRpt; 5th MarDiv OpRpt; 5th MarDiv OpRpt; 5th MarDiv WarDs, Sep-Nov45; Fukuoka Base Comd OpRpt, Occupation of Japan, dtd 25Nov45; Conner, 5th MarDiv Hist; Shaw, Marine Occupation of Japan.

² Eighth Army Monograph I, p. 12.

³ SCAP, Summation No. 1 of Non-Military Activities in Japan and Korea, Sep-Oct45, p. 3 (Army Sec, WWII RecDiv, NA).

⁴ Sixth Army Rpt, p. 35.

cerned had established initial liaison with local Japanese authorities, the regiment moved into a bivouac area in or near the zone of responsibility. Reconnaissance patrols were sent out to verify the location of military installations and check inventories of war material submitted by the Japanese. With this information, the regimental commander was able to divide his zone into battalion areas, and the battalion commanders could, in turn, assign their companies specific sectors of responsibility. Billeting and sanitation details preceded the troops into these areas to oversee the preparation of barracks and similar quarters, since many of these buildings were in a deplorable state of repair and rather filthy.

The infantry company or artillery battery then became the working unit that actually accomplished the occupation duties. Company commanders were empowered to seize any military installations in their zone and to use Japanese military personnel not yet demobilized or laborers furnished by Home Ministry representatives to dispose of all material within the installations. SCAP directives governed disposition procedures and divided all material into the following categories:

- 1. That to be destroyed or scrapped (explosives and armaments not needed for souvenirs or training purposes).
- 2. That to be used for our operations (telephones, radios, and vehicles).
- 3. That to be returned to the Japanese Home Ministry (fuel, lumber, etc.).
- 4. That to be issued as trophies.
- 5. That to be shipped to the U. S. as trophies or training gear.⁵

dangerous job of explosive ordnance disposal was handled by the Japanese with a bare minimum of American supervision. Some explosives were either dumped at sea or burned in approved areas, some were exploded in underground sites; and because it was too dangerous to enter certain explosives storage tunnels, these were sealed and the contents left buried. Weapons and equipment declared surplus to the needs of occupation troops were converted into scrap, mainly by Japanese labor, and then turned over to the Home Ministry for use in essential civilian industries. Foodstuffs and other nonmilitary stocks were returned to the Japanese for distribution.

Although prefectural police maintained civil law and order and enforced democratization decrees issued at the instance of SCAP, constant surveillance was maintained over Japanese methods of government. American intelligence and military government personnel, working with the occupying troops, acted quickly to stamp out any suggestion of a return to militarism or evasion of the surrender terms. Regarding the handling of war criminals, the JCS, on 14 September, had directed MacArthur to "proceed without avoidable delay with the trial before appropriate military courts or tribunals and the punishment of Japanese war criminals as have been or may be apprehended, in accordance with the desire of the President." 7 Known or suspected war criminals were therefore apprehended and sent to Tokyo for processing and possible arraignment before an Allied tribunal.

⁵ Ibid.

⁶ Col Saville T. Clark ltr to Hd, HistBr, G-3 Div, HQMC, dtd 8Dec65.

⁷ CinCPac WarD, Sep45.

In addition to the apprehension of war criminals and the exercise of supervisory control of Japanese demobilization of the home garrison, occupation troops were responsible for ensuring the smooth processing of hundreds of thousands of military personnel and civilians returning from the outposts of the now defunct Empire. At the same time, thousands of Korean, Formosan, and Chinese prisoners and "voluntary" laborers had to be collected, pacified at times,8 housed and fed, and returned to their homelands. In all repatriation operations, Japanese vessels and crews were used to the fullest extent possible in order to conserve Allied manpower and allow for an accelerated program of postwar demobilization.

Soon after the initial VAC landings on Kyushu, investigation disclosed that the Japanese had begun repatriation of their own people from Korea and were returning Koreans home from Japan. The port of Hakata, a short distance up the coast from Fukuoka, was being utilized as an embarkation point, and Moji and Shimonoseki were employed as receiving and holding areas. The Japanese used small craft for the repatriation program, "and processing centers, records, sanitation, etc., were conspicuous by their absence." 9 Confronted by the first groups of incoming Japanese, the 5th Marine Division set

up a repatriation center at Uragashira, which shortly after 26 September was receiving and processing nearly 3,000 repatriated and demobilized Japanese troops a day. Soon after, Hakata and its receiving area were operating under occupation supervision. The ports of Moji and Shimonoseki were closed down and not authorized for purposes of repatriation because the harbor approaches were still heavily mined and had not yet been cleared.

According to reliable information available to the occupation authorities, there were well over a million Koreans to be repatriated from Japan, and additional ports and receiving centers were set up immediately. Following their inspection, Senzaki, Hakata, Sasebo, and Kagoshima were authorized as VAC zone ports of embarkation and the Japanese were instructed to improve and expand facilities there. Available Japanese shipping, however, fell far short of port capacity.

In addition to the Koreans discovered in the zone, the Americans found that some 40,000 Chinese had to be repatriated: 6.000 of these were in the VAC zone of responsibility along with approximately 7,000 Formosans and 15,000 Ryukyu Islanders. Higher headadvised VAC that guarters Ryukyuans and Formosans—half whom were demobilized soldiers—could not be repatriated yet, but the Chinese could. The return home of the Chinese on Japanese shipping began early in October from Hakata, and it was found necessary to place U.S. guard detachments on many ships to prevent disorder because the Japanese crews could not control the returnees. The Koreans,

⁸ Deep-rooted feelings of antipathy towards the Japanese among the Koreans and Chinese, coupled with delays in the repatriation program caused by lack of shipping, sometimes led to riots and disturbances. Most of these were handled by Japanese police, but American troops occasionally had to intervene to prevent serious trouble.

VAC OpRpt, Anx D, App 3, pp. 1-2.

on the other hand, were relatively docile.

With "their constant drift out of nowhere" ¹⁰ into repatriation centers, the Koreans soon clogged these points beyond the capacity of available shipping. SCAP authorized the use of 80 LSTs for a China-to-Sasebo run for the repatriation of Japanese, and a Sasebo-to-Korea or -China run for others. After 30 November, the port of Kagoshima was used as a repatriation center. The first Chinese repatriates, a total of 2,800, left Sasebo on 24 November under this system.

The pattern of progressive occupation called for in SCAP plans was quickly established by VAC:

After the 2d and 5th Marine Divisions had landed, VAC's general plan was for the 2d Marine Division to expand south of Nagasaki to assume control of the Nagasaki, Kumamoto, Miyazaki, and Kagoshima Prefectures. The 5th Marine Division in the meantime was to extend east to the prefectures of Saga, Fukuoka, Oita, and Yamaguchi. The latter division was to be relieved in the Fukuoka, Oita, and Yamaguchi areas upon the arrival of sufficient elements of the 32d Division. 11

Troops occupying Sasebo found a serious breakdown in those sanitary and public services 12 ordinarily rendered by

the city. Containing the third largest naval base in Japan, Sasebo was a city whose normal population was approximately 300,000 until 29 June 1945. On that day, Sasebo suffered its only B-29 raid of the war which destroyed a large portion of the city, but left the Navy yard area relatively undamaged. This raid made over 60,000 Japanese homeless and killed 1,000.

On 27 September, four days after he had first landed at Sasebo, General Bourke moved his CP to the naval recruit training center at Ainoura, seven miles to the west of Sasebo. The 5th Pioneer Battalion, with military police and motor transport units attached, garrisoned Sasebo. This reinforced battalion furnished working parties for the 5th Division quartermaster, unloaded ships, provided guards for supply dumps and water points, and established military police patrols for the city.

As the 5th Marine Division established order in the Sasebo area, it began preparations to extend the occupation throughout the northern area of Kyushu and onto nearby islands, including southern Honshu. A reinforced company of the division was established at Omura almost immediately after landing, and motorized patrols reconnoitered the approaches to Sasebo. Very poor road conditions existing along the route from Sasebo to Omura were particularly bad on the outskirts of the

¹⁰ VAC OpRpt, Anx D, App 3, p. 4.

¹¹ Sixth Army Rpt, p. 26.

¹² For example, the telephone service in Sasebo, and western Japan as well, was atrocious. "A telephone call to a point 50 miles away often took many hours for a connection and then [one was able to get] only an unintelligible response." To improve these conditions, VAC established a line of sight system similar to that used in Hawaii, where there was a scrambler unit at the origin and an automatic unscrambler at the receiver. "An

unsung triumph of the communicators," this system was used throughout the VAC area and was "finally extended to Tokyo" with excellent results. Rogers ltr.

¹³ It was later discovered that the defenders of Tarawa had trained at Ainoura. BGen Clarence R. Wallace ltr to CMC, dtd 4Jan66.

former city. The many narrow bridges encountered were often in poor repair or entirely impassable. Japanese males met by the patrols were usually friendly, but the woman and children appeared frightened. As the Japanese populace grew more accustomed to the presence of the Marines and became assured that the occupation forces would not harm them, their shyness and fear disappeared.

During the latter part of the first week of occupation, VAC continued to extend its zone of occupation operations, guarded Japanese military installations and arms and supply dumps, and began to inventory and dispose of the material in these dumps in line with prescribed regulations. The 2d Marine Division established detachments at Isahaya (northeast of Nagasaki) and Kawatana at the same time that patrols exercised surveillance over all roads and strategic areas.

One week after the initial landings, the 5th Division zone of responsibility (Z/R) was extended to include Yagihara, Miyazaki, Arita, Takeo, Sechibara, and other small towns to the north and west of Sasebo. The normal occupation missions of the division continued to proceed in a satisfactory manner. Japanese equipment was inventoried rapidly and Japanese guards were relieved by Marine sentries as soon as the inventories were completed. On 29 September, VAC published an operation order for the occupation of Fukuoka. (See Map 28.)

FUKUOKA OCCUPATION

The decision to occupy Fukuoka, largest city in Kyushu and administra-

tive center of the northwestern coal and steel region, was made almost immediately after the initial landings. Because the waters of Fukuoka harbor were liberally sown with mines, the movement to the city was made by rail and road from Sasebo. An advance party, consisting of officers from VAC and the 5th Division, reached Fukuoka on 27 September and began making preliminary arrangements for the entry of the troops. Meetings were held with Japanese military and civilian authorities regarding the conduct of the occupation. Leading elements of the occupation force began arriving on 30 September. Brigadier General Ray A. Robinson, Assistant Division Commander of the 5th Marine Division, was given command of the Fukuoka force which consisted of the 28th Marines (Reinforced) and Army augmentation detachments.

The Fukuoka Occupation Force (FOF), which was placed directly under VAC command, began sending reconnaissance parties followed company- and battalion-sized occupation forces to the major cities of northern Kyushu and across the Straits of Shimonoseki to Yamaguchi Prefecture in southwestern Honshu. Because of the limited number of troops available to FOF, Japanese guards were left in charge of most military installations, and effective control of the zone was maintained through the use of motorized surveillance patrols.

In order to prevent possible outbreaks of mob violence, Marine guard detachments were set up to administer the Chinese labor camps found in the area, and Japanese Army supplies were requisitioned to feed and clothe the former POWs and laborers. Some of the supplies were also used to sustain the swarms of Koreans who gathered in temporary camps near the principal repatriation ports of Fukuoka and Sen-(Yamaguchi Prefecture) they awaited shipping to return to their homeland. The Marines supervised the loading out of the Koreans and made continuous checks on the processing and discharge procedures used to handle the Japanese troops who returned with each incoming vessel. In addition to its repatriation activities, the FOF located and inventoried vast quantities of Japanese military material for later disposition by the 32d Infantry Division.

On 1 October, General Robinson conferred with ranking Japanese officers concerning orders and instructions pertaining to the occupation. At the direction of higher authority, the FOF commander ordered sentries posted at the more important buildings and dock facilities, and in a swift move to crush a suspected black market operation in foreign exchange, he immediately closed the branches of the Bank of Chosen throughout the FOF zone, posted guards at these branches, sealed their safes and vaults, and impounded the records of the bank.

Further establishment of occupation forces throughout the zone began on 4 October with the movement of a reinforced company from 3/28 into Shimonoseki as the Shimonoseki Occupation Group. On 6 October, another reinforced company of the battalion was sent into the Moji area. The rest of the battalion moved into Moji on 10 October, the day that the Shimonoseki-

Moji Occupation Group was formed. A detachment was sent from Shimonoseki to Yamaguchi the next day, and eight days later, occupation forces were set up at Senzaki.

As General Robinson's force took control of Fukuoka and Yamaguchi Prefectures, the 5th Marine Division expanded its hold on the area east of Sasebo. On 5 October, the division Z/R was extended to include Saga Prefecture and the city of Kurume in the center of the island. The 2d Battalion, 27th Marines, moved to Saga city, operating for a short time as an independent occupation group. On 24 October, the regiment (less 1/27) established its headquarters in Kurume and assumed responsibility for the central portion of the division zone, which now extended to the east coast (Oita Prefecture). Through all of these troop movements, the maintenance of roads and bridges was a constant problem since the inadequate road net quickly disintegrated when punished by the combination of heavy rains and extensive military traffic. The burden of supplying and transporting the scattered elements of VAC was borne by the Japanese rail system.14

After it had moved to Saga, 2/27 discovered on the airfield there 178 Japanese fighter planes, all but 8 of which

¹⁴ The state of the Kyushu road net, much of which would not support even medium-sized vehicles, and the extensive rice paddy areas contiguous to these roads would have constituted extremely serious obstacles to the prosecution of OLYMPIC, the projected invasion of Kyushu. Fortunately, the extensive Japanese rail network was capable of handling most of the supply requirements of the occupation forces.

had been damaged by typhoons. The battalion also uncovered a vast "ammunition dump where the Japanese had stored approximately one-fifth of the country's ammunition for home defense." ¹⁵ A battalion patrol located an internment camp at Shimizu, where Dutch, British, Italian, Portuguese, Swiss, and Belgian nationals had been confined during the war. Upon entering the camp, the Marines found that:

The only remaining internee was an 82-year old Swiss who amazed everyone by proving that he was an ex-U. S. Marine. Edward Zillig had enlisted in the Marine Corps in 1888 in Philadelphia, had been discharged in 1893, and then had reenlisted during the Spanish-American War. He produced a letter from the Veterans Administration showing that he had received a pension. From 1936 until his house was blown to bits, he had lived in Nagasaki with his Japanese wife. Zillig turned over two items to the patrol: (1) a statement of the kind treatment he had received from a Japanese police sergeant, and (2) a request for renewal of his \$60a-month pension.16

Zillig also had a request for the "one more thing I want to see in life," a full-dress Marine Corps parade.¹⁷ The old man received his wish shortly thereafter, when he stood beside Lieutenant Colonel John W. A. Antonelli 2/27 commander, and "watched the modern Leathernecks swing by—and he remembered to salute at the right time." ¹⁸ The former Marine's pension was renewed, for as soon as the Veterans Ad-

ministration received evidence of Zillig's existence, it began sending him a check again. Veterans legislation that had been passed in Congress during the war years had increased Zillig's pension to \$75 a month. Unfortunately, he did not live long enough to cash more than a few checks, for he committed suicide on 9 March 1946.

FURTHER EXPANSION

When it was decided to occupy Oita Prefecture, the entire 180-mile trip from Sasebo to Oita city was made by rail. The occupation force, Company A (Reinforced) of the 5th Tank Battalion, operating as infantry, 19 set up in the city on 15 October and conducted a reconnaissance of the military installations in the coastal prefecture by means of motorized patrols. The company served as an advance party for 32d Infantry Division troops, and because of its small size, was forced to rely on Japanese labor for most of its material inventory work.

The Marines found that the naval air station at Oita had been almost completely destroyed by American bombs, although nearly 100 dispersed Japanese planes remained in semi-operable condition. Despite the fact that Oita had never been singled out as a primary target for AAF raids, approximately 40 percent of the city had been razed because B-29s

¹⁵ Conner, 5th MarDiv Hist, p. 153.

¹⁶ Ihid

¹⁷ Washington Star, 3Dec45.

¹⁸ Ibid.

¹⁰ "Tanks were never used even for show purposes because the soft roads would not bear their weight. The Iwo-scarred Shermans had been landed and parked at the Sasebo naval air station, and there they stayed." Conner, 5th MarDiv Hist, p. 155.



BATTERED BUDDHIST FIGURES symbolize the atomic destruction suffered at Nagasaki. (USMC 136176)



MORE THAN 200 Japanese planes are destroyed at Omura as part of the Allied disarmament program. (USMC 139991)

had been diverted there when their primary target could not be hit or when the a bomb load left over from those dropped on the initial target. From Oita, the occupation spread northwest along the east coast of Kyushu to Beppu, where the most famous beaches and shore resorts of Japan are located.

The 13th Marines, occupying the area to the south and east of Sasebo in Nagasaki and Saga Prefectures, supervised the processing of Japanese repatriates returning from China and Korea, and handled the disposition of the weapons, equipment, and ammunition that were stored in naval depots near Sasebo and Kawatana. The 1st Battalion, 27th Marines, which was detached from its regiment, was stationed in Sasebo under division control, and furnished a portion of the garrison for the city as well as detachments that investigated the island groups offshore. The division reconnaissance company was sent in DUKWs to Hirado Shima, north of Sasebo, on 2 October. Finding everything in order, the company returned to Sasebo on the 4th.

The 26th Marines, whose patrols ranged the hinterland north and east of Sasebo, had a very short tour of duty in Japan. On 13 October, the regiment was alerted for transfer to the Palau Islands.²⁰ While the 26th was making

preparations to move to Peleliu and supervise the repatriation of Japanese troops from the Western Carolines,21 the first elements of the 32d Division began landing at Sasebo. An advance party of the division had arrived in Fukuoka earlier, on 3 October. The 128th Infantry, followed by the 126th Infantry and division troops, moved straight on through the port and entrained for Fukuoka, where the Army units came temporarily under the control of FOF. The V Amphibious Corps placed the 127th Infantry (less 1/127), which landed on 18-19 October, under the operational control of the 5th Division to take over the zone of responsibility of the 26th Marines.

The Fukuoka Occupation Force was dissolved on 24 October when it was relieved by the 32d Division, which opened its command post in Fukuoka on the same day.²² At this time, the Fukuoka Base Command, composed of the service elements that had been assigned to General Robinson's force, was set up to support the operations in northern Kyushu and continued to function until 25 November, when the Army division took over its duties. The 28th Marines

²⁰ The 6th Marines of the 2d Marine Division was originally scheduled to answer this call from CinCPac, and when its Palau alert was cancelled, it was directed to stand by to move to Sasebo to replace the 26th Marines. On 17 October, this second alert was cancelled when VAC attached the 127th Infantry Regiment to the 5th Marine Division.

²¹ See pt III, chap 3, "Return to the Islands," above.

²² "The movement of the 32d Army Division to the Fukuoka area created a problem. It was unsafe to send [it] by sea because of the remaining harbor mines. Overland was almost impossible because of the narrow bridges and turns" facing the division's heavy equipment, and surmounting all of this was the impossible loading situation in Sasebo. The 32d "finally went overland in what was a really remarkable logistic feat." Rogers ltr.

and the 5th Tank Battalion occupation forces were relieved by Army units: the 128th RCT ²³ took over Yamaguchi Prefecture, the 126th patrolled Fukuoka and Oita Prefectures, and the 127th, after it was relieved by the 28th Marines in the zone formerly occupied by the 26th Marines, occupied Fukuoka and the zone to the north.

The 26th Marines began boarding ship on 18 October and 127th Infantry units moved into the vacated billets. On 19 October, the Marine regiment was detached from the division and returned to FMFPac control as loading continued. Before the transports departed on 21 October, orders were received from FMFPac designating 2/26 for disbandment, and the battalion returned to the Marine Camp, Ainoura—the 5th Division headquarters outside of Sasebo. On 31 October, 2/26, the first of many war-born Marine infantry battalions to end its Pacific service passed out of existence and its men were transferred to other units.

While Brigadier General Robert B. McBride, Jr.'s 32d Infantry Division moved north to take over the area occupied by the Fukuoka and Oita Occupation Forces, the 2d Marine Division gradually expanded its hold on southern Kyushu. Immediately after landing, the

2d and 6th Marines moved into billets in the vicinity of Nagasaki, with the missions of surveillance in their assigned areas and of disposition of enemy military material in the nearby countryside and on the many small islands in the vicinity of the coast. The 8th and 10th Marines went directly from their transports to barracks at Isahaya, where they began patrolling the peninsula to the south and the rest of Nagasaki Prefecture in the 2d Division zone.

On 4 October, VAC changed the boundary between divisions to include Omura in General Hunt's zone. The 5th Division security detachment at the Marine air base was relieved by 3/10 and returned to parent control. Shortly thereafter, the 10th Marines took over the whole of the 8th Marines area in Nagasaki Prefecture.

The corps expanded the 2d Division zone on 5 October to include all of highly industrialized Kumamoto Prefecture. An advance billeting, sanitation, and reconnaissance party of the 8th Marines travelled to Kumamoto city in the southwestern part of the island to make contact with the Japanese authorities and pave the way for regimental assumption of control. By 18 October, all units of the 8th Marines established themselves in and around Kumamoto and began the by-now familiar process of inventory and disposition. In line with SCAP directives outlining measures to restore the civilian economy to a self-supporting level, the Marines assisted the local government wherever necessary to speed the

²³ The infantry units of the 32d Infantry Division were organized as RCTs comprising an infantry regiment, an artillery battalion, and other attached division and corps troops to perform occupation duties. In the Marine divisions, where the artillery regiment was an organic unit, it was reinforced and used as an occupation force in the same manner as the infantry regiments.

conversion of war plants to essential peacetime production.²⁴

The remaining unoccupied portion of Kyushu was taken over by the 2d Division within the next month. Advance parties headed by senior field grade officers contacted civil and military officials in Kagoshima and Miyazaki Prefectures to ensure compliance with surrender terms and adequate preparations for the reception of division troops.25 Miyazaki Prefecture and the half of Kagoshima east of Kagoshima Wan were assigned to the 2d Marines. The remaining half of Kagoshima Prefecture was added to the zone of the 8th Marines; later, the regiment was also given responsibility for conducting occupation operations in the Osumi and Koshiki island groups, which lay to the south and southwest respectively of Kyushu.

On 29 October, a motor convoy carrying the major part of 1/8 moved from Kumamoto to Kagoshima city to assume control of western Kagoshima. The battalion had to start anew the routine of reconnaissance, inspection, inventory, and disposition that had occupied it twice before. The 2d Battalion, 2d Marines, assigned to the eastern half of Kagoshima, found much of its preliminary occupation spadework already done. The Army task force at Kanoya had been actively patrolling the area since it had come under VAC command. When 2/2, loaded in four LSTs, arrived from Nagasaki on 27 October, it was relatively easy to effect a relief. The Marines landed at Takasu, port for Kanoya, and moved by rail and road to the airfield. On 30 October, 2/2 assumed from 1/127 operational control of the Army Air Force detachment manning the emergency field, and the 32d Division battalion prepared to return to Sasebo to rejoin its regiment.

The remainder of the 2d Marines also moved by sea from Sasebo to Takasu and thence by rail to Miyazaki Prefecture in early November. Regimental head-quarters and 3/2 set up their bases of operations at Miyakonojo, and the 1st Battalion moved into billets in the city of Miyazaki. By 14 November, with the occupation of Miyazaki complete,

²⁴ A military government team, composed primarily of Army and Navy officers, was assigned to each regimental headquarters and performed a valuable liaison function between the Marine commanders and local government agencies. LtCol Duncan H. Jewell ltr to Hd, HistBr, G-3 Div, HQMC, dtd 3Jan66.

²⁵ Colonel Samuel G. Taxis, the G-3 of the division, headed up the team which went to southern Kyushu to meet with the commanders of the Forty-seventh and Fiftieth Armies and the head of the Naval Base Force at Kagoshima to explain the provisions of the surrender. When Colonel Taxis compared the strength of the Japanese forces with that of the occupation forces, he came to the conclusion that "a boy was sent to do a man's job." BGen Samuel G. Taxis comments to HistBr, G-3 Div, HQMC, dtd 28Dec65. General Taxis also recalled that his team was purposely composed of only a few Marines in the belief that if a show of force had been made in the south, the Japanese armed forces there would react. Ibid.

²⁰ Subsequently, one reinforced company was deployed to a small coastal town half-way between Miyazaki and Oita, and remained there until the entire regiment was withdrawn. *Ibid.*

VAC had established effective control over its entire zone of responsibility.²⁷

At the end of November, VAC could report substantial progress in its major occupation tasks. Over 700,000 Japanese returning from overseas had been processed through ports and separation

27 In late November, in order to determine whether the VAC plan for OLYMPIC was valid and feasible, Brigadier General William W. Rogers, VAC chief of staff, called into Sasebo for a three-day war games session the commanders, chiefs of staff, and principal staff officers of the Japanese forces which were to have defended Kyushu. In the course of these sessions, the play of the games was based on the VAC plan and the defense orders and plans which the Japanese participants brought with them, after some initial reluctance to do so on their part. Questions were asked at random, capabilities and reaction times were measured, and all conceivable factors were taken into consideration. The Japanese were asked how long it would have taken them to move one division. Instead of the 36 hours that the Marines had expected, the answer was 9 days. The reason was that the former enemy commanders could only move their troops at night, and by foot, because of the complete American air superiority over the target by day. At the completion of the war games, it was decisively proven that U. S. air superiority had in fact guaranteed success to the VAC plan. In addition, although the strength of Japanese forces in the south of Kyushu was great, many soldiers were armed with spears only. The more than 2,000 aircraft on Kyushu posed a threat to the American landing, but these planes were held back to be employed in a mass Kamikaze attack which was never ordered. The entire three days of sessions were conducted on a thoroughly professional basis with attention paid to mutual courtesy and respect. In the end, General Rogers was satisfied that the VAC plan would have been valid, if OLYMPIC had been consummated. Col Robert D. Heinl, Jr., comments to HistBr, G-3 Div, HQMC, dtd 19Aug66.

centers under corps control. The tide of humanity had not all flowed from one direction, since 273,276 Koreans, Chinese, and Okinawans had been sent back to their homelands. On 1 December, only about 20,000 Japanese Army and Navy personnel remained on duty, all employed in demobilization, repatriation, minesweeping, and similar activities. On that date, in accordance with SCAP directives, these men were transferred to civilian status under newly created government ministries and bureaus. The destruction or other disposition of war material in the Corps area proceeded satisfactorily with surprisingly few mishaps,28 considering the enormous quantity of old and faulty munitions that had to be handled.

The need for large numbers of combat troops in Japan steadily lessened as the occupation wore on, and it became increasingly obvious that the Japanese intended to offer no resistance. Reporting to Washington in September, General MacArthur told General Marshall that he had inspected the occupied areas about Tokyo Bay, and that he believed that Japan was very near to economic and industrial collapse. MacArthur went on to say: "It appears the fire raids have so destroyed the integrity of the industrial establishment as to prevent con-

²⁸ In November, several accidents in the VAC zone occurred during the munitions disposition program. At Kanoya, a dump of parachute flares was accidentally ignited and the resulting fire touched off a major explosion. At Soida, in the 32d Infantry Division zone, a cave full of propellant charges and powder exploded in a devastating blast, which spread death and destruction among nearby Japanese. No American personnel were injured in either accident.

tinuance of modern war." ²⁹ MacArthur continued:

Manpower alone is the only warlike resource available or potential. The Japanese Imperial Government and the Japanese Imperial General Staff are fully cognizant of these conditions and as near as can be judged are completely through with this war. Their attitude encourages the strong belief that these agencies are striving to their utmost to effect rapid disarmament and demobilization. They are submissive and apparently sincere. . . . I feel confident that the strength of occupation forces may be cut and retrograde movement of units to the United States well under-way by the 1st of the year or shortly thereafter. 30

The first major Marine unit to fulfill its mission in southern Japan and return to the United States was MAG-22. On 14 October, Admiral Spruance, acting for CinCPac, had queried the Fifth Air Force if the Marine fighter group was still considered necessary to the Sasebo area garrison. On 25 October, the Army replied that MAG-22 was no longer needed, and it was returned to the operational control of the Navy. Both the group service squadron and its heavy equipment, which had just arrived from Okinawa, remained on board

less than a and in AirFMFPac directed that the unit return to the United States. Its planes were flown to an aircraft replacement pool on Okinawa, and low-point men were transferred to MAG-31 as replacements for men eligible for rotation or discharge. On 20 November, after picking up MAG-31 returnees at Yokosuka and similar Army troops at Yokohama, MAG-22 left for home. The Marine Air Base, Omura, remained in operation, but its aircraft strength consisted mainly of light liaison and observation planes of the observation squadrons assigned to VAC divisions.31

The redeployment of MAG-22 was only a small part of the general pattern for withdrawing excess occupation forces. On 12 November, VAC informed the Sixth Army that the 5th Marine Division would be released from its duties on 1 December for return to the United States. By the turn of the year, the 2d Marine Division would be the only major Marine unit remaining on occupation duty in southern Japan.

²⁰ CinCAFPac Adv 041207Z of Sep45 to WARCOS in CinCPac WarD, Sep45 (OAB, NHD).

³⁰ Ibid.

³¹ MAG-22 WarDs, Oct-Nov45. A third Marine air base at Iwakuni to support operations in the Kure area had been a part of original occupation plans. It was not established, however, and the transport squadrons of MAG-21 intended for it were reassigned, VMR-353 to Guam and VMR-952 to Yokosuka. ComFifthFlt AR, pt VI, sec L, p. 2.

Last Months in Japan

Americans, uncertain of how the Japanese people would accept the occupation, had their doubts allayed within a short time after the troops had landed and begun fulfilling their missions. Original Japanese qualms about associating with their conquerors were quickly dispelled after the children:

. . . were the first to lose their fear. These doll-like small fry, most of them wearing uniforms and thoroughly accustomed to saluting, soon began to line the streets and gaze with wide eyes at the Marines and their vehicles. The children's curiosity was soon shared by their elders. Old and young alike seemed especially amazed at the American jeeps and trucks which, regardless of heavy rains and bad roads had the power to travel where their drivers took them. Bulldozers and other earthmoving equipment brought even more amazement. And not the least of the startling sights were the Marines themselves. Men with blue eyes and light hair were astonishing enough, but red-haired Marines were beyond imagination.1

Japanese cordiality and hospitality became evident as the Marine occupation forces spread out over the island of Kyushu. Other signs of the presence of American troops were the English language safeguard markers placed on churches, religious shrines, and schools, warning occupation troops away and exempting these places from search and trespass.

Although fraternization with the Japanese was not permitted at first, these restrictions were soon eased and it did not take too long for the Marines to learn more than they had known previously of the Japanese way of life and to appreciate Japanese customs and culture. At the same time, the Japanese were often awestruck by the manner and means by which the Americans could accomplish tasks which the Japanese considered difficult but which the Marines considered normal routine. Japanese standards of living and efficiency were woefully below those of the Western world, and the former enemy nation sadly lacked transportation and construction equipment and tools. Most Japanese primary and secondary industry had been devastated in the air raids. Besides, Japanese industrial facilities had long been geared to the production of war materiel rather than consumer goods, or housing, or any of the other products that the civilian population of the Allies was able to obtain, even in wartime.

Japanese men and women alike labored days to accomplish what the Americans with their heavy equipment and know-how could do in minutes. The backward conditions of the Japanese could be blamed partially on the war, but even more so on a way of life and a social structure that had remained largely unchanged for centuries. Although the opening of Japan by the West

¹ Conner, 5th MarDiv Hist, p. 138.

in the mid-19th Century caused a severe jolt to Japanese attitudes and sensibilities, it was nothing compared to the changes wrought by the American occupation.

There had indeed been many changes and much accomplished by the end of the first few months of occupation, during which time the occupation forces enforced the surrender terms. The Japanese armed forces had been almost completely demobilized, 90 percent of the military facilities in the Home Islands had been razed, and approximately 20 percent of the ammunition and explosives stored in bunkers all over Japan had been destroyed. Eighty percent of the war materiels and equipment still in usable condition had been turned over to the Japanese Home Ministry for conversion to peacetime use.

In the 5th Division area, the 13th Marines alone had supervised the scuttling at sea or the destruction by other means of 188,000 rounds of artillery and mortar ammunition, 25,000 bombs, 1,800 machine guns, 270 torpedoes, 4,500 mines and depth charges, 83 large guns, 400 tons of aircraft parts, 30 tons of signal equipment, 650 tons of torpedo parts, and 161 miscellaneous types of machines that were geared for the manufacture of war materiel. Other VAC units completed similar demolition missions. Even while they enjoyed their stay in Japan and carried out their occupation duties, "'Home, when do we go there?" " was the single most important topic of conversation among the Marines in Kyushu.2

MARINE WITHDRAWAL3

By 30 November, only about 10 percent of the Marines in VAC had been returned to the States, although discharge and rotation directives had made more than 15,000 men eligible. Marine divisions were under orders to maintain their strength at 90 percent of T/O, and these restrictions severely curtailed the number of men that could be released. Replacements were almost nonexistent in this period of postwar reduction. Still, the 2d Division, which was to remain in Japan, had 7,653 officers and men who were entitled to return home.4 To meet this problem, VAC ordered an interchange of personnel between the 2d and 5th Marine Divisions.

High-point men of the 2d Division would be transferred to the 5th Division, and men not yet eligible for discharge or rotation would move from the 5th to the 2d in exchange. Almost half of the 2d Division and 80 percent of the 5th Division, in all about 18,000 Marines and corpsmen, were slated for transfer. At the same time that the personnel exchanges took place, elements of the 2d and 32d Divisions occupied the 5th Division zone of responsibility so that the occupation mission of surveillance, dis-

² Ibid., p. 173.

³ Unless otherwise noted, the material in this section is derived from: Eighth Army Monograph I; Occupational Monograph of the Eighth U. S. Army in Japan, v. II, Jan-Aug46, n.d.; I Corps Hist of the Occupation of Japan, Dec45-Jun46; VAC OpRpt; VAC WarDs, Nov45-Jan46; 2d MarDiv Occupational Hist-Rpts, 1Mar-15Jun46; 5th MarDiv OpRpt; 5th MarDiv WarDs, Nov-Dec45; Shaw, Marine Occupation of Japan.

⁴ 2d MarDiv OpRpt, Anx B, p. 4.

position of materiel, and repatriation could continue without interruption.

On 24 November, control of Saga and Fukuoka Prefectures passed to the 2d and 32d Divisions respectively. (See Map 29.) In the first of a series of comparable troop movements, 2/6 entrained for Saga to take over the duties and absorb the low-point men of 2/27. The 6th and the 10th Marines occupied the 5th Division zone, relieved units of the 13th, 27th, and 28th Marines, and effected the necessary personnel transfers. The 2d and 8th Marines sent their returnees to Sasebo, the 5th Division port of embarkation, and joined new men from the infantry regiments of the 5th. Separate battalions and headquarters troops of both divisions exchanged men with their opposite numbers.

The 5th Division began loading out as soon as ships were available at Sasebo, and the first transports, carrying men of the 27th Marines, left for the States on 5 December. The 2d Division assumed all of the remaining occupation duties of the 5th on 8 December, and the last elements of the 5th Division departed Sasebo 11 days later.

Beginning on 20 December, with the arrival Stateside of the first troopships of the 27th Marines, a steady stream of officers and enlisted men passed through reassignment and discharge centers at Camp Pendleton. During January, most of the organic elements of the division were skeletonized and then disbanded. On 5 February 1946, the Headquarters Battalion followed suit "and the 5th Marine Division passed into history." ⁵

On the same date that the 2d Marine Division took over the duties of the 5th, VAC received a dispatch directive from the Sixth Army stating that the corps would be relieved of occupation responsibilities on 31 December, when the Eighth Army was to assume command of all Allied occupation troops in Japan, and plans were laid to reduce American strength to the point where only those units considered a part of the peacetime Armed Forces would remain. I Corps, with headquarters at Osaka (later Kyoto), would take over the area and troops of VAC.

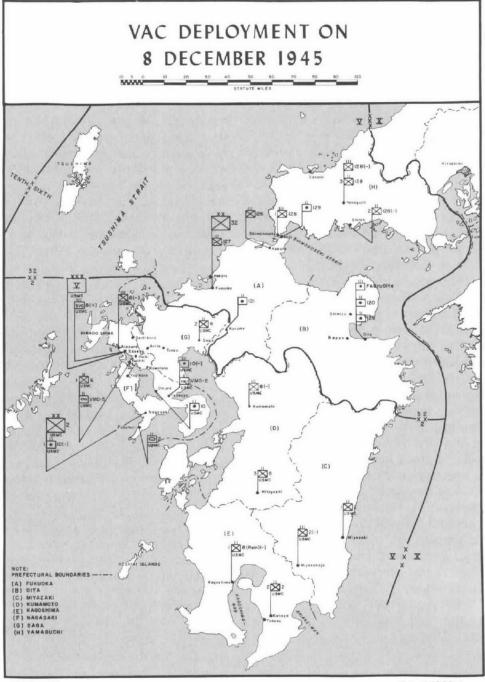
The VAC spent most of its remaining time in Japan completing its current occupation missions, supervising the transfer of low-point men to the units of the 2d Division, and preparing to turn over the area to I Corps. As had been ordered, the changeover took place on 31 December 1945, and VAC troops began loading out the following day, some units for return to the United States and others for duty with Marine supply activities on Guam. On 8 January, the last elements of VAC, including General Schmidt's headquarters, left Sasebo for San Diego where on 15 February 1946, it was disbanded.6

Not long after the departure of VAC from Japan, the 2d Marine Division became responsible for the whole of what had been the corps zone. The 32d Infantry Division, a former Michigan-

⁵ Conner, 5th MarDiv Hist, p. 176. "Exactly one year after the Division had landed on Iwo Jima, Headquarters and the 3d Battalion, 26th

Marines, arrived at San Diego from Peleliu. Disbandment came quickly for these units. The 1st Battalion completed its mission on Peleliu in March and moved to Guam where it, too, died an honorable death." *Ibid*.

⁶ Muster Rolls, H&S Bn, VAC, Feb46 (Diary Unit, Files Sec, Pers Dept, HQMC).



MAP 29 T.L. RUSSELL

Wisconsin National Guard outfit, was one of the Army units slated for deactivation early in 1946. In preparation for taking over the duties of the 32d Division in Yamaguchi, Fukuoka, and Oita Prefectures, the 2d Division began moving units of the 6th Marines north to the Army zone and increasing the size of the areas assigned to the other regiments. On 31 January, when the 2d Division formally relieved the 32d, the prefectural responsibilities of the major Marine units were: 2d Marines, Oita and Miyazaki; 6th Marines, Yamaguchi, Fukuoka, and Saga; 8th Marines, Kumamoto and Kagoshima; 10th Marines, Nagasaki. (See Map 30.)

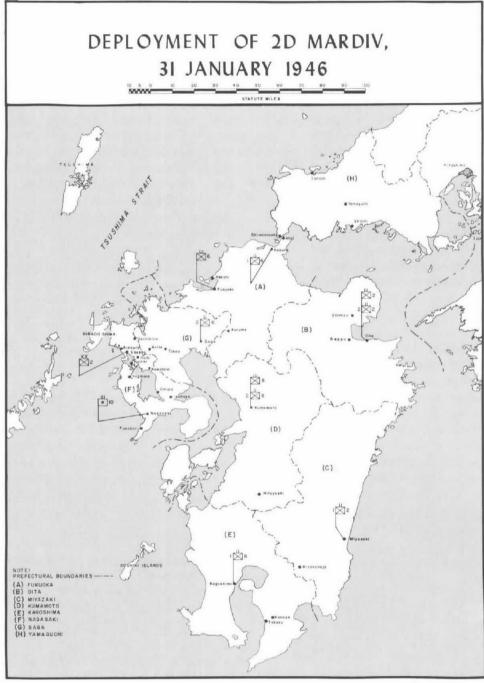
At this time, the 2d Division command post was in Sasebo, and the CPs of the regiments were located as follows: 2d Marines, Miyazaki; 6th Marines, Fukuoka; 8th Marines, Kumamoto; and the 10th Marines, Nagasaki. An increase in the size and number of areas assigned to the 2d Division meant that Marine occupation responsibilities were similarly enlarged. The routine of guard, patrol, repatriation, and disposition duties grew apace with the areas in which they were accomplished.

A typical regimental disposition in this phase of the Marine occupation may be seen in the deployment of the 6th Marines on 31 January. (See Map 31.) The regimental headquarters and 1/6 CP were at Fukuoka; the CP of 2/6 was at Saga. The battalion headquarters company and Companies K and L of 3/6 were located at Kokura; Company I was at Senzaki in Yamaguchi Ken. From these widely separated localities, units of the 6th Marines maintained a daily occupation routine that remained

largely the same until the entire division departed Japan.

When Major General Roscoe B. Woodruff, commander of I Corps, returned to the United States on temporary assignment on 8 February, Major General LeRoy P. Hunt, Jr., the commander of the 2d Marine Division and senior division commander in the corps, flew to Kyoto and assumed command of the corps, a position he retained until General Woodruff's return on 5 April. The corps zone of responsibility underwent one more change during this period. Advance elements of the British Commonwealth Occupation Force (BCOF) began moving into Hiroshima Prefecture on 4 February and formally took control from the 24th Infantry Division on 7 March. On the 23d, the BCOF formally relieved the 6th Marines in Yamaguchi Prefecture, reducing the 2d Marine Division zone to the island of Kyushu.

By April, it seemed that the constant shifting of units was largely over and that the divisions of I Corps could concentrate mainly on reinstituting regular training schedules. The 2d Marine Division had been pared down to peacetime strength by 11 February, when the third battalion of each infantry regiment and the last lettered battery of each artillery battalion were relieved occupation duties, assembled of Sasebo, and then sent home for disbandment. Insofar as possible, the remaining units were assembled in battalion-sized camp areas, which served as centers from which surveillance of the local zone of responsibility was maintained. When not undertaking occupation missions, the Marines at-



MAP 30

T.L. RUSSELL

tended classes in basic military subjects, fired individual and crew-served infantry weapons, and carried out field exercises in combat tactics. An efficient air courier service of liaison planes and occasionally transports, operating out of the Marine air base at Omura, connected the scattered battalions and enabled the division and regimental commanders to maintain effective control of their units. The Marines had disposed of most of the Japanese war materiel and the tremendous repatriation flow of the first months of the occupation had slowed. The Japanese, as well as their conquerors, had settled into a routine of mutual tolerance, and often a relation much closer and stronger than that.

Soon after General Hunt had returned from Kyoto, he received word from Eighth Army that the 2d Division would be returned to a permanent base in the United States. The 24th Infantry Division would move to Kyushu and take over the Marine zone. Preparations for the movement got underway before the end of April, when reconnaissance parties of the relieving Army regiments arrived to check their future billeting areas.

General Hunt planned to relieve his outlying units first and then gradually to draw in his men upon Sasebo until the last unit had shipped out from the port. Oita and Miyazaki were the first prefectures to be handed over to the Army, and their former garrison, the 2d Marines—whose CP had been moved from Miyazaki to Oita on 18 March—was the first unit to complete loading out. The regiment left Sasebo on 13

June bound for Norfolk, and the 8th Marines followed soon after. General Hunt turned over his zone to the 24th Division on 15 June, and Marine responsibility for the occupation Kyushu ended. Division headquarters left on 24 June, and with the exception of service troops and rear unit echelons. which remained to load out heavy equipment, the major elements of the 2d Marine Division all had departed by 2 July.8 General Woodruff attested to the accomplishments of the 2d Marine Division in the following farewell message to General Hunt:

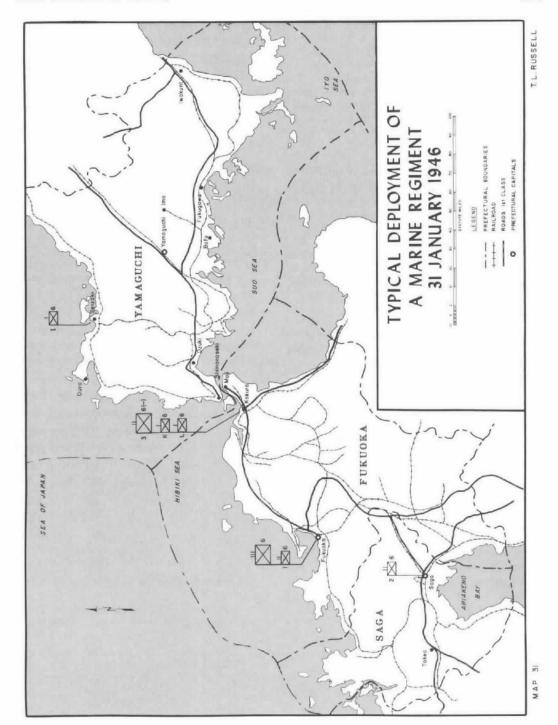
Today the 2d Marine Division comes to the end of its long trail from Guadalcanal to Japan. Its achievement in battle and in occupation: 'Well Done.' The cooperation and assistance of your splendid Division will be greatly missed. I Corps wishes you bon voyage and continued success in your next assignment. Woodruff.9

As a result of the acceptance of defeat by the Japanese, it was never necessary to institute complete military rule. General MacArthur's directives outlining a program of demilitarization and democratization were put into effect by a Japanese Government that disarmed and demobilized its own military forces and revamped its political structure without serious incident.

⁷ On the same date, Marine Air Base, Omura, was deactivated.

⁸ Before the 2d Marine Division left Japan, it transferred 2,349 of its men into a China draft, which furnished replacements for the last major Marine unit remaining in the Far East, the 1st Marine Division.

^o Cited in LtCol Michael S. Currin, "Occupation of Kyushu," *Marine Corps Gazette*, v. 30, no. 10 (Oct46), p. 21.



As MacArthur recalled in his memoirs:

From the moment of my appointment as supreme commander, I had formulated the policies I intended to follow, implementing them through the Emperor and the machinery of the imperial government . . . the reforms I contemplated were those which would bring Japan abreast of modern progressive thought and action. First destroy the military power. Punish war criminals. Build the structure of representative government. Modernize the constitution. Hold free elections. Enfranchise the women. Release the political prisoners. Liberate the farmers. Establish a free labor movement. Encourage a free economy. Abolish police oppression. Develop a free and responsible press. Liberalize education. Decentralize the political power. Separate church from state.

These tasks were to occupy me for the next five years and more. All were eventually accomplished, some easily, some with difficulty . . . I cautioned our troops from the start that by their conduct our own country would be judged in world opinion . . . Their general conduct was beyond criticism . . . They were truly ambassadors of good will. 10

The Marines in Kyushu stood by as observers and policemen during many phases of the occupation operation, but were directly concerned with others. They supervised the repatriation of

thousands of foreign civilians and prisoners of war and handled the flood of Japanese returning from the defunct overseas empire. Using local labor, the Marines collected, inventoried, and disposed of the vast stockpile of munitions and other military materiel that the Japanese had accumulated on Kyushu in anticipation of Allied invasion. Where necessary, they used their own men and equipment to effect emergency repairs of war damage and to help reestablish the Japanese civilian economy.

Within three months after its landing on Kyushu, the V Amphibious Corps had established effective surveillance over the entire island and its ten million people and had set up smoothly functioning repatriation and disposition procedures. The task was so well along by the end of 1945 that responsibility for the whole island could be turned over to one division. Perhaps the most significant benefit to accrue to the Marine Corps in the Japanese occupation was the variegated experience gained by the small unit leaders in fields widely separated from their normal peacetime routine of training and guard duty. Facing heavy responsibilities, the Marines' ability to adapt themselves to new situations and learn as they went along made the occupation of Kyushu a success.

¹⁰ MacArthur, *Reminiscences*, pp. 282–283. A peace treaty with Japan was signed in San Francisco on 8 September 1951 by the U. S. and 48 other countries.

PART V

North China Marines



Background for Military Assistance

China is a troubled land. In the 20th century its people have known little of peace and much of war and internal strife. By the date of Japan's surrender, China needed a breather—time to recover its strength, to rebuild its economy, and to stabilize its government. Instead, a smoldering civil war flared up with increased intensity.

The mutual distrust and hatred of the Chinese Communists and Nationalists had its foundation in two decades of vicious infighting and campaigns of suppression. In retrospect, it seems that there was no real chance of bringing the two sides together in peace. Yet the United States attempted the impossible role of mediator—impossible because it was not the equal friend of both sides. The presence of American forces in China, particularly North China, can be explained only in terms of the peculiar situation created by the National Government's concurrent fight against the Communists and the Japanese.

HISTORICAL SITUATION REPORT ¹

The first treaty signed by the United States with China in 1844 contained a

most favored nation clause which gave to the United States any right given another power by the Chinese Government. The intent of this agreement and others like it negotiated by Western nations was to ensure equality of comopportunity; the practical effect was to saddle China with a legacy of foreign extraterritorial rights. The fact that the Manchu Emperor of China did not share the enthusiasm of occidentals for opening his country to trade, or their penchant for seeking converts to Christianity, really made little difference. The major European powers, sparked by Great Britain and France, forced the establishment of foreign concessions ruled by foreign law and police in China's major cities. Although the United States popularly is supposed to have been blameless in this period of unbridled expansion, it nevertheless got a share of many concessions and was not unwilling to use force whenever it appeared necessary.

The first Marines to serve ashore in China, the ship's detachment of the sloop of war St. Louis, landed at Canton in 1844 with bluejacket support to protect the American trade station there

¹ Unless otherwise noted, the material in this section is derived from: John King Fairbank, The United States and China (Cambridge: Harvard University Press, 1958, rev. ed.), hereafter Fairbank, U. S. and China; Herbert Feis, The China Tangle (Princeton: Princeton University Press, 1953), hereafter Feis, China

Tangle; F. F. Liu, A Military History of Modern China 1924-1949 (Princeton: Princeton University Press, 1956), hereafter Liu, Military History of China; U. S. Department of State, United States Relations with China (Washington, 1949), hereafter U. S. Relations with China.

from mob violence.2 (See Map 32.) In the years immediately following, ships' landing parties were often in action at trouble spots along the China coast when American businessmen or missionaries required protection. Armed intervention to enforce the terms of treaties and to protect lives and property was the order of the day for every nation strong enough to maintain a share of the Chinese market. Small wars with limited objectives were fought in which the Imperial troops were soundly thrashed by British and French expeditionary forces; and each Western success diminished China's sovereignty as the victors demanded further concessions to enhance their already privileged positions.

Japan bought into the favored nation category by an easy victory in war with China in 1894, and acquired Formosa and the Pescadores as part of its booty. The appalling weakness of the Manchu dynasty, its inability to hold onto its territory or to resist foreign pressures. encouraged the more rapacious powers to improve their own positions by forcing the grant of leaseholds and exclusive spheres of economic influence. To the Chinese, it appeared that "the rest of mankind is the carving knife and dish, while we are the fish and meat." 3 The aptness of this characterization was amply demonstrated in the five years

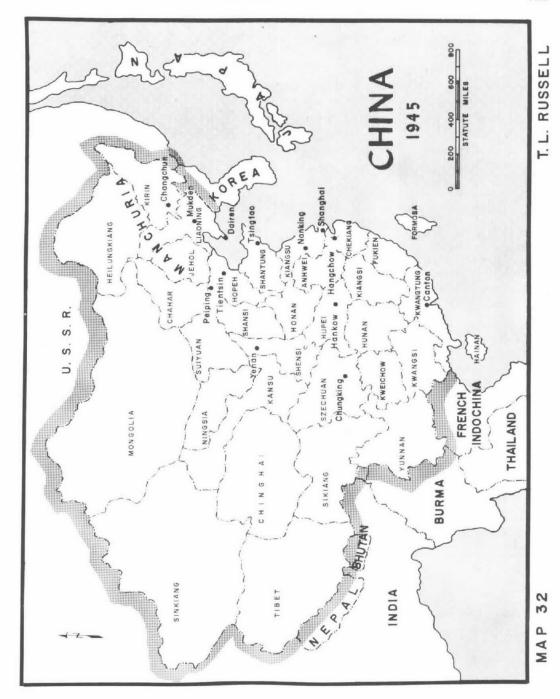
following the end of the Sino-Japanese War.

In North China, Russia acquired the right to build a railroad across Manchuria to its port of Vladivostok, and, after forcing Japan to withdraw its claim, leased the Kwantung Peninsula with its all-weather harbors of Port Arthur and Talienwan (Dairen). To counter the Russian move, Britain developed a naval station at Weihaiwei on Shantung Peninsula directly across the Gulf of Chihli from Kwantung. Germany, moving in all haste to join the land grab, forced the lease of a holding centered on Tsingtao with exploitation rights in Shantung Province. Britain pressured an acknowledgement of its extensive investments and interests in the Yangtze River Valley by obtaining an agreement giving it paramount rights in this area. In South China, the Imperial Government signed a promise to Japan that no other nation would exploit Fukien Province opposite Formosa; Britain acquired Kowloon Peninsula to guard its colony of Hongkong; and France added substantially to the area under its thumb along the borders of its Tongking-Annam protectorate.

By 1899, the United States faced the possibility that it might be squeezed out of an influential position in China and moved to prevent this happening. The American Secretary of State, John Hay, obtained agreement of the other powers to the "Open Door" principle—that in their spheres of influence they would maintain the equality of rights of other foreign nationals. The following year an anti-foreign uprising with open Imperial support, the Boxer Re-

² Clyde H. Metcalf, A History of the United States Marine Corps (New York: G. P. Putnam's Sons, 1939), pp. 91-92.

³ Sun Yat-sen, San Min Chu I—The Three Principles of the People (Chungking: Ministry of Information of the Republic of China, 1943), p. 12.



bellion, broke out in North China. By dint of hard fighting, an international relief force which included several battalions of American Marines broke through to the besieged foreign legations at Peking. Secretary Hay acted quickly to forestall a further parceling of China's territory by the victorious powers, and circulated a statement of policy which said that the United States would:

about permanent safety and peace in China, preserve Chinese territorial and administrative entity, protect all rights guaranteed to friendly powers by treaty and international law, and safeguard for the world the principle of equal and impartial trade with all parts of the Chinese Empire.⁴

The stand of the United States, aided in large part by the wary regard of the interested governments in maintaining a balance of power, won China a respite dismemberment. from Consistently maintained through the 20th century, the American advocacy of China's integrity also won the United States a deserved reputation as a "friend of China." This title came to signify a moral and emotional commitment far more powerful than the original acknowledgement of enlightened selfinterest.

By Western standards, the China of the era of foreign intervention was a backward country, a land with little national spirit whose people were wholly concerned with a hand-to-mouth struggle to exist. Most Chinese were provincial in outlook, caring and knowing little of those things outside their immediate experience. Significant geographical barriers had helped foster the development of a number of semiautonomous regions, each with its own speech, dress, and customs. China was in fact a nation of separate states, but one with no federal tradition. A strong central government was needed to weld together the varying elements, but the Manchu Dynasty had long since ceased to fill that need. The Manchus held power, such as it was, by default.

The opposition to Peking's rule was widespread but ineffectual until the decade following the Boxer uprising when Imperial officials belatedly attempted to institute government reforms. The sands had run out for the Manchus, however, and the try at modernizing the Imperial structure merely gave impetus to those who advocated its overthrow. One man became the symbol of the diverse forces which sought to win control of China-Sun Yat-sen. Under Sun's inspirational leadership, a revolutionary party dedicated to republican principles was formed which drew its strength primarily from the merchants, students, and factory workers of the cities of South China where Western influence had been greatest. Associated with Sun's following were a number of groups whose primary aim was to achieve provincial self-rule, men who did not want a strong government Peking. After a series of abortive attempts, the Chinese Revolution was suclaunched cessfully at Hankow 10 October 1911. The revolt spread quickly and with little bloodshed; by the year's end the Manchu regent had resigned.

⁴ U. S. Relations with China, p. 417.

Sun Yat-sen was installed as Provisional President of the Republic of China on 1 January 1912 and an attempt was made to set up a parliamentary democracy. It was soon obvious that a strong man, backed by military power. was needed to force the provinces to adhere to the new government. Sun stepped aside for such a man. Yuan Shih-k'ai, a northern military leader who tried by increasingly undemocratic methods to rule China. When Yuan died in 1916, the Peking government retained only nominal strength. Regional warlords, relying on conscript coolie armies for their power, seized control throughout the country. The experiment in Western-style democracy had failed. The system of government which finally evolved after a decade of turmoil was tailored closer to China's tradition of one-man rule.

During World War I, Japan, taking advantage of the deep involvement of the Western powers in Europe to force compliance with its demands for the privileged foreign position, tried to set up a protectorate over China. Although the United States was instrumental in partially blocking this power grab, the Japanese were able to improve their political and economic hold on Manchuria, a presence which stemmed from their defeat of Russia in 1904-1905. Japan's blatant attempt to subjugate their country aroused in many Chinese a long-dormant spirit of nationalism.

The principal beneficiary of this new awareness was the Kuomintang (National People's Party) whose leader was Sun Yat-sen. Disillusioned in his attempt to establish a republic in the Western pattern, Sun had next tried to

work through the warlords to achieve national unity. Turning from this fruitless effort, he devoted himself to the Kuomintang which became the vehicle by which he spread his political philosophy for the new China. Essentially, he wanted to ensure the people an adequate livelihood, to develop nationalism, and to institute a guided democracy compatible with Chinese tradition which in "four thousand years, through periods of order and disorder, [had] been nothing but autocracy." 5 The mission of the Kuomintang was to achieve Sun's goals through a revolutionary process—first would come the unification of China by military power, then a period of political tutelage, and finally a consitutional democracy shaped to Chinese needs.

A disciplined political structure and an efficient and powerful army were elements essential to Kuomintang success. Soviet Russia, realizing the potential for its own ends in Sun's party, began to provide needed organizational and military advisors. Members of the infant Chinese Communist Party, organized in 1921, were encouraged to join the Kuomintang and lend their zeal to the revolutionary movement. A trusted lieutenant of Sun Yat-sen, Chiang Kai-shek, was sent to Russia to secure extensive aid and to observe Russian military organization. Early in 1924, at Whampoa outside Canton, a military academy was organized in the Russian pattern with Chiang as superintendent to train and indoctrinate officers for the Revolutionary Army. The Whampoa graduates and cadets, fiercely loyal to China, to the Kuomintang, and to Chiang, were the

⁵ Sun Yat-sen, op. cit., p. 169.

men who were to lead the Nationalist forces for the next quarter century.

In 1925 Sun Yat-sen died, leaving two claimants to his political estate, the Communist-dominated faction in the Kuomintang and the anti-leftist majority who looked to Chiang for leadership. The rift between the two factions widened steadily while Chiang led the Revolutionary Army in a successful campaign against the northern warlords in 1926-27. Finally in April 1927, an open break occurred and Chiang began to root the Communists out of the Kuomintang and the army. His purge was bloody and bitterly contested, but successful. By the year's end the militant remnants of the Communist Party had fled for refuge to the mountains of Kiangsi Province. (See Map 32.)

The northern campaign ended in 1928 after the fall of Peking, renamed Peiping (Northern Peace) to celebrate the victory. The new National Government of the Republic of China was established at Nanking, and the various foreign powers, including the U.S.S.R., recognized its legitimacy. Although the government was the strongest that had held sway in China during a century of disorder, the unification of the country was far from complete. Warlord armies had been incorporated in the Nationalist forces for expediency's sake, but their leaders still held tremendous local power and their men were unreliable when compared with the Whampoa-led troops of South China. The Communists holed up in Kiangsi under the leadership of Mao Tse-tung posed a cancerous threat that could not be ignored. And even though the warlords of Manchuria acknowledged the rule of Nanking, the Japanese had their own ambitious plans for that rich territory. Altogether the situation called for strong measures and an authoritative leader not afraid to apply them. Chiang Kai-shek was that man.

Under a variety of titles, Chiang held the real power in the Chinese Government in the 1930s and '40s. He controlled the Kuomintang, and in short order the party apparatus became almost indistinguishable from the government itself. The deep animosity between the Communists and the Kuomintang festered, erupting repeatedly as Chiang strove to wipe out the Kiangsi stronghold. In 1934, under pressure of an annihilation drive against them, the Communists abandoned their mountain fastness and set out on a 6,000-mile trek to a new home at Yenan in north central China. Only the most dedicated Communists survived the hardships and running battles of this legendary "Long March," and these veteran troops formed the hard core around which Mao began to organize a new base of operations. He needed time to develop his position and the Japanese gave it to him.

Japan's steady encroachment on Chinese territory had first call on Chiang's attention. In 1931 Japan established a protectorate over Manchuria and set up a puppet regime despite the protests of the United States and the League of Nations. Undisturbed by vocal opposition, Japan in the next year used its troops to drive the Shanghai garrison from the city after a boycott of Japanese goods led to furious fighting. When the

Japanese withdrew from Shanghai after capturing it, they transferred their attentions to North China and increased economic and military pressure on the border regions. Chiang, who was remodeling the National Army with German assistance and advice, held off from full-scale conflict as long as possible to give his troops training and equipment that would make them a better match for the Japanese. During 1936 an intermittent series of clashes between Chinese Government forces and invading Manchurian puppet troops of Japan's Kwantung Army were handily won by the Chinese. A Government spokesman in Nanking promptly warned that "the time has ended when foreign nations could safely nibble away at Chinese territorial fringes." 6

The stage was set for the full-blown war which broke out on 7 July 1937 when Japanese troops attacked the defenders of Peiping. Almost immediately, leaders of all Chinese military factions, whether Government, warlord, or Combehind munist. aligned themselves Chiang Kai-shek's leadership as Generalissimo and pledged resistance to the Japanese invasion. Mao's troops were designated the Eighth Route Army of the Central Government's forces and supposedly came under Chiang's control. Actually, the Communists played their own game, as Chiang had been sure they would when he was forced into a reluctant alliance with them by public and private pressure. During eight years of war with Japan, Nationalist troops bore the brunt of the heavy fighting and suffered by far the greatest proportional casualties as they were committed to defend the prize cities and rice bowl farmlands of South and Central China. In North China, the Communists used the war as a means to increase their strength and expand the area under control of Yenan, the Red capital.

In effect, the Communists gained a standoff by not contesting possession of the important strategic objectives that Japan wanted. Rather than dissipate his strength in set-piece battles for cities, mines, and railroads that he did not need. Mao concentrated on developing his followers into an effective guerrilla force which eventually controlled the countryside around the Japanese positions. The Communists' most effective recruiting aid was their policy of forced land redistribution in favor of the peasantry. The hundreds of thousands of peasants who directly benefited, or who saw at least the possibility of bettering an ageless cycle of impoverished and debt-ridden tenantry, were willing and militant converts to Communism. This ability of Mao's party to effect long-sought economic reforms by fiat the greatest perhaps in its favor in the contest with the Kuomintang.

Reform proposals were sidetracked or given little attention by Chiang's government which was wholly concerned with a desperate struggle to maintain China's identity as a nation. Chinese troops were driven slowly from the important coastal cities and the major

^o The Central Daily News (Nanking), dtd 28Nov36, quoted in Liu, Military History of China, p. 114.

communication centers of the interior. The national capital was moved deep inland to Chungking, in the mountains of Szechwan Province on the upper reaches of the Yangtze. A wearying and costly war of attrition was fought during which dogged Chinese resistance and the vast and rugged expanse of China itself combined to limit but not halt Japanese expansion.

During the early years of its fight China received trickles of aid from various foreign powers, notably Germany and the U.S.S.R., until the outbreak of war in Europe shut off help. After 1939, the United States became the principal supporter of China's war effort. Men, trucks, and materiel from the States were furnished to keep open the Burma Road, the sole supply route to Nationalist China after Japan blockaded the coastline. American fighter pilots and ground crewmen, some of them volunteers from the armed forces, were allowed to serve in the Chinese Air Force against Japan. Military and economic missions were sent to Chungking to initiate aid programs, and President Roosevelt made China eligible for Lend-Lease supplies by declaring that "the defense of China was vital to the defense of the United States." 7 All this effort was just getting into full swing when Japan attacked Pearl Harbor on 7 December 1941. One of the priority targets of Japanese troops in Asia was the Burma Road, and with the fall of its southern terminus, China was cut off from all supplies except those brought in by air.

At this juncture, the United States sent a veteran of service in China, Lieutenant General Joseph W. Stilwell, to command American troops in the newly created China-Burma-India Theater. He had a parallel duty as Chief of Staff to Chiang Kai-shek for a projected joint Allied staff that never materialized and a mission of training and building the Chinese Army into a more effective fighting force with the aid of American equipment and instruction. Stilwell was also made responsible for the effort to reopen overland supply routes to China and to step up the pace of aerial supply. The tasks given the American general were bewildering in their complexity. but he had a single-minded tenacity of purpose which drove him to carry out his orders despite any obstacles. This very drive was his undoing, as he was unable to appreciate Chiang's position as head of state in many military matters. Since Stilwell's actions were characterized by what one Chinese officer called "a monumental lack of tact," 8 friction between the two strong-willed men was inevitable. The Generalissimo forced Stilwell's recall in September 1944.9 The largest rock on which their stormy relationship foundered was the difference in attitude toward the Chinese Communists whom Stilwell wanted

U. S. Relations with China, p. 26.

⁸ Liu, Military History of China, p. 178.

⁶ A lucid and detailed examination of the complex situation which led to Stilwell's recall can be found in the official Army history by Charles F. Romanus and Riley Sutherland, Stilwell's Command Problems—China-Burma-India Theater—United States Army in World War II (Washington: OCMH, DA, 1956).

to arm, train, and equip to fight against Japan.¹⁰

To replace Stilwell in China, and to harvest the ripe fruits of his labors in training and logistical fields. President Roosevelt sent Major General Albert C. Wedemever to become commanding general of what was now to be the China Theater. In addition to a farreaching and able military training and advisory organization. Wedemeyer as theater commander had control of the principal American combat unit in China, the Fourteenth Air Force. The Fourteenth was the full-grown child of the early American Volunteer Group of 1941-1942 raised by Major General Claire Chennault, who was still its commander. Where Stilwell had strongly questioned the practicality of Chennault's concept of air war against the Japanese home islands, a concept that found favor with Chiang Kai-shek and President Roosevelt, Wedemeyer had a firm directive to carry out air operations from China.11 In this respect, as well as others, the personable American leader armed with instructions that was

smoothed the way for a restoration of cordial relations in Chungking. At Chiang's invitation, and with JCS approval, Wedemeyer served as his Chief of Staff in directing operations against the Japanese and in coordinating the organization, equipment, and training of Chinese forces during the closing months of the war.¹² Japan's fortunes were on the downgrade in China as well as in the Pacific, and the prospect in spring and early summer of 1945 was for mounting Chinese military success.

WAR'S END IN CHINA 13

In late May 1945, Japanese Imperial General Headquarters issued orders to its area commander in China, General Yasuji Okamura, to contract his battle lines in the southwest and withdraw the main body of his troops to the central and northern provinces. At the same time, Okamura's China Expeditionary Army was directed to concert its movements with the Kwantung Army in

¹⁰ The commander of the Marine occupation forces in China recalled that at a meeting in September 1945, General Stilwell described the Chinese Communists as being primarily "agrarian reformers." LtGen Keller E. Rockey interviews by HistBr, G-3 Div, HQMC, dtd 14-15Apr59, 29Apr59, and 9Jul59, hereafter Rockey interview with appropriate date. General Wedemeyer commented that the Generalissimo "was confident the Communists would not fight the Japanese but would simply prepare for postwar takeover." Gen Albert C. Wedemeyer ltr to ACofS, G-3, HQMC, dtd 26Aug61.

¹¹ Gen Albert C. Wedemeyer, Wedemeyer Reports! (New York: Henry Holt & Company, 1958), p. 271, hereafter Wedemeyer, Reports.

¹² Wedemeyer ltr. op. cit.

¹³ Unless otherwise noted, the material in this section is derived from: MilHistSec, HqAFFE, Japanese Monograph No. 129, ChinaArOpsRec Comd of the China ExpeditionaryA, dtd 13Feb52 (OCMH 8-5.1 AC 121), Japanese Monograph No. 154, Rec of Ops Against Soviet Russia, Eastern Front (Aug45), dtd 6Apr54 (OCMH 8-5.1 AC 179), and Japanese Monograph No. 155, Rec of Ops Against Soviet Russia on Northern and Western fronts of Manchuria and in Northern Korea (Aug45), dtd Sep54 (OCMH 8-5.1 AC 180); Senate Committees on Armed Services and Foreign Relations, Hearings on the Military Situation in the Far East, 3 May-17 August 1951 (Washington, 1951), hereafter Military Situation in the Far East; U. S. Relations with China.

Manchuria and the Seventeenth Area Army in Korea. Japanese intelligence predicted that a large-scale American amphibious assault was probable in the Shanghai-Hangchow area, with other possible landings on the Shantung Peninsula and in South Korea. Looming even larger in Japanese defense plans was the clear and ominous threat that the U.S.S.R. would at last enter the war against their country.

The enemy prediction of U.S. landings in China was now incorrect, although such operations had once been planned; the Japanese estimate, however, was based on logical assumptions of American intentions. In the case of Soviet moves, the Japanese were able to read the signs without difficulty and all too correctly. Even before the end of the war in Europe, a buildup of troops in Siberia was evident. Within weeks of Germany's surrender, the border area fairly bristled with Soviet soldiers and their weapons and equipment. Early September was the expected date for an attack, but Soviet armor-led columns cracked the Japanese defenses on 9 August, three days after the dropping of the first atomic bomb. Within a week the war was over.

The Kwantung Army which met the Soviet attack was only a shadow of what once was Japan's military showpiece unit. Its first-line divisions had been committed to bolster defenses in Burma, China, and especially in the Pacific islands. In their place, much weaker garrison divisions, largely composed of new conscripts, had been raised. Strong border defenses which barred the avenues of approach from Siberia to the industrial heartland of Eastern Man-

churia had been skeletonized to obtain heavy weapons for more active fronts. Significantly, the Japanese themselves rated the effective strength of the ten divisions and one brigade which held Eastern Manchuria at just $2\frac{3}{4}$ first-line divisions. The combat efficiency of other major *Kwantung* units was equally low.

When the Soviet Far East General Army struck, its tanks and motorized infantry poured over the border on three widely separated fronts. Japanese outpost resistance was brushed aside and stronger defenses were contained or overwhelmed as the multi-pronged attacks converged on the Changchun-Mukden area. Although the Kwantung Army reeled back from Soviet blows. most of its units were still intact and it was hardly ready to be counted out of the fight. The Japanese Emperor's Imperial Rescript which ordered his troops to lay down their arms was the only thing which prevented a protracted and costly battle.

Before the end of August the Kwantung Army was no more, and Soviet troops controlled most of Manchuria and North Korea. Dispensing with formal ceremonies. surrender the swiftly disarmed the Japanese, broke up existing military formations, separated officers from enlisted men, and organized hundreds of labor battalions. In short order, a complex military organization was reduced to pieces, its only visible remnants columns of weaponless soldiers trudging north and east to Siberian labor camps.

The asking price of the U.S.S.R.'s entry into the Pacific War was high. At Yalta in February 1945, Marshal Stalin agreed to attack Japan in two to three

month's time after the surrender of Germany. In return for this promise, Stalin wanted all former rights of Imperial Russia in Manchuria, rights which had been lost in the Russo-Japanese War of 1904-05. In addition to the virtual control of Manchurian railroads and the Kwantung Peninsula that this demand meant, Stalin insisted that China write off its claim to Outer Mongolia by recognizing the status quo in that Sovietdominated country. All of Sakhalin and the Kuril Islands were to be turned over to the U.S.S.R. as war booty. President Roosevelt and Prime Minister Churchill both agreed "that these claims of the Soviet Union shall be unquestionably fulfilled after Japan is defeated." 14 Despite its deep concern, China was not a participant in the Yalta Conference nor a signatory power to the Yalta Agreement, because it was believed that the secret of Soviet entry into the war against Japan could not be kept in the lax security situation then prevailing in Chungking.

President Roosevelt undertook the Generalissimo task of persuading Chiang to accept the Yalta terms by signing a treaty of friendship and alliance with the Soviet Union. As the one nation, next to China, most deeply involved in fighting Japan, the United States was extremely anxious that the U.S.S.R. add its power to the final battles. The Joint Chiefs of Staff had advised the President before he left for Yalta to insure "Russia's entry at as early a date as possible consistent with her ability to engage in offensive operations." 15 No Allied leader knew in February or even in the first days of August that the war with Japan would end as suddenly as it did, and that the expected heavy toll of Allied lives would not have to be paid.

The Generalissimo accepted the proffered treaty, despite its unfavorable bent, in hope that the Soviet Union would honor its written guarantee of China's "sovereignty and territorial integrity" and its recognition of "the National Government as the central government of China." 16 Chiang was too much of a realist not to appreciate the fact that Stalin might take all that he wanted without Chinese sanction. If the Soviet Union violated the letter or spirit of its treaty, however, world moral condemnation would become a practical asset to Nationalist China in soliciting aid.

The Chungking Government was sorely in need of any support that it could muster at home or abroad at the war's end. The Kuomintang had been unable to effect significant political or economic reforms during eight years of fighting. Stripped of the shield and purpose of a popular anti-foreign war, it drew the blame for continued poverty, rampant inflation, and corruption. The majority of the Chinese people were war-weary and eager for a better chance in life; as events were to prove, they would not continue to support a government that postponed or was unable to effect necessary reforms.

¹⁴ Quoted in U. S. Relations with China, p. 114.

¹⁵ Quoted in Military Situation in the Far East, p. 3332.

¹⁶ Quoted in *U. S. Relations with China*, pp. 586, 587; Chiang Kai-shek, *Soviet Russia in China* (New York: Farrar, Straus and Cudahy, 1957), p. 227, hereafter Chiang, *Soviet Russia*.

The Chinese Communists, who had none of the obligations and few of the problems of an internationally recognized government emerging from a disastrous war, were able to pursue their end of dominating China with fanatical singleness of purpose. While Chungking had devoted most of its resources to the defeat of Japan, Yenan had expanded its hold on North China and Western Manchuria. The Communists concentrated on economic reforms which would expand their base of popular support. In the summer of 1945, American military intelligence agents could truthfully report:

vide individuals, especially laborers and peasants, with greater economic opportunity than the Kuomintang Nationalists provide, the Communists enjoy wider popular support in the area held by their own armies than do the Nationalists in their areas of control. This is the Communists' greatest source of strength in China.¹⁷

Chiang Kai-shek had no intention of letting a rival government exist in China, and Mao Tse-tung showed no signs of turning over the territory he controlled to Chungking. Into this situation of a nation divided, of a civil war ready to flame anew, the United States committed its troops to help repatriate the Japanese and, in a limited manner, to aid the Nationalists in regaining possession of North China. The resultant entanglement with the cause of the National Government was to have an in-

calculable effect on United States foreign policy for the next decade.

U. S. COMMITMENT 18

After the publication of the Japanese Imperial Rescript, the China Expeditionary Army reversed its wartime role and became a quasi-ally of the National Government. In North China, the Japanese garrison was the only force that could prevent the Communists from seizing the major cities and the communication routes that linked them. The North China Area Army, with headquarters in Peiping, complied with a Chungking directive that its troops surrender only to properly designated representatives of Chiang Kai-shek. Although Mao Tse-tung's men were able to pick off outlying Japanese detachments and force the defection of large numbers of puppet troops, the bulk of Japanese soldiers held their discipline and complied with the orders passed to them from above. They continued to mount guard as they had in years past and to fend off Communist attacks, while they waited for relief by Nationalist troops.

The decision to use the Japanese to hold North China was seconded in Washington where President Truman approved plans to use American troops, ships, and planes to aid the Nationalist recovery of the area. 19 Chiang Kai-

¹⁷ MIS, WD, "The Chinese Communist Movement," ca. Jul45, in Congressional Record, 81st Congress, 1st Session (Washington, 1949), v. 95, pt 15, p. A5501.

¹⁸ Unless otherwise noted, the material in this section is derived from: CinCPac-CinCPOA JStfStudy BELEAGUER, dtd 13Aug45; CinCPac WarD, Aug45 (OAB, NHD); *Military Situation in the Far East*; Wedemeyer, *Reports*.

¹⁰ Harry S. Truman, Years of Trial and Hope—Memoirs, v. II (Garden City: Doubleday and Company, 1956), p. 62.

shek's armies had no organic transportation capable of moving large bodies of men for long distances, and the country's road, rail, and shipping facilities were totally inadequate for the job at hand. Following a JCS directive of 10 August 1945, General Wedemeyer issued orders to the American units under his command to assist the National Government in occupying key areas, in receiving the enemy surrender and repatriating Japanese troops, and in liberating and rehabilitating Allied internees and prisoners of war. While furnishing this assistance, theater forces were admonished to make every effort "to avoid participation in any fratricidal conflict in China." 20 This warning to steer clear of involvement in civil strife followed the consistent pattern of American policy instructions carried through from the earliest days of the Stilwell mission.

Alarmed by the possibility of U.S.S.R. encroachment in North China and Manchuria. General Wedemeyer asked that seven American divisions be sent to his command to create a barrier force which would discourage further Soviet expansion. In reply, the JCS indicated that the absolute priority of occupation operations in the Japanese home islands would use up all immediately available troops and shipping. In furtherance of plans then being laid at Admiral Nimitz' headquarters, however, General Wedemeyer was offered the Marine III Amphibious Corps to assist the National Government in reoccupying North China and repatriating the Japanese.

The preliminary concept of operations involving IIIAC units called for

the use of Marine divisions to occupy Shanghai and gain control of the Yangtze's mouth, but the revised Cin-CPac plan for occupation operations, published on 14 August, covered landings in the Taku-Tientsin and Tsingtao areas instead.²¹ (See Map 33.) China Theater had advised that Nationalist troops would be airlifted to Shanghai and Nanking by American planes; the Marines would not be needed there. A considerable time gap would occur, however, before National Government forces in strength could reach North China, and the presence of American occupation forces as stand-ins for the Nationalists would help to stabilize the situation.

On 19 August, at Manila, representatives of CinCPac, Seventh Fleet, and China Theater met to coordinate plans for China operations. The assignment of IIIAC to General Wedemeyer's command was confirmed and 30 September set as the earliest practical date for landing the Marines without undue interference with the occupation of Japan and Korea.

IIIAC PLANS 22

In order to keep abreast of the rapidly changing situation in the

²⁰ USForChinaThtr OpDirective No. 25, dtd 20Aug45 (Wedemeyer File, TAGO, KCRC).

²¹ CinCPac-CinCPOA OPlan 12-45 (Revised), CAMPUS-BELEAGUER, dtd 14Aug45 (OAB, NHD).

²² Unless otherwise noted, the material in this section is derived from: CinCPac WarD, Aug45; ComSeventhFlt OPlan No. 13-45, dtd 26Aug45, corrected through Change 10, dtd 18Sep45; ComVIIPhibFor OPlan No. A1703-45, dtd 19Sep45, hereafter VIIPhibFor OPlan 1703-45; IIIAC WarD, Aug45; IIIAC OPlan No. 26-45, dtd 1Sep45, corrected through Change 4, dtd 27Sep45, hereafter IIIAC OPlan 26-45.

Pacific and to have a planning edge for operations. III**Amphibious** Corps monitored the radio traffic of higher headquarters. As a result, the corps commander, Major General Keller E. Rockey, and his staff were aware of the impending China commitment of IIIAC several days before any word was received from CinCPac.23 Even prior to this alert, however, the major units of the corps were readying themselves for occupation duty. The swift mounting out of Task Group Able for the occupation of Japan was sufficient warning of a probable role for other Marine units.24

The presence of CinCPac and FMF-Pac Advance Headquarters on Guam helped speed preparations for the coming operations and allowed changes in plans to be made with a minimum of disruption. Before the switch of targets for IIIAC to the Tsingtao and Tientsin areas was effected, Rear Admiral Forrest P. Sherman, the operations officer for CinCPac, held a briefing on the proposed landing at Shanghai for Generals Geiger and Moore of FMFPac and Rockey and his chief of staff, Brigadier General William A. Worton.²⁵ By the

time the North China objectives were confirmed, with Shanghai as an alternative operation, the coordination of naval plans with those of the landing force at the corps level was well underway. A formal warning order was issued by CinCPac on 21 August; IIIAC alerted its subordinate units the following day.

The Seventh Fleet, under Admiral Thomas C. Kinkaid, was assigned the mission of conducting naval operations off the coast of China and western Korea in Admiral Nimitz' operation plan of 14 August. On the 26th, Kinkaid published his own plan which covered the landings of the Army XXIV Corps in South Korea and the III Amphibious Corps in North China.

Kinkaid's concept of operations called for a Fast Carrier Force (TF 72) and a task grouping of cruisers, destroyers. minesweepers, and close fire support landing craft, North China Force (TF 71), to arrive in the Yellow Sea prior to Japan's surrender. By means of extensive air and sea sweeps, the U.S. ships and planes would exercise control of the Yellow Sea and the Gulf of Simultaneously, other forces of the fleet would move in on the South and Central China coasts, and, as Nationalist troops advanced to take the ports, set up patrol bases at Canton and Shanghai.

Amphibious operations were to be conducted by Task Force 78, led by Vice Admiral Daniel E. Barbey, Commander, VII Amphibious Force. Barbey's task was to land and establish the XXIV Corps ashore in the Seoul area of Korea, and then to lift and land IIIAC at Tsingtao and at Tientsin's ports, Taku-

²³ MajGen William A. Worton ltr to Hd, HistBr, G-3 Div, HQMC, dtd 12Jan59 and interview by HistBr, G-3 Div, HQMC, dtd 10Feb59, hereafter Worton ltr and Worton interview, respectively. General Rockey recalled that Marine officers on the CinCPac staff also had passed the word of the China commitment of IIIAC before the official notification was received. LtGen Keller E. Rockey comments on draft ms, dtd 6Feb62, hereafter Rockey comments.

²⁴ See pt IV, "The Occupation of Japan," supra.

²⁵ Worton interview.

Tangku and Chinwangtao. After the initial III Corps landings, some turnaround shipping was scheduled to bring on the follow-up echelons of the corps while other transports moved to South China to pick up Nationalist forces scheduled to relieve the Marines.

In order to facilitate joint planning for the operation, Admiral Barbey sent a liaison party from the VII Amphibious Force to Guam to live and work directly with IIIAC staff officers. The men he picked were empowered to make major decisions without constant referral to the admiral.²⁶ Although Barbey's operation plan was not issued until 19 September, its essential elements were well known to IIIAC as they developed. The corps itself was able to send out a tentative schedule of operations on 29 August and follow it up three days later with its basic plan.

General Rockey, Commander, as Naval Occupation Forces (TF 79), was assigned his own corps as the China landing force. In addition, the 3d Marine Division on Guam and the 4th Marine Division on Maui reported for planning purposes as CinCPac area reserve. III Corps Artillery was given the role of corps reserve, and was to move from Okinawa to China when and if needed. The heavy artillerymen were ordered to be prepared to operate as infantry.27 To augment IIIAC ground forces and to give it a substantial air capability. CinCPac added the Marine Aircraft Wing to Rockey's command. The fighter groups of the wing

In all, with the normal reinforcements a major amphibious operation, initial \mathbf{of} the troop list General Rockey's command included approximately 65,000 men. Many of the units attached for planning were those that would have been needed if extensive combat or base construction activities were expected. But, in North China it appeared that there would be little need for additional Seabee battalions or hospitals. Once General Rockey had a chance to confer with Admiral Kinkaid and with General George C. Stratemeyer, General Wedemeyer's deputy, IIIAC strength was reduced by the deletion of a number of supporting units.30 The paring process went on as the operation developed, and the peak strength of III Corps in China stayed close to 50,000 men.

As it first evolved, the IIIAC concept of operations included landings about ten days apart at two widely separated objectives. Rockey's headquarters and corps troops would mount out at Guam, move to Okinawa, be joined there by the reinforced 1st Marine Division, and then sail for Tientsin. The 6th Marine Division (less the 4th Marines, which

were released from operational control of MacArthur's Far East Air Forces on 27 August, shortly after the wing command post had shifted from Bougain-ville to Zamboanga on Mindanao.²⁸ The wing's transport group, MAG-25, remained based at Bougainville temporarily, although its planes were continually in the forward area.²⁹

²⁶ Rockey interview, 14-15Apr59.

²⁷ III CorpsArty OPlan No. 11-45 (Tentative), dtd 4Sep45, p. 2.

^{28 1}st MAW WarD, Aug45.

²⁹ MAG-25 WarD, Sep45.

³⁰ Rockey comments.

had been committed in the occupation of Japan) would follow from Guam on later shipping and make Tsingtao its destination. Elements of 1st MAW, loading at Mindanao and Bougainville, would move to China as soon as airfields at Tientsin and Tsingtao were ready.

In the main, command relationships for this operation were similar to those for combat landings in the later stages of the war. The transport squadron commanders who moved and landed the two assault echelons were charged with the responsibility for the success of operations ashore until the respective division commanders notified them that they were ready to take over. Admiral Barbey was to continue in command of amphibious forces afloat and ashore

until General Rockey had landed and established his headquarters. Once the IIIAC commander was ready to assume control of his forces, he would report to the China Theater commander for operational control.

The nature of the proposed operations at each objective varied so sharply as a result of differing geographical, political, and military factors that in many respects the further history of the Marines in North China became two different accounts. One, told at Tsingtao, has an aura of routine garrison duty through all but the last days of its telling. The other, based on activities along the rail line and roads connecting Peiping, Tientsin, and Chinwangtao, bristles with the constant threat and sometime reality of Communist attacks.

Ashore in North China

TARGET ANALYSIS 1

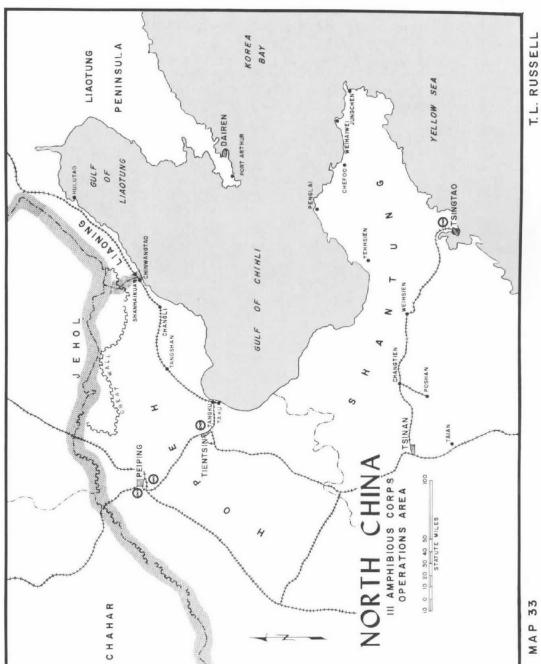
The North China plain encompasses most of Hopeh Province and extends two broad valleys through Shantung, one touching the sea near Tsingtao and the other reaching toward Central China. (See Map 33.) Irregular foothills rising into rugged mountain ranges border the plain, infringing on Hopeh's boundaries to the north and west and interrupting the lowland in Shantung in the south and east. The plain has long been the invasion route for armies bent on China's conquest: the Great Wall which separates Hopeh from Manchuria and Mongolia was built to check such incursions. Where the wall touches the sea, a narrow corridor begins which skirts the mountains shadowing the coast until it opens into the Manchurian plain.

In some ways the climate of North China is similar to that in the north central part of the United States. There is a significant range of temperature between the seasons, and the winters are particularly cold, owing to biting winds which whip in from the sea and out of the mountains. Rainfall is light, averaging 20-25 inches the year round. but in North China almost half of that usually falls during two months, July and August. During this rainy season, the many rivers, streams, and canals that lace the plain habitually overflow their banks and flood the countryside. Roads become virtually impassable to any heavy traffic until the end of the rains returns them to their usual dusty state. The frequent dust storms from October through May are a particularly of the unpleasant feature weather. There is relatively little snow in winter months.

Any fertile land in the Hopeh-Shantung region is intensely cultivated; fields are terraced high on the hillsides and edge the salt marshes and mud flats that line a good part of the low-lying coast. The staple crops are cereal grains, principally rice and kaoliang,² augmented by family garden plots. Thousands of farm villages dot the orderly maze of small fields which give a monotonous sameness to the hinterland. Most of the seventy million people living in the two provinces in 1945 were indebted to absentee landlords and, tied to the land, eked out a marginal

¹ Unless otherwise noted, the material in section is derived from: MID, OfcCofEngrs, USA, Strategic Engineering Survey No. 150, Hopeh-Shantung Region (China) (Summary) Terrain-Intel, dtd May45; CinCPac-CinCPOA Bul No. 48-45, "The Coast of North China," 2 vols., dtd 1Mar45; VIIPhibFor OPlan 1703-45; IIIAC IntelStudy ThtrofOps North China, dtd 29Aug45, hereafter IIIAC IntelStudy; IIIAC G-2 PeriodicRpt No. 1-M, Oct45, dtd 3Nov45 in IIIAC WarD, Oct45.

² Kaoliang is a grain sorghum which forms much of the diet of eastern Asia. The dry and pithy stalks, which often grow higher than a man's head, serve as fuel and thatch.



MAP 33

existence. Many townsmen and city dwellers made their living servicing and exploiting rural market areas. Trade with other parts of China and with foreign lands was funnelled almost entirely through a few large cities which lay along the principal communication routes.

From an economic viewpoint the most important city in North China at the war's end was its commercial hub, Tientsin. Second only to Peiping in size, with a population swollen by refugees to an estimated million and a half, the city dominated an extensive network of railroads and waterways. Since it had grown to importance only during the past half century, Tientsin was quite modern in many respects. Broad, paved streets and substantial masonry buildings of foreign styling characterized the area of the former international concessions which gave the city its pronounced Western cast. Even the predominantly Chinese quarters shared this appearance of openness, especially when contrasted with the jumbled and warren-like aspect of most older cities.

Although it was 36 miles from the Gulf of Chihli, Tientsin was still China's most important port north of Shanghai. The Hai Ho (River) and the railroad which paralleled its course from the sea were the means by which a constant flow of goods had reached and gone out from Tientsin in times of peace. An open roadstead off the entrance to the river gave anchorage over good holding ground to ocean-going vessels. Only lighters and coastal shipping drawing 14 feet or less were able to negotiate the Taku Bar, a barrier of silt across the river mouth that took its name from a

nearby village. Seven miles upriver on the north bank was Tangku, a town which served as Tientsin's gateway to the sea and as its railhead for transshipment of cargo. River traffic to Tientsin was extensive but confined to craft less than 300 feet in length which could negotiate the restricted turning basin at the city's wharves.

Tientsin's airport was about seven miles east of its outskirts near the village of Changkeichuang. The field, which was circular in outline, had three intersecting runways only one of which was paved. The comparatively short landing strips, just a bit over 4,000 feet long, and the poor drainage of the surrounding terrain often faced pilots with the prospect of coming down on a short runway that began in mud and ended in mud. Other air facilities at Changcomparably Field were keichuang limited, and the prospects for heavy use were poor without extensive construction.

In contrast to Tientsin's one poor airfield, Peiping had two first class military airdromes, each with considerable hangar, repair, and storage facilities. Lantienchang Field, nine miles northwest of the ancient city, had five runways, all shorter than those at Tientsin but in better operating condition. Eight miles south of the city was Nan Yuan Field which the Japanese had used as a training base. Most of its installations, including four runways and a grass infield suitable for takeoffs and landings, were located within a walled oval nearly two miles long and over a mile wide. Located just outside the enclosure was an airstrip a mile and a quarter long

that could accommodate the heaviest transports and bombers.

The excellent air facilities at Peiping were an indication of its strategic importance. The ancient city, China's capital for nearly 700 years, had a measureless value as a symbol of national power. It was the cultural and educational center of North China as well as its administrative headquarters under both Nationalists and Japanese. More than 1,650,000 people dwelt within its moated walls.

The massive walls of Peiping were the city's most distinctive feature and gave definition to sections within their bounds. The outer walls made of earth and cement faced with brick were 40 feet high, 62 feet broad at the base, and 32 feet across the top. A deep moat, water-filled in most places, extended all around the city. In general outline Peiping resembled a square set beside a rectangle, the square being the Tartar City, the rectangle the Chinese City. The Tartar City was roughly four miles along each side, while the Chinese City was five miles long and two wide. Towering gates in the outer walls and in the interior wall between the two cities opened into broad and straight thoroughfares. Sharp contrast to these main avenues was offered by the many patternless, twisting side streets and alleys which led off them. Most of Peiping's residents lived in family or communal compounds which lined narrow streets.

Centered in the Tartar City to the east of an extensive system of artificial lakes was the Imperial City. Once the home of court officials and China's leading scholars, the Imperial City com-

pletely surrounded the former palace area of the Manchus-the Forbidden City. Within high palace walls were dozens of buildings and courtvards which offered impressive testimony to the richness of a bygone era. The walls of the Imperial City had been razed to make way for roads but its confines were still clearly discernible. In the southeast part of the Tartar City was the walled Legation Quarter, the home and commercial center for a sizeable foreign community. Scattered throughout Peiping were many colorful temples and buildings of the Imperial age which helped make the city an irresistible goal for tourists in peacetime.

Some 475 miles southeast of Peiping was the port of Tsingtao, the smallest of the three North China cities which had populations of over a million. Situated on Kiaochow Bay at the tip of a stout finger of land jutting out from the south shore of Shantung Peninsula. Tsingtao had the best harbor north of Shanghai. Foreign warships, including elements of the U.S. Asiatic Fleet, used its port facilities frequently in prewar years, and American naval officers were impressed with its suitability as a forward area base. Tsingtao was built up around several harbors with most of the large scale commercial activity centered on the mile-square Great Harbor in the northern part of the city where deep draft vessels could dock. Extensive rail yards and an industrial area dominated by textile mills were close to Great Harbor's wharves. Ringing the wide semicircle of shoreline of the Outer Harbor to the south were most of the city's public buildings.

As befitted its origin as a German leasehold, Tsingtao was laid out in orderly fashion with many Teutonic touches. Indeed, to some observers it "looked like a fragment of the Friesland or Westphalia rather than a Chinese port city." Its streets were wide and paved, and its buildings, most of them two- and three-stories high, were modern and Western in appearance. From an incoming ship or plane, the most striking aspect of the city was the almost universal color scheme of red tile roofs and white buildings.

Tsingtao was built on the foothill reaches of an isolated cluster of mountains standing to the east of the city. To the north, well drained flatland provided ample room for airfield construction. The Japanese had established two military airdromes in the area and, in addition, had expanded the facilities of the existing commercial airfield. This field near Tsangkou village about seven miles from the outskirts of the city was perhaps the best in North China. It had two main concrete runways with extensive paved taxiways and aprons and repair shops, storage sheds, and barracks adequate to handle a large volume of air traffic. The terrain in the vicinity provided almost unlimited opportunity for expansion.

No other coastal city in Shantung or Hopeh could rival Tsingtao's natural advantages as a port, but Chefoo, which had the best protected anchorage on Shantung Peninsula's north shore, had comparable strategic significance in the Chinese civil war. Chefoo was 150 miles due south of Dairen and its possession gave the holder easy access to Manchuria across the mouth of the Gulf of Chihli or the capability of choking off such communication. The city had a war-swollen population of about 200,000 whose main concern was the agricultural life in the surrounding country-side. Chefoo had no rail connection with the interior and only a way-station airfield, but the rural roads leading into it were adequate to service a guerrilla army in all months but the rainy season.

The railroad network that traced its way across the North China plain was of paramount importance in determining the course of events in North China. The key line was the Peiping-Mukden Railroad; connecting and subsidiary lines reached south into Central China and north into Siberia from the terminal cities. At Tientsin the Peiping-Mukden connected with a railroad which led to Tsinan, Shantung's capital, and thence eventually to Nanking and Shanghai. Tsinan was linked directly to Tsingtao and the sea by rail.

The prize section of the Peiping-Mukden Railroad ran between Tangku and a small coastal town 150 miles to the north, Chinwangtao. The Kailin Mining Administration (KMA), British-controlled company, had developed Chinwangtao as a shipping point for its coal mines near Tangshan. Coal was the basic fuel for many public utilities and factories throughout China and the output of the KMA mines figured strongly in any plans for economic recovery. Like the KMA, the Nationalist Government was attracted to Chinwangtao by the fact that its wharves and

³ 1stLt Alan T. Shilin, "Occupation at Tsing Tao," Marine Corps Gazette, v. 29, no. 1 (Jan-45), p. 36.

anchorages were never icebound, and it had rerouted the Peiping-Mukden tracks to go through the town. During a hard winter when the Hai River was frozen over, Chinwangtao served in Tangku's stead as Tientsin's port.

The Nationalists, the Communists, and the Japanese were agreed upon the strategic value—and the vulnerability of the railroads. The Japanese were able to keep in operation only those portions of the rail system that their troops held in strength. Communist guerrillas laid waste unguarded stretches and attacked weak outposts in a ceaseless program of harassment which caused extensive damage to tracks, roadbeds, and rolling stock. The Nationalists moving into North China faced the same problem and planned the same solution as the Japanese. Chiang Kai-shek's forces would be able to use only as much track as they could keep tightly guarded.

Most Japanese troops in North China at the war's end were concentrated in rail junction cities and extended along the tracks between. There were 326,000 regular troops in Hopeh and Shantung and in the provinces immediately inland, Honan and Shansi, all under command of the North China Area Army of Lieutenant General Hiroshi Nemoto. Four armies, the First in Shansi, the Twelfth in Honan, Forty-third in Shantung, and the Mongolian Garrison in Hopeh had charge of area defense. In addition to the Japanese units, there were 140,000 Chinese in the puppet North China Pacification Army and an additional 340,000 village and county local defense troops under Japanese charge.

There was a marked absence of heavy supporting weapons in the Japanese Army organizations, which were composed largely of second-line troops formed from service units turned infantry and filled out with recent conscripts. The North China Pacification Army puppet units were even less well trained and equipped and the poorly armed local defense troops were of little military consequence except as manpower reserves.

In the areas where Marines of IIIAC were scheduled to land, approximately 116,000 Japanese regulars were present. In Peiping and its immediate environs were General Nemoto's area army headquarters troops as well as similar elements of the Mongolian Garrison Army. At Tientsin, Lieutenant General Ginnosuke Uchida, Commanding General of the 118th Division, had charge of 50,000 Japanese who defended the city and guarded the rail lines halfway to Peiping, two thirds the distince to Tsinan, and as far north on the Peiping-Mukden as Chinwangtao. The area commander at Tsingtao, Major General Eiji Nagano, had 15,000 troops, including his own 5th Independent Mixed Brigade.

Communist regular forces in Hopeh and Shantung totaled 170,000 troops with at least that number in addition to partially trained rural militia. Most of the regular units were disposed near the big cities garrisoned by the Japanese, close enough to be troublesome, but far enough out of reach to avoid punitive expeditions. Nationalist strength in the two provinces was negligible, but the influence of Chiang Kai-shek was latent, not absent. Opportunists among local

government officials appointed by the Japanese puppet regime, as well as many puppet troop commanders, saw a more rewarding future in the pay of the Central Government than they did within the austere Communist setup.

The attitude of the puppet soldiers was typical of a traditional and pragmatic approach to warfare in China: "one army is pretty much the same as another." 4 The introduction by the Communists, and to a lesser extent by the Kuomintang, of political indoctrination of the coolie and peasant soldiery brought about a radical change in this feeling. Political propaganda made a potent reinforcement to military power, and its skillful use by the Communists was a significant factor in the course of the civil war. Intelligence officers of III Amphibious Corps, in assessing the difficulties of the task assigned the Marines in North China, concluded that the Communist system:

... permits a policy of expansion and contraction according to need. Their closely-woven network needs neither highways nor railroads owing to Communist independence of the major transportation lines. The process of consolidation in the interim following Japanese capitulation and the arrival of Chungking forces would seem to strengthen their ability to resist the entry of a force to take over from the Japanese. If frustrated in the immediate achievement of their objectives the Communists (unless in the meantime their differences with Chungking are resolved) are prepared to combine political with military warfare for a protracted struggle against any internal or external opponent.5

ADVANCE PARTY 6

While accurate order of battle information on the former enemy forces in North China was available from Japanese sources, details regarding Communist dispositions and intentions were meager. The political situation was unstable, and Chungking was unable to supply reliable intelligence which would give American planners a firm picture of what they might find upon landing. This handicap, however, did not hinder the III Amphibious Corps in compiling a considerable body of geographic information on target areas.

Many officers and senior enlisted men in the IIIAC had served in China in the years of disorder between the world wars. Veterans of the Embassy Guard in Peiping and Tientsin, of the 4th Marines in Shanghai, and of the two expeditionary brigades and numerous ships' detachments landed to protect American lives and property were widely dis-

⁴ Capt Edward Klein, "Situation in North China," *Marine Corps Gazette*, v. 30, no. 4 (Apr46), p. 14.

⁵ IIIAC IntelStudy, p. 3.

⁶ Unless otherwise noted, the material in this section is derived from: CinCPac WarD, Sep45 (OAB, NHD); VIIPhibFor OPlan 1703-45; IIIAC OPlan 26-45; IIIAC WarD, Sep45; IIIAC IntelStudy; Rockey interview, 14-15Apr59; Worton ltr; Worton interview; MajGen William A. Worton ltr to Hd, HistBr, G-3 Div, HQMC, dtd 2Jan58.

The III Corps was fortunate in having a number of Chinese interpreters available to assist it in the initial months ashore in China. These men, some of whom were Chinese students in the U. S. and others Americans with considerable facility with the language, were recruited by the Marine Corps in 1944 when a landing in South China by the V Amphibious Corps was contemplated. LtCol Sherwood F. Moran ltr to Hd, HistBr, G-3 Div, HQMC, dtd 14Jul59 (Plans & Policies—Interpreters File, HistBr, HQMC).

tributed throughout both air and ground elements. Of the eight general officers in the corps' new task organization, seven had served at least one tour in China.⁸ Although the corps commander, General Rockey, had never been assigned China duty, he was fortunate in having a chief of staff, General Worton, who had over 12 years experience in the Orient, most of it spent in North China.

Worton and the Corps G-2, Colonel Charles C. Brown, were both qualified Chinese language interpreters translators. During 1931-1935 the two officers were assigned to the American Embassy at Peiping as language students. Colonel Brown, moreover, had just returned from duty as Assistant Naval Attache in Chungking before he joined the IIIAC staff. The experience of Worton and Brown was of considerable value in processing intelligence data supplied by CinCPac, and in the planning for the landing, movement when ashore, and billeting of troops.

An up-to-date political-military briefing, even one which was scanty on particulars of the situation in Hopeh and Shantung, was needed. On 22 August a representative of General Wedemeyer's theater staff, Brigadier General Haydon L. Boatner, arrived on Guam for conferences with Admiral Nimitz. The Army general had known Worton as a fellow language student in Peiping during the '30s, and he was able to brief the Marine officer on the possible courses of action and the leaders and forces involved in the threatening civil strife. Boatner made a recommendation

to CinCPac that the III Corps send an advance party to China to sound out the situation and smooth the way for the projected landings. There was little question that the logical person to lead this party was General Worton, and following Admiral Nimitz' approval of the proposal, General Rockey made a formal request to that effect to General Wedemeyer. The response was favorable, and a tentative date of arrival in China was set for 20 September, 10 days before the Tientsin operation was to get underway.

General Worton named Colonel Brown as his executive in the advance party and added senior representatives of other corps staff sections. The officers chosen continued to take a prominent part in the intricate planning for the Marine landings, becoming familiar with the problems arising from the amount and type of forces and materiel committed. As a necessary precaution, these plans called for the first men ashore to be assault troops, but on the whole the operation contemplated was noncombat in nature. IIIAC units, standing in for Nationalist troops to arrive later, were to take over garrison duties from the Japanese and get the repatriation process started. Under these circumstances. the basic mission of the corps advance party was to contact Japanese commanders and Chinese officials to arrange barracks and storage facilities in areas where the Americans were to operate.

The actual territory to be occupied by Marine forces expanded considerably as plans evolved. In the initial assignment of objectives to IIIAC by Seventh Fleet, landings at Tsingtao and Tientsin

⁸ General Officer Biographies (SubjFile, HistBr, HQMC).

ASHORE IN NORTH CHINA

(including the Taku-Tangku area) were ordered and the possibility of a landing at Chinwangtao was considered.9 By 7 September the attraction of Chinwangtao's all-weather port status had brought about its addition to northern sector objectives. Peiping was a probable target in Marine plans from their earliest stages despite its lack of formal assignment by higher authorities. Both Generals Rockey and Worton strongly believed that IIIAC would have to occupy the walled city's airfields in order to ensure the arrival of the Nationalist forces which were to relieve the Marines.

Corps planners were well aware of the threat to peace in North China posed by Communist possession of Chefoo. General Rockey wanted to land a regimental combat team of the 6th Division at the strategically located port to take it over from the Japanese. He proposed this move to General Wedemeyer in mid-September through staff representatives of the China Theater who had visited Guam. On the 16th, theater headquarters radioed that Chiang Kai-shek and Wedemeyer had both approved IIIAC operation plans to include landing an RCT at Chefoo; the new objective was published the following day. In the same message Rockey was given a tentative schedule of arrival of Chinese Nationalist Armies (CNA) in Hopeh and Shantung. He was also informed that all questions relative to the corps move into North China would be covered in discussions after the advance party arrived in Shanghai on 20 September.¹⁰

On the recommendation of General Geiger, Colonel Karl S. Day, Commanding Officer of MAG-21 at Guam, was assigned as command pilot for the advance party. As finally constituted, Worton's group included a field officer from each of the general staff sections and the corps surgeon as well as several junior officers and a dozen enlisted men from the corps staff. No representatives of the divisions or the wing were included since corps was prepared to handle all arrangements for reception of troops and supplies. As a parting promise to the IIIAC commander. Worton stated that he would meet Rockey's command ship off Taku Bar on 30 September in a KMA tug; if all signs indicated an unopposed landing the tug would be flying a large American flag from its foremast.

Near midnight on 19 September the advance party took off from Guam in three transports, one primarily a fuel carrier. After a stop at Okinawa, the planes flew on to Shanghai, arriving in midafternoon. Worton commandeered a Japanese truck to move the whole party into the city where they put up at hotels. Few American or Nationalist troops were in Shanghai as yet, and the Marines were on their own for the three days they spent there while arrangements were made for the trip north.

On the day after his arrival General Worton reported to the China Theater representative, Major General Douglas

^o ComSeventh Flt OPlan No. 13-45, dtd 26-Aug45, corrected through Change 10, dtd 18Sep45, p. 14.

¹⁰ ComGenChina msg to CinCPOA AdvHq. dtd 16Sep45, in CinCPac WarD, Sep45, encl (B), p. 4.

L. Weart, for orders, and saw Ambassador Patrick J. Hurley who was on his way back to Washington for a round of conferences. Neither man could give Worton a clear picture of the current situation in North China, since the Nationalists had just begun to take hold in the cities under Japanese control. They did, however, confirm his freedom of action within the broad bounds of the corps mission. The Marine general fully intended to stretch his permissive authority to arrange for the seizure of "areas necessary to facilitate the movement of the troops and supplies in order to support further operations" 11 to include the occupation of Peiping. Even while this discussion was going on, Chungking was approving a revised directive to General Rockey which gave the corps a firmer basis for the Peiping move while still not naming the city as an objective. In the new wording, Rockey could, "for the security of his own forces" and of the major targets assigned to IIIAC, "occupy such intermediate and adjacent areas as he deems necessary." 12

An Army liaison officer and a State Department advisor had been added to the advance party when it took off for Tientsin on 24 September. Colonel Day led his flight up the coast to Shantung Peninsula, across its mountains and on to the mouth of the Hai River, following its course to Changkeichuang Field outside Tientsin. Almost half of the runway was under water, forcing Day to make a very difficult landing and then act as a

landing signal officer to bring in the other planes. This first taste of what had been considered a major airdrome made the possession of Peiping's airfields even more attractive.

The Japanese were waiting for the Marines when they arrived and General Worton was soon set up in temporary headquarters at the Astor House, the city's principal hotel. After a conference with the North China Area Army's chief of staff that evening, which indicated that the Japanese were quite ready to comply with any instructions given them, the IIIAC staff officers turned to on the various tasks falling within their areas of responsibility. Arrangements were made with Chinese Nationalist officers to take over Japanese barracks. warehouses, school buildings, and headquarters within the city. Some houses and buildings owned by members of the German community were also requisitioned by the Chinese for American use. Negotiations through consular representatives were made to occupy public buildings in the former foreign concession areas. As a general rule, property of enemy nationals was taken without ceremony, while leases were executed for holdings which were owned by Allied residents or governments. Most of the property selected in the latter category had also been used by the Japanese military forces or civilian community.

General Worton set aside the French Municipal Building, Tientsin's most imposing structure, as IIIAC headquarters. He also laid claim to the French Arsenal, an extensive barracks and storage compound located on the road to the airfield, for wing headquarters. A reluctance to lease the arsenal on the

¹¹ IIIAC OPlan 26-45, p. 3.

¹² ComGenChina msg to ComSeventhFlt, dtd 25Sep45 in CinCPac WarD, Sep45, encl (B), p. 13.

part of local French officials was swiftly overcome when the general used the Japanese radio to contact Chungking and get pressure brought to bear by the senior French representative in the Chinese capital. The Italian Consulate, close to East Station of the Peiping-Mukden line, was chosen as the 1st Marine Division headquarters.

As soon as the billeting and storage program was well underway at Tientsin, General Worton flew on to Peiping where he arranged to take over many of Nan Yuan Field's facilities and to house most of the Marine units within the confines of the Legation Quarter. His State Department advisor was able to smooth the way within the diplomatic corps when any resistance arose to meeting the considerable space requirements of the proposed Marine garrison. As in Tientsin, the property taken over was mainly that seized by the Chinese from Japanese and Germans, or leased from friendly sources in continuation of usage made of it by the enemy. In both cities there were sizeable barracks once used to house troops protecting diplomatic missions following the Boxer Rebellion; these were naturally set aside for troop use.13

Few private owners were reluctant to have the Marines hold their property, even though the leases negotiated were not very profitable. Marine billeting officers could promise that property would be adequately repaired and maintained, and in many cases improved upon.¹⁴

Japanese cooperation with the advance party was exemplary. Sullenness and foot-dragging tactics, which could well have been expected, were absent.¹⁵ General Worton flew to Tsingtao, Tangshan, and Chinwangtao to confer with local Japanese commanders. Arrangements were made in each place in keeping with the procedures used in Tientsin and Peiping for reception and housing of planned IIIAC garrisons. In Tsingtao the general left Colonel William D. Crawford, an Army officer who was serving in the Corps G-1 Section, to lay the groundwork for the 6th Marine Division arrival. Worton also flew to Weihsien in Shantung, the site of Japanese POW and civilian internment camps, to expedite the release and return to Tientsin of foreign railroad and KMA executives. He was convinced that the economic welfare of a large part of China depended upon the KMA mines getting back into full production.

Shortly after General Worton visited Peiping and indicated by his actions that the Marines intended to move troops there, he received a message that "the people opposed to Chiang Kai-shek" 16 would like to talk to him. A meeting was set up that night at Worton's quarters with the full knowledge of Nationalist authorities. The caller who arrived was General Chou En-lai, the top Commu-

¹³ These barracks included the famous Marine Barracks at Peiping, which had been occupied from 1905 to 1941 by a crack detachment. When the Marines returned to Peiping, "the traditional spit-and-polish main gate sentry post at the entrance to the old American compound was immediately restored, at the instance of old-timers who remembered the days before the war." Col Robert D. Heinl, Jr., ltr to CMC, dtd 31Aug61.

¹⁴ Rockey interview, 9Jul59.

¹⁵ Col William K. Enright interview by HistBr, G-3 Div, HQMC, dtd 10Mar58, p. 2.

¹⁸ Worton interview.

nist representative in wartime truce negotiations between Yenan and Chungking. The substance of Chou's remarks was that Communist forces would fight to prevent the Marines from moving into Peiping. General Worton in reply told the Communist leader that the Marines most certainly would move in, that they would come by rail and road, and just how they intended to do so. Further, the Marine officer pointed out that III Corps was combat experienced and ready, that it would have overwhelming aerial support, and that it was quite capable of driving straight on through any force that the Communists mustered in its path. The stormy hour-long interview ended inconclusively with Chou vowing that he would get the Marines' orders changed; it was a grim warning of the clashes to come.

By the end of the week, the advance party had made all the most urgent arrangements for the reception of the incoming corps. They had deliberately established a pattern of direct handling of all local logistic support problems which was to hold throughout the Marines' stay in North China. There was to be little opportunity for the traditional Chinese "squeeze" that invariably would have marked such operations had they been turned over to middlemen. In this as well as many other respects, the experience of the old China Marines was of incalculable but obvious benefit.

HOPEH LANDINGS 17

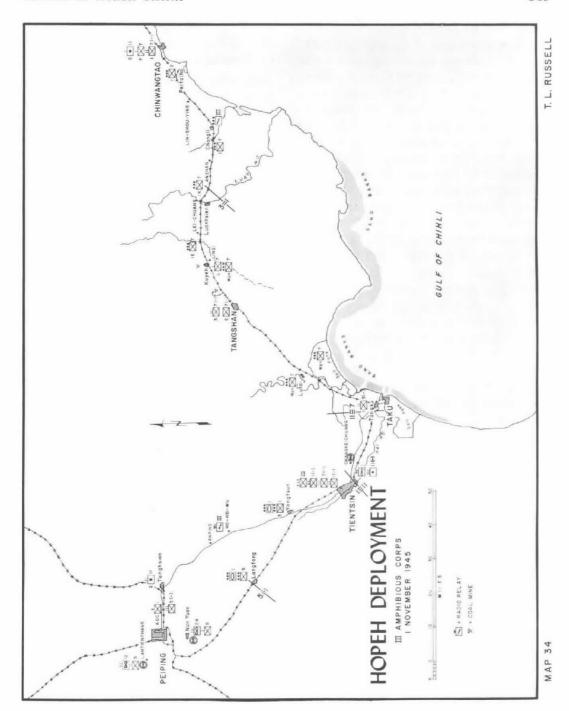
The responsibility for seizing and holding the Tientsin area rested with

Major General DeWitt Peck's 1st Marine Division. (See Map 34.) Although Corps planners recognized that the landing would be primarily a logistical problem, provision had to be made for overcoming resistance. The division designated the 7th Marines, organized as CT-7, as its assault troops. The 2d Battalion followed by 3/7 was to make the initial landing at Tangku and secure the town for use as the IIIAC main port of entry for Hopeh operations. The 1st Battalion of the 7th was detailed to take Chinwangtao in a separate landing.

Scheduled to follow the assault troops ashore at Tangku was the Assistant Division Commander, Brigadier General Louis R. Jones, and his command group plus detachments of the 1st Pioneer Battalion to perform shore party tasks. One battalion of CT-7 would guard the lines of communication between Tangku and Tientsin while the other secured the port area. The regiment was to be prepared to place a garrison in Tangshan on order and assume responsibility for security of the railroad south to Tangku. At the same time, 1/7 at Chinwangtao would take charge of the Peiping-Mukden line north of Tangshan.

1703-45; VIIPhibFor WarD, 15Aug-31Oct45 (OAB, NHD); ComTransRon 17 AR—Tientsin, China, dtd 1Nov45 (OAB, NHD); IIIAC OPlan 26-45; IIIAC WarDs, Sep-Oct45; IIIAC ShoreBrig OPlan No. 1-45, dtd 9Sep45; 1st MarDiv OPlan No. 3-45, dtd 10Sep45; 1st MarDiv WarDs, Sep-Oct45; 1st MAW WarDs, Sep-Oct45; MajGen Keller E. Rockey ltr to Gen Alexander A. Vandegrift, dtd 13Oct45 (Vandegrift Personal Correspondence File, HistBr, HQMC), hereafter Rockey-Vandegrift ltr, 13Oct45.

¹⁷ Unless otherwise noted, the material in this section is derived from: VIIPhibFor OPlan



The 1st Marines Combat Team was assigned the mission of occupying the city of Tientsin and Changkeichuang Field. The 5th Marines Combat Team, moving to the target in a transport division arriving a few days after the main convoy, was slated to secure Peiping and its airfields. Tientsin was the projected base for those units of the 11th Marines and division separate battalions that were not attached to infantry regiments. The greatest part of Corps Troops was also scheduled for garrison duty at Tientsin in support of the 1st Division and 1st Wing.

One corps unit, the 7th Service Regiment, was given far-reaching responsibilities that tended to increase and expand as the occupation wore on. Designated as the functional supply agency for all IIIAC ground and air elements in Hopeh, the regiment's organization was such that it would adapt to rapidly changing conditions of service. Its logistic support companies formed the backbone of the Shore Brigade that corps organized to cope with the formidable problems presented by Tientsin's geographic situation.

The brigade, which was strictly a temporary organization, operated with a tiny headquarters of seven officers and men under Colonel Elmer H. Salzman. Two FMF units attached to IIIAC, the 1st Military Police and 11th Motor Transport Battalions, together with medical and signal detachments from Corps Troops augmented the elements of 7th Service Regiment which were to process all personnel and cargo coming ashore. The first echelon of the Navy advanced base organization, Group Pa-

cific 13 (GroPac-13), which was eventually to operate the port of Tangku, also came under Salzman. As soon as sufficient components of the GroPac arrived in North China, the Shore Brigade would be disbanded. For the first couple of weeks of the operation, however, General Rockey emphasized that the brigade "must have full authority over all unloading activities and must coordinate all movement of troops, equipment and supplies in the landing area." ¹⁸

Much of the concern with the logistic aspects of the Tientsin area operations was generated by the fact that all traffic from ship to shore would have to funnel through the narrow seaward channel of the Hai, across the tide-altered depth of the Taku Bar, and up river to the Tangku piers. Although extensive use of ships' boats for unloading was planned. the strong possibility was recognized that only landing craft as large as LCTs would be practical for the long run from transport to pier. Since the condition of the river channel and the cargo handling facilities at Tangku was uncertain, plans for landing procedures were flexible enough to be adapted rapidly to the situation existing on 30 September.

The responsibility for embarking and moving the forward echelons of units headed for the Tientsin area, and for all follow-up echelons regardless of destination rested with Rear Admiral Ingolf N. Kiland, Commander, Amphibious Group 7. Under him, the commander of

¹⁸ IIIAC SO No. 119-45, dtd 23Sep45, in IIIAC WarD, Sep45, App I, p. 1.

Transport Squadron 17 (Transron-17), Commodore Thomas B. Brittain, was ordered to load, lift, and land the 1st Division and Corps Troops and to act as Senior Officer Present Afloat (SOPA) at the objective. General Peck would move to the target in Commodore Brittain's flagship, while General Rockey sailed with Admiral Barbey in the command ship Catoctin. Barbey intended to take the Catoctin to the Tientsin landing and thereafter to whatever point the progress of the operation demanded.

Corps Troops on Guam began loading supplies and equipment on vessels of their assigned transport division on 11 September. Three APAs and an AKA of the division, plus 15 LSMs for the heaviest vehicles and gear, were needed to move the first echelon; the remaining two transports, a cargo ship, and additional LSMs reported to Okinawa to load out the 7th Service Regiment. On 20 September, the day after the IIIAC advance party took off for China, the corps convoy sailed for Okinawa to rendezvous with ships carrying the 1st Marine Division and Headquarters Squadron of the 1st Marine Aircraft Wing.

Three of the four transport divisions of Commodore Brittain's squadron assigned to lift the 1st Marine Division had returned to Okinawa from Korea and begun loading by 18 September. Bulk cargo of rations and fuel was taken on board off the Hagushi Beaches in the center of the island before the ships moved north to Motobu Peninsula and began loading unit equipment and supplies. Separate dumps were set up for each vessel's load, and ship-to-dump

radio contact was maintained to speed cargo handling. Landing craft were used to move light loads on all tides and heavier gear with high water; the amphibious vehicles of 3d DUKW Company, which were not hampered by shoal water, were in use all around the clock. Much division heavy equipment, particularly that of the engineer and pioneer battalions, was loaded directly into beached LSMs which could move up river without unloading at Tangku. The rail and road bridges between Tangku and Tientsin were none too sturdy, intelligence indicated, and the possibility that they could not be used by bulldozers, tanks, and similar vehicles had to be considered.

All units were loaded for minor combat employment after the movement to North China, but in practice there was a significant difference from wartime combat loading procedures. There was little inclination to leave anything behind on Okinawa that might be useful in China. The very uncertainty of what lay ahead prompted unit commanders to fill all available spaces, cutting down on the hold room needed to work combat cargo properly, and leading in some instances to lack of clear understanding of unloading priorities.19 The hurried acquisition of clothing and materiel to cope with North China's rugged winter continued right up to the time of sailing and further complicated the loading situation. Winter gear, particularly suit-

¹⁹ ComTransDiv 59 (CTU 78.1.12 and 78.1.5) AR—Occupation of Taku, Tangku and Tientsin, China, 30Sep-5Oct45, dtd 11Oct45 (OAB, NHD), p. E-4.

able clothing, was in short supply for some units until late in 1945.20

In the original concept of the operation, the movement of a battalion landing team to Chinwangtao was deferred until after the main body of troops left for Tientsin. On 19 September, however, planning for concurrent movement began and an APA was detailed to load out 1/7. An LSM carrying a shore party detachment of the 1st Pioneer Battalion and a destroyer escort were scheduled to join the Chinwangtao landing force off Taku.²¹ Loading of the landing team was finished by 25 September, the same date that all elements of IIIAC at Okinawa completed embarkation.

Both the corps convoy from Guam and three LSTs from Zamboanga with the ground echelon of 1st MAW headquarters on board joined Transron—17 on the 24th. The flight echelon of wing headquarters had flown in on the 22d to establish a temporary command post on Okinawa. While the Assistant Wing Commander, Brigadier General Byron F. Johnson, stayed with the CP, the wing commander, Major General Claude A. Larkin, planned to board the 1st Marine Division command ship. General

Larkin intended to observe the airfield situation at Tientsin first-hand before calling in planes of his groups. The ground echelons of some wing units were already at sea by 25 September, and most of the squadrons were packed and ready to sail. Flight echelons were prepared to stage through Okinawa and Shanghai as soon as the wing declared North China airfields operational.

On the 26th the III Amphibious Corps, less the 6th Marine Division, left Okinawa bound for the Taku Bar. On board the convoy's ships were nearly 25,000 men, the vanguard of a planned strength of 37,638 scheduled for Hopeh garrisons. Heavy seas and leaden skies attended an otherwise uneventful trip.22 On 30 September, most ships reached their assigned anchorage off the Hai River's mouth slightly behind the time forecast and Admiral Barbey delayed H-Hour, originally 0900, to 1030. Worried by the rough water and delay in the landing as scheduled, General Rockey considered putting off the landing until the next day, but the arrival of General Worton at the Catoctin prompted him to carry through with the original landing plan.23

The corps chief of staff had sent out several encouraging situation reports after he arrived in North China, and he was able to keep his promise and meet Rockey in a KMA tug flying an American flag that signified that all was well ashore. Worton brought with him the

²⁰ The former commanding general of the 1st MAW recalled that "aviation personnel, at least, stood guard until about the 1st of January in khaki when temperatures were below freezing." He credits an inspection trip by Major General James T. Moore, Commanding General, AirFMFPac, with the expediting of delivery of "a great amount of heavy clothing," for use of the division and wing. LtGen Louis E. Woods ltr to CMC, dtd 26Oct61, hereafter Woods ltr, 1961.

²¹ ComTransDiv 50 AR—The Chinwangtao Landing—19 Sep-4Oct45, dtd 4Oct45 (OAB, NHD).

²² General Rockey recalled that en route to China, the convoy encountered a number of floating Japanese mines that were the targets of interested gunners. Rockey comments.

²³ Rockey interview, 14-15Apr59.

mayor of Tientsin who requested that at least a token force of Marines reach the city that day. When he and Worton had started down river very early that morning people were already gathering for a welcoming ceremony; a tumultuous reception was planned. Rockey acceded to the Chinese official's request, which was seconded by Worton, and directed that one battalion of the 7th Marines go straight on through to Tientsin as soon as it landed.

The Navy's river control organization was getting into operation while Gen-Worton was briefing General Rockey. The long run in from the anchorage to Tangku's docks-15 miles minimum—combined with rough water over Taku Bar to rule out the use of ships' landing craft to land troops and supplies. The unloading task was shifted entirely to LSMs, LCIs, such LCTs as could be made available from Korea and Japan, and locally hired Chinese lighters. Control officers in patrol craft were stationed in the rendezvous area off Taku Bar, in the river mouth just over the bar, and at the docks where liaison was maintained with the shore brigade. Loaded craft reported to the rendezvous control, were dispatched to the bar on the approval of the river control at the docks, and assigned to specific docks or beaches by the river mouth control.24

General Jones, the ADC of the 1st Division, with some of his staff, arrived at Tangku via a patrol craft at 1030; the two hours it took him to travel from transport to dock was typical of the time lapse involved in reaching shore. It was 1315 before the initial assault battalion

of the 7th Marines, 2/7, reached land after transferring to LCIs from its APA. The 2d Battalion spread out through the port town to establish security for the incoming troops and supplies. The 3d Battalion, 7th, with the regimental headquarters attached, landed next and immediately boarded a train at the dock railyard for Tientsin. In late afternoon 3/7, which had been greeted by cheering. flag-waving Chinese all the way up the Hai River to Tangku and all along the rail line to Tientsin, stepped off its cars into the thick of an unbelievably noisy and happy crowd of thousands of people.25

The corps advance party had arranged for Japanese trucks to carry the men to their billet, the commandeered race-course buildings on the western outskirts of the city,²⁶ but progress through the packed streets of the former concessions was kept to a snail's pace. The utility-clad Marines with full ammunition belts and mammoth transport packs must have looked little like the Marines of prewar years to the Chinese, but their welcome was as fervid as that for a long-lost friend.

Each man in 3/7 had only one day's ration in his pack when he went ashore,

²⁴ ComTransDiv 59 AR, op. cit.

²⁵ Rockey comments.

²⁶ A Chronological Hist of 3/7, 1st MarDiv Activities in China, 30Sep45-15Apr46, n.d. p. 1. General Worton, who belonged to the Tientsin Race Club, had the unique experience of voting approval of his action in taking over its property. When a sufficient number of members returned from internment camp, a meeting was held and a lease to IIIAC was authorized. Race Club members were accorded the privileges of the Corps Officers' Club which was established at the racecourse. Worton interview.



1ST MARINE DIVISION troops landing at Taku on 30 September 1945. (USN 80-G-417486)



TIENTSIN CITIZENS welcome first Marines to return to city since end of war. (USMC 225072)

since his unit, like all others in the corps, had loaded the remainder of the required five days' rations in organizational vehicles.²⁷ The trucks that should have stayed with the 3d Battalion according to original plans were left in Tangku when the battalion made its unexpected trip to Tientsin. The lack of food was acutely felt, but members of the advance party were soon able to arrange for locally procured rations.²⁸

The mix-up regarding rations was not uncommon during the first three days of the operation while Tangku port facilities were being adapted to handle the flood of heavy military equipment and bulk supplies directed to shore. One of the greatest problems was getting loaded vehicles off landing craft and onto dry land. The mud bank near the pier selected as a vehicle landing would not support the Marine trucks until hundreds of loads of stone ballast and layers of logs had provided a firm ramp. The high gasoline consumption rate of trucks hauling ballast and struggling through mud to shore resulted in unexpected priority requests from Shore Brigade that complicated unloading procedures. By 2 October, LSMs were proceeding upriver Tientsin with the heaviest equipment and unloading ramp-to-ramp into LCMs that ferried the cargo to shore. Later,

a pontoon causeway was towed up to Tientsin and put into use for unloading the LSMs.²⁹

Corps planners had allowed for the near-certainty that there would be vexing logistical problems in making the landing at Tangku. After the assault battalions had established themselves ashore, the Shore Brigade was given the time to get itself set up and in efficient operation before calling in additional forces. More troops and supplies could have been landed on 30 September, but to no particular useful purpose. As it was, more than 5,400 men and 442 tons of equipment (including 115 vehicles) came ashore the first day. The total of unloadings increased rapidly as Tangku's piers, its warehouses and dump areas, and its freight yard maintained the driving pace dictated by the need to clear Transron-17 ships for further tasks.

Shortly after the first troops had reached the docks, a flying boat carrying Admiral Kinkaid and Lieutenant General George E. Stratemeyer, who was commanding the China Theater while General Wedemeyer Washington with Ambassador Hurley, set down near the Catoctin. The two officers immediately were apprised of the favorable situation ashore. In an ensuing conference, the future actions of IIIAC were discussed with Admiral Barbey and General Rockey. A decision made by the Marine commander earlier that day-to proceed immediately with the Chinwangtao landing-was approved; LT 2/7 was underway for its target that evening. The long-planned

²⁷ IIIAC AdminO No. 8-45, dtd 4Sep45.

²⁸ MajGen DeWitt Peck interview by HistBr, G-3 Div, HQMC, dtd 8Jun59, hereafter *Peck interview*. Concerned by the sudden change in IIIAC orders which "had upset the planned schedule of procedure," Generals Peck and Worton had accompanied 3/7 to Tientsin. MajGen DeWitt Peck ltr to ACofS, G-3, HQMC, dtd 3Sep61, hereafter *Peck ltr*.

²⁹ ComTransDiv 59 AR, op. cit.

movement of Marines to Peiping was at last approved officially. In a joint reappraisal of the corps mission, a decision was made to cancel some of the reinforcing naval units assigned to its task organization. Three of six naval construction battalions, a fleet hospital, and some GroPac units were dropped from follow-up echelons of IIIAC. This reduction, though minor in nature, was merely the first whittling down of corps strength; the demobilization rush still to come would pare it to the marrow and eventually force it out of existence.

The sea was too rough for Admiral Kinkaid's seaplane to take off during the first few days of October, and he and General Stratemeyer finally left by land plane from Tientsin on the 3d. By the time of their departure, the operation was progressing smoothly; the reception of the Marines by the Chinese continued to be vocal and enthusiastic. Most of the unloading problems imposed by the lack of adequate facilities at Tangku had been solved. General Peck had landed with his headquarters group and set up the division CP in the ex-Italian Concession of Tientsin. The 1st Marines, charged with the security of the city, had established headquarters at the British Barracks, and sent guard detachments to the French Arsenal and Changkeichuang Field. On 5 October. the 11th Marines took over the arsenal guard when the artillery regiment's CP was opened there. The 7th Marines continued to keep its headquarters and one battalion in Tientsin, but moved from the racecourse to billets in the Japanese School in the ex-Russian Concession on the west side of the Hai River.

The detached 1st Battalion of the 7th Marines, commanded by Lieutenant Colonel John J. Gormley, began landing at Chinwangtao at 1010 on 1 October. The troops went ashore in four waves of landing craft but found no opposition; instead, cheering townsmen met them at the beaches. Gormley took command ashore with the landing of his last wave. At 1140 the battalion's transport moved to dockside and began unloading; its holds were cleared by the evening of the next day.³⁰

The situation in Chinwangtao was tense. Closely investing the town were regular and guerrilla forces of the Communist Eighth Route Army; exchanges of small arms fire were frequent. About 1,600 Japanese and puppet troops were in Chinwangtao and another 2,000 were at Peitaiho, a one-time summer resort 10 miles south down the coast.31 The Japanese regulars were ready to leave for Tangshan as soon as 1/7 took over, expecting to surrender there with the main area command. Gormley, however, disarmed the Japanese, pulled the puppet troops off the perimeter defenses where they were constantly harassed by the Communists and replaced them with Marines,³² and arranged to take the surrender of the garrison. Most of the Japanese troops and civilians were dispatched to Tangshan by rail on 3

³⁰ ComTransDiv 50 AR, op. cit.

³¹ A large Japanese hospital at Peitaiho offered barracks space for a considerable number of Marines and the town was therefore soon secured by 1/7 and later used as a regimental command post and billeting area by the 7th Marines

³² Col John J. Gormley comments on draft MS, dtd 3Aug61.

October, and the formal surrender took place on the 4th. The Communist leaders in the area sent word that they would be happy to cooperate with the Marines, an attitude of friendliness that had a very short life.

The surrender of all the Japanese forces in the Tientsin area, some 50,000 men, was arranged to take place on the morning of 6 October. The Japanese were directed to turn in their arms, equipment, and ammunition and to keep only such supplies as were needed for health and subsistence. Japanese units were to continue their guard duties until relieved by Marines, and those that did surrender were allowed to keep one rifle with five rounds of ammunition for each ten men to safeguard persons and supplies until these could be placed in physical custody of Marine units. The 1st Marine Division was given the responsibility of collecting the Japanese materiel and controlling the rendered troops. The attitude of the Japanese officers and men was so universally cooperative that most of the administrative and logistical arrangements for care of former enemy forces were left in the hands of the Japanese themselves.33 The Japanese civilians in

the area, who were also to be repatriated with their military brethren under the terms of the surrender, followed suit and ran their own community in a disciplined manner which created few problems for the Marines.

The surrender ceremony itself, conducted with considerable formality, took place in the plaza in front of the French Municipal Building, now officially IIIAC Headquarters. General Rockey had assumed command ashore, reporting to China Theater for orders, on 5 October. An honor guard of company strength, the band, and the colors of the 1st Marine Division formed a background to the actual signing. Lieutenant General Ginnosuke Uchida, accompanied by a small representative staff, signed for the Japanese; symbolically, these officers laid down their treasured swords. General Rockey acting in the name of Chiang Kai-shek signed for the Allies. Looking on as official guests were the senior officers of the Marine units in China and representatives of the countries and other armed services who had contributed to the victory. Unofficial American observers lined the windows and roof of the corps headquarters, and the adjoining streets were filled with the citizens of Tientsin. Most appropriately, the Japanese surrender party filed off the plaza to the strains of "The Marine's Hymn."

Chinese Nationalist officers, who were beginning to arrive by air in increasing numbers, were quite interested in taking the prestige-laden surrender of the North China Area Army. General Rockey, who felt that the Tientsin cere-

³³ The former 1st Division Quartermaster noted that the Japanese "furnished us with what appeared to be a complete and honest inventory of all their stores and the location of each. They even had records of all furniture removed from private houses and where it was located. As a matter of fact, they were a sort of secondary supply depot. Many times when we needed items which were not available in regular supply channels we merely consulted the Jap list, called them on the phone, told them what was wanted, and where to deliver it." Col John Kaluf ltr to Head, HistBr, G-3 Div, HQMC, dtd 25Aug61.

mony was a necessary and appropriate tribute to his own men, agreed to support this plan for the surrender at Peiping. The first elements of the 92d CNA to be airlifted to the old capital by American transports arrived on 6 October, and on the following day, a 95-vehicle convoy of the 5th Marines reached the city.

The violent Communist reaction to the Marine move, promised by General Chou En-lai to General Worton, had already made itself evident. Marine reconnaissance parties that went to Peiping in 5 October found a series of roadblocks on the Tientsin-Peiping road that narrowed passage room to jeep width. On the 6th, an engineer group guarded by a rifle platoon of the 1st Marines attempted to remove the roadblocks. They were fired upon by an estimated 40-50 troops at a point 22 miles northwest of Tientsin and withdrew to the city after a short firefight. Three Marines were hit and at least one of the attackers was struck by return fire. The engineers returned to their task the following day escorted by a platoon of tanks, a rifle company of the 1st Marines, and a covering flight of carrier planes.34 The roadblocks were removed without incident, allowing the Marines' vehicles to reach Peiping safely before nightfall.

The 5th Marines transport division had arrived off Taku on the 2d and begun discharging cargo on the 5th and troops on the 6th.³⁵ By this time almost all corps and division troops in the forward echelon, except the unit ship platoons left on board to unload cargo, were ashore. The LSTs of the 1st MAW Headquarters Squadron laid alongside the docks at Tangku on the 7th and began unloading.

When the CP of the wing shifted from Okinawa to Tientsin at midnight on 6 October, following the arrival of the first planes from wing and MAG-24 and -25 at Changkeichuang Field,36 all but one of the major unit headquarters of Expeditionary Troops were ashore and in operation. The convoy carrying the 6th Marine Division was at sea proceeding to its objectives, but the Chinese Communists had already beaten them to one. Rear Admiral Thomas G. W. Settle. commanding a cruiser force which had put into Chefoo harbor, reported that the Japanese had evacuated the city and the Communists had seized it and were ill-disposed to any suggestions that they hand over control to anybody else. Admiral Kinkaid requested General Rockey to proceed to Chefoo with Admiral Barbey and investigate the advisability of landing Marines there in light of the altered situation. Immediately following the surrender ceremony in Tientsin, the two commanders boarded the Catoctin and headed for Chefoo. (See Map 33.)

³⁴ An interesting sidelight to this incident comes from a notebook General Peck kept at the time. He wrote: "7 Oct. Convoy to repair road to Peiping left at 0700. Japs fear yesterday firing on us may have been by Jap troops, so gave Jap officer permission to precede convoy by 1/2 hour in jeep with 2 American officers. (Did not go)." Peck ltr.

³⁵ Com TU 78.1.14 (ComTransDiv 36) AR of (PhibLanOp) in Tientsin-Chinwangtao Area of China, dtd 23Oct45 (OAB, NHD).

 $^{^{\}rm 30}$ MAG-24 $\,$ WarD, Oct45, and MAG-25 WarD, Oct45.

SHANTUNG LANDING 37

The Catoctin dropped anchor in Chefoo city harbor in midmorning of 7 October under the protective guns of Admiral Settle's flagship, the cruiser Louisville. Two days of conferences on ship and ashore took place between the local Communist military and political officials and the senior American officers. Barbey and Rockey saw numerous Communist troops in the port and were told by their leaders that any attempt by the Nationalists to land with or after the Marines would be opposed.38 The implication was clear that a Marine landing at Chefoo would not mean the liberation of a Japanese-held city but rather a partisan act for the Nationalists in the civil war. Under these circumstances, as the corps commander wrote shortly afterwards to the Commandant of the Marine Corps:

Admiral Barbey and I both felt that any landing there would be an interference

in the internal affairs of China; that it would be bitterly resented by the Communists and that there would probably be serious repercussions. Although the opposition would not have been very serious, there was apt to be some fighting, sabotage and guerrilla warfare. Upon our recommendation, the landing was cancelled.³⁹

After he received a dispatch recommendation from General Rockey on 8 October, General Stratemeyer conferred with Chiang Kai-shek and then radioed approval.⁴⁰ The China Theater deputy commander also suggested that the Chefoo landing force be sent ashore at Tsingtao.⁴¹ Word of the change in operation orders was passed to the 6th Marine Division on the 9th when its convoy was two days out of Tsingtao.

The cancellation of the Chefoo operation was not much of a surprise to Major General Lemuel C. Shepherd, Jr., the 6th Division commander. General Rockey had warned him as early as 4 October that the presence of Communist troops might make it inadvisable to land Marines there. The division billeting plan issued the next day made tentative provision for the accommodation of the Chefoo landing force, the 29th Marines, in buildings in Tsingtao.

Tunless otherwise noted, the material in this section is derived from: ComSeventhFlt WarD, Oct45 (OAB, NHD); VIIPhibFor WarDs, Aug-Oct45; ComTransRon 24 (CTG 78.6) AR, Landing of 6th MarDiv at Tsingtao, China, 23Sep-17Oct45, dtd 27Oct45 (OAB, NHD); IIIAC WarD, Oct45; 6th MarDiv OPlan No. 108-45, dtd 18Sep45; 6th MarDiv WarDs, Sep-Oct45; 1st MAW WarD, Oct45; MAG-32 WarD, Oct45; Rockey-Vandegrift ltr, 13Oct45; Gen Lemuel C. Shepherd, Jr. interview by HistBr, G-3 Div, HQMC, dtd 14Jul59, hereafter Shepherd interview.

³⁸ Admiral Barbey recalled that the "Communist commander at Chefoo made it unmistakably clear that any landing of the Marines, with or without Chinese Nationalist troops, would be opposed." VAdm Daniel E. Barbey ltr to ACofS, G-3, HQMC, dtd 8Nov61, hereafter Barbey ltr.

³⁹ Rockey-Vandegrift ltr, 13Oct45. Admiral Barbey made the recommendation not to land the Marines in a dispatch to Admiral Kinkaid; General Rockey was present during the drafting of the dispatch and concurred in its recommendations. Barbey ltr.

⁴⁰ General Rockey recalled that when he saw Chiang Kai-shek in November, the generalissimo was very upset about the elimination of the Chefoo landing and pointed out the proximity of Dairen to the Communist-controlled port. Rockey comments.

⁴¹ CGUSForChinaThtr disp to WDCOS, dtd 8Oct45 (Missionary Incoming Book No. 2, Wedemeyer File, TAGO, KCRC).

Before Chefoo was written off as an objective, the planned Tsingtao ground garrison consisted of the 6th Marine Division, less two of its rifle regiments, with sufficient supporting units to enable General Shepherd to perform his mission of securing the city and Tsangkou Field. Tsangkou, which was projected as the aerial port of entry for North China, was designated the home base of MAG-32 and of Marine Wing Service Squadron 1, which was to operate a processing center for all aviation personnel entering or leaving the area. Operational control of Tsangkou-based squadrons rested with General Larkin as wing commander rather than General Shepherd as area commander.

The 6th Marine Division's mounting out for China was an orderly and uneventful procedure as befitted the veteran status of the troops and naval elements involved. Transport Squadron 24 under Commodore Edwin T. Short assembled at Guam after its transport divisions had helped move occupation forces to Japan. Loading began on 23 September when the IIIAC convoy had cleared the island, and on the 29th the transports carrying the 29th Marines sailed to Saipan to relieve congestion in the loading area. The transron reassembled at sea on 3 October and sailed on past Okinawa for Shantung. On board the ships were 12,834 men of the landing force and 17,038 tons of supplies, including 1,333 vehicles.

Taking advantage of the delay in the Tsingtao operation caused by the shortage of shipping, General Shepherd had sent an advance party led by Colonel William N. Best, the Division Quartermaster, to China with the 1st Marine

Division. Best was directed to proceed to Tsingtao and to "take all possible steps to insure orderly and efficient arrival, discharge, and billeting of the division." ⁴² On 7 October, General Shepherd followed up his advance party and transferred with a small staff to the destroyer escort *Newman* in order to reach Tsingtao a day ahead of Transron 24. The general wanted to check the situation ashore and explore the possibility of cancelling the planned assault phase of the operation and proceeding without delay to general cargo discharge over Tsingtao docks.

A typhoon which struck the Okinawa area on 8 October caught the ships of Transron 24 in its lashing edge. Rough seas slowed the convoy to such an extent that Commodore Short had to delay the landing date 24 hours. Toward the center of the furious storm, waves as high as 40 feet and winds that reached above 100 knots tore at the LSTs carrying the ground echelons of wing units to Tsingtao and Tangku. The turbulence was so great that the main deck of one landing ship split and it had to return to Okinawa for repairs.

The havoc wrought by the typhoon at Okinawa was even greater than it was at sea. Winds with gusts that destroyed measuring instruments swept across Chimu Field where planes and gear of 1st MAW squadrons were parked waiting on clearance for the move to China. The extent of the material damage was hard to believe; every plane in VMSB-244 and VMTB-134 was unflyable when the high winds abated on the 10th. Re-

⁴² CG, 6th MarDiv ltr of instruction to Col William N. Best, dtd 20Sep45, in 6th MarDiv WarD, Sep45, encl (L).

supply stores, personal baggage, and unit equipment were scattered and torn apart. The flight echelons of MAG-32 squadrons, working around the clock, performed a miracle of reconstruction on their battered ships. Searching out needed tools and materiel in dumps and storeships throughout the island and its anchorages, improvising and even improving as they made repairs, the pilots, gunners, and ground crews had their planes airborne within a week.⁴³

Weather is no respecter of person, and the typhoon that struck Okinawa gave General Shepherd, on board the Newman. "his roughest experience at sea." 44 All hands were thankful to see the hills of Tsingtao come up on the horizon on the morning of the 10th, and enjoy the prospect of setting foot on the ground again. Alerted by Colonel Best, the mayor of the city and a delegation of local officials met the general when he landed. Billeting preparations were well in hand, and the cooperation of the Japanese garrison was exemplary. Shepherd decided that there was no need to land assault battalions to secure the wharves prior to the main landing.

Admiral Kinkaid flew in from Shanghai on the 10th, shortly after the Catoctin arrived from Chefoo, and broke his flag on board the command ship. Generals Rockey and Shepherd and Admiral Barbey discussed the China situation with the Seventh Fleet commander, and reviewed the difficulties inherent in their instructions to cooperate with the Central Government


forces while avoiding any collaboration with the Communists. The schedules for arrival of the rear echelon of IIIAC units and for the initiation of repatriation of Japanese soldiers and civilians came under consideration. Since the JCS had stated that it was U.S. policy to assist the Chinese Government in establishing its troops in the liberated areas, particularly Manchuria, as rapidly as possible.45 both the movement of follow-up echelons and the progress of repatriation hinged upon the extent to which American vessels were used to move Nationalist armies. Ships Transron 17 were assigned to transport the 13th CNA from Kowloon to Hulutao and the 8th CNA from Kowloon to Tsingtao: and as soon as Transron-24 cleared its holds, it was to pick up the 52d CNA at Haiphong and take it to Dairen.

Commodore Short brought the 6th Division convoy into Kiaochow Bay on the 11th under a continuous cover of carrier air launched from ships of TF 72 which were keeping station at sea just off the Shantung coast. The standby air and naval gunfire support programmed for both the northern and southern sector landings had not been used, but both objective areas were well accustomed to flights of Navy planes overhead by the time the troops came ashore. The aerial show of force over Tsingtao was but one of a progression that had begun when the Fast Carrier Task Force first sailed into the Yellow Sea in August. Every city and town on the Marine occupation schedule and the countryside for many

⁴³ VMSB-244 WarD, Oct45; Maj Gerald Fink interview by HistBr, G-3 Div, HQMC, dtd 8Mar60.

[&]quot;Shepherd interview.

⁴⁵ JCS msg to CinCPacAdvHq, dtd 19Sep45 in CinCPac WarD, Sep45, encl (B), p. 9. (OAB, NHD).



NAVY CARRIER PLANES in a "show of force" flight over Peking with the Forbidden City in the background. (USN 80-G-417426)



REPATRIATED JAPANESE SOLDIERS salute American flag upon boarding LSTs returning them home to Japan. (USN 80-G-702992)

miles around had been made aware that the American combat aircraft supported the occupation. A good part of the task of 1st MAW squadrons would be to continue the surveillance and show of force flights started by the Navy carrier planes, which were calculated to impress the Japanese and cause the Communists to take heed.

After he had received the latest hydrographic information and arranged a docking schedule that suited the altered 6th Division landing priorities, Commodore Short brought his first transports into Great Harbor and authorized unloading to begin. The first unit over the side was the 6th Reconnaissance Company which landed at 1430 and boarded Japanese trucks provided by the advance party. These men got the initial taste of Tsingtao's welcome to the division, and found it to be fully as loud, enthusiastic, and memorable as that which had greeted the first Marines to enter Tientsin. The reconnaissance outfit threaded its way through the crowded streets and out past the city outskirts to Tsangkou Field where the Japanese guard was relieved.

Other elements of the division disembarked and moved to their billets on schedule, with the 22d Marines, which had been detailed as assault troops in the original scheme of maneuver, leading the way. The 22d moved into Shantung University Compound, a considerable collection of buildings which was also to house part of the 29th Marines and the 6th Medical Battalion. The Japanese girls' high school set aside as the barracks of the 15th Marines was gutted by fire on the night of the 10th. Subsequent investigation showed this to

be an act of arson by the school's caretaker without the sanction or encouragement of Japanese authorities. The Marine artillerymen moved instead into an old set of barracks built by the Germans and into another school. Most of the remainder of the division was billeted in Japanese schools also; the tank battalion occupied Japanese barracks near the tank and vehicle park which was established on open ground near the racecourse. The 6th Marine Division CP opened at the former Japanese Naval Headquarters Building on the shore of the Outer Harbor on the 12th; General Shepherd took command ashore reporting to IIIAC for orders on the 13th. All troops were off their ships by the 16th and the transron sailed the following day.

Admiral Kinkaid had stayed at Tsingtao just long enough to see that the operation was proceeding smoothly and then had flown out. On the 12th, the Catoctin followed suit and upped anchor for Chinwangtao with General Rockey still on board. The IIIAC commander and Admiral Barbey wanted to investigate the situation at the KMA port town, particularly with regard to the potential danger posed by the strong Communist forces in the vicinity. Seemingly, after the decision not to land at Chefoo was announced, the Communist leaders ordered a temporary respite in their harassment of the Marines. A Communist general in civilian clothes even called at corps headquarters in Tientsin to apologize for the attack on the road patrol.46 But the lull was only fleeting

⁴⁶ Rockey-Vandegrift ltr, 13Oct45.

while attempts were made to sound out Marine commanders on their attitudes.

General Shepherd was approached by an emissary of the Communist commander in Shantung on 13 October with a letter that offered to assist the Marines in destroying the Japanese and puppet forces and in policing Tsingtao. It called attention to the fact that the Nationalist Army was going to land at the city under the protection of the Marines in a move that was sure to bring open war in Shantung; despite this, the Communist general hoped that his force and the Marines could still cooperate. General Shepherd carefully prepared a point by point reply and dispatched it by the same emissary on the 16th. The Marine commander pointed out that the mission of his division was a peaceful one and that it could not and would not cooperate in any way to destroy Japanese or Chinese forces. The city of Tsingtao was also peaceful, he noted; and should any disorders arise, "my Division of welltrained combat veterans will be entirely capable of coping with the situation." 47 Shepherd then stated that the movement of Nationalist troops into Tsingtao was a factor beyond his control, but that he could promise that the 6th Division would not take the part of either side in armed conflict. In the face of the Marine general's determination to carry out his orders to cooperate with the National Government and to avoid assistance to Yenan's forces, the Communist commander could make no headway.

If there ever was a time when the Communist Eighth Route Army and the Marines could have coexisted peacefully, it was in early October 1945. This chance, however slim, was soon thrown away with the outbreak of a series of harassing attacks against the 1st Marine Division units guarding the communication routes in Hopeh. In the 6th Marine Division zone, the more usual form of harassment became small arms fire against low-flying reconnaissance aircraft.

The first Marine squadron to establish itself at Tsingtao was VMO-6. On 12 October, its 16 light observation aircraft (OYs) flew into Tsangkou Field from the escort carrier Bougainville which had transported the squadron from Guam. Although the 1st Wing had administrative responsibility for VMO-6, operational control was assigned by corps to the 6th Division; a similar setup involving the 1st Division and VMO-3 applied in the Tientsin area. While the OYs' principal tasks would be liaison and surveillance flights for ground units, their ability to land and take off from makeshift airstrips also ensured their use for retrieving downed airmen.

The flight echelon of MAG-32 arrived at Tsangkou Airfield on 21 October amidst the preparations of the ground crewmen to get set up for extensive aerial operations. General Shepherd was anxious that regular reconnaissance flights over the interior of Shantung be made to report on the activities of the Japanese and of the Communists. He made an oral request to that effect; and on 26 October, the torpedo and scout bombers of the group began flying over Chefoo and Weihaiwei, the mountains of the Shantung Peninsula, and the

^{47 6}th MarDiv WarD, Oct45, encl (B).

ASHORE IN NORTH CHINA

railroad leading into Tsinan, headquarters city for the Japanese Forty-third Army garrison.

The Japanese troops that were in the immediate Tsingtao vicinity, those controlled by the 5th Independent Mixed Brigade, were fortunate since their repatriation was assured. Before the other units of the Forty-third Army, strung out along the rail line and quartered in the provincial capital, could count on heading home, they would have to wait relief by Nationalist units. Most intelligance sources indicated that the relief could well be a bloody one. Communist troop dispositions along the vital railroad promised a battle to CNA forces attempting to reach Tsinan.

Major General Eiji Nagano, the local Japanese commander in Tsingtao, was directed to surrender his troops to General Shepherd on 25 October. Admiral Barbey, General Rockey, and a gathering of distinguished official guests were invited to witness the ceremony; General Shepherd asked Lieutenant General Chen Pao-tsang, Deputy Commander of the Nationalist Eleventh War Area, to sign as Chiang Kai-shek's personal representative. The entire 6th Marine Division, less the 4th Marines still in Japan, was also a witness. On the morning of the 25th, more than 12,000 men marched on to the oval infield of the Tsingtao racecourse and formed in company and battalion mass columns. To their front, on a raised platform erected for the occasion, General Nagano and the Allied commanders signed the surrender documents. The Japanese general and his staff then laid down their swords, a gesture of defeat of tremendous significance to them. Division military police escorted the former enemies from the field to close the proceedings.⁴⁸

CONSOLIDATION PHASE 49

The 6th Marine Division settled into a garrison routine with relative ease. The potential for trouble was strong in view of the impoverished thousands of jobless refugees who jammed the poorer sections of the city and overflowed into a miserable collection of shacks and cave hovels on its outskirts. A rash of thievery and mob action broke out from these slums. Directed against German and Japanese households, it occurred within a week of the Marine landing. The local police seemed powerless to prevent the outrages, but squad-sized patrols of the 22d and 29th Marines soon restored order. While the mob violence abruptly ceased with the advent of Marine street patrols, the threat of its renewal remained. General Shepherd's prompt action in bolstering civil authority had its desired effect, however. It dispelled any idea that may have existed in the minds of the people of Tsingtao, or of the watching Communists, that the 6th Marine Division was just a show force.

The division's rear echelon arrived from Guam on 28 October. On the same date naval units needed to operate Tsingtao's port as an advance fuel and supply base for the Seventh Fleet began

⁴⁸ Cass, 6th MarDiv Hist, pp. 206-219.

⁴⁰ Unless otherwise noted, the material in this section is derived from: ComSeventhFlt WarD, Oct45; VIIPhibFor WarDs, Aug-Oct45; IIIAC WarD, Oct45; 1st MarDiv WarD, Oct45; 6th MarDiv WarD, Oct45; 1st MAW WarD, Oct45; 7th ServRegt WarD, Oct45.

unloading. By the month's end, the ground portion of the city's American garrison was firmly established.

At Tsangkou, aerial activity was greatly increased over that originally planned by the decision to base MAG-25 as well as MAG-32 at the field. The deficiencies of Changkeichuang Field at Tientsin for extensive use by either fighter or transport aircraft persuaded General Larkin to switch the transport group's home station. The group service squadron was diverted to Tsingtao while it was still at sea en route from Bougainville, and the flight echelon began ferrying men and equipment to Tsangkou on the 22d. From the moment the group's two transport squadrons, VMR-152 and -153, arrived in China they were heavily committed to support the III Corps. Regular passenger and cargo runs to Shanghai, to Peiping, and to Tientsin were scheduled. In addition, special missions were flown as the situation required; in mid-October Marine transports were used to evacuate the Allied internees at Weihsien after Communist troops cut the railroad south to Tsingtao.

The two night fighter squadrons of MAG-24, VMF(N)-533 and -541, set up at Nan Yuan Field outside Peiping without incident. The group's ground echelon, which moved to the target in company with that of MAG-32, had been battered by the typhoon off Okinawa but came out of the storm with no crippling damage. MAG-24's first regular flight operations began on 17 October as the ground echelon was unloading at Tangku.

The rest of Peiping's complement of Marine planes, the Corsairs of MAG-12, staged through Tsangkou to Lantienchang Field on 25 October. Since the group's ground elements were still at sea at the end of the month, effective operations of its fighter squadrons, VMF-115, -211, and -218, waited upon their landing. For the most part, however, the 1st Marine Aircraft Wing was ashore and in service by 30 October. On that date, General Larkin, whose failing health would not allow him to remain in China, was detached to return to the States.

The new wing commander, Major General Louis E. Woods, who had led the 2d Wing at Okinawa, arrived at Tientsin on the 30th and assumed command the following day.⁵¹ By this time, his planes had relieved the carrier aircraft of TF 72 of all supporting missions flown for IIIAC. The reconnaissance and surveillance flights requested by ground commanders were now all the responsibility of 1st Wing squadrons. The Marine pilots also inherited the dubious privilege of being fired upon by Communist riflemen and machine gunners who took exception to their presence overhead. No return fire was authorized without permission of higher headquarters, and the sporadic shots went without the repayment that the flyers dearly wished to

⁵⁰ MAG-24 WarD, Oct45.

⁵¹ General Woods, recalling his introduction to Changkeichuang Field, commented that it had good approaches and that any good pilot should be able to land there without too much trouble, but that he would have to use all the runway. The general remembered a sign had been erected reading: "This is a small field, use all of it." LtGen Louis E. Woods interview by HistBr, G-3 Div, HQMC, dtd 22Jun59, hereafter Woods interview.

make.⁵² Instead, minimum altitudes at which scouting flights were made were steadily raised to lessen the risk to plane and crew.

The Communist troops who fired at Marine planes seemed equally attracted by Marine-guarded trains. Regularly throughout October, pot shots were taken at trains on the Peiping-Mukden line as they rattled by, and the Marines returned fire if any targets could be seen. On 18 October, six Communist soldiers were killed in the act of firing on a train running between Langfang and Peiping, but for the most part the shooting on both sides was without visible result. Jeep patrols in the vicinity of Marine positions were also fired upon by concealed riflemen and three men were wounded in such incidents through 30 October.

The Tientsin-Peiping road, site of the first clash in China between Communist troops and Marines, broke out in a fresh rash of roadblocks on 15 October and succeeding nights. This activity soon ended, however, when word was passed to farmers along the route that the next ditch dug across the road would be filled in from the nearest field.53 Patrols of the 5th Marines roamed the road as far south as Ho-Hsi-Wu, the halfway town below which the 1st Marines zone of responsibility began. Along the rail line between the two cities, Langfang was the limiting point and a small detachment of the 5th occupied the station there.

A subordinate command of the 1st Division, Peiping Group, under the ADC, General Jones, was established to control Marine activities in the capital. Only two battalions of the 5th Marines, the 2d and 3d, were part of the Peiping Group. The 1st Battalion was attached to the 11th Marines which had security responsibility for the stretch of road, rail, and river between Tientsin and Tangku. The infantry battalion was assigned to Tangku, guarding the enormous dumps of ammunition and supplies that were building in the area.

Although Tientsin was the supply center for IIIAC units in the northern sector, Tangku was developed as the major storage area to prevent unnecessary transshipment of materiel unloaded at the docks along the river. On 15 October, the Corps Shore Brigade was disbanded and the 7th Service Regiment took over its duties; GroPac-13 and the 1st Pioneer Battalion were placed under its operational control. At Tsingtao, a provisional detachment of 7th Service was activated with the landing of the 6th Division to support Marine activities in the south. The service regiment was officially designated the responsible and accountable supply agency for all organized and attached military and naval units of III Corps in North China on 21 October.

The dispositions of 1st Marine Division troops in the Tientsin area remained throughout October much as they were just after the landing. Most of the division's strength was concentrated in cities and major towns where their presence acted as a strong deterrent to mob action. When raging crowds of Chinese attacked Japanese civilians

⁵² At this time, or shortly thereafter, General Woods issued orders that "planes on reconnaissance would no longer be authorized to carry ammunition." Woods ltr 1961.

⁵³ Peck interview.

in Tientsin on 13 October, riot squads of the 1st Marines waded into the fighting to rescue the Japanese and quickly quelled the disturbances before serious damage was done. Here, as in Tsingtao, the city's unruly element was given a sharp warning that the Marines would act strongly to prevent disorder whenever local authorities failed to do so.

General Peck was in no hurry to expose his men in small and vulnerable guard detachments along the Peiping-Mukden line.54 As a consequence, the Japanese continued to outpost bridges and isolated stretches of track between Chinwangtao and Peiping during October. Disarmament of Japanese troops within the garrison cities occupied by the Marines was effected smoothly with minimum supervision by American forces. The concentration point for the Japanese in the 1st Division zone was their North China Field Warehouse five miles southeast of Tientsin on the Tangku road; the details of feeding, housing, and processing thousands of soldier and civilian repatriates were all handled by Japanese officials acting under the direction of a handful of Marines. The extent of the repatriation problem facing the 6th Division at Tsingtao and the 1st at Tientsin was revealed by North China Area Army officers who estimated that there were 326,375 military and 312,774 civilians in North China who would have to be sent home. The first reduction from this vast total was made on 22 October. when 2,924 civilians and 436 military patients boarded a Japanese ship at Tangku and left for Japan.

The use of Japanese troops to hold communication routes vital to the Nationalist scheme of control in North China was supposedly a temporary expedient. The airlift of the two Nationalist armies that China Theater Headquarters had scheduled to relieve the Marines and assume responsibility for Japanese repatriation was completed on 29 October. The 30,000-man 92d CNA remained in Peiping as the capital's main garrison, while the 94th CNA, with a strength of 26,000 men, set up its headquarters in Tientsin.55 The 43d Division of the 94th was dispatched to Chinwangtao, and single regiments of the army were sent to Tangku and the mines near Tangshan for guard duty. The immediate goal of the Nationalist commanders seemed to be the recruitment and reorganization of 60,000 former puppet troops in the area; there was no visible disposition to relieve the Japanese of their rail security task. These Chinese officers were particularly interested in acquiring the Japanese weapons and equipment that had been turned in to the Marines.

Based on his belief that the Nationalist forces would relieve the Marines, and that no American troops should remain in an area of probable civil war,

⁵⁴ Ibid.

⁵³ General Peck has noted: "On arrival of the 94th CNA, I received orders to cooperate with the Chinese in the defense [of Tientsin]. General Mou Ting Fang bore the titles of CG 94th Army and CG Tientsin Garrison Force. In conference between Mou and myself it was agreed that the Chinese would be responsible for the static defense of the city while the Marines would operate as a mobile reserve. This understanding seemed the best answer to the ticklish problems of command which could arise." Peck ltr.

General Stratemeyer recommended to Washington that the IIIAC begin pulling out of China on 15 November. Admiral Kinkaid agreed with this proposal in an information copy he sent to CinCPac on 27 October. Both American commanders said that their recommendation held true only if there were no change in the mission of the China Theater or of the Marines.56 Although the IIIAC commander was not an adof dressee Stratemeyer's message, routine monitoring of the communication traffic of higher headquarters soon made him aware of its content. Word of the possible 15 November departure date circulated rapidly through corps headquarters, and for a few days there was a noticeable letdown in the pace of planning for winter operations. Since General Rockey felt that no credence should be given to speculation about an early withdrawal, and in fact that such a move was very unlikely, he actively discouraged any tendency on the part of his staff or unit commanders to let things ride.57

Evidence that supported General Rockey's estimate of a long China tour for IIIAC accumulated rapidly during the latter part of October. Soviet footdragging tactics in Manchuria made a farce of the Russian treaty promise to recognize Chungking's "full sovereignty" over the area and to give "moral support and aid in military supplies . . . entirely to the National Government as

the central government of China." 58 The vast store of captured Japanese munitions collected by the Soviet occupation troops found its way into the hands of the Communist forces that poured into Manchuria with the arrival of the Soviet armies. Hulutao, which the Nationalists planned as their principal port of entry to the Manchurian plain, was seized by the Communists. At Dairen, the local Soviet commander refused to let Nationalist troops land, thus closing the sea gate to the Liaotung Peninsula and eastern Manchuria. At Yingkow, another proposed landing site in Manchuria, the Soviet commander turned over the area to Chinese Communists after Admiral Barbey in the Cactoctin arrived to arrange for the landing of Nationalist troops.⁵⁹ In all instances where the Communists held sway, they threatened to fight to prevent the landing of CNA troops.

As soon as it became evident that the proposed landings might encounter resistance, Admiral Kinkaid and General Stratemeyer informed Chiang Kai-shek that American ships could not be used to transport Nationalist forces to any area where opposition was expected. Loading of the 52d CNA for Dairen was suspended on 27 October, and the 13th CNA, which was at sea en route to Hulutao, was diverted to Chinwangtao. This action was in keeping with the principles contained in a Seventh Fleet policy guide which Kinkaid published on 21 October. The guide called attention to the U.S. recognition of the Central Government and its strict

⁵⁶ CGUSForChina Thtr disp to WDCOS in CincPac WarD, Oct45, encl (B), pp. 19-22 (OAB, NHD).

⁵⁷ Rockey interview, 9Jul59; Rockey comments.

⁵⁸ Quoted in U. S. and China, p. 587.

⁵⁹ Barbey ltr.

neutrality in dealing with Communist forces and cautioned:

- (B) All operations shall be carefully planned and executed so as to offer the minimum risk of clashes with Communists or entanglement in possible civil strife in China.
- (C) In landing or supporting Central Government troops, areas are chosen where Communist resistance is unlikely. Should a clash or resistance occur between Communist and Central Government forces, fleet units will not take part. 60

The loss of direct American sealift radically changed Chiang's plans for occupying Manchuria. (See Map 33.) A time-consuming overland advance, probably against Communist opposition, was scheduled to free Hulutao. Hopeh Province was looked upon as a base for operations in Manchuria and the Peiping-Mukden Railroad as the main supply route. The area between Chinwangtao and Shanhaikuan was selected as the assembly and jump-off point.

Since Communist guerrilla forces abounded in the Chinwangtao area, the danger of Marines becoming involved in the fighting was acute. A sample of the trouble that could brew occurred on 30 October, when Communist troops near Peitaiho blew two bridges on the rail

line and sent word to the commander of 1/7 that no armed Americans would be allowed to pass through the area without permission. This bit of bravado was reported to the Nationalist Eleventh War Area commander, and on his orders the 43d Division of the 94th CNA conducted a sweep which drove off the Communists.

The 1st Battalion, 7th Marines, was undoubtedly capable of tangling with these Communists and coming out on top, but it could not do so without contravening its orders not to take offensive action. General Rockey felt that it was "difficult but essential" to comply with the directive not to get involved in the Chinese civil strife and that it accurately reflected majority American opinion at the time. 61 The Commandant of the Marine Corps in discussing the threatening situation facing the Marines, commended General Rockey for his "action at Chefoo and subsequent action at other places [which] has certainly given us every reason to believe that if we do get mixed up [in the fighting] it will have been forced upon us." 62

⁶⁰ ComSeventhFlt msg to SeventhFlt, dtd 21Oct45 (Missionary Incoming Book No. 5, Wedemeyer File, TAGO, KCRC).

⁶¹ Rockey interview, 14-15Apr59.

⁶² Gen Alexander A. Vandegrift ltr to MajGen Keller E. Rockey, dtd 31Oct45. (Vandegrift Personal Correspondence File, HistBr, HQMC).

An Extended Stay

EXPANDED MISSION 1

When General Wedemeyer returned from Washington he quickly confirmed General Rockey's judgment that there would be no early withdrawal of the IIIAC. In a conference held on 7 November, Wedemeyer told the corps commander it was imperative that substantial numbers of Marines remain in North China, and that reductions in strength made necessary by the world-wide demobilization rush of American forces be phased over a period of months. Rockey immediately radioed this information to FMFPac in order to maintain the continuity of resupply shipping and to assist General Geiger's staff in the involved planning necessary to provide replacements for the veterans in IIIAC.

The continued requirement for Marines in North China stemmed from two complementary causes. One was the U.S. commitment to assist the National Government in eliminating all Japanese influence from China, and the other was the overriding determination of Chiang Kai-shek to recover control of Manchuria. As a direct result of the obstructionist tactics of Soviet occupation forces, the Nationalist Army was unable

to move into Manchuria with either the speed or the limited forces that had once been planned. Instead, the first-line troops which had been scheduled to relieve the Marines of repatriation and guard duties were committed to an overland advance through Shanhaikuan.

In his capacity of chief of staff to Generalissimo Chiang, a wartime role that was dropped before the year's end, General Wedemeyer was sharply aware of the low military potential of the Nationalists. He recommended against the move in strength into Manchuria after Communist opposition developed. Instead, the American commander told Chiang that he should first consolidate his political and military hold on North China as a base of operations. Although the Central Government's armies possessed a three to one superiority in manpower over the Communists, and a considerable edge in weapons and equipment as well, Wedemeyer believed that the Nationalist forces would become overextended and increasingly vulnerable if they attempted to occupy and hold Manchuria.

Despite General Wedemeyer's advice, the recovery of Manchuria became the focus of Chungking's military effort. The Japanese-created industrial complex and the rich agricultural resources of the area made its position seem essential to the economic well-being of postwar China. This argument lost much of its force, however, as a result of the action of the Soviet occupation army

^{&#}x27;Unless otherwise noted, the material in this section is derived from: Eyes Alone Radios Folder (Wedemeyer File, TAGO, KCRC); Rockey interviews, 14-15Apr59 and 9Jul59; Worton interview; U. S. Relations with China; Wedemeyer, Reports.

during the fall and winter of 1945. Stripping the best of machinery and equipment from Manchurian factories and power plants under the guise of war reparations, and immobilizing the remainder by this selective robbery, the Soviets effectively converted Manchuria from an economic asset to a liability. Its gutted factory cities added nothing to Nationalist strength when they were taken over, and Communist military action made certain there was no opportunity to rebuild what had been lost.

As the pattern of events in Manchuria began to take shape, the United States anxiously strove to appraise its position in Chinese affairs. General Wedemeyer returned to Chungking from the States with instructions to survey the current situation regarding American forces and future prospects for his country's interests. After visiting Shanghai, Peiping, and Mukden and talking to top American, Chinese, and Soviet commanders, he submitted a detailed report on 20 November. In it he analyzed the relationship of the III Amphibious Corps to the Central Government and its plans, saying:

The Generalissimo is determined to retain in their present areas the Marines in North China. As a matter of fact he desires the Marines to expose long lines of communications in their occupational area. He visualizes utilizing the Marines as a base of maneuver. The Gimo [Generalissimo] would like to concentrate plans based on conducting a campaign against the Chinese Communists instead of repatriating the Japanese. Such a campaign may require several months or years . . . in the interim the Marines are subject to unavoidable incidents which may involve the United States in very serious commitments and difficulties. Careful consideration has been given to the implications

of suggesting that we withdraw all of our American forces including the Marines from China. It is impossible to avoid involvement in political strife or fratricidal warfare under present circumstances, yet I am admonished to do so by my directive. The presence of American troops in the Far East as I view it, is for the expressed purpose of insuring continued peace and accomplishing world order. Under the provisions of the lofty aims of the United Nations Charter, however, I doubt that the American people are prepared to accept the role inherent in world leadership. We can justifiably be accused. by removing our forces at this critical time, of deserting an Ally. It is readily discernible that China is incapable of solving her political and economic problems and also repatriating the millions of enemy troops and civilians within her borders.2

President Truman and the Joint Chiefs asked the theater commander to suggest several alternative lines of actions for consideration by policy makers in Washington. Accordingly, Wedemeyer recommended that either all U.S. forces be removed from China as soon as possible, or that American policies under which they were being employed be clarified to justify their use in a situation of imminent danger. He also suggested that American troops might be withdrawn and that economic aid to the Central Government be stepped up, or, in lieu of this course, that a straightforward policy declaration be made affirming U.S. support of the Central Government until it had solved its internal problems and repatriated the Japanese. In an attempt to discover a solution to the ominous Manchurian situation, the general proposed that a fournation trusteeship (U.S., Great Britain,

² Quoted in Wedemeyer, Reports, p. 452.

U.S.S.R., and China) be established to control the territory until Chiang's government could demonstrate that it was able to take over. He further suggested that planning already underway for the creation of a Military Advisory Group to handle American aid to the Nationalist army be continued, but that consummation be withheld until military and political stabilization was accomplished to U. S. satisfaction.

Following his report directive, General Wedemeyer did not point out what he considered was the only workable solution to the China problem. In later years he wrote:

I could do no more than make my views of the situation clear, while refraining from stating definitely that only one course in China would preserve American interests and those of the free world; namely, unequivocable assistance to our ally, the Chinese Nationalist Government.³

The senior Marine officers most concerned shared Wedemeyer's belief that the directives under which they had to operate were ill-considered and ambiguous in meaning. The American forces in China, particularly the IIIAC, were placed in an untenable position by instructions that made them at once neutral and partisan in China's civil strife. Some officers felt, as did General Rockey. that U.S. Forces were committed to the extent that American public support would permit. Other officers on the scene, whose view was shared by General Worton, felt that more active backing of the Nationalists could be undertaken without undue risk. The split in opinion between the III Corps commander and his chief of staff was indicative of the split existing throughout the directing bodies of the U. S. Government.⁴ Regardless of their personal feelings, however, the Marine generals conscientiously tried to comply with their instructions.

The dominant consideration in determining U. S. policy toward China was a sincere desire for the restoration of peace. Ambassador Hurley had directed a good part of his efforts in Chungking toward ending the civil war and achieving collaboration of both sides in a practical coalition government army. When he left China in late September, Hurley was convinced that he had made substantial progress toward that goal; some agreements on general principles of settlement had reached and the ambassador had engineered the convening of a Political Consultative Conference which would details consider of implementation. Then, on 26 November, Hurley announced his resignation as ambassador, on grounds of his lack of confidence in certain officials within the Department of State.

Immediately following Ambassador Hurley's unexpected resignation, the President asked General of the Army George C. Marshall to become his special representative in China. Marshall who had just stepped down as Army Chief of Staff, a position that he held with distinction throughout World War II, returned to duty at the request of his

³ Ibid., p. 359.

^{&#}x27;In November seven different joint resolutions calling for the withdrawal of the Marines from China were introduced in Congress. 79th Congress, 2d Session, Congressional Record (Washington, 1945), v. 91, pt 8, pp. 11007, 11156.

commander in chief. The stage was set for a renewed effort on the part of the American Government to restore peace in China.

On 15 December, President Truman made a public statement of U.S. policy toward China which was substantially the same as that in his instructions to Marshall. The President believed it essential that a ceasefire be arranged between the Nationalist and Communist armies for the purpose of completing the return of all China to effective governmental control. He stated that a national conference of representatives of major political elements should be arranged to develop an early solution to the civil strife, one which would bring about a unified country and army. At the international level the U.S. would continue to support the Central Government, and within China would concentrate on assisting the Nationalists to disarm and repatriate Japanese forces.

The sense of the President's directive to General Marshall was that the American representative should act as mediator to bring the two sides together. using as his most powerful goad the dispensing or withholding of American economic and military aid. When Marshall arrived in China shortly after the President's statement was released, he immediately began a round of conferences with the Communist emissaries and Nationalist officials in Chungking. General Wedemeyer and Admiral Barbey, who had taken over Seventh Fleet from Admiral Kinkaid on 19 November, briefed Marshall on the American military situation.⁵ All were impressed with

his obvious determination to carry out his directive and see an end to the fighting.

While General Marshall was still in Washington preparing for his China assignment, he helped draft a set of instructions to General Wedemeyer which would cover American support of Nationalist forces. The theater commander was authorized to step up the program for the evacuation of Japanese repatriates, and to arrange for the transportation of CNA units to Manchurian ports uncovered by the Nationalist overland advance. He was informed that "further transportation of Chinese troops to north China, except as north China ports may be necessary for the movement of troops and supplies into Manchuria, will be held in abeyance." 6 Provisional plans for Nationalist troop lifts to North China might be made but would not be put into effect unless General Marshall determined that carrying them out would be consistent with his negotiations.

The temporary halt to the movement of Nationalist soldiers into Hopeh and Shantung emphasized the fact that relief for the Marines was yet to come. In late October the 1st Marine Division had been forced to extend its hold on the Peiping-Mukden line because of the reluctance of Nationalist commanders to outpost the vital railroad in effective strength. A directive from China Theater to General Rockey, which ordered this further exposure of the American troops, declared:

It is a military necessity that at least 100,000 tons of coal reach Shanghai each

⁵ ComSeventhFlt WarDs, Nov-Dec45 (OAB, NHD).

 $^{^{\}circ}$ Quoted in U. S. Relations with China, p. 607.

month. The mines in the Tangshan-Kuyeh area are the only immediately available sources of coal for Shanghai. Action has been initiated to dispatch to Chinwangtao sufficient shipping to move at least 100,000 tons of coal per month to Shanghai. It is understood that the Chinese railway company will endeavor to operate 4 daily coal trains to Chinwangtao by the end of the month provided the III Phib Corps will furnish train guards. It is desired that you take the necessary action to protect the port of Chinwangtao and the rail line and rail traffic to Chinwangtao to the extent necessary to permit the movement to and outloading from Chinwangtao of at least 100,000 tons of coal per month destined for Shanghai.7

In short order, Marine rail and bridge guard detachments, most of them taken from the 7th Marines, were spread out along the length of the Peiping-Mukden line from Tangku to Chinwangtao. In many instances the outpost units were little more than squad size and the duty they drew was lonely and dangerous. Their quarters, their clothing, and even their rations were often not suited, at first, for the North China winter. Those Marines whose spell of China duty consisted of rail, coal, and train guard during the winter of 1945-1946 have a far different story to tell than the fortunate majority who were stationed in the cities.8 The headquarters, support, and

combat units that remained in relative comfort in Tientsin, Peiping, and Tsingtao were a stand-by reserve that was never called upon although always ready.

TSINGTAO STAND-BY 9

China duty for the ground elements of III Corps at Tsingtao often seemed to be divorced from the main current of Marine activities in North China. In contrast to the extended deployment of the 1st Division in Hopeh, the 6th Division had no security responsibility for communication routes in the interior of Shantung. With the exception of the rifle company regularly on guard at Tsangkou Field, no unit of General Shepherd's command held a position exposed to Communist harassing attacks. The Japanese disposition to cooperate in repatriation matters kept the requirement for Marine supervisory and guard personnel low. Once it was well established ashore, the 6th Division met demands that hardly taxed its strength and it could operate at little more than idling speed.

The 6th Marine Division was thus better able than the thinly spread 1st to meet a requirement for reinforcements along the Peiping-Mukden line. On 30 October, the corps ordered General Shepherd to ready a reinforced rifle battalion for transfer to Chinwangtao. The 1st Battalion, 29th Marines, was picked for the task and the division attached to

⁷ Corps SO No. 226-45, dtd 6Dec45, in IIIAC WarD, Dec45.

s The 1st Division commander considered rotating troops in outlying positions with those in Tientsin and Peiping, but found the members of his own staff and the unit commanders "were almost all opposed to the rotation idea. Instead, we worked out a liberal recreation schedule which allowed troops on outlying duties to frequently visit Tientsin and Peiping." Peck ltr.

Ounless otherwise noted, the material in this section is derived from: IIIAC Wards, Nov-Dec45; 6th MarDiv Wards, Nov-Dec45; 1st MAW Wards, Nov-Dec45; MAG-32 Wards, Nov-Dec45; Rockey interview, 14-15Apr59; Shepherd interview; Woods interview.

it Battery E of 2/15, platoons from the tank and motor transport battalions, and detachments of engineers and ordnance men. The new rail guard unit left Tsingtao on 6 November and arrived at the coal port the following day, reporting to the 1st Division for orders. On the 9th, when all its supplies and equipment were unloaded, 1/29 moved to Peitaiho to set up its command post. Operationally attached to the 7th Marines, the battalion from Tsingtao was soon deeply involved in the mettlesome routine of guarding the Chinese railway.

General Shepherd realized that one of his major problems in Tsingtao was keeping his men usefully occupied. So long as the Communists posed no serious threat to the city and the repatriation process ran smoothly, there was a good chance that combat troops might lose efficiency. Idleness, even that of a relative nature, can be a curse to a military organization geared to operate at full capacity. In order to maintain unit standards of discipline, appearance, and performance, Shepherd instituted a sixweek training program on 12 November which laid emphasis on a review of basic military subjects. The division commander also directed that each unit schedule at least ten classroom hours a week of studying academic and vocational subjects, to be held concurrently with the military training schedule.

Among the officers and men in the wing squadrons at Tsangkou Field there was equal emphasis and interest in an educational improvement program. Work schedules were arranged to encourage study, but heavy flight commitments of MAG-25 and MAG-32 ate into the time available for training not di-

rectly connected with operations. By the end of October, Tsangkou had developed into the wing's busiest and most important base in China. Command of the field and its complement rested with General Johnson, the assistant wing commander, who reported to General Woods at Tientsin for orders except where the defense of Tsingtao was concerned. General Rockey had altered the original command setup to give General Shepherd operational control of both ground and air units in a defensive situation.

As a result of the wide separation of major elements of III Corps in North China, Marine transports flew an extensive schedule of personnel and cargo flights connecting Tsingtao, Tientsin, Peiping, and Shanghai. In order to make maximum use of the planes available, MAG-25 operated VMR-152 and -153 as one squadron. 10 The transport pilots and crewmen frequently returned to Pacific island bases, particularly Okinawa, to pick up cargo from the vast supply dumps assembled to support the invasion of Japan. The demand for cold weather gear was constant and pressing, and most of that which found its way to the men manning rail outposts and windswept flight lines arrived at Tsingtao and points north in the transports of Marine Aircraft Group 25.

While most transport flights kept well above the range of Communist small arms, the scout and torpedo bombers of MAG-32 frequently landed with bullet holes in their fuselages. Chance alone prevented some riflemen or machine gunner from bringing down one of the planes; the near misses were frequent.

¹⁰ VMR-152 WarD, Nov45.

The search and reconnaissance missions requested by General Shepherd in October evolved into a daily patrol routine that gave the Marines at Tsingtao an excellent picture of Communist activity in eastern Shantung and kept them informed of the progress of Japanese units moving toward the repatriation port. One search pattern was flown over the mountains of Shantung Peninsula to Chefoo with a return leg that paralleled the northern coast and turned south at Yehhsien to follow the main crosspeninsula road into Tsingtao. (See Map 33.) A second route took the planes up the railroad as far as Changtien before turning south and west through mountain valleys to the road and rail junction at Taian; from Taian pilots followed the tracks through Tsinan and all the way home to Tsangkou. The third route covered by regular aerial patrol ran south to the mountain chain that bordered the coast before turning north through tortuous defiles to Weihsien and the favorite railroad return route.

The importance of the railroads indicated by the attention given them in the MAG-32 patrol schedule was emphasized on 2 November when a semi-weekly rail reconnaissance over the whole length of the Tsingtao-Tsinan-Tientsin rail net was directed. The two-seater bombers returned to Tsangkou Field across the Gulf of Chihli reporting on junk traffic that passed beneath them.

The hazardous nature of winter flying over mountainous terrain was vividly emphasized by an accident that occurred on 8 December. A major portion of each MAG-32 squadron flew to Tientsin that day to take part in an

aerial show of strength on the anniversary of Pearl Harbor. The show went off without a hitch, but on the return flight to Tsingtao the planes ran into one of the season's first snow storms over Shantung Peninsula. Each squadron was proceeding independently, and the planes of VMTB-134 and VMSB-244 climbed above the storm to come in. The scout-bombers of VMSB-343, attempting to go under the tempest, were caught up in its blinding snow swirls. Only six pilots managed to bring their planes home safely; six others crashed into the mountain slopes near Pingtu in the center of the peninsula.11

As soon as it became evident that the VMSB-343 craft were down, intensive efforts were made to locate them. Virtually every plane in MAG-32 and VMO-6 had a turn at the search, but it was three days before Chinese civilians brought word of the location of the crash and pilots confirmed the fact. Communist villagers had rescued the only two survivors, one of whom was injured. The Communists of Shantung Peninsula also held two other Marine airmen at this time, the crew of a photo reconnaissance plane which landed on 11 December on the shore near Penglai. Leaflets were dropped in both wreck areas offering rewards for the return of the living and the dead.

The photo plane at Penglai was part of a flight of three from VMD-254 on Okinawa which had tried to fly around a heavy weather front and reach Tsangkou Field. All three planes were forced down, one by propeller and engine trouble and the other two by empty fuel

¹¹ VMSB-343 WarD, Nov45.

tanks.12 Both crew members of the second plane died in a water landing near Weihaiwei, but the crewmen of the third craft, which went down on the beach near Jungchen, escaped unscratched and were picked up by OYs of VMO-6 on 13 December. On the 15th, the VMD-254 plane crew from the Penglai crash and the uninjured survivor of the mass accident at Pingtu were released by the Communists. Recovery parties of the 6th Division picked up these men, and also drove north on 24 December to accept the remains of the VMSB-343 flyers killed on 8 December. The injured survivor of this crash was returned to Tsingtao on Christmas Day. Though all the negotiations attending the recovery of these Marines, the Communist villagers had been most cooperative, refusing the proffered rewards, and treating well the men they rescued.

By prior arrangement with the Communists, an attempt was made to recover the photo plane down near Jungchen. The 6th Division organized a task force built around Company F of the 29th Marines with appropriate air and ground attachments to handle the job of getting the plane airborne again. Travelling to Jungchen on the 17th on board an LST, the recovery force found the plane could not take off because of soft ground. The aircraft was stripped of usable parts and the carcass burned. The same fate met the wreck of the plane down at Penglai. In both instances, the cooperation of the local villagers was exemplary. For whatever reason, the Communist harassment of the Marines in Shantung faded a bit after the crashes of December. The respite unfortunately proved to be temporary.

The sporadic ground fire that met American air patrols was a severe trial to pilots who had to stand the sniping. General Rockey attempted to establish a set of conditions under which this antiaircraft fire could be returned, and on 6 December he issued combat instructions. The flyers could shoot back if the source was unmistakable, if the fire from the ground was in some volume, if the target was in the open and easily defined, and if innocent people were not endangered. With permission to fire hedged by these qualifications. and the possibility of open warfare always resting on their decision, the Marine pilots remained discreet but frustrated. While in General Wood's opinion the individual pilot should have been given considerably more freedom of action, no Marine in China, regardless of his position, had anything resembling a free hand in conducting operations. The orders from General Rockey were an accurate reflection of the policy directives that reached him from higher headquarters.

Certainly, the directive most difficult to comply with was the admonition to avoid support of the Nationalist armies in the civil war. The very presence of the Marines in North China holding open the major ports of entry, the coal mines, and the railroads was an incalculably strong military asset to the Central Government. And the fact that the U. S. had provided a good part of the arms of the troops scheduled to take

¹² Aircraft Accident Cards of F7F-3Ps Nos. 80381, 80419, and 80423, dtd 11Dec45 (Unit HistReptFile, HistBr, HQMC).

over North China and Manchuria made the situation even more explosive. The supply of ammunition and replacement parts for these weapons, even though they were now used to fight the Communists rather than the Japanese, was a charge upon the American government. On at least one occasion, the Marines at Tsingtao wound up providing this ammunition directly to a Nationalist force hotly engaged with the Communists.

The 8th Chinese Nationalist Army began landing at Tsingtao on 14 November, its mission to accept the surrender of the Japanese Forty-third Army at Tsinan. The Nationalist commander moved his troops through the city and encamped between it and Tsangkou while he regrouped for the drive north. The Communist reaction to the landing was immediate and violent. On the night of the 14th, the railroad was effectively knocked out for a distance of 37 miles above Tsangkou by a spread of destructive raids. General Shepherd immediately moved 2/22 reinforced by tanks to the airfield to back up the rifle company already there, withdrawing the battalion as soon as the Nationalists began their advance.

The forward units of the 8th CNA tangled with the Communists soon after clearing Tsangkou's outskirts on 19 November. The prospect of a continuous series of fire fights was most disturbing to the Nationalist commander whose army was quite low on ammunition at the time it debarked from the American transports which carried it to Tsingtao. On 20 November, he made a formal request to General Shepherd for the am-

munition he needed. Shepherd forwarded the request to Rockey, who in a meeting with Wedemeyer at Peiping on the 23d received permission to make the transfer. The III Corps commander sent an order to Shepherd authorizing him to turn over to the 8th CNA one unit of fire ¹³ for the infantry weapons of a Marine division. A hurry-up request to FMFPac asked for immediate replacement of this ammunition.

The majority of Japanese troops to be repatriated through Tsingtao were intended to be released from guard duties by the action of the 8th CNA. Once the Nationalist army had reached Tsinan and disarmed the Japanese there, it was to turn these arms over to puppet troops in the area which had declared for Chiang Kai-shek. The 8th was then to return along the railroad taking over the guard assignment from the Japanese who held it. This plan failed of accomplishment in many respects, but principally because the Nationalist unit, with a strength of less than 30,000 men, just could not handle the job assigned it. At the end of a month of fighting, the 8th CNA had reached a point just below Weihsien and could go no farther. Nationalist authorities changed its mission to one of rail security and pinned their hopes for relief of Tsinan on armies approaching overland from central China. The former puppet troops at Tsinan dug in for a protracted defense of the city,

¹³ The unit of fire was a measure of ammunition supply. It represented a specific number of rounds of ammunition per weapon which varied with its type and caliber. The IIIAC took three units of fire to China to cover the possible requirements for ammunition of its ground components.

while the Japanese Forty-third Army set its own schedule for troop movement to Tsingtao.

The actual mechanics of repatriation Tsingtao were deceptively simple. They represented, however, a wealth of preliminary work at the theater level, principally logistical arrangements,14 and the ironing out of details at the port of embarkation among Nationalist representatives, Japanese military and civilian leaders, and operations and civil affairs officers of the 6th Marine Division. When the routine of repatriation was settled, only one company of the 29th Marines plus a relatively few liaison officers and interpreters from division headquarters were needed to supervise and control the program.

Basically, the repatriation system at Tsingtao worked in this way. All Japanese civilians and those military units which had not surrendered to the Marines came under control of Nationalist authorities. When the Nationalist 11th War Area representative released the military from guard duties or certified the civilians for return they assembled at a coke factory just north of Tsangkou which was designated as the processing and staging center. Within the center the Japanese handled all the administrative work necessary to up embarkation rosters within set priorities established by the Marines. The housekeeping details of the various billeting areas were also managed by the Japanese. Security details at the coke factory, along the train route to Great Harbor, and at the docks were

shared by the Nationalist police and the Marines. In like manner, the inspection of repatriates' baggage for contraband was a joint procedure; the Japanese were allowed to carry away little more than a handbag full of personal effects, a small amount of cash, and a five days' supply of food for the voyage.

Initially, 15 American LSTs were assigned to shuttle between Tsingtao and Japan carrying military repatriates. while the civilians had to wait on Japanese merchant vessels to carry them home. Seventh Fleet, in an effort to speed up the repatriation process, first authorized the use of LSTs by male civilians and later opened their decks and holds to family groups also. Regular repatriation runs from Tsingtao began on 19 November when three landing ships sailed with 2,873 naval base troops and nine civilians on board. Similar shipments of approximately 3,000 men were made on the 21st and 23d. On board each LST, in addition to the repatriates, were six Marine guards and a Japanese interpreter. The first substantial shipment of civilians departed on 5 December when 4,152 left on a Japanese vessel which had brought in 1,961 Chinese from Japan. On ships carrying civilian repatriates, Japanese guards and medical personnel were added to the operating complement.

By the year's end, 33,500 Japanese military and civilians had cleared Tsingtao. The figure could have been much larger but Nationalist reluctance to release rail guards or vital civilian technicians kept the total down. Communist destruction of the tracks, bridges, and roadbed slowed the movement of Japanese from Tsinan, and the

¹⁴ Wedemeyer, Reports, pp. 351-352.

43d Army advance units which alternately marched and rode down the railroad had to fight off harassing attacks. There were still 125,000 Japanese scheduled to move home through Tsingtao on 31 December, and most of these people had not as yet begun to move toward the port city.

The main interest of the Nationalist military authorities in the Japanese forces was their weapons, equipment, ammunition. The considerable stores of munitions that III Corps units had collected in disarming the Japanese were a prize that the Nationalists wanted badly. During October November, the Marine division commanders had a seldom-exercised authority to make emergency issues from these stocks to Nationalist units. The American feeling was that control of surrendered the military supplies should pass to the Central Government only when full responsibility for the Japanese and their repatriation was assumed. On 13 December, in a move calculated to prod Nationalist authorities, corps withdrew even the limited authorization that had existed to turn over Japanese weapons and ammunition.

In keeping with this decision, General Shepherd turned down a request made by the 8th CNA that it be given the materiel taken from the 5th Independent Mixed Brigade. The Marine general in reply pointed out that these surrendered Japanese troops were the particular responsibility of the 6th Division. This fact was evident in the voluntary tribute that the 5th Brigade commander, General Nagano, paid General Shepherd in presenting the Marine

with a priceless Samurai sword "on behalf of all Japanese soldiers under my command who are moved by your open and honorable conduct toward them." The Japanese officer continued:

Exemplary conduct and actions on the part of your soldiers inspired our minds with respect and wonder. Personally I like plain speaking. Indeed, it may sound strange for us Japanese soldiers to speak of American soldiers in this strain, but let the fact speak for itself. I feel it is my pleasant duty to report to you that every Japanese in Tsingtao City feels grateful to you for your fair and square dealings. This is the last thing that we expected of your Marines of the Okinawa Battle fame. 15

The occasion for this presentation was General Shepherd's departure from China; at the same time an heirloom suit of Samurai armor was given him in behalf of the Japanese civilian repatriates who praised his Marines for their impartiality and "strict maintenance of military discipline." 16 On 24 December, General Shepherd, who was returning to the States to organize the Troop Training Command, Amphibious Atlantic Fleet, relinquished Forces. command of the division which he had organized and led throughout the Okinawa fighting. In a formal ceremony before the division staff and the regimental and battalion commanders and executive officers. Shepherd turned over his command to Major General Archie F. Howard, who had been Inspector General, FMFPac.

¹⁵ MajGen Eiji Nagano, IJA, ltr to MajGen Lemuel C. Shepherd, Jr., dtd 15Dec45 filed with Shepherd interview.

¹⁶ Ibid.

General Howard's assumption of command coincided with the arrival at Tsingtao of a merchant ship loaded with 9,500 tons of coal. Had the vessel come a few days later, only the Marines would have had fuel for heat and light since the stockpile for public purposes was exhausted. In peacetime, coal mines in the Poshan region of Shantung had supplied Tsingtao, but Communist activity had shut off this source. The city had to limp along on a dole reluctantly taken from the supplies intended for Shanghai.

Despite the fact that Tsingtao received only the fuel necessary to power essential public utilities, enough coal somehow found its way into private hands to keep a thriving souvenir industry heated during the winter of 1945-1946. The souvenir shops, like the inevitable honky-tonk district that sprang up almost in the footsteps of the first Marines to land, were attracted by the American dollar. The free-spending habits of the Marines, and of the sailors of Seventh Fleet who often came ashore with several months pay in their pockets, gave Tsingtao a superficial aspect of prosperity that extended only as far as the customary haunts of American servicemen.

Inflation of the local puppet currency was an ill common to all North China when the III Corps arrived. Since the Marines were not an occupying force in the sense that the Allies were in Japan, the steadying influence of a controlled economy in such unsettled conditions was absent. The Nationalists were not strong enough to impose their economic will, and the almost daily upward spiral of the exchange rate pre-

cluded payment of Americans in anything but American money. Even the many Chinese employees of the Marines had their wages set in terms of American money with payment at the going rate of exchange.

The fact that most Marine enlisted men could have afforded a personal servant in China, and in fact did share the services of one with his fellows in a ratio set by his commanders, was an attractive feature of China duty. In the city garrisons, each platoon had several houseboys who made up beds, shined shoes, cleaned the quarters, ran errands. and generally made themselves useful. Naturally, the fact that someone else was doing many of the necessary but irksome jobs which fall to the lot of lower ranks in any military organization was universally appreciated by the men who held those ranks.

While only a small portion of the Marines in North China were steadily engaged by occupation tasks, the presence of the remainder as a necessary reserve lent emphasis to the actions of the pilots, the rail guards, and the repatriation details. Unit commanders were particularly concerned that the off-duty hours of men used to having their time and abilities fully occupied be filled in a manner that would maintain morale and discipline. Since the majority of the veterans in III Corps had been in the Pacific islands for a year or more when the North China landings were made, the chance at liberty in Chinese cities was eagerly taken up. The novelty soon wore off, however, as few pocketbooks could stand the strain of constant spending at inflated prices. To meet the problem. General Rockey took steps to set up an

extensive recreational program which would offer the most service at the least cost to his men.

Rockey invited the Red Cross to extend its service club operations to the III Corps area and sent planes of MAG-25 to Shanghai and Kunming to pick up personnel and equipment. The facilities that these people opened in October in Tsingtao, Peiping, and Tientsin were elaborate and luxurious beyond any experience of Marines overseas. To supplement the Red Cross support, Rockey encouraged the formation of unit clubs, particularly at remote stations, to offer varied and inexpensive recreation.

The breakup of Army commands in southwestern China provided the Marines with a radio network. Three surplus 50-watt transmitters with enough broadcasting equipment to set up radio stations at each of the three major IIIAC bases were obtained. The Armyrun newspaper at Shanghai, a theater edition of The Stars and Stripes, was distributed in North China, but it was overwhelmingly concerned with units and experience of little interest to the Marines. General Rockey felt strongly that the corps should have its own newspaper, and as a result, The North China Marine began weekly publication on 10 November. The paper, which took its title from a predecessor put out by the prewar embassy guard, was printed in Tientsin at a local press and distributed free by rail and air to all IIIAC installations.

The Central Government, through its War Area Service Corps (WASC), provided a wealth of educational and cultural opportunities to the Marines. Hostels run by WASC were the principal quarters for transient servicemen from the fleet and from outlying posts who visited the principal cities garrisoned by the corps. Peiping in particular was a mecca for tourists in uniform who flew in or came by rail from all over North China as part of a systematic effort to grant liberty in the ancient city to those not fortunate enough to be stationed there. By the end of December 1945, consistent command effort, ably seconded by the work of the Red Cross and WASC, brought into being a corps-wide recreational program that significantly eased the tension of waiting inherent in the Marines' situation.

LINE OF COMMUNICATION TROOPS 18

In the northern sector of III Corps responsibility, the processing machinery at the focal point of repatriation ran as smoothly as it did in the south. (See Map 34.) Essentially the process was the same at the Tientsin-Tangku port of embarkation as it was at Tsingtao. The 1st Marine Division had full charge of the program, and the 1st Marines supplied the necessary guards, including 39 six-man details to ride the LSTs carry-

¹⁷ General Rockey was very complimentary to the Red Cross for its services to IIIAC, citing in particular its club in Peiping, which had luxurious quarters in the rented Italian Embassy. Rockey comments.

¹⁸ Unless otherwise noted, the material in this section is derived from: IIIAC WarDs, Nov-Dec45; 1st MarDiv WarDs, Nov-Dec45; 1st MAW WarDs, Nov-Dec45; LtCol James D. Hittle, "On the Peiping-Mukden Line," Marine Corps Gazette, v. 31, no. 6 (Jun47); Rockey interviews, 14-15Apr59, 29Apr59, and 9Jul59; Peck interview; Woods interview.

ing military repatriates. The Japanese through their military command and a civilian liaison committee handled most of the administrative and logistical requirements of selecting, feeding, housing, and moving the thousands who arrived at the assembly area near Changkeichuang Field. The Nationalists provided police protection along the line of march to the railroad station at Tientsin and inspectors for the search of baggage at the docks.

Three Japanese merchant ships were available for civilian repatriation during November, and the 1st Division was able to send home 8,651 people during the month. Five times that number left in December as more ships became available and LST transportation was authorized for nonmilitary repatriates.19 The feeling of the Japanese civilians toward the Marines of the 1st Division paralleled remarkably the sentiments expressed to General Shepherd regarding the men of the 6th Division. The spokesman for the civilian repatriates wrote to General Peck commending the attitude of the Marines and pointing out that the first repatriates had "kept requesting that the profound gratitude they felt for the kind and understanding treatment accorded them by your men be given expression." 20

After LSTs became available for military repatriation on 13 November, the 1st Division was able to process and ship out 33,583 men from Tangku by the 30th and an additional 20,450 the following month. The cumulative total for the

northern sailings stood at 112,022 on 31 December.

The major factor controlling repatriation totals was the relief of Japanese troops from rail security duties. In Shantung the Central Government forces assigned to this task were unequal to it; in Hopeh there was very little disposition on the part of the Nationalists to make the relief at all. Of necessity, the 1st Marine Division did the job for Chiang Kai-shek's forces by securing the lines of communication between cities where Marines were stationed. Repeated American policy statements pointing to repatriation assistance as the principal reason for the presence of Marines in China made the relief of the Japanese mandatory after the 1st Division extended its hold on the Peiping-Mukden Railroad.

The Nationalist headquarters which was assigned the job of taking over Manchuria, the Northeast China Command of Lieutenant General Tu Li Ming, did not start its troops in motion up the Shanhaikuan corridor until 17 November. In ten days the advance guard had reached Chinchow at the foot of the Manchurian plain without encountering much Communist opposition. Generalissimo Chiang then ordered the Nationalist force to hold up and not press on for Mukden and Changchun; by not proceeding farther, he intended to emphasize the lack of cooperation of the Soviets. The American decision to provide him with troop lift which would expedite his take-over program caused him to revise his strategy. At this point, the Soviet occupation command became much more amenable to Nationalist requests, but the damage both to Manchuria's industrial

¹⁰ IIIAC G-5 PeriodicRpt No. 2, Nov45, dtd 1Dec45 and No. 3, Dec45, dtd 1Jan46.

²⁰ Mr. H. Imura ltr to MajGen DeWitt Peck, dtd 12Nov45, filed with *Peck interview*.

capacity and to its chances for a peaceful future had already been done.²¹

The movement of Nationalist armies north into Manchuria interfered with the execution of the mission given III Corps to keep coal flowing from the KMA mines near Tangshan and Kuyeh for Shanghai, and, quite naturally, for Peiping and Tientsin, too. Before the advance began, Marine civil affairs officers got word that Northeast China Command intended to take a great deal of rolling stock beyond the Great Wall to support its operations. General Wedemeyer was asked to take steps to prevent this and he, in turn, passed the request on to Chiang Kai-shek. On 30 November, the III Corps was told that only 2 locomotives and 60 cars would be taken permanently. A board was set up with Marine representation to control the allocation of stock on each side of the wall. Before this agreement was made, however, Marine sources estimated that 25 locomotives and 500 coal cars disappeared into Manchuria in the initial stages of the Nationalist advance. In order to prevent this confiscation. Marine guards riding coal trains to Chinwangtao stayed on board during the turn-around period and kept the Nationalists from seizing the engines and cars.22

One result of the severe loss to carrying capacity involved in the appropriation of coal cars for troop transports was a disappointingly low total of coal moved from the KMA mines during November. Only 22,000 tons reached Chinwangtao for transshipment, while

37,000 tons were sent to Tientsin. In December the situation improved tremendously, 94,000 tons were shipped to Chinwangtao and 98,000 to Tientsin. A good part of the increase could be traced to a definite slackening of Communist pressure against the rail line after the first part of the month. In Hopeh, as in Shantung where the same thing was happening, the widely publicized peace efforts of General Marshall were the most probable cause of the temporary lull.

The destruction wrought by Communist raiding parties in the first weeks of November was often enough to halt all traffic on the Peiping-Mukden line for a day or more. Chinese track repair gangs, however, profited from the wealth of experience provided them by these attacks and made continuous improvement on the time necessary to restore service. Damage to rolling stock was handled in the large railroad shops at Tangshan whose Japanese technicians were declared essential by the Nationalists and withheld from repatriation.

The OYs of VMO-3 frequently flew along the line to check for damage, since the railroad signal system was almost non-existent. Often the first news that engineers had of a break in the tracks would be their own sighting of twisted or broken rails. Under the circumstances a ride on a train which traveled the well-patched stretch of tracks between Tangku and Chinwangtao was a memorable experience.

Just before noon on 14 November, Communist troops firing from the protection of a village six miles north of Kuyeh stopped a train carrying the 1st Marine Division commander. General

²¹ Chiang, Soviet Russia, pp. 146-147.

²² IIIAC G-5 PeriodicRpt No. 2, op. cit.

Peck, who was inspecting 7th Marines positions along the railroad, ordered his escort platoon to return fire. Using a radio jeep mounted on a flatcar to contact the nearest Marine garrison at Linsi, he directed that reinforcement be dispatched immediately; at the same time, he radioed General Rockey requesting air support and permission to call down a strike on the village if it should prove necessary.²³ The Communists faded away as soon as Company L from Linsi arrived, set up a mortar, and dropped a few rounds in the area from which the firing had come.²⁴

General Peck returned to Tangshan for the night and on the next day started again for Chinwangtao. Just beyond the point at which he had been fired upon the previous day, Peck found the track torn up for several hundred yards. A track gang which was traveling on the train began making repairs while Marines beat down scattered sniper fire which was covering the break. The area proved to be mined and several of the Chinese repair gang were killed or injured when a mine exploded. The extent of the repairs necessary indicated that no trains could get through for two days,

so General Peck returned to Tangshan and flew up to Chinwangtao.

In the exchange of messages between Generals Rockey and Wedemeyer which resulted from this incident, the IIIAC commander indicated that he was ready to authorize a strafing mission if fire continued from the offending village. The reply from Wedemeyer is interesting since it vividly demonstrates the difficulties attending Marine combat operations in China:

If American lives are endangered by small-arms fire received from village about 600 yards north of Loanshien as indicated in your radio CAC 0368, it is desired that you inform the military leader or responsible authority in that village in writing, that fire from that particular village is endangering American lives and that such firing must be stopped. After insuring that your warning to said military leader or responsible authority has been received and understood, should firing that jeopardizes American lives continue, you are authorized to take appropriate action for their protection. Your warning and action should include necessary measures to insure safety of innocent persons.25

General Peck, on his arrival at Chinwangtao, was authorized to deal directly with General Tu Li Ming, in order to get the Nationalists to take offensive action against the Communists along the railroad. On the 16th, the generals agreed that if the Marines would mount guard on all railroad bridges over 100 meters in length between Tangku and Chinwangtao, the Nationalists, using the troops thus relieved, would conduct an offensive sweep driving away the Communists. Ten days later, after Marine detachments had taken control of the

²⁸ General Woods recalled that he received an order specifing that planes loaded with ammunition only be sent to the scene. He protested that bombs should also be carried, but directed that the planes be made ready. Shortly after this, "the original order was cancelled by telephone and no planes were sent." Woods ltr. General Peck noted, however, in his contemporary notebook, that some planes did eventually fly over at 1500, but that the pilots reported they did not sight any hostile force. Peck ltr.

²⁴ A Chronological Hist of 3/7, 1st MarDiv Activities in China, 30Sep-15Apr46, n.d., p. 3.

²⁵ Quoted in IIIAC WarD, Nov45, pp. 4-5.



ARROW, made of blankets and clothing, directs Corsairs to village from which Chinese Communists fired upon a Marine patrol. (USMC 226788)



COMMUNIST MINE damages roadbed of Tientsin-Chinwangtao railroad. Standing figure at left is 1st Division commander, Major General DeWitt Peck. (USMC 226782)

bridges, Northeast China Command informed the 1st Division that it did not have enough troops available to meet its offensive commitment. Then in early December, as if to clinch the situation, the commanding officer of the 7th Marines was told by the Nationalist 43d Division commander that he had no instructions to relieve the Marines of bridge guard, nor did he have enough men to make the relief if it was ordered.

It is undoubtedly fortunate that the Communist forces harassing the Peiping-Mukden Railroad in Hopeh were unaware of the hedging restrictions on combat use of Marine air in North China. A steady procession of fighter planes was kept aloft over the railroad. seemingly ready at any time to support ground action. Beginning on 1 November, the squadrons of MAG-12 alternated the duty of flying two show-ofstrength flights daily to Chinwangtao and return; in December the Corsair units were also assigned a 25-mile radius daily search of the Peiping area.26 The night fighters of MAG-24 also made a daily flight to Chinwangtao, moving cross country to the coal port from Nan Yuan Field and returning over the railroad.27 The group's two squadrons flew a daily search pattern in the Tientsin area in December with orders to report any unusual incidents to an air-ground liaison jeep.²⁸

On 10 November, a torpedo bomber of MAG-24's Headquarters Squadron was forced down by mechanical failure about

80 miles south of Peiping while on a routine flight to Tientsin. The pilot and five passengers were held by the local Communists, and the plane was camouflaged in an attempt to conceal it from aerial observation. On 15 November, a pilot of VMF(N)-541 however, spotted the aircraft,29 and negotiations were immediately undertaken to have the men returned. Civilian emissaries who contacted the Communists reported that all the Marines were well and being fairly treated. On 17 December, 38 days after the plane had gone down, Communist troops brought the men to a Nationalist outpost near Tientsin and from there they proceeded to 1st Wing headquarters. The reason for the delay in releasing the men was not explained. The Marines reported that the Communists questioned them repeatedly American aid to the Nationalists, a sore point that was obviously being emphasized by Yenan's propagandists.

Not all the incidents involving attacks on Marines could be laid clearly at the door of the Communists. Intelligence officers were often forced to put an "unidentified Chinese" label on the assailants. One such case, involving the murder of one Marine and the severe wounding of another, achieved considerable publicity in the States as the result of an inaccurate report of its circumstances.

On 4 December two Marines of 1/29, hunting near their railroad outpost two miles west of Anshan, were shot without warning by two Chinese civilians who approached them. One Marine escaped by feigning death, although

²⁰ VMF-115 WarD, Nov45; VMF-211 War-Ds, Nov-Dec45; VMF-218 WarD, Nov45.

²⁷ MAG-24 WarD, Nov45.

²⁸ VMF(N)-533 WarD, Dec45.

²⁰ Ibid.

each man was shot again after he had fallen. The survivor watched the Chinese disappear into a nearby village and then made his way back to his post. Near dusk, the executive officer of 1/29 led a small party to the area, set up a 60mm mortar close to the village, and then entered it with an American interpreter. The Marine told the village headman, who acknowledged the entrance of the gunmen, to surrender the murderers within a half hour. If he failed to do so, the officer promised to shell the village. When the time set elapsed without the terms being met, 24 rounds of high explosive and one of white phosphorus were fired toward the village. The impact area was deliberately kept outside the village walls, and there was little property damage and no injury to any of the inhabitants.³⁰ The murderers were never apprehended.

The story of the punitive action taken to force the disclosure of the guilty Chinese was garbled in its transmission to 1st Division headquarters. The report received stated that the mortars fired into the village. This was the initial report that General Rockey received from the division, and which he released in response to a directive from theater headquarters. The wire service reporters already had an incorrect version and were prepared to send it out whether or not it was officially released. One reporter in building his highly speculative narrative wrote that "combat men estimated that the village could have been wiped out if all the 60-mm mortar shells scored direct hits." 31

Building upon the incorrect report of firing into the village and imaginary casualties, some American newspapers blasted the Marines in China. One editorial writer compared the alleged firing on defenseless Chinese villagers to the atrocities committed by the Nazis in Europe and the Japanese in Asia.³² A board of inquiry which General Rockey immediately convened made a detailed investigation of the events at Anshan and recommended that no disciplinary action be taken against the officer involved, a finding which Rockey strongly approved.33 As might be expected, the correct version of what happened never received the currency of the original sensational story.

The wide circulation given the false report of the Anshan incident emphasized the heavy responsibility which lay on the shoulders of the Marines who led the men keeping open the Peiping-Mukden line. Should even a bridge guard commander prove too aggressive and exceed his orders to maintain an essentially defensive attitude, the chain reaction to his rashness might well be all-out guerrilla warfare against Marines throughout North China. On the other hand, the same commander by being too circumspect might encourage Communist incursions. It was largely

³⁰ MajGen Keller E. Rockey ltr to Gen Alexander A. Vandegrift, dtd 29Dec45 (Vandegrift Personal Correspondence File, HistBr, HQMC).

³¹ New York Times, 9Dec45, p. 23.

³² "Semper Fidelis," The Washington Post, 12Dec45, p. 10, filed with Gen Alexander A. Vandegrift ltr to Mr. Eugene Meyer, dtd 13Dec45, published in The Washington Post, 15Dec45, p. 16 (Vandegrift Personal Correspondence File, HistBr, HQMC).

³³ Rockey ltr to Vandegrift, 29Dec45, op. cit.

due to the discretion required, expected, and obtained from the "junior officers and senior NCOs who commanded the track detachments along the Peiping-Mukden that the very delicate...internationally explosive phase of U. S. foreign policy requiring the protection of the Peiping-Mukden railroad from Tientsin to the Manchurian mountains was accomplished successfully." ³⁴

The KMA mines and the tracks from Tangshan to Chinwangtao were the focus of Communist harassment. Marine defensive arrangements in this area were kept fluid and changed as the situation required. The regimental headquarters of the 7th Marines moved to Peitaiho in November in order to facilitate control. Three of the four battalions assigned to the 7th's command at this time held the key area, while 3/7 secured the long stretch of track between Tangshan and Tangku. Even though many men were necessarily tied down at fixed posts, bridges and railroad stations, strong mobile reserves were maintained in each battalion sector of responsibility for emergency call.

Common sense on the part of the men concerned and the requirements of their mission helped develop a workable operating procedure for the track guard. A brief consideration of the defensive organization of the 30 miles of track assigned to the center battalion, 2/7, can serve as an example of the general deployment at the turn of the year. (See Map 34.)

The 2d Battalion's sector reached from the walled city of Changli to the

bridge across the Luan River at Luanhsien. Seven bridge guard detachments and four station details were mounted. each with a strength based upon the importance of the installation, the capacity of the quarters at hand, the proximity of adjacent detachments, and peravailable. The detachments ranged in size from 1 officer and 18 enlisted men, who held a small bridge only a half mile from the track command post, to a skeleton company of 4 officers and 85-100 men who guarded the bridge over the Luan River. The destruction of this half-mile-long bridge would have effectively cut the railroad to Manchuria for a lengthy period. To supplement individual weapons, the Marine guard at Luanhsien was equipped with two 81mm and two 60mm mortars plus four light and four heavy machine guns.

This concentration of supporting weapons was characteristic of the track outposts where firepower was called upon to make up for manpower shortages. As demobilization had its effect in early 1946, the battalion for a time had to concentrate its training on providing operators to replace fully qualified weapons men on these crew-served pieces. At least one mortar was made a part of detachment armament for night illumination and support. Frequently, unit commanders, who had orders not to "interfere in any engagement or conflict between Communists, Puppets, Nationalists, or any other troops, except as necessary to protect yourself, your own troops, and the installations with which you are charged," 35 shot up flare shells

³⁴ Hittle, "On the Peiping-Mukden Line," op. cit., p. 20.

³⁵ 1st MarDiv OPlan No. 5-45, dtd 22Oct45 in 1st MarDiv WarD, Oct45.

when close-lying CNA outposts were attacked. The incidental protection and assistance provided the Nationalists by this natural Marine precaution was undoubtedly interpreted as active support by the Communists.

When the men of the 7th Marines first moved out on bridge guard, they took over existing Japanese troop quarters. Few of these buildings, which were often peasant huts in poor repair, were acceptable billets. As fast as they could be shipped from Okinawa, quonset huts were set out along the railroad to provide suitable accommodations that could be adequately winterized.³⁶ Although each detachment had a considerable store of rations at its post in case it was cut off, daily hot meals were distributed by track galleys. In 2/7's sector, six of these galley cars were used to service the outposts. All other supplies reaching the men, including mail and special services kits of recreational and educational gear, came by rail also.

Both wire and radio contact with sector headquarters was maintained by each detachment, but the Communist proclivity for cutting the phone lines placed primary reliance on radio. Frequent inspection trips by battalion and company commanders were an established part of the routine of rail guard to ensure that standards of discipline and performance remained high. Marines on outpost were rotated frequently to compensate for the monotony and constant strain of

watchfulness of the duties they performed. Regular liberty parties were flown to Peiping from Tangshan with priority of place going to men who had stood the lonely vigil at the bridges of the Peiping-Mukden Railroad. Throughout a period of frequent disruptive personnel changes brought about by demobilization, the morale of the men charged with rail security was excellent. They had a tangible and important job to do, and they did it well.

DEMOBILIZATION AND REPLACEMENT 37

The Marine Corps demobilization program for its reservists was based on a point discharge system developed by the Army for its non-regular veterans. Those few reservists who were over the upper draft age limit of 36 were also eligible for release regardless of the points they had accumulated.

Marine regulars who had completed their terms of enlistment and those who had served two years or more overseas were also scheduled for return home for discharge or reassignment. Naval personnel serving with the Marines were eligible for discharge under a different schedule of point accumulation which generally paralleled the Army-Marine system. The actual point total for discharge was determined by the service concerned, and most men in the States were separated as

³⁶ General Woods recalled that many of these quonset huts were Navy ones being sent to house aviation personnel; he gave orders to turn some over to IIIAC to provide suitable accommodations for Marines on bridge guard. Woods ltr.

³⁷ Unless otherwise noted the material in this section is derived from: 6th MarDiv WarDs, Nov-Dec45; CMC ltr to Hon Francis Case, dtd 11Feb46 in 79th Congress, 2d Session, Congressional Record (Washington, 1946), v. 92, pt 9, p. A653.

soon as their personal score was reached. Similarly men serving overseas were returned home as their point total neared the discharge level and transportation was available.

Although the Marine Corps had a well organized schedule for demobilization before the end of the war, one which was realistic in terms of occupation commitments, the public pressure to have veterans released from service did not allow its efficient execution.38 The point score for discharge dropped rapidly in the final months of 1945 with most 50-point men in the States separated by the end of the year; 48,000 more Marines were discharged by 11 January 1946 than had been originally planned. On that date, the occasion of a report by the Commandant to Congress, Marine Corps strength stood at 301,070. Of this total 45,981 Marines were serving in North China, a figure quite close to the original Marine Corps landing strength of III Corps.

Through December, no significant reduction in the size of IIIAC had been effected although changes were in the offing. High-point Marines in China had to be replaced rather than withdrawn as had once been the plan, 30 and low-point men from the States and from other units of the FMF were sent to North China to release those eligible for separation and rotation. More than 11,000 replacements arrived at Tsingtao and

Tangku in December and early January, enough Marines to enable all the 50-point men to be home and discharged by the end of February.

Within two months' time, the III Amphibious Corps lost one quarter of its veterans, and received in their place an equal number of Marines who were short on service and military experience. In the transportation pipeline from the U. S. were even more young Marines, many of them fresh from boot camp, who were scheduled to replace the men with point scores in the 40s and 30s. The problems which arose in assimilating these new men into units disrupted by the loss of key officers and NCOs were formidable. The most characteristic activity of Marine commands during the spring of 1946 was the implementation of a repeated cycle of basic training which enabled them to maintain a satisfactory level of performance.

In view of the rapidly shrinking size of the Marine Corps overall, a reduction in the strength of Marine forces in North China was inevitable. The change in official views regarding the early withdrawal of the IIIAC from China did not alter the plans for the peacetime strength of the FMF to be reached by the summer of 1946.⁴⁰ Four of the six Marine divisions activated during the war were scheduled for reduction and disbandment. Plans for the first major step in this program to concern III Corps were issued in December to take effect on order.

The 6th Marine Division was to be reduced to brigade strength with one

³⁸ CMC ltr to CNO, dtd 13Oct49, Subj: Demobilization Planning (2515-35 File, NavSec, FRC, Alex).

³⁰ Gen Alexander A. Vandegrift ltr to LtGen Holland M. Smith, dtd 30Nov45 (Vandegrift Personal Correspondence File, HistBr, HQ-MC).

^{**} CominCh disp to CinCPac, dtd 30Sep45 in CinCPac WarD, Sep45, encl (B), p. 7 (OAB, NHD).

infantry regiment, the 4th Marines. At an appropriate time, after necessary reductions and detachments had been made in Japan, a skeleton headquarters group, incorporating the name, the colors, and the traditions of the regiment, would sail for Tsingtao. Once the Chinese base was reached, the regiment would be newly constituted from disbanded infantry units of the division. Supporting elements of the brigade would be activated from units performing similar functions within the division.

The news of the first major reduction of Marine strength in North China emphasized the many such changes pending in 1946. In the coming year, the principal task set IIIAC when it was dispatched to Hopeh and Shantung—the repatriation of the Japanese— was successfully accomplished. A new mission of support of General Marshall's attempt to bring about peace in China made the year chiefly memorable, however, for its wasted effort and endless frustrations.

Abortive Peace Mission

EXECUTIVE HEADQUARTERS 1

When General Marshall arrived in China on 20 December, he immediately began a series of informal conferences with Nationalist and Communist leaders. Both sides appeared anxious to bring an end to the fighting and to have Marshall act as the mediator in their discussions. Consequently, the American was asked to be the presiding member of a three-man committee whose task was the development of a workable truce plan. The Nationalist representative was General Chang Chun; speaking for the Communists was General Chou En-lai.

The Committee of Three, as it soon came to be known, first met on 7 January at the American Ambassador's residence in Chungking. The result of six long meetings spaced over the next three days was an agreement which ordered the cessation of all hostilities by 13 January, an end to destruction and interference with lines of communication, a partial suspension of troop movement,

and the formation of an Executive Headquarters to police the truce.

The agreement was issued on 10 January over the signatures of the two Chinese members of the Committee of Three and was addressed to "all units. regular, militia, irregular and guerilla, of the National Armies of the Republic of China and of Communist-led troops of the Republic of China." 2 In modification of the ban on troop movement, both forces were allowed to make essential administrative and logistical moves of a local nature. The Nationalists, in addition, won agreement for their continued advance within Manchuria to restore Chinese sovereignty, and acknowledgement of their right to continue troop shifts necessary to complete army reorganization in the area south of the Yangtze River.

The Executive Headquarters provided for in the truce agreement was to be established in Peiping with its actions governed by three commissioners, a Nationalist, a Communist, and an American, with the latter the chairman of the organization. General Marshall pointed U.S. Charge d'Affaires Walter S. Robertson as the American commissioner. His opposite numbers were Major General Cheng Kai Ming of the Nationalist Ministry of Operations and General Yeh-Chien-Ying, the Communist Chief of Staff. Three independent

¹ Unless otherwise noted, the material in this section is derived from: HistRec of the ExecHq, PeipingGruHq, Peiping, China, 10-Jan-31Mar46, n.d. (OCMH), hereafter ExecHqHist with the appropriate quarter; SCAP ltr AG 370.05, dtd 17Jan46, Subj: Conf on Repatriation, 15-17Jan46, Tokyo, Japan (Seventh Flt & ComNavWesPac File, FRC, Mech); IIIAC G-5 PeriodicRpts No. 4, Jan46, dtd 1Feb46, No. 5, Feb46, dtd 1Mar46, and No. 6, Mar46, dtd 1Apr46; U. S. Relations with China.

² Quoted in *U. S. Relations with China*, p. 609.

signal systems were authorized to enable the commissioners to keep in constant and secret contact with their superiors. The commissioners had the authority to vote and negotiate among themselves, but all orders issued had to have unanimous agreement. The agency through which these orders would reach the field was the Executive Headquarters Operations Section.

The Committee of Three determined that an American officer should be the Director of the Operations Section and that he should have equal numbers of Nationalist and Communist representatives on his staff, as well as enough Americans to carry out the tripartite concept in negotiations. The U.S. Military Attache at Chungking, Brigadier General Henry A. Byroade, was selected for the post of director. General Byroade's main concern with the immediate problems involved in maintaining the cease-fire. Field teams, each one a miniature Executive Headquarters in organization, were to be dispatched to areas where fighting continued or broke out anew. The teams were expected to supervise the carrying out of the terms of the truce and to fix responsibility for failure to comply with them.

The initial contingent of officers and enlisted men assigned to Executive Headquarters arrived by air at Peiping on 11 January. A steady procession of Army Air Forces transports, shuttling from fields at Shanghai and Chungking, brought in additional personnel and supplies. Priority in the airlift was given to communications equipment. On the 12th and those days immediately succeeding, radio operators repeatedly sent out the cease-fire order. Byroade's sec-

tion set up operations in the buildings of the Peiping Union Medical College on 14 January and immediately made preparations to send its first teams into the field to check reports of cease-fire violations.

Support of the Executive Headquarters made heavy demands upon the aircraft availability of the Army's Air Transport Command at Shanghai. On 15 January, a detachment of transports from MAG-25 was temporarily assigned to Peiping to increase the number of planes available to fly truce teams to trouble spots and keep them supplied on a regular schedule. The Marine planes were also used to drop leaflets incorporating the cease-fire message in areas where fighting continued. Fighters of MAG-12 and -24 flew special reconnaissance missions over Jehol Province in Manchuria to report on Communist troop movement for the Executive Headquarters.3

The fighting subsided in the first weeks after the publication of the truce agreement. The field teams sent out from Peiping were able to localize clashes between the two sides and to get a start on restoration of normal railroad communications. One result of the operations of Executive Headquarters was an immediate step up in the tempo of Japanese repatriation. The former enemy soldiers and civilians isolated by Communist action in the interior of North China were at last able to march and ride out to the embarkation ports. The continued presence of large numbers of Japanese in the disputed area was a

³ 1st MAW WarD, Jan46; MAG-25 WarD, Jan46; VMR-152 WarD, Jan46.

factor which seriously affected the chances for peace, and the truce teams were directed to take an active part in arranging their withdrawal. In coordination with the Central Government and China Theater, Executive Headquarters determined the priority and method of movement of repatriation groups and arranged to feed, house, and transport them.

With the advent of the truce. Generals Marshall and Wedemeyer were able to prod the Central Government into taking over complete responsibility for Japanese repatriation from China. This decision was in keeping with a directive from the Joint Chiefs of Staff which limited future participation in the program by China Theater forces to advisory and liaison duties. All Japanese personnel, supplies, and equipment were to be released to Nationalist control. Word of the impending change was circulated by IIIAC on 3 January, and the 1st and 6th Marine Divisions were directed to work out turnover procedures with officials of the Eleventh War Area. The switch began in Shantung on the 14th and in Hopeh on the 18th. Responsibility for the Japanese themselves was assumed immediately and the transfer of property was completed by 9 February.4

In the absence of Communist obstruction, an important factor influencing repatriation progress was the availability of shipping. In mid-January, a conference of the Pacific commands most concerned with the repatriation problem was held at Tokyo to determine

shipping allocations and scheduling for the overall program. The burden of the transportation task involved in returning the more than 3,000,000 Japanese still overseas had to fall on Japanesemanned ships operated by SCAJAP Control Administration, (Shipping Japan). The requirements of naval demobilization had already made serious inroads in the number of Americanmanned vessels available, and in immediate prospect was the end to the use of American crews. Several hundred Liberty ships and LSTs were to be turned over to SCAJAP and sailed by Japanese seamen to supplement the captured merchant vessels already in use.

The conference decided that China Theater should have the use of 30 percent of this merchant shipping, and that 100 SCAJAP Libertys and 85 LSTs would be made available in February and March for the China run. By utilizing the crew space in the LSTs for passengers, SCAJAP planned to carry 1,200 repatriates in each vessel rather than the 1,000 lifted in similar American-manned ships. The use of such measures, added to the fact that SCA-JAP shipping could not be diverted to transporting Nationalist troops to Manchuria, enabled General Wedemeyer to predict that Japanese repatriation from China would be completed by the end of June.

The scheduling of Korean repatriation, a necessary consideration in those areas where the Japanese had held control, was also taken up at the Tokyo conference. The economic competition of the Koreans overseas, who were mainly laborers and artisans, made them unwelcome to native populations. Most

^{&#}x27;IIIAC WarDs, Jan-Feb46; 1st MarDiv WarD, Jan46; 6th MarDiv WarD, Jan46.

Koreans clamored to return home, and their agitation posed a particularly difficult problem in Japan proper where their number ran into the hundreds of thousands. Priority of shipping space was assigned to the movement of Koreans from Japan, but enough vessels were diverted to Shanghai, Tsingtao, and Tangku to allow 10,000 of the most destitute Koreans in China to leave during late January and early February.

In January, the last month in which any substantial lift by American vessels was available, 57,719 Japanese and 1,838 Koreans left North China. In the following month, 4,000 more Koreans and 43,635 Japanese were repatriated, most of the latter on SCAJAP LSTs. March saw a significant change, however, when the SCAJAP program got into full swing, and 142,235 Japanese repatriates cleared Tsingtao and Tangku. The encouraging progress confirmed General Wedemeyer's estimate for a June end to the entire program.

During most of the period of Nationalist responsibility for repatriation in North China, American participation in the process went beyond the advice and liaison stage contemplated by the JCS. As soon as the Marines turned over security and inspection duties to Chinese forces, a distinct slackening in the standards of treatment of the Japanese was apparent. China Theater headquarters was deeply concerned by a rash of incidents of unchecked mob violence against the repatriates moving to the coast and of the looting of their meager belongings during the processing at ports of embarkation. After an investigation of the circumstances of these outrages, theater headquarters determined that American supervision of Chinese repatriation procedures was necessary. On 15 February, III Corps was directed to extend supervisory assistance to Nationalist repatriation agencies during staging, movement, and loading of the Japanese. The imposition of partial control by the Marines had the desired effect of stemming further disorder in IIIAC sectors of responsibility.⁵

REDUCTION OF FORCES 6

Hard on the heels of the assumption of responsibility for repatriation by the Nationalists came a decision by General Marshall to authorize a 20 percent reduction in strength of all Marine units in China.7 The presidential representative's mission and authority were such that he effectively controlled American forces, although he ordinarily confined his directives to the policy level and did not interfere with operational routine.8 His decision was welcomed by Headquarters Marine Corps, since the task of maintaining a strength level of 45,000 officers and men in IIIAC seriously threatened the planned demobil-

⁵ ExecHqHist, 1May-30Jun46, sec VII, pp. 17-18; IIIAC WarD, Feb46.

⁶ Unless otherwise noted, the material in this section is derived from: Eyes Alone Inactivation Folder (Wedemeyer File, TAGO, KCRC); IIIAC WarDs, Jan-Mar46; IIIAC OPlan No. 1-46, dtd 14Feb46; 1st MarDiv WarDs, Jan-Apr46; 6th MarDiv WarDs, Jan-Mar46; 1st MAW WarDs, Jan-Mar46.

⁷ Marshall disp to CGChina, dtd 22Jan46 (Eyes Alone Personal Radio Folder, Wedemeyer File, TAGO, KCRC).

^{*} Rockey interview, 9Jul59.

ization schedule for the whole Marine Corps.9

The strength cut sanctioned by General Marshall gave the Marine Corps an opportunity to revamp its forces in North China in the planned postwar pattern of FMFPac. On 14 February, IIIAC issued its operation plan for the reduction, directing that its major components reorganize according to new peacetime (G-series) tables of organization. Missions were redefined and provision was made for the redeployment necessary to give effect to the plan. Subordinate units had prepared their own plans by the end of February to fit within the framework of action outlined by corps. March was slated to be the period of greatest activity since shipping to take home 12,000 Marines was due to arrive at Tangku and Tsingtao during the month.

Two of the supporting FMF battalions which landed with III Corps were dropped from the troop list under the reduction plan, with the companies of the 1st Military Police to be disbanded in Tientsin and those of the 11th Motor Transport to be returned to the States. The 1st Separate Engineer Battalion lost one of its three engineer companies but remained in China. Corps Troops was reorganized as a Headquarters and Service Battalion (Provisional) with companies replacing the former signal, medical, and headquarters battalions.

The widespread logistics activities of 7th Service Regiment did not permit

much paring of its personnel strength, but it was directed to reorganize along lines established by the Service Command, FMFPac. Support functions were consolidated in a smaller and less specialized number of service companies. In a move separate from but complimentary to the corps reorganization plan, the regiment's detachment at Tsingtao was replaced on 19 April by the 12th Service Battalion. The battalion, which came north from Okinawa. reported to 7th Service Regiment for operational control for a short while and then became an integral part of the Marine command at the Shantung port. Stock control remained with the service regiment.10

The conversion of the 6th Marine Division to a brigade, anticipated well before the issuance of the corps operation plan, was directed to take effect by 1 April. The reduced regimental headquarters of the 4th Marines which arrived in Tsingtao from Japan on 17 January formed the core of the new unit. A new regimental Headquarters and Service Company was organized and the Weapons Company of the 22d Marines was redesignated the Weapons Company of the 4th. By the same order, 2/29 became 1/4, 2/22 changed to 2/4, and 3/22 was redesignated 3/4. The artillery battalion of the brigade was formed from the 4th Battalion, 15th Marines. The brigade's headquarters battalion was organized from signal, tank, assault signal, medical, and headquarters companies drawn from comparable division units. The service battalion drew its companies from the

⁹ CMC memo to CNO, dtd 10Jan46, Subj: Reduction of Marine Forces in China (HQMC S&C File, FRC, Alex).

^{10 7}th ServRegt WarDs, Apr-May46.

division engineer, pioneer, motor transport, and service battalions. The 32d and 96th Naval Construction Battalions which had been attached to the division now became a part of the brigade organization. On 26 March all remaining units of the 6th Marine Division were disbanded, and on 1 April the 3d Marine Brigade came officially into being.

The changes ordered for the 1st Marine Aircraft Wing were far less sweeping. Flight activities in the Peiping area were consolidated at South Field (Nan Yuan), leaving West Field (Lantienchang) to U.S. Army Air Forces transports supporting Executive Headquarters. The Headquarters and the Service Squadrons of MAG-12 were ordered to the States and with them went VMTB-134 and VMF(N)-541. The fighter squadrons of MAG-12 were transferred to MAG-24. Air unit withearly drawals were completed bv April.11

The reduction in strength of the 1st Marine Division was accomplished primarily by disbanding the third battalions of each of its infantry regiments and one firing battery from each of the four battalions of the 11th Marines. To facilitate its disbandment, the 1st Battalion, 29th Marines, was formally transferred from the 6th to the 1st Division on 15 February and went out of existence at Peitaiho at midnight on 31 March. The other three infantry batscheduled for disbandment talions stayed in being until 15 April when the 1st Division had completed its redeployment.

The new dispositions of the Marine forces in Hopeh placed a reduced garrison in Peiping under General Jones. The 2d Battalions of the 1st and 11th Marines with supporting division medical and motor transport companies and a small headquarters comprised Peiping Group. A company from 2/1 provided security for MAG-24 installations at South Field, and a battery of 2/11 performed the same function for the Army's 13th Troop Carrier Group at West Field. A radio relay station at Langfang on the boundary of the Peiping Group's sector of responsibility was guarded by an artillery platoon from 2/11.

The 1st Marines was charged with the security of the area between Langfang and Tientsin's East Station which included most of the international concession where corps and division service and support troops were head-quartered. The 11th Marines watched the stretch of road, rail, and river between Tientsin and Tangku with a battery of 1/11 furnishing a guard for the 1st Wing facilities at Changkeichuang Field. Tangku and the railroad north to Lei-chuang near the Luan River was the responsibility of the 5th Marines.

Regimental headquarters of the 5th was established at Tangshan with 1/5 in Tangku and 2/5 at Linsi. The 1st Battalion's sector extended north about two-thirds of the way to Tangshan; rifle sections guarded vital bridges and a radio relay at Lutai. A company of the 2/5 was stationed at each of the two major KMA mines in the Kuyeh vicinity with the remainder of the battalion

^{11 1}st MAW WarD, Apr46.

mounting bridge guard and providing security for the mining area power plant at Linsi.

The dispositions of the 7th Marines remained much as they had been since November, with 2/7 units manning the important bridges and stations from Lei-chuang to Chang-li and 1/7 guarding the remainder of the railroad to and including Chinwangtao. Both the regiment and the 2d Battalion maintained their headquarters in Peitaiho, while the 1st Battalion, reinforced by Battery G of the 11th Marines, garrisoned Chinwangtao.

The effect of the reorganization and the resultant departure of officers and men eligible for discharge or rotation was apparent in the steady fall of III Corps troop strength. At the end of January 1946, the total number of Marines and Navy men in the corps stood at 46,553; three months later the figure was 30,379. The deactivation of the 6th Marine Division dropped the ground strength of the Tsingtao garrison by over 6,000, while the 1st Division lost nearly 4,000 men, and the 1st Wing dipped from 6,175 to 4,200.¹²

Several important command changes took place in this period of reorganization and reduction of Marine forces. On 17 February, Brigadier General Walter G. Farrell from the staff of AirFMFPac replaced General Johnson as Assistant Wing Commander at Tsangkou Field. Farrell, like Johnson, was a veteran of prewar China expeditionary duty. On 1 April, General Howard, who had re-

quested retirement after serving over 30 years as a Marine officer, relinquished command of the Marines in Tsingtao to General Clement.¹³ For three weeks during February and March, while General Rockey was on temporary duty in Pearl Harbor at FMFPac head-quarters, General Peck commanded III Corps as senior Marine officer in China.

Despite the handicap of constant personnel changes and shifting of units in the first months of 1946, the missions assigned to the Marines were efficiently executed. The repatriation of the Japanese kept pace with the shipping assigned. The output of coal from the KMA mines in the Kuyeh area shipped from Chinwangtao climbed well above the 100,000-ton minimum set by China Theater and stayed there. And the lines of communication between Peiping and Chinwangtao were kept open.

An additional mission not formally laid down in operation orders was given IIIAC in January. General Marshall suggested that the Marines at Tsingtao take an active part in arranging the distribution UNRRA of Nations Relief and Rehabilitation Administration) supplies in Communist areas of Shantung. The general felt that such action might improve the relations between the Communists and the Marines. Since the United States was by far the heaviest contributor to UNRRA, any help to the United Nations agency's humanitarian and economic relief efforts could be considered

¹² IIIAC G-1 Monthly PeriodicRpts, Jan46, dtd 8Feb46 and Apr46, dtd 6May46.

¹³ Muster Rolls, 3d MarBrig, Apr46 (Diary Unit, Files Sec, RecBr, PersDept, HQMC).

a furtherance of U. S. policy aims.¹⁴ Using light planes of VMO-6, Marine officers and UNRRA officials flew to Chefoo and Lini in January to coordinate plans for the delivery of food, clothing, and agricultural supplies. Both Generals Howard and Clement made visits to the Communist-controlled cities to assist liaison efforts.

The incidence of firing on Marines, both those on outpost duty and on aerial patrol, fell off appreciably during the months immediately following the signing of the truce. Assistance provided UNRRA in carrying out its relief program in Communist territory seemed to have the good effect desired by General Marshall. The atmosphere was hopeful and the signs at this juncture of Marine activity in North China pointed toward an early withdrawal of American troops.

In Chungking, the Political Consultive Conference which met during January arrived at a basis for organization of a coalition government that seemed to satisfy both sides. The Committee of Three was then able to agree upon a plan for integrating the Communist and Nationalist armies into a single force. The success of this latter scheme, and of the political solution, depended entirely upon the ability of the Executive Headquarters to bring an absolute end to the fighting. The experience of the truce teams proved, however, that the end of the fighting was as far off as it had ever been. Compromise agreements achieved by prolonged negotiation were violated by either side whenever the situation shifted to favor one over the other.

MARINE TRUCE TEAMS 15

General Marshall believed that Marine participation in the conflict control activities of Executive Headquarters should be restricted. He appeared anxious to avoid any possible misunderstanding arising from their ambiguous role in support of the Nationalist reentry into North China.16 By early March, however, it became apparent that there were not enough qualified U. S. Army personnel available to form the American contingents of all the needed truce teams. Under the circumstances, General Marshall directed the assignment of a select group of Marines to temporary duty with the Executive Headquarters. The understanding was that they were to be relieved as soon as suitable Army replacements arrived from the States.

On 11 March, III Corps issued a special order directing the formation of six liaison teams for Executive Head-quarters, each to be headed by a colonel or lieutenant colonel, with a lieutenant signal officer, a radio mechanic, two radio operators, and a mechanic-driver as team members. The six senior officers chosen were Colonels Theodore

¹⁴ U. S. Relations with China, pp. 225-226.

¹⁵ Unless otherwise noted, the material in this section is derived from: ExecHqHist, 10Jan-31Mar46, 1Apr-30Jun46, and 1Jul-30Sep46; IIIAC WarDs, Mar-Apr46; 1st MarDiv Intel-Memo No. 48, dtd 13Aug46, Subj: Evac of Communist Trps from Bias Bay, South China, in 1st MarDiv WarD, Aug46; Activities of Team 8 in South China in North China Marine (Tientsin), 27Jul46, pp. 1, 8.

¹⁰ MajGen Keller E. Rockey ltr to Gen Alexander A. Vandegrift, dtd 9Apr46 (Vandegrift Personal Correspondence File, HQMC).

A. Holdahl and Orin K. Pressley and Lieutenant Colonels Gavin C. Humphrey, Jack F. Warner, Maxwell H. Mizell, and LeRoy P. Hunt, Jr. The need for the Marines was pressing, and the team commanders reported to Peiping on 13 March for briefing from their former posts at Tangshan, Tientsin, and Tsingtao. On the 18th, after joining their Nationalist and Communist members and interpreters assigned by the headquarters, the first Marine-directed teams were sent into the field.

Two of the teams, those led by Mizell and Warner, acted as watchdogs on the railroad lines of communication. The other teams drew assignments in areas of actual or probable conflict where their duties required them to try to keep the peace through negotiation with the contending sides. The effort was taxing, and the round of conferences among the three principals members as well as the discussions with local military leaders were endless. One Marine observer who visited Pressley's team at Chihfeng in Jehol Province commented that this method of operation placed a tremendous burden on the American member:

Neither the Nationalist nor the Communist representative take the initiative in solving problems which come before the team. Indeed, long hours are spent in discussion of minor points while action on major points is delayed for weeks at a time. Even after action is taken and reports forwarded to Executive Headquarters one member or the other will attempt to void the decision by a new vote. The American representative has displayed more concern and taken more interest in

the operation of the team than either of the Chinese representatives.¹⁷

For more than three months, the Marines with the field teams and a few radio and supply men at Peiping. a group which never exceeded 60 officers and men, played an important part in the American attempt to make the truce work. Life in the field was not easy; the place of duty was usually deep in China's interior, and the only contact with home base was the radio and a weekly Army or Marine transport plane carrying supplies and mail. Being shot at was not at all an unusual experience for men who tried to step between two fighting forces. Still, the reaction of the responsible Americans on the teams to their problems was much the same as General Marshall's. When he visited North China and Manchuria in early March, the general pointed out that "it is not in human nature to expect individuals to forget the events of the past, but there isn't time to cogitate on that now. The rights and wrongs of the past 18 years will probably be debated for 18 years to come. But we have something now that demands that we look entirely in the future." 18 He noted further an attitude toward his task that was shared by many American team members in saying, "I am deeply involved in this matter and I don't like to have anything to do with failure." 19

¹⁷ 1stLt Robert E. McKay Rpt of trip to Chihfeng, Jehol Province, 2-8Apr46, in IIIAC IntelMemo No. 37, dtd 15Apr46, in IIIAC WarD, Apr46.

¹⁸ Quoted in ExecHqHist, 10Jan-31Mar46, p. 67.

¹⁰ Ibid., p. 60.

This determination to get the job done successfully was graphically demonstrated by the work of the few Marines who operated in South China as part of the truce team headquartered at Canton. In the mountains north and east of the city, some 3,000 Communist guerrillas posed a constant threat to lines of communication, and the Nationalists, after trying unsuccessfully to root them out, agreed to allow their evacuation by sea to Chefoo. Six Marines, two officers and three sergeants led by Captain Albin F. Nelson, were assigned by Executive Headquarters to shepherd the evacuation.

On 23 April, Nelson's group flew from Peiping to Canton and, after a month of preparation, went up into the mountains to contact the Communist forces. Three sub-teams, each composed of a Marine officer and an NCO, a Nationalist and a Communist officer, an interpreter, and a small police escort, arranged assembly points and safeguarded the Communists in their travels through Nationalist lines. The tension was high between the bitter enemies and an open fight was never more than a hair's breadth away. Team members handled all arrangements for feeding and housing the evacuees, inoculated communicable diseases, against even mustered out those Communists who did not want to make the move. The three columns collected by the subteams, which included women and children as well as soldiers, assembled on the beach of Bias Bay 40 miles northwest of Hongkong on 23 June. Typhoons delayed the arrival of LSTs which took the Communists north to Chefoo until late afternoon of the 29th, the last day of the local truce.

The job done by Nelson's sub-teams was unique in concept and execution, but it shared the atmosphere of tension characteristic of most truce team efforts. Although for a time in the first half of 1946 it appeared that the truce might become more than a paper agreement, fighting continued. Because Communist and Nationalist commanders did not enjoy having publicity given to their cease-fire violations, the arena of battle often shifted to areas not policed by Executive Headquarters. The blame for eventual failure of the truce can not be laid solely at the door of either side in the civil war; but as events proved, the Communists benefited from truce negotiations and regarded them strictly as devices to gain time.20

THE END OF THE IIIAC 21

In February, Generals Marshall and Wedemeyer recommended that China Theater be deactivated on 1 May. The move was made in an effort to strengthen Chiang Kai-shek's pressure on Soviet Russia for the removal of its

²⁰ LtCol Robert B. Rigg, USA, Red China's Fighting Hordes (Harrisburg: Military Service Publishing Company, 1951), p. 229, hereafter Rigg, Red China's Hordes.

²¹ Unless otherwise noted, the material in this section is derived from: Eyes Alone Inactivation and Withdrawal of Marines Folders (Wedemeyer File, TAGO, KCRC); IIIAC WarDs, May-Jun46; 1st MarDiv WarDs, May-Jul46; 1st MAW WarDs, May-Jul46; 3d MarBrig WarDs, Apr-May46; 4th Mar WarDs, Jun-Jul46; Rockey ltr to Vandegrift, dtd 9Apr46, op. cit.; Liu, Military History of China; U. S. Relations with China.

occupation troops from Manchuria. The residual functions of the theater command were to pass to U. S. Army Forces, China, an administrative and service command, and Seventh Fleet. Operational control of the III Amphibious Corps would be exercised by Commander, Seventh Fleet, Admiral Charles M. Cooke, who had replaced Admiral Barbey.

General Marshall was anxious to reduce Marine forces in China to air transport, housekeeping, and security details whose main purpose would be logistical support of Executive Headquarters. He stated frequently in conversations with General Wedemeyer that the continued presence of the Marines in Nationalist territory was a source of considerable embarrassment to him in his peace negotiations. The crux of the matter lay in Marshall's inability to persuade the Generalissimo to make the long-promised relief of the Marines and to obtain the agreement of the Committee of Three to the movement of Nationalist troops to North China for this purpose.

General Rockey, in conversations with General Wedemeyer on 18-19 March, recommended strongly that the Marines not be relieved until first-line CNA troops were firmly established in their place. The IIIAC commander believed that the Communists were enough to disrupt communications completely between Peiping and Chinwangtao, to stop production at the KMA mines, and even to capture Tsingtao in the absence of effective opposition. Wedemeyer agreed to the risk involved in making the relief, but pointed out that the relief must be made even if only Nationalist forces locally available were

used. He felt that truce teams judiciously placed in areas of potential trouble might prevent Communist depredations. It appears that both Wedemeyer and Marshall believed that the Nationalists would make no move to provide adequate security forces in North China until it was clear to them that the Marines were going to be pulled out. A tentative target date for the start of the withdrawal of the Marines was set for 15 April, but this, as well as everything else in the concept, depended upon the outcome of truce negotiations.

General Marshall returned to Washington on 12 March for a month of conferences bearing on the China situation. His absence coincided with the stepping-up of the Nationalist drive against the Communists in Manchuria, an operation which made Chungking even less willing than usual to divert good troops to rail and mine security. The Communists, naturally enough, were dead set against any movement of CNA troops into North China which might strengthen the Nationalists hand in Manchuria. Adding further complications to the issue was the belief of theater intelligence officers that the "Marines in China are the anchor on which the Generalissimo's whole Manchurian position is swinging." 22 The effect of the altered situation was to slow the reduction of Marine forces considerably.

The pressure for the relief of the Marines was not all directed at the Nationalists or prompted by General Marshall's desire to get American com-

²² ComSeventhFlt disp to CNO, dtd 3May46 (Withdrawal of Marines Folder, Wedemeyer File, TAGO, KCRC).

bat troops out of China. In the postwar budget of the Navy Department expenditures for the Marine Corps were calculated on the basis of peacetime strength and organization, and the Commandant was vitally interested in withdrawing or deactivating any units in the field that were not necessary to the accomplishment of the missions assigned IIIAC. He was insistent that changes should be fitted into the organizational framework of the FMF and that the divisional structure be retained.²³

Before any firm commitment was made to reduce the ground element of IIIAC, a substantial cut in its air strength was ordered. Qualified flying personnel and plane mechanics were in short supply throughout the Marine Corps, and it was no longer possible to maintain all the squadrons in North China in efficient operating status with the replacements available. In early April, plans were laid for the return of MAG-32 to the States during the following month, and the Commanding General, AirFMFPac proposed that MAG-25 also be sent home. General Rockey recommended strongly that at least one transport squadron be retained to support Marine activities and to assist Executive Headquarters in maintaining its truce teams in the field. The recommendation was adopted quickly, and VMR-153 was selected as the unit to stay while its parent group and VMR-152 returned to the west coast of the United States.

In order to determine how Marine ground forces in IIIAC could be reorganized, General Geiger and representatives of his FMFPac staff visited China between 12 and 22 May. Before leaving Pearl Harbor, the FMF staff officers drew up a plan which eliminated III Corps Headquarters and Corps Troops and 3d Brigade Headquarters and Brigade Troops, leaving only the 1st Marine Division (Reinforced) in North China. Personnel equal to those eliminated, 391 officers and 5,700 enlisted men, were to be returned to the U. S. This plan formed a working basis for talks with Admiral Cooke and General Rockey. Once Geiger was on the scene in North China, the IIIAC and FMFPac staffs worked out changes that better fitted the situation.

Rockey had no substantial objection to the reductions outlined, but he believed that the 1st Division would need a headquarters augmentation in order to control its scattered components. Similarly, the reduction agreed upon for Tsingtao was much lighter than that originally proposed in view of the separate nature of the command there. At the end of several days of conferences, Geiger and Rockey approved a reorganization that eliminated a number of billets and reduced Marine strength by 125 officers and 1,417 enlisted men. Cooke concurred in this proposal and recommended its acceptance to Marshall, who gave his approval on 24 May.24

²³ Gen Alexander A. Vandegrift ltr to Maj-Gen Keller E. Rockey, dtd 24Apr46 (Vandegrift Personal Correspondence File, HistBr, HQMC).

²⁴ LtGen Roy S. Geiger ltr to Gen Alexander A. Vandegrift, ca. 25May46 (Vandegrift Personal Correspondence File, HistBr, HQMC); ComSeventhFlt disp to CinCPac and CGFMF-Pac, dtd 24May46, in CinCPac WarD, May 46, dtd 6Jun46, encl (B), (OAB, NHD).

When the reorganization order was published on 4 June, to take effect on the 10th, General Rockey was named Commanding General, 1st Marine Division (Reinforced) and Marine Forces, China, the latter a task force designation for the division. General Worton went from chief of staff of the corps to assistant commander of the division; in general, corps staff officers were assigned the senior positions on the augmented staff. Some 600 officers and men from IIIAC Headquarters and Service Battalion were added to division troops. and the battalion itself was transferred to the division for subsequent return to the U.S. The 1st MAW, consisting of MAG-24 and the squadrons, including VMR-153, assigned to wing headquarters, came under operational control of the division. The 7th Service Regiment and one company of the 1st Separate Engineer Battalion also became part of the reinforced division; the remainder of the engineer unit was returned to the States.

At Tsingtao, the 3d Marine Brigade ended its short existence with most of its units becoming part of the 4th Marines (Reinforced) or Marine Forces, Tsingtao. General Clement was given both commands in keeping with the wishes of General Marshall and Admiral Cooke that a general officer continue to represent the Marines in the port city. Aside from the regiment and its attached units, the task force included VMO-6, the 12th Service Battalion, and 96th Naval Construction Battalion. The total authorized strength of the 1st Marine Division (Reinforced) was set at 25,252 officers and men with 2,517 of that number naval personnel assigned to port operating, construction, and medical units.

As part of the reorganization of Marine forces, the number of general officer billets in China was cut. In view of the sharply reduced strength of the wing. the rank of the commander was set as brigadier general and the position of assistant wing commander was deleted from the T/O. General Woods was assigned new duties as Commanding General, Marine Air, West Coast and General Farrell returned to AirFMFPac. The new wing commander. Brigadier General Lawson H. M. Sanderson, reported from AirFMFPac and relieved Woods on 25 June. General Peck, who had requested retirement in April after completing more than 30 years of active duty, remained in command of the 1st Division at the Commandant's request 25 until the reorganization was completed. To round out the picture of major command changes, General Jones moved from his Peiping command to duties as President of the Marine Corps Equipment Board at Quantico.26

During the many changes in composition of Marine forces in China that took place in the spring of 1946, there was little basic change in assigned missions. Whether the operation orders originated from China Theater or Seventh Fleet, the Marines still were charged with responsibility for seeing that the vital coal supplies from the KMA mines were shipped without interruption and that

²⁵ Gen Alexander A. Vandegrift ltr to Maj-Gen DeWitt Peck, dtd 8May46 (Vandegrift Personal Correspondence File, HistBr, HQ-MC).

²⁶ General Officer Biographies (SubjFile, HistBr, HQMC).

the line of communication between Tientsin and Chinwangtao was kept open. They were directed to provide logistical support to Executive Headquarters until the Army was able to relieve them. In furtherance of these tasks, principal garrisons were continued at Peiping, Tientsin, Tangku, Peitaiho, and Chinwangtao with orders to secure only the "actual ground occupied by U. S. installations, property. materiel, personnel, and intervening or surrounding ground necessary for wire and road traffic communications so that the elements of the command are not isolated." 27

In the south, the same garrison order applied to the Marine force at Tsingtao. The U.S. installations to be guarded were almost exclusively naval in character as the city had become Seventh Fleet headquarters and base of operations by June. A growing shore establishment provided administrative and logistic support to the ships of Admiral Cooke's command. In addition, American naval training group had been operating at the port since December with a mission of teaching Nationalist crews how to sail and fight the U.S. ships that were transferred to the Central Government under military aid laws.28

The most significant change in the tasks set the Marines was the ending of supervisory responsibility for Japanese repatriation. In April, SCAJAP increased its allotment of LSTs to the North China run and 125.872 Japanese were sent home from Tsingtao and Tangku.29 By the end of May, repatriation was completed except for those persons detained by the Chinese, serving on repatriation staffs, or too ill to be moved; only 15,855 people remained to be returned to Japan. 30 With the sailing of the last scheduled repatriation ship from Tangku on 15 July, even this rearguard more was gone; 540,000 Japanese had been repatriated North China under Marine supervision.31

When the last SCAJAP LST cleared Tangku, it also marked the end of the entire repatriation program from China proper which saw the return of over 2,200,000 Japanese to their home islands in nine months of dedicated effort. The significance of the American contribution to this remarkable undertaking was summed up well by General Nagano, the former Japanese commander at Tsingtao, on the occasion of his leaving China. The Japanese officer, who had been charged by General Shepherd with the responsibility for seeing the last of his countrymen home from Shantung, wrote in an unofficial report to the Marine general:

I cannot but be grateful to you and your country. This may sound rather strange from my lips. I like plain speaking. Please do not think that I am making

²⁷ IIIAC OPlan No. 2-46, dtd 1May46, in IIIAC WarD, Apr46.

²⁸ Com Tsingtao Unit Final Rpt to Chief, NavAdDiv, JUSMAG, China, dtd 23Jan49, p. 1 (ComNavWesPac A9 File, FRC, Mech), hereafter Tsingtao NavAdDivRpt.

²⁹ IIIAC G-5 PeriodicRpt No. 7, Apr46, dtd 1May46.

³⁰ IIIAC G-5 PeriodicRpt No. 8, May46, dtd 1Jun46, p. 1.

 $^{^{31}}$ Ibid.; ExecHqHist, 1Jul-30Sep46, sec I, p. 50.

compliments. If anyone ever tells you that I [am] please tell him to go to Tsingtao and stand in front of the American L. S. T. and see the Japanese soldier as he passes on the ramp salute the Stars and Stripes; no Chinese flag, no Russian flag, no English flag, but the Stars and Stripes, under which they will be able to sail to Japan. Happy they! Just think of those Japanese soldiers and civilians in Manchuria and Siberia. We cannot be too grateful to you.³²

The early months of 1946, when the mass of Japanese soldiers and civilians moved from the interior of North China to the repatriation ports, was the period of greatest success of the truce. The Communists, by permitting the peaceful withdrawal of the troublesome Japanese, apparently were clearing the deck for action. The number of incidents in which Marine outposts were involved in clashes with Communist troops increased steadily as summer came on. Most of these sudden flare-ups were of a minor nature and American casualties were few. Only one man was killed in the first six months of 1946 in such an affair. He died on 21 May when a small reconnaissance patrol of the 1st Marines were fired upon by 50-75 armed Chinese near a village south of Tientsin. The attacking force slipped away unpunished.

The renewed Communist effort to retain control of North China was particularly marked in Shantung where the pressure on the CNA got so bad in early June that General Clement believed that Tsingtao might be attacked. Twelve Corsairs from VMF-115 at Peiping were stationed at Tsangkou Field from 12-15

June to back up the defenses of the 4th Marines, which held a main line of resistance well inside the positions of the Nationalist garrison. The Communist drive slackened after 15 June while negotiations were being made to bring to an end even more serious fighting in Manchuria.

In many respects, the organized harassment of lines of communication in Hopeh and the bitter struggle in Shantung seemed to have been initiated by the Communists to relieve pressure on their troops north of the Great Wall. The armies of the Central Government won a series of heady victories in Manchuria during an all-out spring offensive, but the defeated Communist forces avoided entrapment. The magnitude of the battles was so great that it threatened the end of all peace efforts. Since both sides claimed at times that the 10 January truce had no effect beyond China proper, General Marshall had to negotiate a separate truce for Manchuria. A temporary halt to the fighting was ordered by the Committee of Three on 6 June and a more permanent truce was signed on the 28th. In short order, this agreement too came to be more honored in the breach than the observance.

At the end of June, General Rockey was able to make a realistic appraisal of the Marine situation in the coming months. He reported to the Commandant that in his opinion:

. . . conditions will operate to keep Marines in North China for a considerable period, at least during the remainder of this calendar year. Our departure would very materially influence the whole situation in China and General Marshall has apparently reversed his former ideas

³² MajGen Eiji Nagano ltr to MajGen Lemuel C. Shepherd, Jr., dtd 18May46, filed with Shepherd interview.

about our early withdrawal. The CNA is spread thin in Manchuria. They do not appear to have the necessary troops to relieve us. If the Central Government loses the key cities in North China or if the coal fails to move from the KMA mines to Shanghai, Hongkong, Nanking, and elsewhere, the show is over as far as present plans for the unification of China are concerned.³⁸

CAPTURE AND AMBUSH 34

In July, the Communists reorganized their armies, naming the whole, "People's Liberation Army," which agreed with their title for the territory they held as the "liberated areas." In the Communist view, the "liberated area" in Hopeh extended right up to the perimeter defenses of the Marine and Nationalist outposts along the Peiping-Mukden Railroad. Despite its nominal coloring as Nationalist, the countryside over the entire range of land between Chinwangtao and Peiping was alive with Communist guerrilla forces. In their actions they took their cue from Mao Tse-tung, whose pamphlets incorporating hardearned lessons of guerrilla warfare were primers in Communist military schools. In regard to planning, he said:

Without planning it is impossible to win victory in a guerrilla war. The idea of fighting a guerrilla war at haphazard means nothing but making a game of it—the idea of an ignoramus in guerrilla warfare. The operations in a guerrilla area as a whole or the operations of a single guerrilla detachment or guerrilla corps must be preceded by the most comprehensive planning possible. . . . 35

This dictum provides a revealing background for two Communist actions against the Marines which took place in July. One was the first occasion on which Marines other than downed airmen were held prisoner, and the other was a deliberate and well planned ambush. Yenan had evidently decided that the time had come for a major incident involving the Marines, one that could be worked for its full propaganda value. Such an incident would increase pressure in the U. S. for the withdrawal of the Marines because of the danger in which they stood.

On 13 July, the summer afternoon's heat prompted eight men from the bridge guard at Lin-Shou-Ying to head for a nearby village to get ice. This action violated a division directive that guard detachment members would stay within the barbed wire defenses of their posts. Communist soldiers, about 80 strong, surprised and surrounded the Marines at the icehouse. One man escaped unnoticed in the gathering dusk to alert the bridge outpost which radioed

³³ CG 1st MarDiv(Reinf) ltr to CMC, dtd 26Jun46 (HQMC S&C File, FRC, Alex).

³⁴ Unless otherwise noted, the material in this section is derived from: ComPhibGru 3 ltr to ComNavWesPac, dtd 30Apr48, Subj: Info and comment concerning incidents involving U. S. persons taken into custody by Chinese Communists (ComNavWesPac A-8 File, FRC, Mech), hereafter Capture comments; 1st MarDiv WarD, Jul46; CO 1/11 ltr to CMC, dtd 1Aug46, Subj: SAR of Incident Between CCF and a MarPat on 29Jul46, with five endorsements (HQMC S&C File, FRC, Alex); Col Wilburt S. Brown ltr to CMC, dtd 20Aug46 (HQMC S&C File, FRC, Alex); LtCol Henry Aplington, II, "North China Patrol," Marine Corps Gazette, v. 33, no. 6 (Jun49); U. S. Relations with China.

³⁵ Mao Tse-tung, Strategic Problems of the Anti-Japanese Guerrilla War (Peiping: Foreign Language Press, 1954), p. 21.

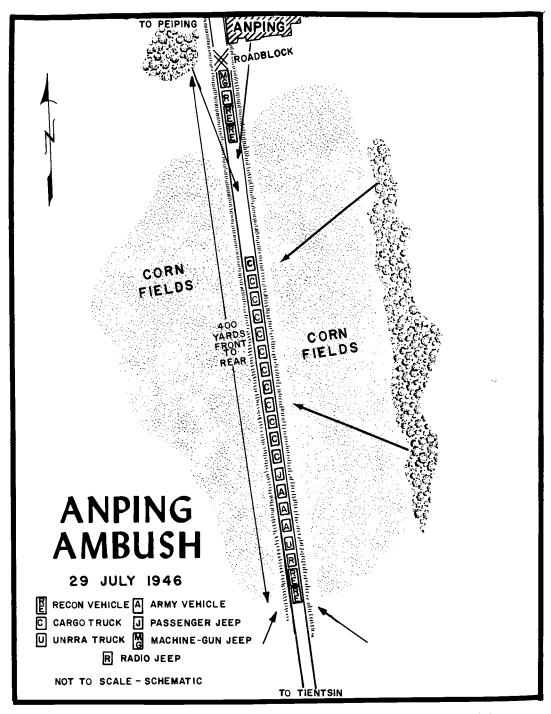
the news to 7th Marines headquarters at Peitaiho, 15 miles to the north. That evening all available men of the 1st Battalion boarded a special train at Chinwangtao and rode to the capture site to begin a dogged pursuit that continued all through a rainy night and on into the next day. No contact was made and it soon became apparent that a long search was in prospect. The Communist troops, armed with a sure knowledge of the countryside and protected by a friendly populace, was able to stay well away from the Marines.

The regimental commander decided to relieve the 1st with the 2d Battalion and withdraw 1/7 to prepare for extensive field operations. A 200-man combat patrol of 2/7 moved out from Changli to continue pursuit on the 16th. Fields of kaoliang higher than a man's head bordered the roads, blocking off all view. The villages along the route were deserted when the Marines first entered and then reoccupied only by women, oldsters, and children; no young men were ever seen. The patrol could easily have been ambushed despite its own precautions and the overhead cover of OYs, as virtually nothing could be seen through the dense cover of ripening crops. When a circuit of the 2/7 sector had been made without result, the patrol returned on 18 July to Changli, secured its base camp, and went back to Peitaiho.

Because none of the Marines taken near Lin-Shou-Ying or their captors could be located by patrols, Executive Headquarters was asked to take a hand in obtaining the release of the men. Before the Communists would permit a truce team to enter their territory to

begin negotiations, they required that all Marine units return to the positions held on the 13th A series of discussions were held after this was done. The Communists demanded that the U.S. recognize the "unlawful" act of entering the "liberated area" and apologize; that there be no repetition of the incidents; and that the Marines captured each make a written statement of their good treatment. The upshot of this was that the seven men each wrote a letter attesting to their good treatment at the hands of the Communists, and U. S. negotiators assured the Communists that additional orders restricting the movement of Marines in the Chinwangtao area would be issued. The men were returned unharmed on 24 July.

No one but the Communists could be pleased by the distasteful but necessary solution to the problem posed by the captured Marines. During all the talks leading to the men's release, Communist officials hammered away at one theme —the Marines were actively aiding the Chinese Nationalist Army. This line of propaganda was to be sounded again and again as long as the Marines were in China, but nowhere in so outrageous and lying a fashion as in the Communist explanation of their ambush at Anning on 29 July. (See Map 35.) According to Yenan, the positions of its Eighth Route Army near Anping on the Peiping-Tientsin road were suddenly attacked on the morning of the 29th and in the battle "more than sixty U.S. soldiers were discovered fighting shoulder to shoulder with eighty-odd Koumintang troops. . . . In the afternoon an American force came as reinforcements from Tientsin. With a view to make the American



MAP 35

T.L. RUSSELL

troops conscious of what they were doing, units of the Eighth Route Army left the battle at once." ³⁶

In truth, the Communists laid an ambush at Anning, knowing full well that their prize would be a routine Marine supply convoy. As a matter of policy, no CNA troops accompanied American trucks so there could be no claim of mutual interest or protection. On 29 July, the only Chinese vehicle in the convoy was a truck bearing UNRRA supplies. The presence of Communist troops in strength anywhere along the road to Peiping was completely unexpected, although sniping at individual trucks and jeeps had occurred several times in June. It was as a result of this occasional firing that there was a guard and convoy; the patrols which had searched the road regularly from October 1945 until March 1946 had been discontinued because there seemed to be no need for them.

On the morning of 29 July, the convoy assembled at the 1st Marines compound in Tientsin. The patrol escort, commanded by Second Lieutenant Douglas A. Corwin, consisted of 31 men from 1/11 and a 10-man 60mm mortar section of the 1st Marines. In addition to nine supply trucks for the Peiping Marine garrison and the UNRRA vehicle, there were two Army staff cars with American personnel from Executive Headquarters and three jeeps carrying Marines bound for Peiping. The patrol itself rode in four reconnaissance trucks and four jeeps, two of the latter carrying TCS radios. The TCSs lacked the range to keep in contact all the way to Peiping, so there was a considerable gap between the time the patrol lost touch with 1/11 and the time it was picked up by 2/11's set at South Field. Within that stretch lay the village of Anping.

The convoy started out at 0915 with the patrol protection divided equally between forward and rear points; all vehicles proceeded at 50-yard intervals with 100 yards between elements. Radio contact with 1/11 faded by 1105 and the patrol proceeded normally until about noon when it had reached a point 44 miles from Tientsin. A line of rocks across the road slowed the lead jeeps and as they were threading their way through these obstacles, a new roadblock of ox carts was spotted just ahead. The point stopped and dismounted cautiously. At that moment, about a dozen grenades were thrown from a clump of trees 15 yards to the left of the road block. Lieutenant Corwin was killed immediately and most of the men with him were either killed or wounded in this initial attack. The survivors took cover and returned the Communist fire.

The body of the convoy quickly when it in turn came under steady and well-directed rifle fire which originated in a line of trees about 100 yards to the right of the road. Very few of those men riding the supply trucks and passenger vehicles were armed and they took cover as best they could in the ditch to the left of the road. The ambush was complete when the rear point, stalled by the convoy, sprayed with fire from positions to the right and left rear. The second in command of the patrol, Platoon Sergeant Cecil J. Flanagan, then ranged up and

³⁶ Statement released by New China News Agency, Yenan, quoted in *The Peiping Chronicle*, 3Aug46, p. 1.

down the long column of vehicles directing return fire. The mortar and machine gun with the rear point were instrumental in stopping Communist attempts to rush. About 1315, during a lull in the attack, three Marines turned one of the jeeps around and made a successful break for help.

The Communists, responding to bugle signals, finally ceased fire about 1530 and began withdrawing. The attacking force, which had an estimated strength of 300 men well armed with rifles and automatic weapons, seemed content to call it a draw with the smaller and weaker defending force. On order of the senior officer in the convoy, an Army major in special services at Executive Headquarters, the American group then gathered up its wounded, and covered by a rear guard of Flanagan's men, continued on for Peiping. Only a few scattered shots greeted the lead vehicles as they left the ambush area; three damaged trucks were abandoned. The convoy and patrol reached the old capitol at about 1745. The Marine casualty list of the afternoon's action reported 3 killed and 1 died of wounds and 10 wounded, all of whom were from 1/11.

The first news of the ambush to reach Tientsin was brought by the Marines who had escaped from the trap early in the fire fight. Their wildly racing jeep overturned on the outskirts of the city, injuring two of the occupants, and delaying their report until a passing vehicle could be commandeered for the rest of the passage to the nearest Marine post. The 11th Marines got word of what had happened at 1630 and a heavily armed combat patrol was im-

mediately ordered to get ready. Air support was requested of the wing, while the regimental executive officer took off in an OY of VMO-3 to scout the scene of action. Flying low over Anping at 1730, he counted 15 bodies in Communist uniform, but saw no sign of the attackers. Five Corsairs of MAG-24 which reached the ambush site at 1917 also failed to spot the Communists,³⁷ nor was there any longer a sign of the bodies.

The 11th Marines relief force, 400-strong and backed by two 105mm howitzers, cleared the French Arsenal at 1830 driving "at reckless speed, and still only reached the scene of combat at 2045." ³⁸ The Communist force had vanished, taking its dead and wounded with it, and the Marines could only tow in the shot-up trucks that marked the ambush site.

In the wake of the attack, orders were issued that substantially increased the strength of patrols on the Peiping-Tientsin road. Aerial surveillance of the road increased, and fighter aircraft alert time was cut from 2 hours to 15 minutes. More powerful field radios were used to bridge the communication gap between the two cities. No further attack of similar nature occurred during the remaining months the 1st Marine Division was in China.

General Rockey launched a careful investigation of the circumstances of the ambush and the nature of the attacking force. The findings were that a deliberate and unprovoked attack had been made by strong elements of one or more

³⁷ MAG-24 WarD, Jul46, n.d.

³⁸ Brown ltr to CMC, op. cit.

regular Communist regiments. A similar inquiry of the events at Anping conducted by a special team of Executive Headquarters foundered on Communist obstructions.³⁹ On General Marshall's order, the American members withdrew from the team and submitted their own report which agreed entirely with that of the 1st Marine Division.

To Marshall, the most disturbing aspect of what he called a deliberately planned and executed stroke at the Marines, was its indication of a harden-

ing in attitude on the part of the Communists. The American representative commented later that prior to 29 July 1946 "there had not been a deliberate break which struck at us specifically, which means that they were taking measures against the Nationalist Government and ourselves all included, which is a very definite departure from what had been the status before." 40 After the Anning incident, the element of risk involved in stationing the Marines on outpost guard increased substantially. As a result, the latter part of 1946 saw a considerable concentration of Marine positions and the foreshadowing of their complete withdrawal from Hopeh.

³⁰ The Seventh Fleet commander at the time, Admiral Cooke, in reviewing this portion of the manuscript, drew particular attention to the fact that "Communist authorities refused to allow any of their attack commanders to be brought before the investigating body." Adm Charles M. Cooke ltr to ACofS, G-3, dtd 31Oct61, hereafter Cooke ltr.

⁴⁰ Quoted in Military Situation in the Far East, p. 543.

Withdrawal of the 1st Marine Division

CONSOLIDATION OF MARINE POSITIONS 1

By the summer of 1946, the combat efficiency of the 1st Marine Division and the 1st Marine Aircraft Wing had dropped far below wartime standards. Neither organization was considered in satisfactory shape to perform its normal function in an amphibious operation. The two units had become, in effect, garrison forces with capabilities geared to the missions which had been theirs since the war's end.

The wing's troubles stemmed from wholesale personnel turnover brought on by rapid demobilization. General Sanderson reported on 15 July: "Only 35% of the present enlisted strength of the entire Wing can be considered to have any qualifications other than basic. . . ." He pointed out further that MAG-24 had less than one experienced mechanic for every four planes, and that it was forced to operate at only 20 percent of aircraft availability. Progress in correcting training deficiencies was hampered by a lack of experienced instructors.²

The division shared with the wing the personnel problems brought on by de-

mobilization. An extensive schooling program begun by IIIAC to keep abreast of the loss of specialists was continued and expanded. Ranges were opened near Peiping, Tientsin, Chinwangtao, and Tsingtao to maintain weapons proficiency and to qualify those replacements who had missed range instruction in boot camp. Squads and platoons practiced tactics to the extent that maneuver room was available in the immediate vicinity of Marine posts, but field training by larger formations was not possible. By September, 1st Division units were reporting military efficiency levels of 25-35 percent,3 barely adequate to do the job at hand and certainly far below acceptable standards for amphibious troops.

Part of the solution to the combat readiness problems of the division and wing lay in a return to more normal rates of personnel attrition. At the direction of the Secretary of the Navy, a target date of 1 October was set for the discharge of all reserves and draftees in the naval establishment, a decision prompted by the limited postwar funds available to operating forces. From North China, all but a

¹ Unless otherwise noted, the material in this section is derived from: Aug-Oct46 WarDs of 1st MarDiv and 1st MAW.

² CG 1st MAW ltr serial 0052 to CG Air-FMFPac, dtd 15Jul46, Subj: Reduced status of 1st MAW AvnUnits (ComSeventhFlt S-A4-1 File, FRC, Mech).

³ CG, 1st MarDiv (Reinf) SpecRpt of Mil-Efficiency to CG, FMFPac, dtd 24Sep46 (Com-SeventhFlt A-9 File, FRC, Mech).

^{&#}x27;Gen Alexander A. Vandegrift ltr to Adm John H. Towers, dtd 9Aug46; Gen Alexander A. Vandegrift ltr to LtGen Roy S. Geiger, dtd 22Aug46 (Vandegrift Personal Correspondence File, HistBr, HQMC).

handful of these men were on their way home by mid-September. Replacements scheduled to arrive during the fall months, together with the regulars remaining, promised stability in unit rosters and therefore greater benefit from training programs.

Substantial cuts in the strength of Marine Forces, China, continued during the summer, easing the replacement problem appreciably. As a result of the Communist threat to Tsingtao in June, the Nationalist garrison had been strengthened, and there seemed little reason to station there any more Marines than were necessary for the immediate security and support of Seventh Fleet shore installations. On 1 August, the 1st Division issued an operation order directing the reduction of Marine Forces, Tsingtao, to the strength of a reinforced infantry battalion. The 3d Battalion, 4th Marines, augmented by detachments from the regiment's supporting units and with operational control of VMO-6, was selected to remain. Colonel Samuel B. Griffith, II, was assigned duty as 168 commander. The 12th Service Battalion was directed to continue supply functions for Navy and Marine units in the Tsingtao area under operational control of 7th Service Regiment. The air units at Tsangkou Field, except VMO-6, remained under the wing's command.

All regulars in Tsingtao over the number needed for the reinforced 3/4, the 12th Service Battalion, and 1st Wing detachments were transferred to 1st Division units in Hopeh. The reserves and draftees eligible for discharge, over 2,200 men, were transferred to units returning to the United

States. In August, 3/12, the 3d Medical Battalion, and headquaters, signal, and service companies of the regimental reinforcing elements sailed for the west coast to form part of a new 3d Marine Brigade organizing at Camp Pendleton. On 3 September, the 4th Marines, less 3/4, embarked and sailed for Norfolk to become a component of the 2d Marine Division at Camp Lejeune. On the departure of the regiment, the command Marine Forces, Tsingtao, ceased exist, and Colonel Griffith reported to the Commander, Naval Facilities. Tsingtao, for operational control. At the same time, the Marine air base at Tsangkou came under the naval commander. The division and wing retained administrative control of their respective units.

The narrowing of the 1st Division's operational responsibility to Hopeh was made even more significant by a longsought change in Marine dispositions. Sometime near the beginning of July, General Marshall informed the Central Government that he was going to order the Marines off coal and rail guard duty and bring an end to their exposure to Communist attack. His decision forced the Nationalists to begin relieving the Marines without further delay. In July, eight Marine bridge detachments were replaced by troops of the 94th CNA, which included four first-line divisions equipped with American arms.

On 7 August, as the pace of reliefs was accelerated, General Rockey reported to Admiral Cooke the extent of the Marine commitment along the railroad. Over 4,700 officers and men, a

⁵ Rockey interview, 14-15Apr59.

third of the actual strength of the 1st Division,6 were stationed from Tangku to Chinwangtao. Of that number, 873 Marines were on outpost duty, an assignment that included the security of 20 bridges. Sixty men a day were detailed to bridge guard on the coal trains originating at Kuyeh; between 120 and 180 men were constantly employed in this task. The close-in protection of the KMA mines near Linsi was the responsibility of three companies of the 5th Marines. Intelligence indicated that 25,000 Communist troops, both regulars and militia, were located within 15 miles of either side of the railroad in the 1st Division zone of responsibility. Nationalist forces in the same area, all under the 94th CNA with headquarters in Tientsin, totaled 35,898, but many of these soldiers were former puppet troops of dubious military worth.7

The Communists did not relax their program of harassment while the Marines were withdrawing from the railroad. On 4 August, a coal train headed for Tientsin was ambushed and derailed near Lutai. The four Marine guards riding the caboose and Chinese railroad police fought off the 50-man ambush party; a relief train from Tangku rescued the men. Sentries on bridge and station outposts were often sniped at, and occasionally a night-long exchange of fire would occupy the Maand their elusive attackers. rines Through August and September the number of such incidents declined steadily as the division's units became less vulnerable. The Communists showed no disposition toward attacks on the main Marine positions, but such costly attacks were unnecessary. The same purpose of speeding the decision to withdraw the Marines was accomplished by harrassing actions, and without the risk of all-out retaliation.

In effecting a reorganization of its positions, the division returned the battalions of the 1st and 11th Marines in Peiping to their parent units in Tientsin. The 5th Marines (less 1/5) was reassigned to Peiping and the command, Peiping Marine Group, was dissolved. The 1st Battalion, 5th, continued its vear-long association with Tangku and remained responsible for the security of the port and its warehouses and supply dumps. In like manner, after pulling in its outposts, the 7th Marines continued to hold the American installations in Peitaiho and Chinwangtao, a job that had occupied the regiment since the initial landings in China.

The last relief of Marine rail guards by Nationalist troops took place on 30 September. The event also marked the completion of moves which saw the concentration of division units in three main areas-Peiping, Tientsin-Tangku, and Peitaiho-Chinwangtao. With the ending of its responsibility for ensuring coal delivery to Chinwangtao for shipment, Marine Forces, China, had only four residual missions: (1) to protect U. S. property, installations, and personnel; (2) to maintain such detachments in port areas as were necessary for its own support; (3) to guard only those routes and means of communica-

⁶ 1st MarDiv G-1 Rpt, Jul46, dtd 5Aug46 in 1st MarDiv WarD, Jul46.

⁷ CG, 1st MarDiv ltr to ComSeventhFlt, dtd 7Aug46, Subj: Defense of the RR Line from Tientsin to Chinwangtao (HQMC S&C Files, FRC, Alex).

tion necessary for its own support; and (4) to assist and provide logistical support for U. S. Army activities of Executive Headquarters.

While the ground elements of the division were regrouping, the wing made two changes that reflected the altered nature of Marine operations in China. On 22 September, the wing service squadron, which had acted as a personnel clearing center at Tsangkou Field for almost a year, moved to Changkeichuang Field outside Tientsin to relieve headquarters squadron of maintenance, housekeeping, and transportation details. On 15 October, VMO-6 was detached from 3/4's command and moved to Tientsin to provide additional reconnaissance aircraft to cover supply trains bridging the gaps between Marine garrisons and to scout the immediate vicinity of American defensive positions. Both transfers were made entirely by air.

During this period of change, the last two general officers who had made the original landing completed their China duty. On 26 August, General Worton was relieved as ADC by Brigadier General Alfred H. Noble, and on 18 September, Major General Samuel L. Howard relieved General Rockey in command of the division. Rockey's new post was Commanding General, Department of the Pacific, and Worton took command of Marine Garrison Forces, Pacific, in succession to Noble.8 Howard, a Chinaduty veteran who had commanded the 4th Marines in Shanghai in 1941, acted quickly to forestall any thought by the

Chinese that a change of command meant a change in Marine purpose. In a public statement addressed to the people of North China, he stated:

The U.S. Government's announced policy is the promotion of peace and harmony in China. General George C. Marshall and the members of his Executive Headquarters are working toward that end.

The U. S. Marines have no part in the establishment of our nation's policy. We are an organization whose traditional duty is to support and uphold that policy and to protect American lives and property in any part of the globe. We are in China to carry out the directives of our State Department or those of General Marshall. This we propose to do.9

The Communist attitude toward the Marines did not soften in any way with the withdrawal of the Americans from railroad and mine outposts. General Howard's assumption of command was greeted with an incident as serious as that at Anning in what it portended—a well planned raid on the Division Ammunition Supply Point at Hsin Ho six miles northwest of Tangku. The supply point was laid out along the edge of a large oval almost two miles across on its long axis and just over a mile wide on the short; the area enclosed was marshy ground. A barbed wire fence, a motor road, and eight sentry towers ringed the oval; the ammunition was disposed in tented piles between the towers. During the summer of 1946, this ammunition supply seemed an irresistible lure to many individuals and small groups which attempted to steal from it. Sentries were frequently fired

⁸ General Officer Biographies (SubjFile, HistBr, HQMC).

^{*}North China Marine (Tientsin), 28Sep46, p. 1.

upon and their return fire drove off several raiding parties bent on getting at the contents of the tents inside the barbed wire. The last such incident happened on 4 September and then a lull occurred which set the stage for a determined effort by the Communists to make a sizeable haul.

At about 2200 on 3 October, a sentry at the ammunition point's Post 3, which was nearly a quarter of a mile from the guard house, discovered a large group of Chinese just outside the perimeter wire. When he approached to investigate, he was fired upon and, after an exchange of shots, ran to the sentry tower to call in an alarm. While he was phoning, a raiding group cut through the wire, entered one of the tents, and began carrying off ammunition boxes. The sentry's rifle fire failed to stop the thieves.

A strong covering party of the raiders, from positions in the fields adjoining the ammunition point, opened a heavy fire on a truck carrying men of the guard to the aid of the sentry. Before the Marines could reach Post 3, they were forced to dismount, take cover, and build up a firing line, while the remainder of the guard, 52 men in all, came up and joined the fight. Gradually the firing from the fields died away and when a reinforcement of 100 men of 1/5 from Tangku arrived at 2300 the Chinese had disappeared. Machine guns and mortars were set up and searching fire by flare light was delivered for several hours to discourage any repetition of the raid. At dawn were thoroughly the nearby fields searched; one dead and one wounded Communist soldier were found and 11

cases of rifle ammunition and grenades were recovered. An inventory showed 32 cases of pistol, carbine, and rifle ammunition were missing. Papers on the dead man and interrogation of the prisoner identified the raiding group as a 200-man company from the Road Protecting Battalion of the 53d Communist Regiment; the unit had come from an area about 35 miles north of Tangku in a day's hard marching.

The Communists withdrew as rapidly and as secretly as they had come. Aerial reconnaissance did not spot them or the donkey carts they had brought with them to carry away the ammunition. The raid was well planned, well executed, and but for the prompt reaction of the Marine guards might have been even more successful. The strengthened security precautions taken at Hsin Ho as a natural result of the raid did not discourage the Communists from attempting further attacks. but they helped delay a return engagement until spring.

WITHDRAWAL FROM HOPEH 10

Almost as the last shots were dying away at Hsin Ho, General Marshall was reporting to President Truman that he felt he could no longer be useful in China as a mediator. Neither side was willing

¹⁰ Unless otherwise noted, the material in this section is derived from 1st MarDiv WarDs, Oct46-Jun47; 1st MAW WarDs, Oct46-Jun47; Raid on DivAmmoPt at Hsin Ho, 5Apr47, encl A to 1st MarDiv G-2 PeriodicRpt No. 52, dtd 8Apr47; U. S. Relations with China; Military Situation in the Far East; Harry S. Truman, Years of Trial and Hope—Memoirs, v. II (Garden City, N. Y.: Doubleday and Company, Inc., 1956).

to honor its truce agreement nor to make any concessions which would materially weaken its position. The fires of hatred fanned by years of bitter civil strife could not be quenched by negotiations. An American reporter categorizing the attitude of the Communists and the Nationalists at this time aptly summed up the situation: "Each side is convinced of the insincerity of the other. Each side is convinced that the enemy aims only at its destruction. And each side is right." ¹¹

Unwilling to admit failure whenever the barest glimmer of hope for peace remained, Marshall continued to try to bring the two sides together during the remainder of the year. His efforts were fruitless. Finally, on 3 January 1947, President Truman directed Marshall's recall for consultation and on the 7th, as the general was preparing to leave China, announced Marshall's nomination as the next Secretary of State. In evaluating the Marshall mission, the President commented:

... it is important to bear in mind that even before he left for China there already existed a formal agreement in writing between the Central Government and the Communists to work toward national unity. This is the agreement that was brought about previously with the assistance of Ambassador Hurley when he headed our diplomatic mission to China, and had this not already been in existence I would not have sent Marshall to China.¹²

General Marshall issued a strongly worded personal statement as he left

China which outlined his views on the reason for failure of the negotiations leading toward peace and coalition government. On the Nationalist side he laid most of the blame on a "dominant group of reactionaries" in the Kuomintang who believed "that cooperation by the Chinese Communist Party in the government was inconceivable and that only a policy of force could definitely settle the issue." 13 While he recognized the existence of an even more powerful and doctrinaire group among the Communist leaders who would not compromise their views, Marshall stated that he considered that there was "a definite liberal group among the Communists, especially of young men who have turned to the Communists in disgust at the corruption evident in the local governments-men who could put the interests of the Chinese people above ruthless measures to establish a Communist idealogy in the immediate future." 14

The American representative recognized, however, that many knowledgeable people disagreed entirely with his thesis, holding that Communist party discipline was so rigid that it could not condone the existence of divergent viewpoints. Marshall advocated as a solution to the China crisis the assumption of leadership by liberals in the Central Government and in independent minority parties. In the context of his remarks, it is apparent that he had few illusions that what he recommended would occur.

¹¹ Harold J. Noble, "Should We Pull Out of China," *The Saturday Evening Post*, v. 205, no. 13 (28Sep46), p. 19.

¹² Truman, op. cit., p. 92.

 $^{^{13}}$ Quoted in *U. S. Relations with China*, p. 687.

¹⁴ Ibid.

While American efforts to bring about peace in China were reaching a final peak of frustration and disappointment, the role of the Marines was undergoing a sharp reappraisal. The mission of assistance and support to American-sponsored activities of Executive Headquarters was the prime reason for the continued presence of the 1st Marine Division in North China. As it became increasingly apparent that a complete collapse of truce negotiations was in the offing, plans were laid for the withdrawal of all Marine units from Hopeh. Guam, which was being developed as the principal forward base of FMFPac, was originally designated the redeployment point for the entire division, but later plans provided for gradual reduction of forces with some outfits slated for Guam, others for the west coast, and a few aviation units headed for Hawaii. The first major move was ordered from Washington and called for the return of the 7th Marines (Reinforced) directly to the States.15

A division operation plan incorporating this decision was issued on 2 December. All troops were scheduled to ship out from Chinwangtao. Before the month's end, the 7th Marines was directed to disband the reinforcing companies of the division service and support battalions which had been attached to it during most of the China tour of duty. Those men eligible for return on the basis of their time overseas were incorporated in the regiment's ranks; recent replacements were transferred

to units remaining in China. Two artillery battalions, 3/11 and 4/11, and VMO-6 were attached to the regiment for the return voyage. A small rear echelon was charged with the responsibility for disposing of all U. S. property in the Chinwangtao-Peitaiho area. To provide security while American troops and supplies were being shipped from Chinwangtao, a guard detachment of two companies from 1/1 was sent to the KMA port town on 28 December. The 7th Marines embarked and sailed on 5 January, reporting to FMFPac for operational and administrative control.

Sailing with the regiment but bound for Ewa on Oahu was the ground echelon of VMF(N)-533. In December, the flight echelon of the squadron had flown its night fighters to Guam via Shanghai, Okinawa, and Iwo Jima; from Guam the planes were shipped the rest of the way to Ewa. Eleven days after the VMF-(N)-533 aircraft staged through Okinawa, the Corsairs of VMF-115 were flown to the island to pick up the carrier Tarawa as a transport to Ewa. This cut in MAG-24 strength was ordered on 23 December as a part of a further reduction of Marine Forces, China, which saw the departure of the remaining units of the 11th Marines for Guam.

Heavy icing conditions at Taku Bar and in the Hai River made it necessary to use Chinwangtao as the shipping point for troops ordered out on 23 December also. The 1st Tank Battalion, less Company B which remained attached to the 1st Marines and Company C which had been disbanded by the 7th Marines, left for Guam with the division artillery regiment on 18 January. The

¹⁵ Gen Alexander A. Vandegrift ltr to Maj-Gen Samuel L. Howard, dtd 29Nov46 (Vandegrift Personal Correspondence File, HistBr, HQMC).

ground echelon of VMF-115 sailed at the same time for Ewa.

For a short while in December, Marine combat units were leaving China as Army dependents arrived. General Marshall had approved the sending out of the wives and children of personnel attached to Executive Headquarters before the truce reached its final stages of disintegration. As a result, dependents began arriving at Tangku in August and were escorted to Peiping by Marine train guards and covering flights of OYs. A sizeable shipload arrived on 14 November, but the situation was such that many of these people were sent home on 23 December when another dependent ship arrived. Thereafter the civilian traffic was all one way-homebound. Many dependents bound for Peiping never got off the ships they arrived in.

Some Marine officers and senior NCOs who were normally entitled to have their dependents with them at peacetime overseas stations were quite anxious to have their families join them in China. When the matter was first seriously considered in the summer of 1946 after the Navy had approved the idea in principle,16 General Rockey recommended strongly against its adoption for forces in Hopeh. Aside from the obvious danger from Communist action, he felt that the personnel and military situation was too fluid, that suitable housing was not available, and that there was a significant danger to the health of women and children exposed to a wealth of strange diseases.¹⁷ Before he left China, however, Rockey endorsed the idea of sending Marine dependents to Tsingtao since its geographic situation permitted quick evacuation and close-in naval support, while the health and housing picture was considerably better than it was in Tientsin and Peiping. 18 On 29 November, the Commandant wrote to General Howard that he was ready to recommend to the Secretary of the Navy that dependents be sent out to China as soon as the troop list was firm.¹⁹ Marine families actually began arriving at Tsingtao in late fall, following by several months the arrival of the first dependents of Navy men stationed at the port.

The Department of State made its formal announcement of the end of American participation in the activities of Executive Headquarters on 29 January. The stay of the 1st Division units in Hopeh was tied to the evacuation of American personnel and property from Peiping. In a new operation order issued on 3 February, the division was directed to provide tactical and logistical support to the Army's Peiping-based forces until their withdrawal was completed and at the same time to finish preparations for its own departure from China. The 1st Marines in Tientsin and the 5th in Peiping and Tangku were ordered to provide train guards, rescue parties, and motor convoys as needed in addition to routine security detachments. One battalion of the 1st Marines was to be ready to fly to Shanghai on six hour's notice, a requirement which reflected the fact

¹⁶ CNO disp to CinCPac, dtd 1Jun45 in CinCPac WarD, Jun46, encl (B) (OAB, NHD).

¹⁷ Rockey comments.

¹⁸ Rockey interview, 14-15Apr59.

¹⁶ Vandegrift ltr to Howard, dtd 29Nov46, op. cit.

that the few Army and Navy units left in the central Chinese city were not organized or equipped to protect American lives and property.

Training was the keynote of China duty for the ground elements of General Howard's command during the waning months of the Marines' stay in Hopeh. Between the fall of 1946 and the spring of 1947, there was a steady but slow rise in the reported combat efficiency of the various elements of the division, but the lack of opportunity for large unit maneuvers and amphibious practice put an effective ceiling on efficiency ratings. By April only the medical and motor transport battalions, whose duties were roughly the same in war and in peace, reported percentages of combat efficiency as high as 75 percent: the remainder of the division hovered around the 50 percent mark and the infantry regiments hung at 40 percent.20

The situation in the 1st Wing was somewhat better since the pilots were able to maintain flying proficiency. The requirements for patrol flights were sharply curtailed, however, by the fold-up of Executive Headquarters and the consolidation of Marine positions. In December, VMF-211 got in three weeks of gunnery practice over the sea off Tsingtao while it was temporarily based at Tsangkou Field, but in general fighter pilots had little opportunity for combat training. As far as the crews of VMR-153 were concerned, there was no discernible letup in the heavy schedule of

operations that they had met since the transport planes first reached North China. In late February, at Seventh Fleet order, the squadron began dropping UNRRA supplies, mainly clothing and medical items, in Communist territory in western Hopeh.²¹ By 27 March when this mission ended, three-quarters of a million pounds of relief supplies had been air dropped.

Marine transports were sent Tsinan on 3 March to evacuate 17 American and foreign civilians threatened by fighting between CNA and Communist troops. This particular type of rescue mission was to become more and more a part of the VMR-153 routine as its stay in China continued and the civil war situation grew less and less favorable to the Nationalists. The decision as to what aviation units were to remain in China after the withdrawal of the 1st Marine Division (Reinforced) had been made in Washington by March and ubiquitous transport squadron the headed the slim list of units scheduled to base at Tsangkou where a new command, Aircraft, Fleet Marine Force, Western Pacific (AirFMFWesPac), was to be organized.

Colonel John N. Hart, the chief of staff of the wing, was assigned duties as commanding officer of the new organization which was to be a part of

²⁰ CG, 1st MarDiv serial O1A12647 to CG, FMFPac, dtd 5May47, Subj: ReadinessRpt of FMF, (Ground) Units (Unit HistRpt File, HistBr, HQMC).

²¹ The Seventh Fleet commander noted that these supplies were arranged for by negotiations at Nanking between Communist, Nationalist, and U. S. representatives. They were intended for "relieving nonmilitary inhabitants, non-Communist inhabitants in dire straits." Admiral Cooke stated that "it was later found that the Chinese Communist Army appropriated and put to its own use all the medical supplies. . . ." Cooke ltr.

the over-all Marine command to be activated at Tsingtao-FMFWesPac. The wing issued the operation order for the withdrawal of its units on 25 March as a preliminary part of the 1st Division's similar inclusive plan which was published on 1 April. In addition to VMR-153, one fighter squadron (VMF-211), a headquarters squadron (formed from the wing service squadron), and the air base detachment already at Tsangkou were included in Hart's command. The pilots of VMF-218 began flying their ships to Shanghai via Tsingtao on 26 March and completed a further move to Okinawa by the 30th. From Okinawa the Corsairs picked up a carrier for transport to Guam.

Guam was to be the next base for the wing and for MAG-24, and the planes and men of the headquarters and service squadrons moved to the Marianas in April. The advance CPs of the wing and group opened on Guam on the 24th. The rear echelon of MAG-24 closed out all Marine facilities at South Field by 9 May and headed for Guam; with its departure all scheduled flights to Peiping ceased. While the 1st Marine Division remained in China, a few transports of VMR-153 and six fighters of VMF-211 remained at Changkeichuang Field, which was serviced by an air base detachment. Regular flight operations from the field did not end until 19 June.

The final plan for the withdrawal of the 1st Marine Division ground elements was preceded by several minor moves which anticipated the deployment ordered on 1 April as had the 1st MAW plan. On 10 March, Company B of the 1st Pioneer Battalion was sent to Guam to assist in camp construction activities for the 1st Brigade which was slated to be based on the island. Brigadier General Edward A. Craig, who had relieved General Noble as ADC at the turn of the year, was the commander designate of the new unit.²² On the 17th, Company E of 2/1 was ordered to Tsingtao to augment 3/4 so that the reinforced battalion could relieve all seamen guards at naval installations. At the same time the 1st Reconnaissance Company was sent to Chinwangtao to relieve the one 1st Marines company still on duty with the guard detachment at the port.

Essentially, the division's withdrawal plan, which was to take effect on the departure of the last elements of the Army's headquarters group from Peiping, divided the division into four detachments. The Marine ground units detailed to FMFWesPac included the 1st Marines, less its Weapons Company and 1/1, and company-sized attachments from the division's headquarters, service, engineer, medical, and motor transport battalions. Similar attachments of division supporting troops were added to the 5th Marines which was scheduled for Guam as the infantry component of the 1st Brigade. The headquarters companies of FMFWesPac and of the 1st Brigade were to be formed by redesignating the Headquarters and Service Companies of the 1st and 5th Marines. A rear echelon consisting of the 7th Service Regiment and 1/1 was directed to dispose of all U.S. property in the area occupied by Marines before withdrawing. All remaining elements of the divi-

²² Gen Alexander A. Vandegrift ltr to LtGen Allen H. Turnage, dtd 12Feb47 (Vandegrift Personal Correspondence File, HistBr, HQMC).

sion were ordered to Camp Pendleton to join units then stationed there and to rebuild others to form a new 1st Marine Division.

During this period when the division withdrawal plan was just getting underway, the Communists made their most punishing attack against the Marines. Again the ammunition point at Hsin Ho was the target, and by all indications the raiding force was the same one that had hit the point in October. (See Map 36.) Ironically, the Marine guards were close to the end of their task when the Communists struck. The 7th Service Regiment had nearly finished the process of separating the serviceable ammunition from the stocks and shipping it out of China. Much of what remained was useable but unstable or in poor condition. Although no decision had been made as yet to turn over this ammunition residue to the Nationalists,23 the prospect that this might be done was obvious and may have triggered the attack.

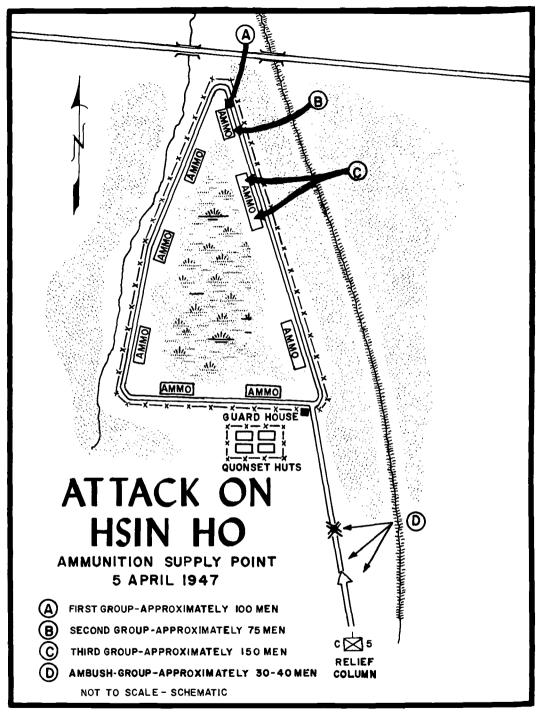
Following the October raid, the layout of the supply point had been altered from an oval to a more regular triangular shape, with the long axis toward the north. The ammunition was grouped in eight dump areas along the triangle's legs, a pair two miles in length and a shorter side a little over a mile long. At the northern apex, the point most distant from the guardhouse, was a twoman sentry post. Several other fixed posts were placed at strategic points along the perimeter and jeep patrols checked the open stretches between. The

security system was adequate to discourage thievery and to hold off the attacks of small raiding groups until reinforcements could arrive from Tangku, but it was not designed to cope with an attack by a force estimated at 350 well-armed men.

At about 0115 on 5 April, a bugle call sounded from the fields adjacent to the northernmost sentry post and a fusilade of rifle and machine gun fire burst out of the night directed at the Marines. The two sentries returned the Communist fire for about 10 minutes before they were killed. Two separate bodies of raiders then penetrated the northern dump, their action evidently a diversion for a stronger and heavier attack which took place farther down the eastern side of the ammunition point. The target of this attack was a dump area containing artillery and mortar ammunition and fuzes. The Communist fire emptied a patrol jeep, killing all three occupants, and drove back the other sentries as well as the men from the main guard coming to their rescue. Eight more Marines were wounded in the exchange of shots.

As soon as word was received in Tangku that the Hsin Ho point was under attack Company C of 1/5 was dispatched to the scene. The Communists were ready for them. At 0200, as the self-propelled 105mm howitzer leading the relief column reached a narrow point in the road near Hsin Ho, it was disabled by a land mine and blocked the way. Immediately, the Marine vehicles following, a jeep and two trucks crowded with men, were subjected to an intense fire coming from an irrigation ditch only 40 yards east of the road. Under cover of

²³ MajGen Samuel L. Howard statement of 30Apr47, in *North China Marine* (Tientsin), 3May47, p. 1.



MAP 36

T. L. RUSSELL

this fire, two waves of Communist soldiers rushed forward and threw grenades at the Marines who had taken cover behind the trucks and were firing back. The Communists, a group of 35–40 men, then pulled back to the ditch and kept up a brisk exchange for another 15 minutes before they were driven off. Eight more Marines were wounded in this well-planned ambush.

By this time the main body of the raiders was withdrawing, leaving behind six dead and taking an estimated 20-30 wounded with them. showed that six to eight carts and a number of pack animals carried full loads of ammunition out of the dump but no accurate count of what was lost could be taken since the Communists blew up the remnants of the piles they had stolen from. A rear guard composed of the raiders who had hit the northern dump area furnished covering fire until 0300 when the last of the Communists drew off. Again, as in the first Hsin Ho attack, the Communists got away undetected.

Heavy punitive columns from 1/5 and planes from VMO-3 and VMF-211 were on the trail at dawn but the only Communists sighted were those who had died in the attack. The raiders and their booty, ammunition and fuzes which could be made into mines, were able to reach a ferry across the Chin Chung River eight miles north of Hsin Ho and disappear on the other side into a maze of farming villages and fields.

The unsatisfactory ending of the second Hsin Ho attack was a grim reminder of the handicaps under which the Marines operated in North China. The initiative rested with the Communists, who attacked when and where they pleased, secure in the knowledge that once they struck and ran they were safe from effective reprisal hidden among the thousands of villagers within a short distance of any Marine post.

As a matter of expediency, before the month of April was out the ammunition point was being guarded by Nationalist troops. The transfer had little element of formality; "it was more a walking away from the ammunition than a turnover." 24 Only a small detachment from 7th Service Regiment which was cleaning up the last stocks of serviceable ammunition remained at Hsin Ho and these men were withdrawn to Tientsin on 15 May.25 At virtually the same time in Tsingtao, the Nationalists began acquiring similar stocks of American ammunition declared unserviceable by boards of survey. The ammunition was dumped in small quantities in revetments near Tsangkou Field after the local CNA commander was informed of the intention to do so. Naturally enough, the ammunition quickly disappeared.26

Marine activities in Hopeh gradually shut down and centered in Tientsin as the division withdrew on schedule. The last motor convoy carrying 5th Marines gear cleared Peiping on 12 May, and on

²⁴ Ibid.

²⁵ 7th ServRgt WarD, May47.

²⁶ ComNavWesPac ltr serial 0002640-07 to CNO, dtd 16Sep47, Subj: Rpt of Ammo dumped by FMFWesPac at Tsingtao, China 19May-13Sep47 (ComNavWesPac File, FRC, Mech). The decision to dump the ammunition in this fashion was recommended by Admiral Cooke, and approved in Washington during a conference in early February 1947, which was attended by Admiral Cooke and Secretary of State Marshall. Cooke ltr.

the same date the regiment (less 1/5) sailed for Guam. On the 20th, the 1st Marines departed for Tsingtao, leaving 1/1 as the guard force for the rear echelon. The port of Tangku's garrison was secured when 7th Service Regiment withdrew its naval detachment, the successor to GroPac-13, to Tientsin, and 1/5 followed the rest of its regiment to Guam on the 24th. For a few days, the only Marines in Hopeh stationed outside of Tientsin were at Chinwangtao, but Communist attacks on the railroad at that port soon prompted their withdrawal.

The Communist drive on Chinwangtao was in sufficient strength to threaten the CNA perimeter positions, and Nationalist gunboats fired over the Marine camp on one occasion to beat back attacks on the railroad.27 Between 22-24 May, 79 U.S. and European civilians were evacuated from Peitaiho by Marine OYs and Navy landing craft. On the 26th, the Marine guard detachment, the 1st Pioneer Battalion which had taken post in late April to relieve the reconnaissance company, boarded LSMs and left for Tientsin. The Communist attack proved to be only the most serious of a long series of attempts to disrupt rail traffic in the vital corridor to Manchuria, and the Nationalists were able to retain their hold on Chinwangtao.

The remainder of the division shipped out for the States and Guam during the first weeks of June. The only threat to the orderly withdrawal procedure was a report received on the 18th that the Communists intended to attack Tangku. To counter this action, a rifle company at Tsingtao was alerted for airlift to

Tientsin to reinforce 1/1. The threat failed to materialize and the division headquarters battalion and attached units sailed for San Diego on 20 June. At midnight on the 19th, Lieutenant Colonel Frederick L. Wieseman, commanding the division rear echelon, reported by dispatch to the Commanding General, FMFWesPac, for operational control.

FLEET SUPPORT 28

The troop strength of Fleet Marine Force, Western Pacific, was settled early in 1947 at an interdepartmental conference in Washington in line with the State Department view "that the number of United States armed forces ashore in China should be maintained at the minimum compatible with United States interests." 29 The command drew its name from the altered title of Seventh Fleet which had been redesignated Naval Forces, Western Pacific in January. Named to head FMFWesPac, which was activated on 1 May, was Brigadier General Omar T. Pfeiffer, who had served under Admiral Cooke as Fleet Marine and Planning Officer since January 1946.30

The basic organization of General Pfeiffer's command included a force headquarters and service battalion, two infantry battalions, the 12th Service

²⁷ 1st MarDiv G-2 PeriodicRpt No. 59, dtd 27May47.

²⁸ Unless otherwise noted, the material in this section is derived from: FMFWesPac WarDs, May-Aug47; AirFMFWesPac WarDs, May-Aug47; 7th ServRgt WarDs, May-Sep47; 12th ServBn WarDs, May-Aug47.

²⁹ SecState ltr to SecNav, dtd 23Jul47 (Com-NavWesPac S-A-14 File, FRC, Mech).

 $^{^{\}rm 30}$ MajGen Omar T. Pfeiffer ltr to CMC, dtd 19Oct61.

Battalion, and AirFMFWesPac. Its strength at the end of May after all its elements had joined was 279 officers and 3,747 enlisted men. Administratively, the air elements remained a part of 1st MAW with operational control resting with General Pfeiffer. In the case of the service battalion, the same situation applied although the phrasing vested "military command and coordination control" in FMFWesPac and retained "management and technical control" in Service Command, FMFPac, 31

In the absence of a regular artillery unit, FMFWesPac was reinforced by enough officers and men to form the nucleus of a provisional artillery organization with two six-gun 105mm howitzer batteries. Five officers and 16 men were added to the force as a tactical head-quarters, and one rifle company in each infantry battalion was augmented by 3 officers and 22 artillerymen. These reinforced companies were commanded by artillery majors with infantry captains as executive officers. The battalions were commanded by colonels with lieutenant colonels as executives.³²

FMFWesPac was ordered to continue the principal mission executed by 3/4 and its predecessors of furnishing security for American naval installations. In alternate months, each of the two infantry battalions was to furnish all the guard details needed for wharfs and warehouses, barracks and headquarters, and ammunition dumps and motor pools. One company, initially E of 2/1, was assigned to the air base guard for sev-

eral months at a time. The force's lone tank platoon was permanently stationed at the field as part of its defenses.

addition to its guard duties, FMFWesPac had a mission of providing emergency protection for American lives and property in Tientsin, Nanking, and Shanghai. The three cities contained the majority of Americans in China on government business, aside from the sizeable contingent at Tsingtao. The protective requirement was temporary in nature as far as the 1.900-man division rear echelon at Tientsin was concerned: its planned departure date was set for the end of August. At the Chinese capitol of Nanking, there were 1,240 military and diplomatic personnel and their dependents and at Shanghai were another 1,700. Besides these official representatives, more than 4,500 American nationals were in China on private business and the number was steadily increasing.

Airlift was the means of accomplishing the quick reinforcement intended by FMFWesPac orders. The infantry company at Tsangkou had to have a rifle platoon ready at all times for lift on an hour's notice. One of VMR-153's R5C transports stood by on the same alert. On six hour's warning, all of 2/1 had to be prepared to lift from Tsangkou in the squadron's transports. In surprise practice alerts undertaken during the summer, the ready platoon was aloft in half an hour and seven plane loads of infantrymen were airborne in less than an hour. On the departure of 2/1, 3/4 was to undertake all security commitments, including those at the airfield, assisted by bluejackets trained in interior guard duty by the Marines.

^{31 12}th ServBn WarD, May47.

³² Encl (A) to CMC serial 03A5947, ca. 15Apr47 (ComNavWesPac A-1 File, FRC, Mech).

The addition of a second infantry battalion to the units at Tsingtao was made in part so that a realistic program of amphibious training could be scheduled. By alternating months of guard and training, both battalions were able to increase combat efficiency appreciably. All summer long, small unit practice for amphibious exercises planned for the fall was the daily routine of the battalion in training. An important adjunct of this improved program was the instruction given ships' landing forces in the tactics and techniques of land combat. One or two ships of Admiral Cooke's forces were detailed each month for this training which was conducted as a regular activity of FMFWesPac.

No amount of planning or training, however, could overcome Tsingtao's most serious deficiency as a site for amphibious exercises. There was no safe impact area for live firing in support and execution of a landing, and no room for maneuver ashore in the heavily cultivated countryside. Fields used by the Marines in cold weather for extended order training were denied them as soon as the spring thaws allowed crops to be planted. The city's food supply was too critical as a result of the Communist economic blockade to permit the leasing of arable land for troop use.

The problem of a suitable area for training did not plague the fighter squadron at Tsangkou as much as it did the ground units it was to support. In June, 17 pilots of VMF-211 went to Guam for ten days training in naval gunfire spotting techniques. While these men were gone, a like number of VMF-218 pilots from Guam took their place to maintain the state of readiness. The

sea off the port of Tsingtao was available as a firing range, and in mid-August VMF-211 was able to practice strafing and dive and glide bombing in attacks on a Japanese destroyer sailed to the area as a target. Later in the month, the squadron flew combat air patrol for fleet units maneuvering off Tsingtao.

Heavy weather dogging these exercises was responsible for the loss of three Corsairs. The pilots of two were recovered quickly, one from the sea and another from a friendly sector of the Tsingtao countryside; the third pilot was taken by the Communists when he landed out of gas on the south shore of Shantung Peninsula. His plane was sighted on 28 August, and a landing party sent ashore to destroy it and find the fiver exchanged fire with local Communists as it withdrew. Fifteen days later the pilot was returned unharmed, but only after lengthy negotiations, the submission of a letter explaining the incident from Admiral Cooke, and the payment of \$1,000 plus medical supplies as compensation for damages supposedly sustained by the Communists.33

The status of VMR-153 as the oddjob and workhorse squadron of Marine air in China was not in any way changed by its assignment to AirFMFWesPac. Courier flights to Tientsin were made twice weekly after 20 June to expedite the withdrawal of the division rear echelon; Changkeichuang Field was manned by a liaison detail from 7th Service Regiment during landing and takeoff. Nanking and Shanghai were

³³ Capture comments, p. 6. Admiral Cooke commented that he directed that "there would be no ransom and no apologies" in the negotiations for the release of the flyer. Cooke ltr.

stopping points in a regular schedule of transport and cargo flights which maintained physical contact between the major American bases in China. The squadron continued to perform chores outside the common military pattern, and on 28–29 August it flew 218 Germans from Tsingtao, Canton, and Tientsin to Shanghai where they boarded a repatriation ship. The former enemy nationals were not wanted in China by the Central Government, and the U. S. State Department cooperated in arranging their transport.

August was the time of departure. General Pfeiffer completed his tour of overseas duty. having established FMFWesPac as a flourishing command. Brigadier General Gerald C. Thomas, the former Director of Plans and Policies. Headquarters Marine Corps, relieved him.34 At the same time, Colonel Hart relinquished command of AirFMFWes-Pac to Colonel Frank H. Lamson-Scribner. The 1st Battalion, 1st Marines, at Tientsin mounted out for the States on 27 August, its destination Camp Pendleton and the 1st Marine Division. The remainder of the rear echelon, its task completed, boarded ship by 30 August and sailed for Guam. On 12 September, Lieutenant Colonel Wieseman reported with 7th Service Regiment to the 1st Brigade and at the end of the month the regiment was officially disbanded.

The withdrawal of these Marine units from Hopeh marked the end of 25 months of difficult, sometimes hectic service. Tsingtao now became the focus of attention, but duty in the Shantung

port continued to have a different aspect than that which prevailed in the north. In many senses, during the remainder of its existence FMFWesPac repeated Marine history. Its actions paralleled those performed by the expeditionary and garrison forces in the China of the prewar era. As an arm of the fleet ashore, it provided security for American nationals in danger when the civil war's tide turned overwhelmingly against the Nationalists.

A LOSING CAUSE 35

By the summer of 1947, the Communists had their Nationalist opponents dead in their sights. A mounting series of offensives in Manchuria cut off and annihilated or captured CNA outpost garrisons. Lines of communication between major cities were severed and permanently blocked. In less than six months the Nationalists were effectively isolated in several large garrison areas. In order to shake loose from Communist nooses which were slowly tightening, the Nationalists had either to reinforce their armies strongly and take the offensive or to consolidate positions quickly to conserve men. They did neither.

The weak reinforcements sent were dissipated ineffectually, and hundreds of thousands of men were tied to the defenses of cities whose retention added little or nothing to Nationalist military or economic strength. It was evident that few leaders in Nanking appreci-

³⁴ General Officer Biographies (SubjFile, HistBr, HQMC).

³⁵ Unless otherwise noted, the material in this section is derived from: U. S. Relations with China; Liu, Military History of China; Wedemeyer, Reports; Rigg, Red China's Hordes.

ated the truth of the Communist battle philosophy espoused by one of Mao Tsetung's commanders: "When you keep men and lose land, the land can be retaken; If you keep land and lose soldiers, you lose both." 36

Vividly illustrative of the Communist viewpoint was their reaction to a CNA drive to capture the Red capital at Yenan. Rather than tie themselves to position defenses, Mao Tse-tung's forces faded before the advance and let the Nationalists take the remote Shensi city. The victors then were exposed at the end of a long and vulnerable supply line and became besieged instead of besiegers. Similarly, Nationalist advances in Hopeh and Shantung, which included the capture of Chefoo in October, were hollow successes. The attack objectives were cities, not soldiers, and the attacking forces soon settled into a sit-tight defensive pattern to protect their prizes and withered as fighting units.

The deterioration \mathbf{of} Nationalist morale was compounded of many factors. American military observers noted a significant loss of popular support for the Nationalists among the war-wearied people, and Chiang's soldiers in return evidenced little regard for the natives of Manchuria and North China. Many of the men in the CNA ranks were from southern and central provinces and had not seen their homes or families for years; there was no rotation plan for veterans. Inflation robbed the soldier's meager pay of any value, and

an incredibly inept supply system often left him on short rations, with ailing equipment, and too little ammunition. To top the dismal picture, the military hierarchy in Nanking kept changing senior field commanders; the rate of turnover was high early in 1947 and soared higher as reverses mounted. In all save a few cases, proven combat leadership was subordinated to political considerations in making appointments.

The situation was so black that American leaders were in a quandary as to just what their future policy toward China should be. In May 1946, General Marshall had determined that the Communists and Nationalists were not cooperating to establish peace and a coalition government as they had promised, and he had been instrumental in imposing an embargo on U.S. arms shipments to the Central Government. This cut-off of munitions supply to the Nationalists lasted a year and the results were felt sharply in the fighting in the latter part of 1947. The 6,500 tons of ammunition turned over to the CNA by the Marines at Hsin Ho and Tsingtao between April and September was a helpful measure, but little more than a stopgap. The Communists, aided by the huge quantities of Japanese munitions handed over to them by the Soviets and by their own increasing captures of Nationalist weapons and ammunition, fared better on the arms supply front than their adversaries.

In July, at the request of President Truman and Secretary Marshall, General Wedemeyer headed a special mission to China to investigate and report

³⁶ Gen Liu Po-cheng, CG, Second Communist FldA, quoted in Rigg, *Red China's Hordes*, p. 31

on the situation as he found it.³⁷ He was asked to advise on what aid measures might be taken to bolster the Central Government and what would be the consequences if no assistance was given. For a month members of the mission visited China's major cities and talked with many prominent persons both in and out of Government. The report of the detailed survey and its conclusions were presented to the President on 19 September.

In his report, General Wedemeyer severely criticized the Central Government and its conduct of political, economic, and military affairs. He pointed out, however, that the U.S. had little choice but to support the Nationalists, since the Chinese Communists were furthering the aims of the Soviet Union in the Far East, and these aims were diametrically opposed to those of the United States and jeapordized its strategic security. Although Wedemeyer made a number of specific recommendations designed to remedy the situation, including increased American economic assistance and the institution of a United Nations-sponsored trusteeship of Manchuria, the crux of his feelings was summed up in an extract from the report's conclusions:

The only working basis on which national Chinese resistance to Soviet aims

can be revitalized is through the presently corrupt, reactionary and inefficient Chinese National Government.

The National Government is incapable of supporting an army of the size it now has in the field.

In order to preclude defeat by Communist forces, it is necessary to give the National Government sufficient and prompt military assistance under the supervision of American advisors in specified military fields.

American military aid to China should be moral, material, and advisory. It should be an integrated part of our world wide policy of military assistance to certain nations.³⁸

The Wedemeyer report was not made public after its presentation and the tone of urgency its recommendations contained was not translated into immediate action. Although Congress subsequently increased American economic and military aid and the military advisory groups in China were strengthened, the pace of this support did not match that at which the Nationalist fortunes declined.

The confused military picture at this critical point in the civil war was best explained by the man most responsible for its being—Mao Tse-tung. In a speech to his principal subordinates on 25 December 1947, the Communist leader laid out a ten-point path of conquest, a primer for the warfare that had gone before and the battles to come:

- (1). First strike scattered and isolated groups of the enemy, and later strike concentrated, powerful groups.
- (2). First take the small and middlesized towns and cities and the broad countryside, and later take big cities.

³⁷ When he was in Washington in February 1947, Admiral Cooke, in a meeting with President Truman, had proposed that "a commission composed of emminent members of high prestige, in the political field, the economic field, and the military field, be sent to China in the immediate future, and thoroughly explore the situation and make recommendation to the U. S. Government of what should be done." Cooke ltr.

 $^{^{38}}$ Quoted in U. S. Relations with China, pp. 813-814.

- (3). The major objective is the annihilation of the enemy fighting strength, and not the holding or taking of cities and places. The holding or taking of cities and places is the result of the annihilation of the enemies fighting strength, which often has to be repeated many times before they can be finally held or taken.
- (4). In every battle, concentrate absosuperior forces-double, triple, quadruple, and sometimes even five and six times those of the enemy-to encircle the enemy on all sides, and strive for his annihilation, with none escaping from the net. Under specific conditions, adopt the method of dealing the enemy smashing blows, that is, the concentration of all forces to strike the enemy's center and one or both of the enemy's flanks, aiming at the destruction of a part of the enemy and the routing of another part so that our troops can swiftly transfer forces to smash another enemy group. Avoid battle of attrition in which gains are not sufficient to make up for the losses, or in which the gains merely balance the losses. Thus we are inferior taken as a whole-numerically speaking-but our absolute superiority in every section and in every specific campaign guarantees the victory of each campaign. As time goes by we will become superior, taken as a whole, until the enemy is totally destroyed.
- (5). Fight no unprepared engagements; fight no engagements in which there is no assurance of victory. Strive for victory in every engagement; be sure of the relative conditions of our forces and those of the enemy.
- (6). Promote and exemplify valor in combat; fear no sacrifice or fatigue or continuous action—that is, fighting several engagements in succession within a short period without respite.
- (7). Strive to destroy the enemy while in movement. At the same time emphasize

- the tactics of attacking positions, wrestling strong points and bases from the enemy.
- (8). With regard to assaults on cities, resolutely wrest from the enemy all strong points and cities which are weakly defended. At favorable opportunities, wrest all enemy strong points and cities which are defended to a medium degree and where the circumstances permit. Wait until the conditions mature, and then wrest all enemy strong points and cities that are powerfully defended.
- (9). Replenish ourselves by the capture of all enemy arms and most of his personnel. The sources of men and material for our army is mainly at the front.
- (10). Skillfully utilize the intervals between two campaigns for resting, regrouping and training troops. The period of rest and regrouping should be in general not too long. As far as possible do not let the enemy have breathing space.³⁹

The complete Nationalist defeat presaged by Mao's pronouncement was more than a year and a half in the making. During that time, the American private and public stake in mainland China was wiped out, and the principal concern of U.S. officials became the nationals. safety of American primary mission of Naval Forces. Western Pacific in support of national policy eventually became the evacuation and protection during evacuation of Americans ordered from China.

³⁰ Mao Tse-tung, Turning Point in China (New York: New Century, 1948), p. 3, quoted in Liu, Military History of China; Quoted from the original press release of 1Jan48 in Rigg, Red China's Hordes, pp. 180-181. The two translations vary but not significantly; that in Liu has been used.

Withdrawal

STATE OF READINESS 1

For FMFWesPac, autumn of 1947 brought the harvest of a summer's hard training. On 30 September, BLT 2/1 made a full-scale landing near Tsingtao with simulated naval gunfire support and the overhead cover and dry-run bombing and strafing of VMF-211. In October, a battalion landing team built around 3/4 (newly redesignated the 3d Marines) completed a month-long course of ashore and affoat amphibious exercises with a similar landing. After this final phase of training for 1947 was completed, the Marine garrison settled down to a winter routine of guard duty and a renewal of the familiar pattern of training by progressive stages to maintain the amphibious competence of veterans and replacements.

The new 3d Marines, and its companion, the 1st Marines formed from 2/1, reflected the reorganization of FMFWesPac under new Marine Corpswide ground tables of organization which eliminated the infantry regimental level in brigade and division

and assigned the regimental titles to battalion-sized units. At the same time, the battalion level was done away with in division artillery regiments and batteries were grouped under regiment. The intent of the new setup was to provide the larger FMF commands with a flexible number of hard-hitting units patterned on the battalion landing teams of World War II. The new organizational theory found its principal impetus in the attempts of the Marine Corps to field the most fighting men it could garner despite severe budgetary pruning of its strength.²

Within FMFWesPac the number of changes made were relatively few. The artillery augmentation of both the 1st and 3d Marines was withdrawn to pare those organizations to the T/Os common to all FMF infantry battalions. A skeleton artillery headquarters was retained within the force headquarters and service battalion primarily for training purposes. In emergencies, the gunners needed to man the 105mm howitzers which were kept in Tsingtao would have to be flown or shipped in. Most reinforcing units of General Thomas' command were redesignated as elements of parent organizations in the 1st Marine Division, although administrative and operational control remained with FMFWesPac. The 12th Service Battalion was reorganized ac-

Unless otherwise noted, the material in this section is derived from: ComNavWesPac Semiannual Summary of NavForWesPac, 1Apr-30Sep48, dtd 22Oct48 (ComNavWesPac A-9 File, FRC, Mech); FMFWesPac WarDs, Sep47-Feb48; FMFWesPac G-1, G-2, G-3, G-4, and Air S-3 Rpts, Mar48 (S&C Files, HQMC), hereafter FMFWesPac StfRpts and following appropriate months, Apr-Jun48; Capture comments.

² "The New FMF," Marine Corps Gazette, v. 31, no. 5 (May47), pp. 10-15.

cording to a new logistical concept that gave units of Service Command, FMF-Pac, with headquarters in Hawaii, the direct support role once assigned organic service battalions which were dropped from division and brigade organizations.³

Emplaced behind a cordon of Nationalist defenses, the Marines in Tsingtao had few contacts with the Communists who held the Shantung countryside. Those that did occur were uniformly unpleasant. Continuing the practice begun in 1945 of holding the men who unwittingly fell into the their hands, the Communists seized five Marines of a hunting party which had blundered through Nationalist lines on Christmas Day in 1947. One Marine died of wounds received in the unprovoked outburst of fire which preceded the capture. For three months the Communists kept moving and interrogating the men, feeding them English language propaganda, and trying unsuccessfully to convince them of American responsibility for the civil war. The Communists finally released the Marines on 1 April, having failed also in their purpose of getting the men to mouth the lie that "high ranking officers sent them into 'liberated areas' to make an incident." 4

Only four days after these Marines were returned, the four-man crew of an R5D of VMR-153 was taken. The plane's engines failed as it was circling to land at Tsangkou, and it crashed on the mud flats lining the western shore

of Kiaochow Bay. Communist troops immediately hustled the crew out of sight, and the first Marine search plane which scouted the wreck was fired upon. For a month the Communists denied knowledge of the whereabouts of the Marines while planes of AirFMFWes-Pac dropped clothing, food, and medical supplies in Communist territory intended for the captives. When the Communists finally admitted that they held the flyers, they stalled negotiations for their release interminably, and the men were not returned to Tsingtao until 1 July.

The seizure of the hunting party resulted in a firm check on Marine excursions beyond the limits of Tsingtao and the American installations at Tsangkou Field. There was no way, however, of lessening the exposure of Marine flyers to capture so long as there were missions to be flown over Communist territory with the chance of operational failures. The need for such missions continued in 1948, and the land over which the Marine pilots flew increasingly showed the red banners of Mao Tse-tung's armies. In early February, as a result of the imminent capture of Changchun in Manchuria by Communist forces, VMR-153 transports evacuated American and British consular officials, missionaries, and foreign nationals from the city. Later in the month, the Marine planes flew in supplies for the U.S. Consulate in besieged Mukden. This supply lift was repeated in April as a skeleton U.S. consular staff kept a death watch within the Nationalist stronghold.

In view of the worsening civil war situation, the new Commander, Naval

³ Ibid.; 12th ServBn WarD, Oct47.

^{&#}x27;Interrogation of four Marines, dtd 1Apr48, encl A to CG, FMFWesPac ltr to CNO, dtd 28May48 (S&C Files, HQMC, FRC, Alex).

Forces, Western Pacific, Vice Admiral Oscar C. Badger (who had relieved Admiral Cooke in February) ordered General Thomas to have his command ready to mount out on 30 days' notice. Initially, in a plan published on 3 April, FMFWesPac contemplated leaving a small service contingent to secure and maintain the supplies not loaded in the allotted time. By June, an Inspector General's review of this decision noted that the economic situation of Tsingtao's beleaguered populace was so desperate that "hungry Chinese hordes would sweep over any such remaining force as this. Supplies and installations would melt away instantly." 5 FMFPac added a comment that if redeployment orders were given, the evacuation of men and materiel would be complete, and General Thomas noted that with 30 days' warning, adequate shipping, and Chinese labor, he could clear all Marine supplies and equipment from Tsingtao.6

While the alert for possible evacuation existed and plans were made for that eventuality, the Marine garrison life in Tsingtao went on much as usual. To complete the winter's training, all companies of the 1st and 3d Marines were air lifted in practice deployment problems, and in June the battalions each made two landings in conjunction with Admiral Badger's amphibious forces. As Communist troops moved in strength into northern and central provinces in the summer of 1948 the danger to Americans in China increased gravely. The Marines embarked on a

new cycle of combat training in July and stood by ready to move as the situation required.

STATE DEPARTMENT WARNINGS 7

Admiral Badger assigned General Thomas the responsibility for evacuation of Americans from North China. The FMFWesPac staff prepared plans to cover the withdrawal of their fellow countrymen from Tientsin and Peiping as well as Tsingtao. In the latter city, Thomas was given military command and coordination control of all Navy and Marine shore activities. When the expected official warning to American civilians to get out was issued, the Marines, working closely with local U. S. consulates, were prepared to move swiftly to facilitate the withdrawal. The amount of water lift and naval support necessary to accomplish the evacuation was determined by FMF-WesPac and the plans were kept current to match the shifting political and military situation.8

In the Yangtze Valley, the only other area of China where large numbers of Americans were present, the overall responsibility for evacuation rested with Rear Admiral Frederick I.

⁵ IG memo to CMC, dtd 13Jul48, Subj: Ability of FMFWesPac to carry out assigned mission (S&C Files, HQMC, FRC, Alex), p. 4.

⁶ Ibid.

Tunless otherwise noted, the material in this section is derived from: U. S. Dept of State record groups on China, Lot F79-830 U. S. Marines 1948 and Lot 55F174, Box 2-300 Evacuation, General (Dept of State RecCen); FMFWesPac StaffRpts, Jul-Dec48; U. S. Department of State Bulletin No. 496, v. 20, no. 1 (2Jan49), pp. 28-29, hereafter State Bul 496.

⁸ IG memo to CMC, dtd 13Jul48, op. cit., pp. 4-5.

Commander, Amphibious Entwistle, Forces, Western Pacific. Under Entwistle, the Director, Ground Division, Army Advisory Group, Nanking, and the Commander, Naval Port Facilities, Shanghai, were charged with planning and directing evacuation procedures in their respective regions. Missionaries, teachers, and businessmen in outlying sectors who wished to leave would be collected by air or whatever means possible and funnelled through the two cities toward ships bound for safe ports. Principal reliance for security forces under this plan was placed on Marine combat units detailed from Tsingtao or Guam with reinforcements provided by ships' landing parties, many of them trained by FMFWesPac.9

Naval authorities realized that the ground forces available to them were not strong enough to protect the widespread properties of Americans during the rioting and disorder that might accompany Communist attacks on major cities. The decision was made early in the summer, and was implicit in all plans prepared after July, that security forces would concentrate on safeguarding the lives of U.S. nationals during evacuation. The possible demands on FMFWesPac to provide troops to assist simultaneous operations in North China and the Yangtze Valley made the reinforcement of General Thomas' command a wise and necessary move.

In order to meet FMFWesPac's most pressing need for combat support, the personnel to man an artillery battery were requested from the 1st Provisional Marine Brigade on Guam. Initially, the artillerymen were held ready for airlift,10 but in October, Battery D of the 11th Marines shipped out from the island, landed at Tsingtao on the 17th, and moved directly to positions at Tsangkou Field to bolster Marine defenses. The arrival of the battery marked the first increase in the strength of FMFWesPac above the ceiling imposed at its formation by the State Department. Further minor increases in troop strength were authorized but never effected, for the swift march of events caught up with and passed this decision.11

Preparations were made to dispatch a battalion landing team to Tsingtao from Guam in mid-October, either by air if an emergency warranted such a move, or by sea if it did not. Actually, the time in transit of the BLT would be less by sea than by air, since with the land transport planes then available the total airlift time would be 15½ days to move the 1,350 Marines and their half million pounds of equipment. A simi-

^o ComWesPacPhibFor OPlan No. 783, dtd 6Aug48 (OAB, NHD), Anxs A and B. Prior to the commencement of the evacuation, Admiral Entwistle was relieved on 1 December 1948 by Rear Admiral George C. Crawford. Gen Gerald C. Thomas ltr to Hd, HistBr, G-3 Div, HQMC, dtd 23Aug61.

¹⁰ PlansOff, NavForWesPac ltr to G-3, 1st ProvMarBrig, dtd 5Jul48, Subj: FMFWesPac OPlans (ComNavWesPac S-A16 File, FRC, Mech).

¹¹ CG, FMFPac speedltr to CG, FMFWesPac, dtd 22Oct48 (S&C Files, HQMC, FRC, Alex).

¹² Encls (A) and (B) to CinCPac serial 000138 to CNO and ComNavForWesPac, dtd 21Oct48, Subj: Reinforcement of FMFWesPac, Tsingtao with forces presently available to 1st ProvMarBrig, FMF (ComNavForWesPac TS File, FRC, Mech).

lar estimate of lift time made by Fleet Air Wing One on 15 November indicated that use of 24 large seaplanes stationed in the Marianas would only cut the span of time needed by two days. ¹³ Unless the need for men was imperative enough to warrant piecemeal reinforcement, the best method of moving the BLT to China would be by ship.

The reason for the rush of preparations to bolster FMFWesPac was found in the successes of the Chinese Communists. On 24 September Mao's forces captured Tsinan, Shantung's capitol, and on 15 October the Red armies took Chinchow, the supply center for all CNA forces in Manchuria. In both instances. Nationalist relief columns made feeble attempts to rescue the besieged garrisons and were easily turned back by the triumphant Communists. Under the circumstances, the chance of the Nationalists holding their positions in Manchuria or in North China seemed slim, and Americans in China were advised to "consider the desirability of evacuation while normal transportation facilities were available." 14

Between the 1st and 15th of November, the American Consulates and the Embassy issued this precautionary warning in all areas of China, and on the 11th, the Consul Generals at Peiping and Tientsin followed up with a statement:

In as much as later evacuation on an emergency basis may be impossible, American citizens who do not desire to remain in North China should plan to leave at once by United States Naval vessel from Tientsin. 15

By this time, all Marines had been transferred from Tientsin and Peiping, but a few returned to help process evacuees. A Marine officer with a rifle squad and five communications men flew to Tientsin from Tsingtao on the 14th; another officer and a communication detail reported to Peiping. These Marines assisted consulate personnel in loading out a landing ship and stayed until the 18th when the ship sailed. A similar detachment was sent to Tientsin for two days on the 25th to help evacuate other Americans who availed themselves of the naval lift.

The emergency condition activating plans to evacuate all U.S. nationals who wanted to leave China was set by Admiral Badger on 16 November as Ambassador John Leighton Stuart warned them to "plan at once to move to places of safety." 16 Concurrently, the 1st Brigade on Guam ordered the Marines, suitably reinforced as a BLT, to embark on the APA Bayfield for movement to Tsingtao and temporary duty with FMFWesPac. The battalion was directed to be prepared to remain on board ship for an indefinite period readiness for combat operations On 28 November, BLT-9 ashore.17 sailed from Guam and reported by dispatch to Admiral Badger and General Thomas for orders.

While the Guam reinforcements were en route, the Marines at Tsingtao

¹³ ComFAirWing One OPlan No. 4-48, dtd 15Nov48 (OAB, NHD).

¹⁴ State Bul 496, p. 28.

¹⁵ Ibid., p. 29.

¹⁶ Ibid.

¹⁷ 1st ProvMarBrig (Reinf), FMF OpO No. 8-48, dtd 16Nov 48 (ComNavWesPac TS File, FRC, Mech).

moved swiftly to prepare for their own eventual withdrawal. The 2d Provisional Combat Service Group (Light). as 12th Service Battalion had been redesignated in July, began loading out supplies to reduce all force stocks to a 90-day level. Large working parties from the infantry battalion not on guard duty were furnished to expedite this process. Most Navy and Marine dependents left Tsingtao in November in advance of their bulky household effects which were crated for shipment on following cargo vessels. The remaining dependents left in the first days of December. While other American civilians in China could choose to remain or go despite their government's warning, military families had no option; they were ordered to places of safety. In like manner, American women employees of the Embassy and the dependents of diplomatic personnel were directed to leave.

The evacuation plans long in preparation worked smoothly. Some few foreign nationals, mainly dependents of diplomatic officials, were evacuated along with the Americans who were leaving. Between 1 November and 5 December. 1,316 persons left China, 751 by plane, mainly from Shanghai, and 560 by Navy and Army transports. By 20 December the figure had risen to 3,944, of which more than 1,500 were military dependents. In the process, North China had been virtually cleared of American civilians, with only a few businessmen and missionaries remaining as the responsibility of skeleton consulate staffs. Nanking was emptied of its many American military and economic advisory groups by early December, and

Shanghai, where approximately 2,500 American civilians remained, became the focal point of evacuation efforts.

Once the exodus from Nanking got underway, with most people leaving by air while a shuttle of Navy landing craft carried away military supplies and household goods, the city was nearly clear of potential evacuees by 17 November.18 On that date, at the request of Ambassador Stuart, a rifle platoon of the 3d Marines was sent from Tsingtao to the Nationalist capital to provide security for the American Embassy. The platoon travelled by APD, and the high-speed transport stayed at anchor in the Yangtze off Nanking as added insurance for the possible emergency evacuation of the Embassy staff. Stuart believed that the presence of the Marines would prevent lawless mobs from attempting to pillage the Embassy in the interim between Nationalist collapse and Communist takeover. The latter act seemed inevitable by November's end, and the ambassador felt that Chinese police could not be relied upon for adequate protection.

On the arrival of the 9th Marines at Tsingtao, one rifle company (A) and some of the landing team's reinforcing elements went ashore as a reserve while the remainder of the unit stayed on board the *Bayfield* ready for immediate use. On 5 December, Admiral Badger reported to the Chief of Naval Operations that the 9th was ready to move to Shanghai on order. After a discussion

¹⁸ CTF 78 ltr to ComNavWesPac, dtd 6Dec-48, Subj: Movement of Evacuees in Yangtze by U. S. Forces (ComNavWesPac A16-3 File, FRC. Mech).

of the situation with the American Consul General, and with Ambassador Stuart's approval, Badger reported:

Considerable conjecture and talk has already taken place regarding Marines in Shanghai. Their appearance now would cause little additional excitement inasmuch as they are needed to augment naval forces already there. Am ordering Bayfield with BLT-9 embarked, minus reserve units, proceed Shanghai ETA 16 Dec. . . . 19

SHANGHAI STAND BY 20

The last few weeks of 1948 witnessed the end of effective Nationalist resistance in Hopeh, and in January both Tientsin and Peiping fell easily into Communist hands. The precipitating factor in this defeat was attributed in later years to the arrival of a badly needed but defective shipment weapons and equipment at Tangku on November. The military 29 American surplus from depots in Japan, had been shipped in unopened crates just as it had been packed at the war's end; at its destination much of the materiel was found to be in poor condition useless for lack of vital parts. Although immediate steps to correct deficiencies were taken, some American officials felt that the event did lethal damage to the fighting spirit of the already reeling CNA troops.²¹

Regardless of the truth of this supposition, the end result of the civil war was already evident when the shipment arrived. On 15 December, the Director of the Joint U. S. Military Advisory Group, Major General David Barr, USA, reported to Washington:

Only a policy of unlimited United States aid including the immediate employment of United States armed forces to block the southern advance of the Communists, which I emphatically do not recommend, would enable the Nationalist Government to maintain a foothold in southern China against a determined Communist advance. . . . The complete defeat of the Nationalist Army . . . is inevitable.²²

With a puzzling disregard for the facts of past performance, the officials of a number of major U. S. firms in Shanghai felt that they could do business with the Communists. They feared a probable period of lawlessness at the time of changeover of governments, however, and wanted the Marines to guard their properties, such as the city's power company, from mob damage.²⁸ The official American policy of using Marines to protect lives only was reiterated, but a consulate spokesman pointed out that the concept was broad enough "so that emergency or tem-

¹⁹ ComNavWesPac disp to CNO, dtd 20Dec-48 (S&C Files, HQMC, FRC, Alex).

²⁰ Unless otherwise noted, the material in this section is derived from: U. S. Dept of State record group Tsingtao ConGenIntelRpts 1949 (Dept of State RecCen); ComNavWesPac Opo No. 1-49, dtd 24Jan49 (OAB, NHD); FMFWesPac StaffRpts Dec48-Jan49; 3d Mar S-1 and S-3 PeriodicRpts, Feb49, dtd 1Mar49 (S&C Files, HQMC), hereafter 3d Mar StfRpts with appropriate following months; Muster Rolls of the units concerned (Unit Diary Sec, PersDept, HQMC); U. S. Relations with China.

²¹ Testimony of VAdm Oscar C. Badger and MajGen David Barr in *Military Situation in the Far East*, pp. 2694, 2745-2749.

²² Quoted in U. S. Relations with China, p. 336

²³ "American Business Request for Marines," The North China News (Shanghai), 8Dec48, p. 1.

porary protection might be given to property if necessary to guard Americans living here." ²⁴

On the arrival of the Bayfield in the Whangpoo River off Shanghai, the announcement was made that the 9th Marines would land only if American lives and property were threatened. If the need for emergency evacuation procedures arose, the evacuees would assemble at four major collecting points convenient to the American community where the Marines would furnish necessary protection and cover withdrawal to the U.S. Navy's dock and warehouse area. From the docks, Navy amphibious craft would transfer the evacuees to ships located downriver in the Whangpoo anchorage.25

The departure of the 9th Marines for Shanghai lent impetus to the withdrawal preparations at Tsingtao. Communist successes had the effect of completely isolating the city, making it the only Nationalist stronghold left north of the Yangtze. The Central Government, with a target date of 1 February. began withdrawing the men and materiel that made up the thriving naval training center which had grown up at the port following the arrival of the Americans. The fold-up of U.S. naval shore-based facilities kept pace. On 21 January, the Chief of Naval Operations directed Admiral Badger to embark all shore-based units, except for a minimum staff needed to operate recreational for facilities fleet liberty parties and a Marine shore patrol detachment. The ground elements of FMF-WesPac, less a reduced 3d Marines BLT and the 9th Marines on stand-by at Shanghai, were to load out for Camp Pendleton and the 1st Marine Division. AirFMFWesPac, less MGCIS-7 which would report to MAG-24 on Guam to continue air control duties, was ordered to move to Cherry Point. The escort carrier Rendova would join VMF-211,26 whose pilots had qualified to operate from its decks in August practice flights.27

Part of the movements and transfers directed from Washington were already underway or accomplished by the time the formal directive arrived. The platoon of the 3d Marines on duty at Nanking was relieved in late December by a similar unit of the 9th. On 6 January, Admiral Badger returned the reserve units of the 9th Marines to Guam, and on the 10th, Battery D of the 11th Marines also left Tsingtao for the 1st Brigade. Loading operations to complete the withdrawal of all U.S. supplies and equipment were continued by 2d Combat Service Group and the units concerned.

By 21 January, all VMF-211 pilots had requalified as carrier pilots and the squadron moved on board its new home. The R5Ds of VMR-153 flew out in several echelons before the 29th when the ground personnel and heavy equipment left for the States. Two days later,

²⁴ United Press disp of 9Dec48 in North China Marine (Tsingtao), 11Dec48, p. 1.

²⁵ AmerConGen Shanghai disp No. 55 to Dept, dtd 3Feb49, Subj: Protection and Evacuation of American Nationals (Lot F79, Box 45, File 300—Evacuation—Emergency Plan, Dept of State RecCen).

²⁶ CNO disp to ComNavWesPac, dtd 21Jan49 (S&C Files, HQMC).

²⁷ AirFMFWesPac S-3 PeriodicRpt No. 16, Aug48, dtd 7Sep48 (S&C Files, HQMC, FRC, Alex).

Tsangkou Field was closed to all Amerplanes and flight operations AirFMFWesPac Headceased as quarters Squadron secured and mounted out. On the departure of the last shorebased Marine planes, air transport and liaison for ComNavWesPac was furnished by a seaplane detachment of Fleet Air Wing 1 based on a tender anchored in Tsingtao's harbor. Combat air support, if needed, would be the responsibility of the *Rendova's* air group.

By 3 February, all elements of FMF-WesPac were on board ship except Company C, 3d Marines, which was assigned duties as shore patrol to police the limited liberty area kept open for fleet recreation. Another 3d Marines company (B) was transferred to the 1st Marines in keeping with Badger's orders to reduce the strength of the battalion remaining at Tsingtao. The sole reinforcing elements added to the 3d Marines were an engineer platoon and a small detachment, mostly motor transport of 2d Combat Service Group, left to support the final wind up of logistic activities.

On 8 February, when General Thomas and the major portion of his command sailed from Tsingtao, the end of FMF-WesPac waited only the disbandment of its Headquarters and Service Battalion in Camp Pendleton and the rejoining of its task force elements to the 1st Marine Division during the following month. For Lieutenant Colonel Thomas J. Colley and the officers and men of the 3d Marines that he commanded, the remainder of their time at Tsingtao was to be a period of watchful waiting, comparatively uneventful and yet potentially trouble-filled. A trickle of evacuees

continued to flow through the beleaguered port, but most Americans who wanted to leave North China had gotten out by February and those few people who left later were generally foreigners or stateless persons certified for evacuation by the consulate.

Tsingtao was kept alive mainly by infusions of American economic aid which provided raw cotton for the city's textile mills and coal, flour, and rice for the refugee population. The role was hardly enough to keep Tsingtao in robust or even passable health, and the days of the port under Nationalist conwere obviously numbered. capture was easily within the capabilities of Mao Tse-tung's armies, but the drive to cross the Yangtze and destroy the main Nationalist forces had priority in Communist military efforts. The people of Tsingtao no longer considered U. S. naval forces to be an effective shield against the Communists and. according to the American Consul General, were convinced that the Marines and Navy combat ships would take no steps to prevent a Communist entry into the city.

WINDUP ACTIVITIES 28

By March the Communist armies had reached the Yangtze River on a broad

²⁸ Unless otherwise noted, the material in this section is derived from: Tsingtao ComGen IntelRpts, op. cit.; 3d Mar StfRpts, Feb-Apr-49; 3d Mar S-2 PeriodicRpt, Apr49, dtd 1May-49 (ComNavWesPac A-9 File, FRC, Mech); Muster Rolls of the units concerned (Unit Diary Sec, PersDept, HQMC); Military Situation in the Far East; C. E. Lucas Philips, Escape of the Amethyst (New York: Coward-McCann, Inc., 1957).

front and were poised to invade South China. While his forces regrouped for the attack, Mao Tse-tung put pressure on the Nationalist government to cease fighting or else be annihilated. Several weeks of negotiations proved futile for there was no ground for compromise; both sides knew that despite the surface appearance of an agreement, its practical effect was absolute Communist victory.

Under the circumstances, Tsingtao was more than ever a doomed city and held its status as an American naval base on a day-to-day basis. By mid-March, Admiral Badger had decided to move his flagship from the port and to cut further the number of service ships remaining. What was left of the onetime thriving base was either operating from shipboard or was ready to mount out on short notice. There was no longer any need for the 3d Marines to stay at Tsingtao, and Badger ordered the battalion south to relieve the 9th Marines. On 17 March, BLT-3 (less its patrol company) sailed for Shanghai in its transport, the APA Chilton, and dropped anchor in the Whangpoo the following day.

After a period of familiarization with the evacuation plan and with the city itself, the 3d Marines was ready to take over the watch. In order to reach the strength required for the evacuation procedures which had been worked out, the battalion needed to gain back the rifle company it had lost when FMF-WesPac left Tsingtao. Before its departure on 30 March, the 9th Marines transferred its Company C to the 3d which redesignated the unit Company B. The selection was a natural one since

most of the new Company B was already ashore in Shanghai guarding American naval facilities in the dock area and the remaining platoon furnished the embassy guard at Nanking. In addition to these units, the 3d Marines set up a small shore patrol detachment which was quartered on the Shanghai Bund and provided a ship's guard to Admiral Badger's flagship, the AGC Eldorado.

The stay of the 3d Marines at Shanghai was a short one. Less than a month after the battalion arrived at the city, an outrageous Communist attack on British naval forces gravely increased the risk of the deep involvement of American ships and men in a similar incident. Admiral Badger made the decision to withdraw on strong evidence that the Communists would no longer recognize the neutrality of American ships in Chinese waters.

So confident were the Communists of their success that they openly announced the date when their ultimatum to the Nationalists would expire and the advance across the Yangtze would begin. In an effort to beat this deadline, the British attempted to relieve the station ship which had been maintained at Nanking for emergency evacuation of Commonwealth nationals. On 20 April, in the narrow reaches of the Yangtze below the capital city, the relief ship, HMS Amethyst, was shelled by Communist artillery, forced aground on an island, and raked unmercifully by rifle and machine gun fire.

The Communists' immediate and demonstrably false claim was that the British frigate was operating in conjunction with Nationalist warships.

The Red artillerymen also delivered their fire against HMS Consort, the erstwhile station ship which attempted unsuccessfully to rescue the Amethyst and she was barely able to limp downriver with heavy structural damage and a long casualty list. A relief force headed by the cruiser London, steaming up from Shanghai, was unable to break through the deadly barrier of artillery fire and sustained in its turn considerable casualties and materiel damage. The Communist gunners firing at pointblank range at large targets in restricted waters could hardly miss in this unequal engagement and were able to keep up their attack despite murderous return fire by the British. After these rescue attempts were beaten off, the Amethyst stayed stranded in the river for more than three months while the Communists tried to gain maximum propaganda value for their "capture." Finally, in an incredible feat of seamanship and courage, the frigate's crew brought their ship out to safety in a night-long dash through the gantlet of artillery.

Admiral Badger was quick to offer assistance to the British ships damaged in the first few days of the Amethyst incident and to provide the means for more effective care of their casualties. The grim lesson of the destructive effect of field artillery fire on naval vessels unable to maneuver freely or reply effectively was a costly one. More than 40 men were killed and 78 wounded aboard three ships. With the help of 3d Marines' corpsmen and stretcher bearers, the wounded men were transferred to the American hospital ship

Repose which sailed for Hong Kong on 25 April.


The Communist action against the British was followed by threats that similar punitive measures would be taken against any foreign warship which attempted to sail on the river. Since all plans for the evacuation of American civilians had been predicated on free use of the Whangpoo River, Shanghai's access route to the broad mouth of the Yangtze, the altered situation called for a reappraisal of American objectives. If Badger ordered his ships to remain where they could be attacked, he would undoubtedly be forced to use all means at his command, including carrier air and naval gunfire, to retaliate. The Admiral considered that such action would have an adverse effect on the safety of the Americans who desired to stay in China and would certainly involve the U.S. more deeply in the morass of civil war. Consequently, he recommended and had approved a decision to make one last call for Americans to leave and then to withdraw his forces.29

The State Department was convinced that most Americans who still remained in China were prepared to stay regardless of the risk. Under the circumstances, the platoon of Marines at Nanking was no longer needed to assist in evacuation, and on 21 April the men flew back to Shanghai leaving behind five NCOs who were transferred to State Department guard duty as a regular detachment. The arrival of the Nanking Marines was followed very

²⁸ ComNavWesPac disp to CNO and ConGen Shanghai, dtd 22Apr49 (S&C Files, HQMC, FRC, Alex).



CHINESE NATIONALIST SENTRIES relieve Marine bridge guards at Chinwangtao in October 1946. (USMC 228263)



A PORTION of the Marines remaining in Tsingtao debark from USS Chilton, on which they are billeted, to relieve guard posts throughout the city in March 1949. (USN 80-G-706944)

shortly by the assembly on board the *Chilton* of the whole BLT-3. Company A remained temporarily on Shanghai's docks to shepherd out the last 119 American civilians who heeded the consul general's final warning to leave. On 28 April, their task finished, the rear echelon of the battalion rode an LSM downstream to their transport, and on the 29th the 3d Marines sailed for Tsingtao.

The purpose of the trip north to the Shantung port was to readjust some of the cargo hastily loaded out at Shanghai and to redistribute naval personnel evacuated from the port facilities there to various fleet units.30 The Chilton sailed for the States on 6 May, leaving behind Company C of the 3d as the sole remnant of an FMF task force that had once topped 50,000 men. The company, which had long had most of its gear loaded on board a cruiser for ready employment as an emergency landing force, shifted its station to shipboard on 3 May, but continued to furnish shore patrol detachments.

Relief for Company C was enroute to Tsingtao when the rest of the 3d Marines sailed for home. Early in April, the 7th Marines at Camp Pendleton had been alerted for movement to join Admiral Badger's command and replace the 3d, and on the 21st the battalion embarked on two cruisers at San Pedro. By the time the ships arrived at Pearl Harbor, the swift march of events in China had caught up with original replacement plans and Badger no longer wanted a battalion. Instead he asked for a rifle platoon to reinforce the regu-

lar Marine ships' detachment on two cruisers, plus a headquarters and a third platoon to be stationed on the *Eldorado*.³¹ Company C of the 7th Marines was detached for this task at Pearl Harbor on 1 May, and the remainder of the battalion returned to California within a week, completing what was certainly the shortest tour of overseas duty in its history.

The replacement Company C board the Manchester and St. Paul arrived at Tsingtao on 14 May; two days later the cruisers which had been relieved on station departed with Company C of the 3d Marines. The stay of new arrivals at Tsingtao was fleeting; almost as soon as the Marines he had asked for had transshipped to the Eldorado, Admiral Badger left for Hong Kong and the two cruisers followed in a few days time. The St. Paul visited Shanghai just ahead of the Communist forces which captured the city on 25 May, and the Manchester left Tsingtao on the 26th when it was clear that the Communists were at last ready to take the city. These two events, the fall of Shanghai and the imminent loss of Tsingtao, had the effect of cancelling the requirement for reinforcements. Marine ship-based There was no longer any opportunity to land in the portions of China held by the Communists without incurring casualties, and the Americans who had unwisely remained to do business as usual could expect no succor from the Navy.

³⁰ ComNavWesPac disp to CNO, dtd 30Apr49 (S&C Files, HQMC, FRC, Alex).

³¹ CG, FMFPac msg to CG, 1st MarDiv, dtd 10Apr49; ComNavWesPac disp to CNO, dtd 29Apr49; CNO disp to ComNavWesPac, dtd 29Apr49 (S&C Files, HQMC, FRC, Alex).

The cruisers with the platoons of Company C on board rendezvoused at Okinawa with the Eldorado after leaving China. There the company reassembled on the command ship and left with it for the U.S., arriving and disembarking at San Diego on 16 May. The return home of the last element of the FMF to be assigned to Naval Forces, Western Pacific, brought an end to a long and colorful era of Marine History. The swarming Red tide which engulfed mainland China wrought a change that erased forever the way of life which had once made China duty a coveted goal and the China Marine an envied person in the Corps.

CONCLUSION

In the considerable volume of literature that has been written in castigation, explanation, or defense of United States policy in China during the postwar years, there is only passing mention of the part played by the Marines in carrying out this policy. Virtually all memoirs and records concede the enormous difficulty of being at one time an active ally of Nationalist China and at the same time neutral in the civil war it was fighting. Too little recognition is given to the controlled reaction of Americans who were exposed to Communist harassment and attack and who meted out a frustrated limited punishment in return, a retaliatory attitude at odds with all Marine training and conditioning.

The men of III Amphibious Corps and its successor commands had it in their power as individuals and small groups to go beyond the restriction of their orders—to lash back with full fury against their attackers, to hunt them down relentlessly, to shell and strafe the villages and farms that hid them—but instead they gave the disciplined response expected of Marines. The greatest tribute that can be paid these men is that they maintained whatever position their government assigned them and did so in the spirit as well as the letter of the orders under which they served.

The wisdom inspired by hindsight can provide many solutions to the problems that faced the U.S. in China. Interesting though these theories may be. they are academic arguments now. One practical lesson learned, and a costly one, was never to underestimate the strength of Communism or the determination of its adherents. Promises. agreements, and negotiations were all regarded as means to an end by the Chinese Communists, and the Marines ambushed at Anping and those who fought at Hsin Ho received the brunt of this practical education for their fellow Americans.

It was not the Communists but the Japanese who were the expected source of trouble when IIIAC first landed in North China, and one of the marvels of the postwar period is the open cooperation that was received from former bitter enemies. The Marines stepped into a complicated repatriation setup and with the help of the Japanese made its solution seem easy. Where opposition might have been expected, none was received, and a few hundred Marine administrators and guards were able to do a job that could have required thousands Techniques of repatriation of men. worked out at theater level were translated into practice virtually without a

hitch. The impartial justice exercised by the Marines in North China and by all the services throughout the Pacific in seeing defeated soldiers and uprooted civilians home was an incalculable but evident asset in the later relations of the U. S. with Japan.

The mutual trust of the Japanese and the Marines extended to the point where they mounted guard over the railroads of Hopeh together. And the Marines relieved the Japanese when the Nationalists were unable to do so in order that the American pledge to facilitate repatriation could be honored. The mission of keeping open the lines of communication between Peiping and Chinwangtao and the responsibility for seeing that KMA coal reached its destination gave the IIIAC tasks that savored much of the duties which fell to the Marine expeditionary forces in the Caribbean islands in the '20s and '30s. The economic well-being of a large and important part of Nationalist China depended during the winter of 1945-46 on the security measures taken by General Rockey's command.

Important though the humanitarian aspects of Marine missions were, their political repercussions were far greater and longer lasting. The support of the Central Government involved in the act of securing ports of entry into Reddominated territory ensured the enduring enmity of the Communists. The decision not to follow up this initial support by using all the force necessary to restore order in North China gave immeasurable but certain strength to the Communists, but it was a decision in keeping with the temper of the American people at the time. The Marines

by their very presence were a force for stability in China, not because of their own strength, for that was soon whittled away, but because they stood for the power of their country. In effect, American action secured for the Nationalists a base of operations from which they launched their drive to recover Manchuria and North China. Thereafter, the American position was entangled irretrievably with the fortunes of the Central Government's armies.

During the year and a half that a large portion of the FMF was stationed in North China, the Marine Corps underwent a drastic reduction in strength. The men who served so well along the rail lines, at the coal mines, and in the headquarters cities were often fresh from boot camp. There was constant drain of experienced men from corps, division, and wing units that matched or exceeded the ravages of combat, but withal the job set out was done. A determined and continuous effort was made to maintain high standards of discipline and to continue training by whatever means possible. Again, as has been the case many times in the Marine Corps past, commanders were able to count on the fact that their veterans and inexperienced men would coalesce as units because of the tangible pride they had in themselves as Marines. To those who have not experienced this feeling or seen its results, it may seem questionable, but it exists and was in large part responsible for the cohesiveness of Marine units in China at a time when demobilization and demanding commitments might have caused a different result.

Not until the 1st Marine Division pulled out of China and the mission of the remaining units was narrowed to security of American installations at a naval advanced base was there time or opportunity to turn to amphibious training. At Tsingtao in 1947-48, the battalion landing teams of FMFWesPac were able to renew their skills in the complicated business which is the Marine Corps primary mission. When the State Department was convinced that Americans should leave China, these ready battalions were a logical on-thescene choice to handle the job of emergency evacuation and to provide protection if need be. As it happened, emergency employment of the ship-based Marines was unnecessary, but this fact was in keeping with their selection for the task.

Their readiness to land and ability to handle a difficult assignment with dispatch was sufficient insurance that more normal measures could be used.

When the whole of Marine activities in North China in the postwar years is considered, the variety of missions accomplished is considerable and the common factor that threads them all is the adaptability of Marines to the job at hand. Perhaps the most valuable legacy of this tour of China duty is one often taken for granted—the fund of command experience in a variety of situations which was garnered by young officers and NCOs. This reservoir of responsibility well earned has been drawn on repeatedly since in peace and war.

PART VI

Conclusion

Amphibious Doctrine in World War II¹

THE GENESIS

One would not exaggerate by saying that amphibious warfare was the primary offensive tactic in the American conduct of the Pacific War. Simply defined, an amphibious assault is "an operation involving the coordinated employment of military and naval forces dispatched by sea for an assault on a hostile shore." ² In his final report of the war to the Secretary of the Navy, Admiral King stated:

The outstanding development of this war, in the field of joint undertakings, was the perfection of amphibious operations, the most difficult of all operations in modern warfare. Our success in all such operations, from Normandy to Okinawa, involved huge quantities of specialized equipment, exhaustive study and planning, and thorough training as well as complete integration of all forces, under unified command.³

Marine Corps interest in what is termed amphibious warfare may be said to have begun as early as 1898, when, in the Spanish-American War, Lieutenant Colonel Robert W. Huntington's battalion of Marines landed at Guantanamo, Cuba, to seize a major naval base for fleet operations in the blockade of Santiago.4 In the years following this landing, the advanced base concept envisioned the establishment on a permanent basis of a force capable of seizing and defending advanced bases which a fleet could employ to support its prosecution of naval war in distant waters. According to the theory of how advanced base operations were to be conducted, primary emphasis was on the defense of the base. There was apparently no consideration in the pre-World War I period of the feasibility of large scale landings against heavily defended islands, which, of course, was the nature of much of the amphibious warfare in the Pacific in World War II.

As the international commitments and influence of the United States increased during the early years of the 20th century, the requirements for military and strategic planning grew apace. American interest in Latin America and U. S. participation in World War I accelerated

¹ Unless otherwise noted, the material in this chapter is derived from: Hough, Ludwig, and Shaw, Pearl Harbor to Guadalcanal; Isely and Crowl, Marines and Amphibious War; LtGen Holland M. Smith, "The Development of Amphibious Tactics in the U. S. Navy." in 10 parts, Marine Corps Gazette, v. 30, no. 6 (Jun46) through v. 31, no. 3 (Mar47), hereafter Smith, "Amphibious Tactics," Marine Corps Gazette, with issue and page numbers; Maj Robert D. Heinl, Jr., "The U. S. Marine Corps: Author of Modern Amphibious War," USNI Proceedings, v. 73, no. 11 (Nov47), hereafter Heinl, The USMC.

² Smith, "Amphibious Tactics," Marine Corps Gazette, v. 30, no. 6 (Jun46), p.14.

³ War Reports, p. 658.

^{&#}x27;For a thorough treatment of Marine participation in the evolution of amphibious warfare, see Hough, Ludwig, and Shaw, Pearl Harbor to Guadalcanal, pt I, and Isely and Crowl, Marines and Amphibious War, chaps 1-2.

the need for the preparation of long-range programs, and the Marine Corps was not exempted from having to look to the future. Although expeditionary service in revolt-torn Latin America constituted a heavy and continuing drain on the services of the Marine Corps and forced it to focus attention on that area, a few farsighted military strategists, such as the brilliant Major Earl H. Ellis, directed their thoughts to the Pacific and to the prospect of war between the United States and Japan.

In the general distribution of the spoils following World War I, Japan was given the mandate over former German possessions in the Central Pacific. Thus, the strategic balance in that area was changed drastically in favor of Japan, which now had authority over a deep zone of island outposts guarding its Empire. Once they were fortified and supported by the Japanese fleet, they would provide a formidable threat to the advance of the United States fleet across the Pacific if a war broke out.

Ellis was one of the first to recognize the danger posed by the strategic shift in the Pacific. This awareness influenced him to modify his earlier ideas about the nature of a war with Japan and in 1921 he submitted his new thoughts in the form of Operation Plan 712, "Advanced Base Operations in Micronesia." He foresaw operations for the seizure of specific islands in the Marshall, Caroline, and Palau groups, some of which Marines actually assaulted in World War II. His views were generally shared by the Commandant, Major General John A. Lejeune, and other high ranking Marine officers.

The Marine Corps did little in the area of amphibious planning and training during the late 1920s and early 1930s because in those years it was busily engaged in the pacification of Nicaragua, Haiti, and Santo Domingo, and in protecting American lives and interests in the midst of the unrest in China. It was thus precluded from engaging in large-scale amphibious exercises during these years. None could be held in any case because military appropriations were slim. Additionally, the Navy was more interested in preparing for traditional fleet surface actions. Nevertheless, much thought and study to amphibious logistic given supply in the Navy-Marine Corps maneuvers at Culebra in 1924 and during the joint Army-Navy-Marine Corps maneuvers at Hawaii in 1925. Out of these meager efforts, the genesis of present amphibious doctrine appeared early in the academic year 1930-1931, when the Commandant of the Marine Corps Schools directed a committee of four officers-Majors Charles D. Barrett, Pedro A. del Valle, and Lyle H. Miller, and Lieutenant Walter C. Ansel, USNto prepare a manual embodying existing knowledge concerning landing operations. Although never published, Marine Corps Landing Operations, as it was entitled, comprised the first formal effort to assimilate current amphibious doctrine. As General del Valle recalled:

... the boss man in that show was Charlie Barrett, who was a brilliant officer, and the rest of us were 'makeelearnee' and all that we did was study the meager historic records . . . and semi-historic records that existed. I remember that I had read about the Mesopotamian

campaign of Sir Charles Townshend, and he gave me some of the principles of a landing attack that we incorporated into this original study. . . .⁵

After Major Barrett, as general chairman of the committee, had blocked out the general form the manual was to take, he was transferred to Headquarters Marine Corps and his place was taken by Major DeWitt Peck, who, in addition, was head of the Tactical Section of the Marine Corps Schools. Major Peck:

parcelled out the other chapters to the appropriate school instructors, artillery to the art[illery] instructor, etc. As the chapters were finished [Peck] as editor, coordinated the whole. . . .

Upon approval of the CO of the Schools, the manual was sent to HQMC where it was reviewed, I believe, by Barrett and [Major Alfred H.] Noble. The only important change they made was in the handling of beach and shore parties, reversing the school concept.6

The groundwork prepared by these officers at the Marine Corps Schools resulted in further study of the subject at Quantico and elsewhere. Meanwhile, the Fleet Marine Force was established in September 1933, and became increasingly important in Marine Corps training, planning, and thinking.⁷ Immedi-

ately following the activation of the FMF, it became necessary to prepare a textbook which would incorporate the theory and practice of landing operations for the use of the infant tactical organization. Work on this text began at the Marine Corps Schools in November 1933, when all classes were suspended and both faculty and students were assigned the duty of writing a manual that would present in published form a detailed account of the doctrine and techniques to be employed in training for and conducting amphibious assault operations.

The final result of this crash program appeared in January 1934 under the title Tentative Manual for Landing Operations. The contents and title of the manual were revised several times in the following years, and the Navy accepted it as official doctrine in 1938, when, entitled Tentative Landing Operations Manual, the book was reprinted and distributed as Fleet Training Publication 167 (FTP-167). Three years later, the War Department recognized the worth and potential of amphibious tactics and published the substance of the work as Field Manual 31-5.

Army interest in amphibious assault tactics had resulted earlier in the participation of the 2d Provisional Army Brigade (18th Infantry and two battalions of the 7th Field Artillery) in Fleet Landing Exercise Number (FLEX) 4 in 1938. Not until 1941 did the Army again take part in a FLEX or evince any overt

⁵ LtGen Pedro A. del Valle interview by HistBr, dtd 17Nov66 (Oral History Collection, HistBr, HQMC).

⁶ MajGen DeWitt Peck ltr to Hd, HistBr, G-3 Div, HQMC, dtd 9May66, hereafter Peck ltr 1966.

⁷ An example of Marine Corps attitudes concerning the establishment of the Fleet Marine Force may be found in the following comment of the Commandant, Major General Thomas Holcomb, regarding Major General Louis McC.

Little: "I have selected General Little for the most important command in the Marine Corps—the FMF." Officer's Personnel Jacket, Louis McC. Little (0562) (GSA, MilPersRecCenter, St. Louis, Mo.).

interest in amphibious warfare. It was in this year that joint amphibious training of Army, Navy, and Marine Corps organizations was first conducted on the east coast. Under the experienced guidance of Major General Holland M. Smith, commander of the Amphibious Corps, Atlantic Fleet, and his staff composed of officers from the three services, the 1st Joint Training Force (1st Marine Division and 1st Infantry Division) conducted maneuvers at Culebra and later at Onslow Beach, North Carolina. Following in 1942, the 9th Infantry Division joined the 1st Marine Division in landing exercises on the east coast. Meanwhile, other Army divisions were similarly involved in the west coast training together with FMF units and learning the fundamentals of amphibious warfare. The results of this training were thoroughly demonstrated throughout the war wherever Army divisions made amphibious assaults.

Lessons learned and gradual advances made in the period 1934–1940, and the refinements that appeared in the fleet landing exercises conducted during the prewar years, placed at the disposal of United States forces at the beginning of World War II a body of tactical principles forming a basic amphibious doctrine. At Guadalcanal, Marines were the first to put to the test of war this doctrine, and found it practicable. General Vandegrift, who commanded the Guadalcanal assault troops, later wrote:

We were as well trained and as well armed as time and our peacetime experience allowed us to be. We needed combat to tell us how effective our training, our doctrine, and our weapons had been. We tested them against the enemy and found that they worked.8

The two key words in General Holland Smith's definition of amphibious tactics noted above are "coordinated" "assault." In the formal body of amphibious doctrine presented in early 1934, the Marine authors had recognized that an amphibious operation was a joint undertaking of great complexity and that the landing of troops on a hostile shore had to be accomplished as a tactical movement. The steps leading to a successful landing operation included an approach, deployment, and assault by the landing force following an adequate preparatory bombardment and accompanied by the effective supporting fires of surface and air forces. Basically, this is how Allied amphibious operations were conducted in World War II and since.

Also basic to the conduct of an amphibious assault was the organization, founded on well-established concepts, of the amphibious task force and its major elements. Generally, such a force was comprised of the following: a transport group, a fire support group, an air group, a mine group, a salvage group, and a screening group, all naval units; and a landing force, composed of Marine units for the most part. The latter was conceived as a mobile striking force containing self-sufficient combat elements that could be employed with a maximum degree of flexibility.

The nucleus of the landing force was usually the Marine division, which was

⁸ Gen Alexander A. Vandegrift ltr, dtd 5 Dec-47, in Maj John L. Zimmerman, *The Guadal*canal Campaign (Washington: HistDiv, HQ-MC, 1949), p. v.

often reinforced by corps troops, and sometimes Army units. In the division were three infantry regiments, an artillery regiment, and division, special, and service troops, the composition, organization, and strength of which underwent several changes in the course of the war. According to established doctrine, the assignment to the Marine landing force of troops and equipment for an amphibious operation was based on the impending mission and the lift capability of the assault transports carrying the troops to the target.

Not all phases of amphibious operations were emphasized during the fleet landing exercises before 1940. Basic logistic planning was relatively simple in this period because there was little equipment to embark and hardly any assault shipping worthy of the name to embark it in, especially when compared to conditions in the war years. One logistics shortcoming which was brought to light following the early assault operations in the Pacific concerned the over-the-beach handling of supplies. While not completely resolved, this problem was considerably eased with each succeeding operation as the planners attempted to correct the mistakes of previous landings.

In reviewing the development of amphibious tactics, General Holland M. Smith, who has been called the "Father of Amphibious Warfare," stated:

Amphibious preparedness in the two years prior to Guadalcanal consisted on the one hand of full-scale production of the materials which had been found suitable for landing operations in the experimental period before 1940 and on the other of training military and naval personnel to use that materiel in accordance with the tactics and techniques, which had also been developed, in war.9

Faced with the imminence of war, Congress made adequate funds available for a speedup of defense preparations. Some of this money was allotted to the Navy and Marine Corps, which then began to eliminate personnel and materiel shortages as rapidly as possible. The most important task facing the Marine Corps as it prepared for the world conflict certain to erupt was to train troops in amphibious tactics utilizing the doctrine, equipment, and materiel then available.

As General Vandegrift commented, Guadalcanal proved Marine tactics were sound. The subsequent development of amphibious tactics following later landings and combat ashore in the Pacific did little to change basic doctrine, but did serve to teach Americans how to land more troops and materiel on the beach in a shorter period of time and at less cost. In the course of the war, existing techniques were perfected and refined at the same time that new solutions (JASCO, air support control, and underwater demolition teams) and the employment of new equipment (radar, landing ships and craft, amphibious command ships, and escort carriers) were developed and integrated with the basic amphibious warfare doctrine to eliminate old problems. 10 It was readily apparent that, no matter how sound Marine tactics were, they were ineffective unless dynamic, intelligent, and well-in-

^o Smith, "Amphibious Tactics," Marine Corps Gazette, v. 30, no. 10 (Oct46), p. 45.

¹⁰ Ibid., v. 30, no. 11 (Nov46), p. 47.

formed commanders and highly trained and disciplined troops employed them aggressively, vigorously, and resourcefully. The Navy and Marine Corps learned lessons in every assault operation that they conducted during the war; in the final analysis, the experiences gained in one landing helped to achieve the successes in each following one.

The Pacific War may be roughly divided into three periods,11 during which amphibious tactics were developed and gained optimum results. The first or defensive period began with the attack on Pearl Harbor and lasted until the landings on Guadalcanal and Tulagi. The second, a period of limited offensives, began with the Guadalcanal operation; the third was an offensive period heralded by the Tarawa invasion in November 1943. In the opening year of American offensive operations. United States commanders learned that close cooperation between landing force and naval staffs through the planning and training phases for a landing and during its execution was vital to its success.

COMMAND RELATIONS

In World War II "joint forces fought in assault on a scale never before dreamed of. So much combined effort called for the highest possible degree of coordination." 12 For the Marine Corps, the delineation of command responsibilities between the amphibious force commander and the landing force commander was an important factor in the success of the advance across the Pacific.

The chain of command in a force established to conduct an amphibious assault was relatively simple, at least in theory, and Guadalcanal was the testing ground for this facet of amphibious doctrine. According to FTP-167:

d. The attack force commander will usually be the senior naval commander of the units of the fleet comprising the attack force. . . . Provision must be made in advance for continuity of command within the landing area during the course of the operation. ¹³

And this was all that FTP-167 said about command relations. Essentially, the naval amphibious force commander would have the primary authority for decisions affecting either the landing force or the various support groups, each of which would have co-equal command status and parallel command functions under his direction. The pattern was thus set in the Guadalcanal landing for the concept of command relations—worked out in peacetime—to be employed in a combat situation for the first time.

At Guadalcanal, Major General Alexander A. Vandegrift, Commanding Gen-

¹¹ Admiral Spruance set up this arbitrary but practical division in a lecture presented to the Royal United Service Institution in London on 30 October 1946. Adm Raymond A. Spruance, "The Victory in the Pacific," Journal of the Royal United Service Institution, v. XCI, no. 564 (Nov46), p. 540, hereafter Spruance, "Lecture."

¹² Adm William H. P. Blandy, "Command Relationships in Amphibious Warfare," USNI Proceedings, v. 77, no. 66 (Jun51), p. 572, hereafter Blandy, "Command Relationships."

¹³ CNO, ND, Landing Operations Doctrine, U. S. Navy, 1938 (FTP-167) (Washington, 1938), p. 29.

eral, 1st Marine Division, and the landing force commander for the operation, was subordinate to Rear Admiral Richmond K. Turner, Commander, Amphibious Force, South Pacific (Phib-ForSoPac), and amphibious force commander for the same operation. A major source of disagreement which rose between Turner and Vandegrift was based on their differing concepts of Vandegrift's command functions and responsibilities once the general had landed and assumed responsibility for the conduct of operations ashore.

Even before the order for the Guadalcanal operation had been distributed, the command relationship between these two leaders derived from the following paragraph of the order which established Turner's command in April 1942:

IX. Coordination of Command

(a) Under the Commander, South Pacific Force, Commander of the South Pacific Amphibious Force will be in command of the naval, ground and air units assigned to the amphibious forces in the South Pacific area.¹⁴

Further augmenting this relationship was a clause in the JCS Directive of 2 July 1942, setting forth the military aims of the moment for the war against

Japan in the South Pacific and Southwest Pacific areas, and which stated:

Direct command of the tactical operations of the amphibious forces will remain with the Naval Task Force Commander throughout the conduct of all three tasks. 15

In the planning for and actual conduct of operations at Guadalcanal, Turner's forceful personality and character had an effect on each decision made. General Vandegrift maintained that the commander trained for ground operations should not be subordinate to the local naval amphibious force commander with respect to the conduct of the land battle and the disposition of the main force and reserves given the responsibility to fight it.¹⁶

Concerning these differences of opinion, Major General DeWitt Peck, who was War Plans Officer for the Commander, South Pacific Force (ComSoPac), wrote: "It might be noted that in questions of command relationship, General Vandegrift's position was supported by ComSoPac. I believe, however, that a definite directive should have been issued when the question first

[&]quot;CominCh ltr to DistrList, Subj: Basic Plan for the establishment of the South Pacific Amphibious Force (Short title-LONE WOLF), FFL/A3-1/A16-3(5), Ser 00322, dtd 29Apr42 (OAB, NHD), quoted in VAdm George C. Dyer, "The Amphibians Came to Conquer," MS, p. 6-27, hereafter Dyer, "The Amphibians." Currently in preparation, this book is a biography of Admiral Turner.

¹⁵ JCS 00581, dtd 2Jul42, cited in Samuel Eliot Morison, Coral Sea, Midway and Submarine Actions May 1942—August 1942—History of United States Naval Operations in World War II, v. IV (Boston: Little, Brown and Company, 1949), p. 261. The three tasks referred to concerned the seizure of: (1) Santa Cruz Islands, Tulagi, and adjacent enemy positions; (2) The remainder of the Solomon Islands and the northeast coast of New Guinea; and (3) Rabaul, and enemy-held New Guinea and New Ireland.

¹⁶ Vandegrift and Asprey, Once A Marine, p. 119.

arose." 17 Continuing, General Peck recalled:

. . . two points of difference between Vandegrift and Turner in particular. After the successful landing at Guadalcanal and the consolidation, Turner wanted Vandegrift to station marine detachments at several points along the NE and NW shores of the island which were likely landing places for Japanese reinforcements. Vandegrift refused to make this dispersion of his force. At another time Turner wanted Vandegrift to form another Raider Battalion, composed of selected personnel from the Division. Vandegrift refused. It would weaken the Division both in personnel and morale to form an 'elite' organization. In fact there was considerable question in SoPac as to the efficacy and wisdom of having raider battalions.18

When the Commandant of the Marine Corps, Lieutenant General Thomas Holcomb visited Guadalcanal in late October 1942 and questioned Vandegrift about the local situation, the 1st Marine Division commander related his problems and said "the quicker we get the Navy and particularly Kelly Turner back to the basic principles of FTP-167... the better off we are going to be." 19

At the request of Admiral Halsev (ComSoPac) on 23 October. Vandegrift accompanied the Commandant and his party in a flight to Noumea, New Caledonia, for a conference with Halsev and his major commanders concerning Guadalcanal. During this conference Holcomb raised the question of command relationships in the amphibious force and made certain recommendations concerning organizational and relationship command changes in Turner's force. After his retirement, Admiral Turner later told his biographer that he had not been adverse to these changes.20

After approval had been given by Halsey, Nimitz, and King, the command structure in Amphibious Force, South Pacific, was changed as follows on 16 November 1942:

- a. All Marine units were detached from PhibForSoPac.
- b. All Marine Corps organizations in the South Pacific Area, except Marine Corps aviation, regular ships' detachments, and units in the Ellice Islands and the Samoan Defense Group, were assigned to I Marine Amphibious Corps.
- c. For coordination of operations, joint planning would be conducted by

¹⁷ Peck ltr 1966.

¹⁸ Ibid. Commenting on this situation, Major General Omar T. Pfeiffer, Fleet Marine Officer and Assistant War Plans Officer at CinCPac during this period, stated: "I had personal knowledge of the differences between Gen Vandegrift and Adm Turner, as told to me by Gen Vandegrift in Oct '42, when I was at Guadalcanal with Adm Nimitz. I advised Adm Nimitz of these differences." MajGen Omar T. Pfeiffer ltr to CMC, dtd 19Apr66, hereafter Pfeiffer ltr. Attempting to put the Vandegrift-Turner command relationship in perspective, General Pfeiffer continued: "It was my privilege to serve intimately with Admirals Nimitz and King and to have almost daily personal contact with Commandants Holcomb and Vandegrift. My experiences, therefore, were with the high command and I have restricted my comments to what I learned on that level. . . . Although command relations with Admiral Turner were not satisfactory, I consider him the exception rather than an example of normal relations." Ibid.

¹⁹ Vandegrift and Asprey, Once A Marine, p. 183.

²⁰ Dyer, "The Amphibians," p. 6-30.

CG, IMAC, and ComPhibForSoPac under the control of ComSoPac.²¹

In addition, it was determined that in the future, after the landing force commander had landed, control of the troops ashore would revert to him in his capacity as commander of a task force established in the operation order to conduct the shore phase of the operation. An alternative to this was that Marine Corps units would revert to Marine Corps command when and as directed by ComSoPac or, as the Allies tightened the ring around Japan, by the area commander.

Although the pattern embodied in this directive was the one followed throughout the war in the Pacific with but few modifications, it took a little while before the concept of separate functions prevailed. As Admiral Spruance's former chief of staff recalled:

The problem of the transfer of responsibility from the Commander Joint Expeditionary Force to the Commander Expeditionary Troops continued to plague Admiral Turner and General [Holland] Smith until an agreement was reached during the planning for 'Galvanic.' [The invasion of Tarawa in November 1943].

I was not a witness to any arguments the two commanders may have had, but each came to me privately and complained about the other.... My job was to reassure them, quiet them down, and try to solve their differences. I could get no help from Admiral Spruance. His attitude was 'They both know what I want and they will do it. There is no need of prescribing definitely a solution.' I insisted that it was essential

to include in our order a definite statement of the transfer of responsibility, not only to satisfy the two commanders but so that the entire force would understand.

I continued to draft proposed paragraph 5s [pertaining to command] of our operations plan until I finally reached a wording that was satisfactory to both Turner and Smith.

I have not got the plan before me but my notes indicate that para. 5 read in part like this:

'The Commander Joint Expeditionary Force commands all task organizations employed in the amphibious operations at all objectives through inter-related attack force commanders. The Commanding General Expeditionary Troops will be embarked in the flagship of the Commander Joint Expeditionary Force or stationed ashore when the situation requires, and will command all landing and garrison forces that are ashore.

Landing Forces, after their respective commanders have assumed command on shore, will be under the overall command of the Commanding General Expeditionary Troops.

Commander Joint Expeditionary Force is designated as second in command of this operation.'

There seemed to be no difficulty in accepting the provision that the landing force commanders would inform their respective task group commanders when they assumed command on shore.

Although Turner and Smith disagreed with much ill humor during the planning stages of Galvanic, Flintlock [the Marshalls landings], and Forager [the Marianas campaign], the minute they were embarked together in the flagship of the Comdr. Joint Expeditionary Force, friction disappeared and cooperation and collaboration was excellent.

The command arrangements established for Galvanic set the pattern for Flintlock

²¹ ComSoPac msg to TF Commanders SoPac, dtd 16Nov42 (OAB, NHD).

and Forager, and no further problems arose.22

LOGISTICS

Another important lesson learned during the first year of the American offensive in the Pacific was that the logistical aspect of an amphibious operation was as vital to the success of a landing as were the assault tactics employed to reach and stay on the shore. Like the negative influence of the Gallipoli debacle on the evolution of so many other facets of amphibious doctrine, the failure of basic logistics planning during this World War I campaign spurred Marine planners on to develop sound logistical theory and techniques. Despite all efforts to the contrary, however. most if not all logistical problems that conceivably could occur during an amphibious operation cropped up in the preparations for and later at Guadalcanal.

The key to amphibious logistics planning developed by the Marine Corps in the prewar period was the "combat unit loading" of transports. This practical process involved the sequential loading of supplies and equipment in order to support the anticipated tactical scheme ashore. Combat loading was finally refined to the point where, if possible, all material belonging to a single organization was stowed in the same part of a ship. Because the tactical requirements for each amphibious assault were different, however, combat loading could not be standardized, and each load had to be planned by someone knowledgeable in logistics and familiar with the scheme of maneuver for the assault phase of the operation.

Trained to cope with the specialized nature of amphibious logistics and versed in all of its myriad details was the Transport Quartermaster (TQM), a Marine officer assigned to duty aboard each amphibious assault ship. He was required to be familiar with not only the weight and dimension of each item of Marine issue that might conceivably be taken into combat, but also every characteristic of the particular ship to which he was assigned. The TQM therefore had to become familiar with the exact location of all holds and storage spaces and their dimensions in cubic and square feet. Because modifications, not shown in ships' plans, had often been made in troop cargo space of the vessel, the TQM was required to obtain an accurate remeasurement of holds, their hatches, and loading spaces.

The Marine Corps had acquired some, but not enough, practical experience in combat loading during fleet landing exercises held between 1935 and 1941. The lack of suitable transports and the uncertainty at times as to ports of embarkation and dates of availability of ships limited the full application of these doctrines in practice and prevented the Marines from gaining a real appreciation of what combat loading would be like under wartime conditions.

This lack was evident during the preparations for Guadalcanal. When the 1st Marine Division left the United States, it was headed for New Zealand, the staging area rather than the target, and most of the ships transporting division units were loaded organization-

²² RAdm Charles J. Moore ltr to Hd, HistBr, G-3 Div, HQMC, dtd 2May66.

ally.23 The reason for this was because General Vandegrift and his planners had been told that the division was to "be the nucleus for the buildup of a force which would be trained for operations which might come late in 1942." 24 When 7 August was announced as the date for the invasion of Guadalcanal. a D-Day that was much earlier than had been expected, the division had to unload its ships at Wellington and immediately reload them for combat. Reloading was expedited and went relatively well for all groups except one. which found the 11-day period required to accomplish this task something akin to a nightmare.²⁵

At the objective, the inability of the landing force to relieve the congestion on the beaches, as men and supplies poured ashore, was as great and insoluble a problem during the war as it had been in the prewar landing exercises. Before World War II, no separate shore party organization had been established within the T/O for a Marine infantry division, with the result that labor

forces had to be drawn from the tactical units for this purpose. The mission of the latter was thus affected adversely.

In the prewar years, when a simulated enemy was introduced to add realism to a fleet landing exercise, it proved difficult to achieve the requisite order and control of the beaches. In recognition of this problem, early amphibious warfare doctrine provided for the establishment of a beach party, commanded by a naval officer entitled a Beachmaster, and a shore party—a special task organization-commanded by an officer from the landing force. Such primarily naval functions as reconnaissance and marking of beaches, marking hazards to navigation, control of boats. evacuation of casualties from the beach. and the unloading of landing force materiel from the boats were assigned to the beach party. The duties of the shore party encompassed such functions as control of stragglers and prisoners, selection and marking of routes inland, movement of supplies and equipment off the beaches, and assignment of storage and bivouac areas in the vicinity of the beach. The Tentative Landing Operations Manual did not stipulate the strength and composition of the shore party, but only stated that it would contain detachments from some or all of the following landing force units: medical, supply, engineer, military police, working details,26 communications, and chemical warfare. Although the beach and shore parties operated independently, the manual called for their

²³ "I think that this tends to paint a better picture than actually existed. It is my recollection as the logistic staff Marine on Halsey's staff group (Vice Admiral Robert L. Ghormley, ComSoPac at the outset), that we had until about November 1942 for build-up and training in New Zealand and therefore there was no combat loading for the 1st Division. All cargo was unloaded at Wellington and reloaded (combat load). The material for which there was no space remained in Wellington for subsequent displacement forward." BGen Joseph H. Fellows ltr to Hd, HistBr, G-3 Div, HQMC, dtd 25Apr66.

²⁴ Hough, Ludwig, and Shaw, Pearl Harbor to Guadalcanal, p. 249.

²⁵ See *ibid.*, pp. 249-250, for the trials and tribulations of this unit.

²⁶ It is interesting to note that, although incongruous, "working details" is the exact term appearing in the *Tentative Manual for Landing Operations*.

commanders and personnel to observe the fullest degree of cooperation.

The solution to these deficiencies was found in 1941, when, based on the recommendations of Major General Holland M. Smith, a joint board consisting of Army, Navy, Marine Corps, and Coast Guard officers recommended to Rear Admiral Ernest J. King, Commander in Chief, Atlantic Fleet, that: (1) as a component of the landing force the beach and shore parties be joined together under the title Shore Party; (2) the beach party commander be designated both as the assistant to the shore party commander and as his advisor on naval matters; and (3) the responsibility for unloading boats at the beach be transferred from the naval element to the landing force element of the shore party.27

These changes were officially adopted on 1 August 1942 as Change 2 to Fleet Training Publication 167. Earlier that year, the size of the Marine division had been increased by adding a pioneer (shore party) battalion of 34 officers and 669 enlisted Marines. The T/O change was made on 10 January 1942, a date too late for the personnel concerned to acquire practical experience in large-scale exercises, where the techniques of handling vast quantities of supplies and the adequacy and strength of the new organization could have been tested.

At Guadalcanal, where logistical doctrine was put into practice, some glaring deficiencies were uncovered. To begin with, at that critical point in the war, the number of ships available for the operation was limited, necessitating a careful screening of the landing force equipment that was to be carried to the target. No gear that was in excess of tactical requirements could be loaded in assault shipping, nor was there enough hold space for all of the division organic motor transport. Most of the quarterand one-ton trucks were loaded aboard ships, but 75 percent of the heavier rolling stock was left behind with the rear echelon. When finally embarked, the Marines carried supplies for 60 days, 10 units of fire for all weapons, only enough individual gear to live and fight, and less than half of the vehicles of the division.

The Guadalcanal operation also demonstrated that an increased number of TQMs was needed to supervise all phases of loading and embarkation. In addition, events showed that boat crews well trained in seamanship and smallcraft handling were required for the rapid unloading of ships, movement to the beach, and the return to the ships for other loads of cargo. Although this phase of assault landings was improved somewhat during the course of the war, comments concerning the operations of boat crews at Okinawa give rise to the observation that even at the end of the Pacific fighting there was still considerable room for improvement.²⁸

A primary source of concern at Guadalcanal on D-Day and after was the slowness with which supplies were moved from the landing craft to the beaches and then to supply dumps inland. Quite simply, General Vandegrift

²⁷ CG, LantPhibFor PrelimRpt to CinCLant on New River Exercise 4-12Aug41, dtd 27-Aug41.

²⁸ See pt II, chap 5, p. 159, supra.

was faced at this critical point of the operation with a manpower shortage that had been predicted during the planning phases. In view of the uncertainty of the situation on a hostile beach, he believed that he could not spare men from combat units to augment the 500 Marines in the 1st Pioneer Battalion. The mounting stack of supplies on the beaches offered a lucrative target to Rabaul-based Japanese aircraft, but fortunately for the American forces ashore, the enemy concentrated on shipping in the transport area rather than materiel on the beaches. "'Had the Japanese set fire to the supplies towering high on the Guadalcanal beachhead,' to quote Vandegrift, 'the consequences might well have been incalculable and ruinous.' " 29

Although enemy threats to the beachhead became negligible as the war progressed—that is, with the exception of the period of the Kamikazes—the logistical problems inherent in an amphibious assault landing never completely disappeared. Even under optimum conditions, such as those that existed on L-Day at Okinawa where there was no opposition to the landing, logistics problems continued to crop up from the very inception of an operation and were among the most difficult that the invasion force commanders had to solve. Quick and easy solutions were seldom if ever within grasp, for amphibious logistics has always been an immense and complex factor.

The Guadalcanal landings began the second or limited offensive period of the

war in the Pacific. "So limited was it at first, that all of our efforts for several months were exerted primarily to hold what we had taken at Guadalcanal." 30 Operations in this second period were conducted chiefly in the Solomons-New Britain—Eastern New Guinea area and may be said to have lasted until November 1943. As one student of military history has written, the primary lesson of Guadalcanal "was that without the FMF, the operation could never have happened." 31

The United States entered the offensive period in November 1943 when the Central Pacific campaign opened with the Gilberts operation. This phase of the war was marked by growing American strength as new ships joined the fleet and additional troops became available. In November 1942, there were 69.320 Marine ground troops in the Pacific; this number increased to 100,845 a year later. 32 Marine aviation strength increased proportionately. In this third war period, vast forward area bases were constructed from which these growing forces could mount and stage for future operations.

Although the war in the South Pacific was primarily a holding action, which in the end became fully offensive in character, the Central Pacific campaign was a true offensive from the outset. The terrain of the targets here was entirely different from that experienced in the South Pacific, and the targets themselves were not only a series of "a

²⁹ Quoted in Isely and Crowl, Marines and Amphibious War, p. 132.

³⁰ Spruance, "Lecture," p. 541.

³¹ Heinl, "The USMC," p. 1320.

³² FMF Grd Status Rpts, Nov42, Nov43.

tiny, isolated, completely and densely fortified atolls or small islands" ³³ but also larger islands such as those found in the Marianas. In the conduct of the fighting in the Central Pacific and in the selection of targets, many of Ellis' prophecies of the 1920s became reality.

It has been accurately stated that:

If the battles of the South Pacific proved that the Fleet Marine Force was ready for war, those of the Central Pacific demonstrated its grasp and virtuosity in amphibious assault. Except for Okinawa-which was really not a part of either South or Central Pacific campaigns—the entire roll of Central Pacific battles, from Tarawa to Iwo Jima, was by necessity a series of sea-borne assaults against positions fortified and organized with every refinement that Japanese laboriousness and ingenuity could provide. To reduce such strongholds was truly amphibious warfare a l'outrance [to the utmost]—the assaults which the Marine Corps had foreseen and planned for during the decades of peace.34

Between the invasions of Guadalcanal on 7 August 1942 and of Tarawa on 20 November 1943, Marine forces had been involved in assault operations in the Central and Northern Solomons. During the first year of offensive operations. and indeed until the end of the Pacific War, amphibious warfare doctrine was modified without seriously affecting basic principles. Two primary factors generated these modifications-increased American production and refinement of existing techniques in amphibious operations. Each of these factors had far-reaching influence on

the reassessment and transformation of the following essentials of an amphibious operation:

- 1. Preliminary preparation of the target [by air and naval gunfire].
- [Air bombardment and naval gunfire] in close support of the landing.
- 3. Logistic support of the landing.
- 4. Landing craft.
- 5. Landing force communications.
- 6. Assault techniques and tactics.35

Amphibious assaults were uniformly successful throughout the course of operations in the Pacific because two of the principles of war-surprise and concentration of forces-were generally followed. In the final period of the war, it became not only practicable but possible to subordinate the former to the latter because American naval and air forces had gained control of a vast area above and surrounding the targets. Consequently, objectives were sealed off and the enemy could not reinforce a garrison in the face of an impending American amphibious assault. Therefore, U.S. forces could and did sacrifice surprise without endangering any landings.

LANDING CRAFT

Increased production at home and the resultant flow of new types of weapons and equipment overseas did not materially affect the basic pattern of amphibious operations. The debarkation of Marines into landing craft from amphibious transports, the formation of as-

³³ Heinl, "The USMC," p. 1319.

³⁴ Ibid., p. 1320.

³⁵ These six arbitrary categories are those noted in *ibid.*, p. 1322.

sault waves, and the trip to the beach itself all remained essentially unchanged. New and improved amphibious vessels and vehicles, however, permitted American forces to conduct landings in a more expeditious manner.

The Fleet Marine Force pioneered in the 1930s the development and testing of landing craft, most notably the shallow-draft Eureka, designed by Andrew J. Higgins, a shipbuilder in New Orleans. Despite the fact that the Navy had developed an experimental type of its own, the Higgins boat "gave the greatest promise, for it could push itself aground on the beach and then retract. In fact this boat was the ancestor of the LCVP (Landing Craft Vehicle and Personnel) that played an important part in the amphibious operations of World War II." 36 Because of its rather fragile hull, however, the Higgins boat could not negotiate the reefs offshore of many of the island targets in the Pacific, whereupon another Marine Corps-sponsored and -developed item, the amphibian tractor, orginally conceived for employment in logistical support, was fully utilized as a tactical weapon.

The importance and capabilities of the versatile amtrac as a landing vehicle as well as an assault weapon were fully demonstrated at Tarawa, although they had been employed earlier in the war in the Solomons. On Guadalcanal, the amphibian tractors were used to carry cargo from ship to shore, and once on the island, the artillery employed them in the role of prime movers. "Once in position, however, the gunners found the amphibian was a creature of mixed virtues; tracked vehicles tore up comm wire, creating early the pattern of combat events that became too familiar to plagued wiremen." ³⁷ The amtrac began its career on Guadalcanal in a modest manner, and its "usefulness exceeded all expectations"; ³⁸ nobody, however, envisioned using the weird vehicle in much more than a cargo-carrying capacity.

After Tarawa, however, "Never again in the Pacific War were assault troops to be handicapped by serious shortages of this vital piece of equipment." ³⁹ Amphibian tractors were later armored and armed with guns, howitzers, and flamethrowers, and utilized to carry the assault wave into the beachhead.

Also making its first appearance in a Central Pacific campaign was the DUKW. Developed for the Army to serve as ship-to-shore cargo and troop transfer vehicles where harbor facilities were inadequate, the value of this amphibian truck was initially exhibited at Kwajalein, where it transported supplies and equipment—mainly artillery and ammunition—to the beaches. When ashore, the DUKWs also supplemented the organic motor transport of the land-

 $^{^{\}rm se}$ King and Whitehill, King's Naval Record, p. 320.

³⁷ Hough, Ludwig, and Shaw, Pearl Harbor to Guadalcanal, p. 256.

³⁸ Ibid., p. 256n. Not everybody was enthused about the amtrac, for, according to General Pfeiffer, Admiral Turner ". . . recommended no further amtracs because they rusted on the beach at Guadalcanal. . ." Pfeiffer ltr.

³⁹ Isely and Crowl, Marines and Amphibious War, p. 583.

ing force in support of the operation.⁴⁰ In all Marine operations in the Pacific after Kwajalein, Army DUKW companies, and Marine DUKW companies in the later stages, were attached to the divisions involved.

British developmental experiments with seagoing landing ships furnished the United States with an insight to solving the problem of getting amphibious forces and all of their combat gear ashore in as complete a package as possible. The most important of the larger landing vessels developed in the war was the LST, which quickly attained a reputation for being "the workhorse of the amphibious fleet." ⁴¹

Although hydrographic conditions in the Central Pacific often prevented LSTs from reaching the shore to load or unload their cargoes, these vessels were ideally suited as sea-going transports for DUKWs and amtracs, which could easily offload into the water from the huge LST bow ramp. At the staging area for the Marianas invasions, assault troops and amphibian vehicles were carried to the target on LSTs for the first time in the Central Pacific. This proce-

dure became commonplace in later World War II amphibious assaults in this area.

Depending on how and for what purpose they had been modified, LSTs were employed as offshore radar stations, repair ships, and hospital ships. They were also used as floating platforms from which small spotter planes were launched and recovered by Brodie Gear, which may very roughly be compared to a giant slingshot.

American adoption and further modification of yet another type of landing craft, the LCI, also resulted from earlier British experimentation. Initially employed with ramps on either side of the bow for the rapid offloading of infantry troops at or close to the beach, coral outcroppings fringing the island objectives in the Central Pacific prohibited their employment as originally conceived. The LCIs were then converted to gunboats and rocket and mortar boats, and were assigned to the gunfire support group of the amphibious landing force for the purpose of providing close-in fire support of the landing. They first appeared in this role during the invasion of the Treasury Islands.

Both tactical and logistical requirements gave impetus to the development of a family of various types of landing craft and to the modification and improvement of those already in production and service. The considerations of basic amphibious doctrine were constant factors when the configuration and future uses of new types of landing craft were being determined. Fundamentally, these craft had to give the ship-to-shore movement greater power and flexibility and expedite the landing of the supplies

[&]quot;The DUKW "was valuable only to the extent that nothing else was available to the artillery. It was rated at 5,000 pounds capacity in moderate surf. The 105mm howitzer weighed 5,000 pounds all by itself. Consequently, we had to overload to get a skeleton crew, a limited amount of ammunition, howitzer, and section gear in one DUKW. Until DUKWs were modified to transport the 105, we had to beat out the sides to get the piece aboard. The only reason that artillery used this vehicle was because the amphibian tractors were always assigned to the infantry." LtCol Robert C. Hilliard comments on draft ms, dtd 9Dec65.

⁴¹ Isely and Crowl, op. cit., p. 583.

and equipment belonging to and in support of the landing force.

COMMUNICATIONS

Other technical innovations, which modified but left unchanged amphibious doctrine and helped to improve the control of ship-to-shore movement and operations ashore, appeared in the field of communications. Improved communications procedure and the development of highly sophisticated radio equipment, which was better suited for employment in amphibious operations than that which had been available at the beginning of the war, soon emerged as a result of the lessons learned in battle.

The most critical period of all in an amphibious assault is immediately before and during the ship-to-shore movement. It is at this time that effective command control over scattered subordinate units is difficult to maintain, especially without an optimum communications performance. Many factors led to a communications breakdown at various times at Tarawa. The interrupted contact between the attack force commander's flagship and the forces ashore was one that was fraught with the most dangerous consequences. After Tarawa, few such breakdowns recurred because of the introduction into the Pacific of the amphibious force flagship (AGC, which stands for Auxiliary General Communications).

That new type of naval auxiliary . . . had been improvised for Admiral Hewitt in the Salerno operation because the network of communications in modern amphibious warfare had become so vast and complicated, and the officers and men

necessary to staff amphibious force headquarters so numerous, that no ordinary combatant or auxiliary ship could hold them. 42

Along with the improved control of operations overall provided by the equipment and facilities of the AGC was an attempt to ensure that no communications gap would again occur in amphibious assault. To gain this assurance control craft bristling with the most modern communications equipment available were stationed at the line of departure. Not only did these craft organize, control, and shepherd to the beachhead the vessels and amphibious vehicles comprising the initial assault wave, but they also coordinated the landing of subsequent waves.

Technical refinements and modern, up-to-date equipment served together to make an amphibious assault a smoothly functioning and relatively simple type of operation. At the end of the war most if not all kinks had been ironed out. By 1945, testing and practice under combat conditions had given American commanders improved and coordinated supporting arms, close air support, and naval gunfire support systems.

SUPPORTING ARMS

Because coordination and control figure so importantly in the conduct of an amphibious operation, every effort was

¹² Samuel Eliot Morison, Aleutians, Gilberts and Marshalls, June 1942-April 1944—History of United States Naval Operations in World War II, v. VII (Boston: Little, Brown and Company, 1960), p. 207, hereafter Morison, Aleutians, Gilberts and Marshalls.

bent in developing all of the tools and techniques that would make each venture a complete success. Coordination of all three elements of the amphibious force and especially the three supporting arms-air, artillery, and naval gunfire -was vital. The communications failure at Tarawa provided the medium in which the Joint Assault Signal Company was nurtured. The nucleus of Army, Marine, and Navy communications personnel around which JASCO was formed came from fire support ships, air liaison parties, and shore fire control parties. The JASCO, employed only in the course of amphibious operations, served as a single administrative and housekeeping unit for the naval gunfire teams, air liaison parties, and shore party communication teams required by a division during an assault landing. Just prior to and in the course of operations, all of these teams were parcelled out by attachment to the rifle regiments and battalions of the division. The establishment of the JASCOs resulted in a reduction in personnel and operational requirements of their former parent organizations, because the JASCO required fewer skilled communicators who, by employing uniform techniques and radio procedures, reduced the amount of unnecessary traffic and thus unclogged previously overworked radio circuits.

Complementing the JASCOs and also providing an additional measure of coordination and control to the conduct of the amphibious operation were land-based fire support coordination centers (FSCCs), which appeared for the first

time in the war at Iwo Jima.43 The establishment of the coordination centers ashore simply was an extension to a point closer to the scene of action of the control exercised aboard the AGC by the task force commander, and permitted a more rapid response to the requests of the infantry unit commanders, although it did not always work out that way. At Okinawa, final authority for the allocation and selection of supporting fires was vested in the artillery representative in the Target Information Center, who generally made his decision in accordance with the advice and recommendations of the representatives of air and naval gunfire.

From the Marine Corps point of view, air support of ground troops by Marine pilots flying Marine aircraft never reached a satisfactory level during the Pacific War. In fact, many World War II Marine aviation commanders considered that their squadrons, groups, and wings were never employed to maximum capability with respect to their tactical functions from a time immediately after Guadalcanal until the Philippines and Okinawa campaigns. In late 1943 and the early months of 1944, tedium and boredom were the order for Marine pilots who, day after day, flew the so-"Bougainville Milk Run," or called rebombed oft-attacked bombed and

⁴³ According to Colonel Robert D. Heinl, Jr., former 3d Marine Division Naval Gunfire Officer, "What we had on Iwo was just a single small-size blackout tent where we kept a modest situation map, a few radio remotes, and our whiskey. The 3d Division was the only unit that did this; neither of the other divisions was that institutionalized." Col Robert D. Heinl, Jr., ltr to CMC, dtd 27May66.

atolls and islets that were in the backwash of the war. It may have been good experience for young Marine aviators, but it wasn't the type of combat for which they had been trained.

The situation improved with the assignment of Marine squadrons to the Philippines and Okinawa operations. Attached to MacArthur's forces, the Marines amassed an outstanding record of successful and fruitful close air support missions, and proselytized a number of Army commanders who had not previously been aware of the capabilities of this supporting arm. During Okinawa, close air support was flown for the most part by carrier-based Navy flyers, while Marine pilots of TAF flew combat air patrols and provided the air defense of the island. Although these TAF aviators did the most to blunt the Kamikaze threat and downed a creditable if not entirely confirmed number of enemy planes, they still did not fulfill what has come to be recognized as the primary mission of Marine aviation, close air support of Marine ground troops.

The request that Marines support Marines was not based on pride of service alone, as some have suggested—Marine ground commanders were happy to receive air support from any source, provided it came in immediate response to the initial request and did the job for which it had been requested. A less-thancompletely satisfactory performance in these two aspects of air support served as the crux of Marine dissatisfaction with the type of support they received until late in the war. This discontent was very strongly voiced in the operations and action reports following the Marianas campaign, where Marine commanders noted that Navy control procedure was relatively inflexible and caused long, needless delays between the request for a mission and its final execution. Another cause for aggravation was that these missions were controlled by naval officers on board ship and out of realistic touch with the situation ashore.

In the Guam campaign, the most critical area of air support operations was communications. for Requests strikes originated with air liaison parties assigned to each infantry battalion and regiment, and had to be approved up the chain of command and by both division headquarters and the Commander, Support Aircraft, Attack Force. Only one radio circuit, the Support Air Direction net, was made available for these requests, and it was crowded at all times. Additionally, "very few close support strikes were carried out on time or within limits set by requesting agencies" for "the time consumed in request, processing, approval, and final execution was generally 45 minutes to an hour or more." 44 Despite the belief of the Commander, Support Aircraft at Guam that "the time spent [was] justified by the success of the missions, ground units generally asked for more immediate control of planes by air liaison officers and for a method of operations and system of communications that would ensure a faster response to the needs of assault troops." 45

Concluding that air liaison parties should have more direct contact with supporting planes, the Commander, Support Aircraft, Pacific Fleet, backed

⁴⁴ Shaw, Nalty, and Turnbladh, Central Pacific Drive, p. 574.

⁴⁵ Ibid.

the Marines in his comments on air operations in the Marianas.46 He also called attention to the need for greater understanding "on the one hand by the Ground Forces of the capabilities and limitations of aircraft, and on the other hand by the pilots of what they are supposed to accomplish." 47 The problem of control was eased somewhat at Iwo and Okinawa, where Marine LFASCUs and the ALPs were given greater authority and provided a quicker response to the requests of infantry commanders, but full control remained with the command ship-based Navy CASCUs for greater portion of these two the operations.

One Marine demand that was never completely answered was to have Marine squadrons in support of the infantry from the outset of an amphibious assault. At the end of the war, and then too late for their full employment, some Marine escort carriers appeared in the Pacific. Marine close air support techniques and operations never reached full fruition during the war. Not until Korea, where the experience gained in World War II and in postwar landing exercises was tested in the crucible of combat, did Marines fly close support missions for other Marines for any considerable period.

The operations leading to the capture of Tarawa provided the source of many lessons learned, not the least of which was the importance of the role of naval gunfire in an assault on a strongly defended island. Although this should have been apparent, American commanders learned that in order to soften up the target for a landing, the preliminary bombardment had to be heavier and sustained for a longer period than had been the case in previous operations. More importantly, task force commanders learned that:

. . . the Japanese shore battery could be attacked at short range with reasonable impunity; ships could 'fight forts,' at least Japanese forts; and no longer would the concept of gunfire support in the Central Pacific require that ships maneuver at high speeds while firing at long range; indeed the opposite was recommended by Admiral Hill when he suggested that destroyers operate close enough to the beach to use their 40mm.⁴⁸

What this meant was that in order to reduce casualties—especially during the phase-enemy emplacements would have to be destroyed rather than just neutralized. This concept was a complete reversal of naval gunfire doctrine to that time. Another significant lesson learned about naval gunfire support at Tarawa was "the vital necessity of reducing the time lag between the lifting of fires and the touchdown of the leading wave in order to reduce the opportunity of the defender to recover from the shock of the bombardment. ..." 49 All in all, "the lessons of Tarawa showed the 'doubting Thomas' that effective gunfire support required a thorough knowledge of the gunnery problem. ..." 50 Essentially, in view of the nature

⁴⁰ ComSptAirPacRpt of Ops in Spt of the Capture of the Marianas, dtd 11Sep44, p. 30 (OAB, NHD).

⁴⁷ Ibid., p. 9.

⁴⁸ Col Donald M. Weller, "Salvo—Splash!" USNI Proceedings, v. 80, no. 8 (Aug54), p. 839.

⁴⁹ *Ibid.*, p. 849.

⁵⁰ Ibid.

of Japanese island redoubts in the Central Pacific scheduled for future attack, the performance of naval gunfire support had to improve greatly.

One step taken along these lines was the establishment of a shore bombardment training program at Pearl Harbor in September-October 1943. Kahoolawee Island in the Hawaiian group was utilized as a bombardment range at which both fire support ships and their crews and shore fire control parties practiced naval gunfire support techniques that were to prove successful in subsequent operations. According to one observer, the Commander, Cruiser-Destroyer Forces, Pacific Fleet:

... took quite a hard-boiled attitude toward an unsatisfactory performance over this course—and no destroyer went into the forward area without demonstrating proficiency at Kahoolawee.⁵¹

Marine commanders never disputed the importance of naval gunfire in support of a landing, and acknowledged its dominant position in comparison with the other supporting arms available to ground forces. "This dominance can be measured by various yardsticks such as weight of fire, rapidity of response, all-weather capability, economy, uninterrupted availability, and peak power during the beach assault itself." 52 Once artillery is ashore, however, it becomes the dominant arm. In general, landing force commanders wanted all of the naval gunfire support they could get; three notable occasions when ground commanders were amply supported were the Marshalls, Guam, and Okinawa.

The amount of naval gunfire available for other operations was limited, however, by certain considerations. For example, during the early stages of the war at Guadalcanal, the threat to the landing by the Japanese fleet forced the U. S. task force commander to reduce the strength of the support force by diverting some ships to stem that threat. At Iwo, a portion of the fleet was assigned to cover the carrier strikes on Tokyo in order to reduce the Kamikaze menace. These, among others, were the reasons given for the fact that the landing forces could not get all of the NGF support that they wanted and needed.

Finally, naval gunfire preparation of an objective prior to a designated D-Day was necessarily limited early in the war in order to maintain the principle of surprise. American naval superiority in the latter stages of the fighting permitted the sacrifice of surprise without endangering an assault landing. It was not only superior strength that allowed tactical and even strategical surprise to be subordinated to ensure the capture of the beachhead. Improvement in the techniques of employment and delivery of naval gunfire did much to guarantee the success of an operation.

Following Tarawa, naval gunfire doctrine was thoroughly reappraised. As pointed out earlier, one conclusion reached was that while area fire could be employed for neutralization in the prelanding period on the morning of a D-Day, it could not effectively destroy enemy gun positions and well-constructed defenses. In order for NGF to

⁶¹ Weller, op. cit., USNI Proceedings, v. 80, no. 9 (Sep54), p. 1017.

⁵² Col Robert D. Heinl, Jr., "The Gun Gap and How to Close It," *USNI Proceedings*, v. 91, no. 9 (Sep65), p. 28.

perform its primary task, it was vital that support ships "deliver prolonged deliberate destructive pinpoint fire against known or suspected difficult targets." ⁵³ Accordingly, gunfire support vessels, including battleships, would have to move in close to the beaches. At Kwajalein, NGF was delivered at constantly closing ranges, down to 1,800 yards. Samuel Eliot Morison quotes a conversation that allegedly occurred on the task force flagship bridge after Admiral Turner had given orders for the fire support ships to close the range:

"C.O. of a battleship: 'I can't take my ship in that close.'

Turner: 'What's your armor for? Get in there!" 54

A direct result of the lessons learned at Tarawa was the successful and rapid capture of Kwajalein with significantly smaller losses. Subsequent amphibious operations in the Pacific benefitted similarly. The conduct of amphibious assaults in the period following the Gilberts campaign was so vastly improved and the techniques of amphibious warfare refined to such a degree that, in less than a year after Tarawa was secured, Marines landed on Tinian on 24 July 1944 in what Admiral Spruance considered "was, perhaps, the most brilliantly conceived and executed amphibious operation of the War." 55 General Holland M. Smith, commander of the Expeditionary Troops for both Saipan and Tinian, called the latter one of those

"enterprises . . . that . . . become models of their kind. . . . If such a tactical superlative can be used to describe a military maneuver, where the result brilliantly consummated the planning and performance, Tinian was the perfect amphibious operation in the Pacific war." 56

Close on the heels of the end of the Marianas campaign came the bitterly fought battles in the Philippines and on Iwo Jima and Okinawa. The successful amphibious assault at each of these targets was a logical culmination of all lessons learned since Guadalcanal and demonstrated a determination not to repeat earlier mistakes and shortcomings.

Viewing the Pacific War, 57 Admiral Spruance speculated on three factors that stand out in the development of naval warfare. These were the great growth of carrier strength, the improved ability to make amphibious landings against heavy resistance, and the increased capacity for logistical support of the fleet at ever-increasing distances from Pearl Harbor. One can charge the Marines' success in the conduct of amphibious warfare to the same three factors. Vital to all this, however, was the development of new techniques and refinement of the old which neither blindly adhered to basic amphibious warfare doctrine nor completely disregarded it either. This thesis best describes the foundations of the strategy leading to victory.

⁵³ Isely and Crowl, Marines and Amphibious War, p. 587.

⁶⁴ Morison, Aleutians, Gilberts and Marshalls, p. 260n.

⁵⁵ Spruance, "Lecture," p. 550.

⁵⁸ Gen Holland M. Smith and Percy Finch, Coral and Brass (New York: Charles Scribner's Sons, 1949), p. 181, hereafter Smith and Finch, Coral and Brass.

⁵⁷ Spruance, "Lecture," pp. 554-555.

THE JAPANESE

But what of the enemy? In the Pacific, the Allies faced a fantastically implacable, determined, and aggressive foe, who had a strong capability for organizing the ground and constructing defensive works of great strength.

As individual soldiers and small unit fighters, the Japanese were probably unsurpassed in courage and tenacity, but these attributes were not complemented by effective tactical direction. Although the Japanese Army had good field artillery, the support of a flexible artillery organization was lacking. After the loss of Guadalcanal, the Japanese ground troops were denied anything that even resembled effective air support and for all practical purposes, the Japanese were unable to maintain an air offensive that was even worthy of the name. By the end of the Gilberts operation, and certainly by the time that Saipan was invaded, the island outposts defending the Empire had been completely isolated and beyond any hope of reinforcement.

American amphibious assaults in the Central Pacific rapidly took on a pattern which seldom varied throughout the rest of the war. This program was set by the generally small size of the objective combined with the high density and great strength of the defense, particularly at the beachhead. The classic example of this, perhaps, is Peleliu. Once American and Japanese forces were in contact, the determination of the enemy to fight until death and the impregnability of his defenses tended to neutralize the overwhelming fire superiority of the Americans. "This forced our riflemen, with some assistance from combat engineers and tanks to assume the cruelly expensive task of literal extermination of all resistance, long after any hope of vital victory remained to the Japanese." 58 This conclusion is particularly valid in relation to Peleliu, Iwo Jima, and Okinawa, and certainly the latter, where General Ushijima's Army "extracted the Thirty-second victory." 59 for maximum cost our In an attempt to salvage something in the face of impending defeat, the Japanese finally resorted to the program of Kamikaze attacks in the hope that resulting American losses would force the United States to tire of the war and end it. Although U.S. casualties mounted as a direct result of these attacks, the war effort was not deterred.

The myth of enemy invincibility, and his reputation for cunning and ruthlessness emerged from the record of the Japanese Army in China in the 1930s, the sneak attack on Pearl Harbor, and the relative ease of initial Japanese conquests in Southeast Asia. Marine Corps attitudes towards the enemy were first formed in Shanghai and later tempered in combat at Guadalcanal. The Marine estimate of the opponent basically took two forms. The first was that the Japanese could be defeated by employing their own tactics against them, and by becoming as adept as the enemy in jungle warfare. The Marines were not novices in fighting in the tropics, for many of the regulars had received their baptism of fire in the Banana Wars. The second attitude, one of deep mistrust, was

⁵⁸ Col Donald M. Weller, "Firepower and the Amphibious Assault," *Marine Corps Gazette*, v. 36, no. 3 (Mar52), p. 56.

⁵⁹ Ibid.

based on a number of incidents which had occurred in the early days of the war in the Philippines and at Guadalcanal.

One specific episode at the root of this mistrust which strongly affected the Marine temper when it became known was the unfortunate Goettge Patrol on Guadalcanal. 60 As soon as the particulars of what had happened to the patrol reached the rest of the division:

... hatred for the Japanese seared the heart of the Marine Corps. This episode ... followed by devious trickery, such as playing dead before tossing a grenade, made it difficult to indoctrinate Marines on Guadalcanal and later with the necessity of taking prisoners of war for the purpose of gaining information. Such an attitude, combined with the adamant refusal of most Japanese to surrender under any circumstances, hobbled intelligence work in the field.⁶¹

Repercussions stemming from the knowledge of this event continued as long as the Pacific War lasted.

With each succeeding Pacific amphibious assault, more chinks and defects in

the Japanese military system were exposed and exploited. The step-by-step process by which the enemy was defeated cost the Americans dearly, but in the end, Japanese attrition was the heavier. Perhaps no fighting men in the war suffered so much as those who comprised the pitiful remnants of the onceproud Japanese units that retreated from Guadalcanal, those that withdrew from Cape Gloucester to Rabaul, and others that withered on the vine on the bypassed islands of the Pacific. Once Japanese fortunes waned and American offensive began to roll, these forces were neither reinforced, replenished, nor succored. Collectively, they were indeed a forlorn hope in the most descriptive sense of this term.

Other factors in addition to the effective application of the doctrine of amphibious warfare and subsequent refinements strongly influenced the Marine Corps role in the Pacific War. Such considerations as the strength and organization of Marine divisions and aircraft wings, combat developments and tactical innovations, and improved and new weaponry together provided the bases leading to a successful conclusion of each campaign to which Marine Corps units were committed.

⁶⁰ See Hough, Ludwig, and Shaw, *Pearl Harbor to Guadalcanal*, p. 281, for the story of this patrol.

⁶¹ Isely and Crowl, Marines and Amphibious War, p. 138.

A Final Accounting¹

The intent of the five-volume *History* of U. S. Marine Corps Operations in World War II—of which this is the final volume in the series—is the comprehensive presentation of Marine Corps participation in the Pacific War. Because of the emphasis on operations, the administrative aspect of the wartime growth and development of the FMF has received less than full treatment heretofore. It would be difficult and inappropriate to attempt in this one chapter either to depict the many changes in the nature, composition, and mission of Marine Corps units in the war, to describe fully unit activations, deactivations, and consolidations, or to evaluate the causes and effects of changes in amphibious doctrine mentioned briefly in the previous chapter.

These five volumes would be less than complete, however, without some accounting of the role of the Commandant and Headquarters Marine Corps (HQMC) in the war effort. Under the provisions of General Order 241—the charter for the Fleet Marine Force—the Commandant of the Marine Corps (CMC) was to maintain the Marine expeditionary force in readiness for oper-

ations with the fleet, as the force was to be part of the fleet for "tactical employment." The Commandant also was to designate the units comprising the FMF and which were to be under his command except when embarked with the fleet or when engaged in fleet exercises. At the onset of World War II, therefore, the Commandant did control the FMF, or parts of it. The outbreak of the war changed this command relationship for all practical purposes, primarily because most of the FMF was operating essentially under the tactical direction of fleet commanders. Thereafter, the CMC was responsible only for Marine Corps administration and planning, and had no operational control over FMF units. But the manner in which he provided FMF with fully trained equipped Marines and the most modern tools available cannot be overemphasized.

It is possible that many Marines in the islands thought that HQMC operated in a vacuum because Washington was so far away from the combat zone. This view was sometimes believed justified because it seemed to take so long for HQMC to respond to a request or inquiry from the field. The truth is, however, that both Generals Holcomb and Vandegrift kept fully abreast of all developments that concerned their Marines and, depending upon what was required by field units, they responded to those requirements with appropriate

¹ Unless otherwise noted, the material in this chapter is derived from: CMC Rpts, 1940-1945; USMC Admin Hist; Condit, Diamond, and Turnbladh, Marine Corps Training; Hough, Ludwig, and Shaw, Pearl Harbor to Guadalcanal; Isely and Crowl, Marines and Amphibious War; Shaw and Kane, Isolation of Rabaul.

and decisive action. CMC decisions could and did involve such varied yet allied matters as personnel, training, and logistics.

Assisting the Commandant was a Headquarters staff, which, like the rest of the Corps, expanded throughout the war. Headquarters Marine Corps had been located in the "New Navy Building," on Constitution Avenue, Washington, D. C., until November 1941, when it moved to the Navy Department Annex in Arlington, Virginia. Built before World War II as an archives storage building and later taken over by the Navy, the Navy Annex overlooks Arlington National Cemetery and commands a fine panoramic view of the skyline of the nation's capital.

At the beginning of the war, the Commandant had a planning staff in the Division of Plans and Policies (irreverently known as "Pots and Pans") and its subordinate sections, and an administrative, technical, supply, and operating staff in the following HQMC staff agencies: Adjutant and Inspector's Department, Quartermaster Department, Paymaster Department, Division of Reserve, Division of Public Relations, Division of Personnel, and Division of Aviation.

Following the outbreak of World War II, the overall growth of Headquarters Marine Corps, together with the initiation of the Women's Reserve program and general wartime requirements, made it necessary to revamp the headquarters structure and bring the Marine personnel under some sort of centralized administrative control. To this end, a Headquarters Battalion, Headquarters Marine Corps, was

formed on 1 April 1943. In July, it was redesignated as the 1st Headquarters Battalion, and a 2d Headquarters Battalion was activated. These two units functioned to administer the great number of additional military personnel who had been assigned to HQMC staffs.

Perhaps the most important staff section at HQMC throughout the war was the Division of Plans and Policies, which came into being as a result of the redesignation of the Division of Operations and Training on 21 April 1939. This move was made in preparation for a possible war in view of the deterioration of international relations at this time. To dwell on the importance of this division is not to derogate the equally important role played by other headquarters staff agencies. A brief narration will show how its functions vitally affected almost every facet of other HQMC staff activities and responsibilities.

The Division of Plans and Policies formulated Marine Corps policy and developed plans for personnel, intelligence, operations, supply, equipment, and training, and maintained liaison regarding these and other Marine Corps matters with various government agencies. To facilitate the operations of the division, it had four staff sections of its own: M-1, personnel; M-2, intelligence; M-3, operations; and M-4, supply.² A fifth section, M-5, was established on 27 March 1944 to provide more active supervision and coordination of all phases of basic and advanced Marine

² On 24 February 1945, the designations M-1, M-2, etc., were changed to the more common G-1, G-2, etc.

Corps training, except that conducted by aviation organizations—which came under the Division of Aviation—and that conducted by combat organizations—which remained the exclusive purview of the M-3 Section. Until its disbandment on 6 May 1945, the M-5 Section continued to supervise all Marine Corps training activity within the United States.

Understandably the most important section in "Pots and Pans" was the M-3 Section, which had cognizance over the following matters: war plans, tactical doctrine, FMF organization, aviation planning (with the Division of Avi-M-4ation), equipment (with and M-5), FMF personnel allowances and priorities, troop movements, maneuvers (with M-5), chemical warfare doctrine, statistical reporting on location and strength of units, security and passive defense, signal security, assignment of radio frequencies and call signs, codes and ciphers, training of combat organizations, and maintenance of liaison with major agencies of Headquarters Marine Corps and the other Services.

As the war progressed, the ranks of this and other HQMC staffs expanded in pace with the expansion in the number and diversity of FMF units in the field. Many if not most of the staff billets were filled with combat veterans who provided the Commandant and his with valuable knowledge assistants based on their actual experiences in the Pacific. Following each amphibious assault landing in which Marine Corps units participated, a raft of special action reports flowed in to Headquarters Marine Corps to be reviewed, analyzed, and their most important and salient points published and sent to field units for their information and use. In these and other ways, Headquarters Marine Corps played a most vital role in supporting the FMF.

PERSONNEL AND TRAINING

Even before it appeared that a war was imminent, the Marine Corps was fulfilling its mission in national defense. The 1930s saw the development of the doctrine of amphibious warfare and of the tools and techniques to be employed in amphibious assaults. The outbreak of war created an undeniable demand for troops in ever-increasing numbers, an expansion of existing organizations and facilities and the activation of a variety of new ones, and the development of modern weaponry to be employed by Marines in combat. Marine Corps was as sensitive and responsive as the other Services to these demands, and it was incumbent upon the Commandant to meet them as far as the Corps was concerned.

With the publication of the Presidential declaration of a limited national emergency on 8 September 1939, and of an unlimited national emergency nearly two years later on 27 May 1941, Marine Corps strength was expanded dramatically. The July 1941 strength of the Corps was 53,886; a year later, after the Pearl Harbor attack impelled a flock of volunteers to rush to recruiting enlist, Marine Corps stations to strength had increased to 143,388.

In the months prior to the Pearl Harbor attack, the Marine Corps processed approximately 2,000 recruits a month; following that date, 20,000 men were joined each month. By 1 March 1942, recruit depot housing as well as facilities at other major Marine bases were filled to overflowing. At this time, the Marine Corps was forced to reduce its manpower input to approximately 8,000 men monthly until additional land could be acquired and housing built.³

To meet training requirements and house the burgeoning ranks of the Marine Corps, the Commandant took steps to purchase additional land on both the east and west coasts of the United States. A divisional training site of 113,000 acres, later to be called Camp Pendleton, was purchased at California. Oceanside, The Marine Corps bought 150,000 acres in the same state at Niland for an artillery firing range, and land for a parachute training site at Santee, near San Diego.

In addition, in mid-1940, Camp Elliott Diego—was San activated. -near "... and in operation for a considerable time prior to the acquisition of Camp Pendleton." 4 The following year, this new base housed west coast FMF elements and also serviced as an advanced training base. Until that time, the recruit depot at San Diego had provided room for all of these services besides fulfilling its basic mission of training Marine recruits. Because of the accelerated Marine Corps expansion, San Diego became too crowded and the opening of Elliott fortunately relieved the pressure. Initially, this camp was able to handle the vastly increased advanced training load on the west coast;

later, as this load was increased further, the camp was expanded and developed to many times its original size to meet ballooning needs. From the time the 2d Marine Division was activated to the date of its departure to the Pacific, it called Elliott's 29,000 acres home. It also became the base for the first Marine Corps tank training center and the infantry training center for numerous Pacific-bound replacement drafts.

On the east coast, Quantico had assumed an important position in the development of Marine amphibious doctrine and techniques, and in the training of Marine officers and technicians during the period between wars. The advent of the national emergency soon made it apparent that Quantico could not expand physically to continue these activities, all of which were rapidly growing and intensifying in scope, and at the same time serve as home base for east coast FMF activities. This was especially true in view of the fact that operational forces were to reach division size. Parris Island was hard put to maintain its own recruit training program and could do little to relieve the pressure. The only answer to this problem was to construct an entirely new and extensive base for FMF activities on the eastern seaboard. Congressional approval on 15 February 1941 led to the selection of a site in the New River-Neuse River area of North Carolina.

Shortly after its maneuvers in the Caribbean in the summer of 1941, the understrength 1st Marine Division moved into Tent Camp #1, Marine Barracks, New River, N.C. From this base, which was redesignated Camp

⁸ CMC Rpts, 1941, 1942.

^{&#}x27;Gen O. P. Smith ltr to Hd, HistBr, G-3 Div, HQMC, dtd 3May66.

Lejeune on 20 December 1942,⁵ the division participated in a series of amphibious exercises, one with the Army 1st Infantry Division, the first of four Army divisions to receive such training jointly with Marine units or under the direction of Marine officers.

Like the division, the 1st Marine Aircraft Wing soon outgrew its quarters at Quantico, even before it gained full strength. At the same time that the base at New River was being developed, the Marine Corps obtained authorization to construct a new air base nearby. Cunningham Field, Cherry Point, North Carolina, was designated a Marine Corps Air Station for development purposes on 1 December 1941. When it was commissioned on 20 May 1942, it had become a vast new base that was capable of handling the greatest part of a completely built-up Marine aircraft wing.

Similarly on the west coast, burgeoning Marine Corps aviation strength required the facilities to handle the new squadrons and training organizations. Accordingly, the following Marine Corps Air Stations—all in California were commissioned: Santa Barbara, 4 December 1942; Mojave, 1 January 1943; El Toro, 17 March 1943; and El Centro, 23 July 1943. In addition, a number of satellite air facilities were built on both coasts to handle the overflow as well as to conduct specialized training of squadrons permanently or temporarily based on the larger stations.

Paralleling the acquisition of new training sites and the construction of facilities thereon was the attempt to meet the demand for trained commissioned and enlisted personnel for both general and specialist duties. With the expansion of Marine Corps strength, there was a comparable development in the training program.

By the time that the United States had entered the war, the main patterns of Marine Corps recruit training to be employed for the duration had evolved. The basic principles underlying recruit training in 1939 changed little in the war years, except for the amount of time allotted to the training cycle. Before the national emergency was declared in September 1939, boot camp lasted eight weeks. Following that time, and until the authorized strength figure of 25,000 enlisted Marines had been reached at the end of January 1940, the training period was accelerated and new Marines entering service from September 1939-January 1940 received only four weeks of recruit training.

Beginning in February 1940, with the attainment of the manning level, it was possible to lengthen the training cycle first to six and then to seven weeks. In 1944, the Marine Corps reverted to an eight-week schedule. The program promulgated by Headquarters Marine Corps provided that each recruit spend his first three weeks in the Corps training at the main station of either Parris Island or San Diego, the fourth to sixth weeks on the rifle range, and the last two weeks of boot camp back at the main station. This schedule represented 421 hours of training, broken down as follows: 195 devoted to weapons instruction, 39 to physical training, 89 to garrison subjects, and 98 to field subjects.

⁵ G-3 OpD, Dec42, p. 36.

In July 1944, the final wartime change was made in training recruits; 36 additional hours of weapons training were included in the eight-week cycle without lengthening it.

From Pearl Harbor to V-J Day, the Marine Corps Recruit Depots at Parris Island and San Diego trained approximately 450,000 new Marines. This is only an approximation because, while there is no actual recruit depot output figure available, all recruits had to go through boot camp before they could be sent to the FMF or other Marine Corps activities, and this number is close to the enlisted strength of the Corps near the end of the war. At the recruit depots. training in the nomenclature, functioning, and handling of weapons, physical conditioning, and instruction in combat field subjects were emphasized. The primary effort of the recruit depots was to transform raw civilians into basically trained Marines, and pass them on to the FMF or to replacement training centers for intensive combat training, or send them to schools for specialized training.

TRAINING REPLACEMENTS

Marine Corps policy in World War II was to replace combat losses on an individual basis. That is, rather than allow committed units to become reduced in size and combat effectiveness because of casualties, it was determined to send replacement battalions of trained Marines to the combat area. Once there, these battalions would be disbanded and individual Marines fed into the units that had been hit hard in the fighting. It was believed that this system would

obviate the necessity of withdrawing from combat a unit that had suffered heavy losses. Replacement battalions were also the source of men to fill gaps in deployed units caused by rotation of veterans to the States.

On 22 May 1942, after the 1st and 2d Marine Divisions had been trained and prepared for movement overseas, the Commandant directed that training centers be activated at New River and San Diego. Infantry training of replacements began first on the west coast at Camp Elliott, where the 2d Replacement Battalion was formed on 1 September 1942. This battalion's training was limited to two weeks of physical conditioning only. It should be noted that, from the very beginning of the replacement battalion program to the end of the war, replacement battalions were administrative organizations purely formed to train and expedite the movement of replacements overseas.

Basically, the function of the training centers was to prepare both specialist and infantry replacements to take their places in combat organizations. Accordingly, the training programs at centers stressed conditioning these marches and field exercises, and such subjects as techniques of individual combat, cover and concealment, field fortification, sniper and infiltration tactics and countermeasures, individual and crew-served infantry weapons, jungle warfare, small unit tactics, and amphibious training. In short, the training centers taught FMF-bound Marines all that they should know to enable them to take their places in tactical units in the field.

Although the syllabi of the infantry training centers were designed to reflect the needs of the FMF, and while the programs should have provided the FMF with well-trained infantry replacements, this often was not the case. As late in the war as the Iwo Jima operation, reports from the field indicated that in too many instances, replacements failed to measure up to expected standards in combat. Commenting on the inadequacies of replacements during the battle for Iwo Jima, the commander of the 27th Marines pointed out that "replacements were certainly unsatisfactory. . . . Having had little or no previous combat training, they were more or less bewildered and in many cases were slow in leaving their foxholes." 6

Replacements failed to meet combat requirements for several reasons. one instance, the replacement training program was not originally designed to train a man so thoroughly that he could join a strange FMF unit while it was in combat. It had been anticipated that replacements would join combat units in rest and rehabilitation areas during the interval between operations. Then they could be integrated under optimum conditions, a prerequisite for reasons of training, morale building, and to imbue them with unit spirit. It was important that replacements and combat veterans alike became acquainted and learned what to expect of each other.

Anticipated heavy losses during the Marianas operations raised the need to replace casualties while units were still fighting. Specifically, after the plans for the invasion of Saipan had been completed and the invasion was underway, the G-1 annex was reconsidered and provisions for the immediate acquisition of replacements inserted.⁷

The heavy losses sustained by the 1st Marines during the first week of the assault on Peleliu served to confirm the necessity for planning for the replacement of casualty losses during a combat situation. Beginning with the Iwo Jima operation, each division was provided initially with two replacement drafts, the personnel of which were to be used first to augment the shore party and then to be released as individual combat replacements when needed. These same provisions were made for the Marine divisions assigned to the invasion of Okinawa.

Had replacements in the States completed the full cycle of the revised training program set forth in a July 1944 directive, it is possible that they might have performed more satisfactorily in combat. So great was the demand from the field for replacements that, by mid-1944, only a few drafts had been able to complete the 12-week cycle.

Other factors diminished the impact of whatever training the replacements did receive. During the early years, the long periods between the departure of replacements from training centers and their assignment to combat units often caused them to forget much of what they had learned in training. Intensive schooling in numerous unfamiliar subjects compressed into a short time was

⁶5th MarDiv SAR, Iwo Jima Operation, 19Feb-26Mar45, dtd 28Apr45, Anx R (27th Mar).

⁷CTF 56 Rpt on FORAGER, dtd 2Oct44, encl F (G-1).

quickly forgotten during the long voyage on transports and longer periods during which these Marines were performing non-tactical duties in various camps overseas. No adequate training program was provided to keep up their knowledge during this period.8

Through no fault of either the personnel or the programs of the training centers, the infantry replacement program overall was less than satisfactory. Replacement training was probably as good as it could have been considering the time limitations. Pressing personnel requirements in the combat zone caused trainees to be shipped out before completion of the training cycle. The training centers were responsible neither for this nor for the training and integration programs established by the receiving organizations. The inherent shortcomings of the replacement system could be cured only by adopting a different method for replacing combat losses, and none had appeared, even by the end of the war.

SPECIALIST TRAINING

Because amphibious warfare became so exactingly complex, to make a successful assault on a heavily defended shore and to support the operations of the attack force demanded a high order of technical skill in a variety of specialties. By 1945, Marine Corps personnel classification employed no fewer than 21 different occupational fields, each field containing a number of individual specialties.

Formal schooling was required for some of the specialties, while on-the-job training sufficed for others. Courses in certain basic occupational fields, such as administration, band, and tank and LVT had been underway before December 1941. By the following April, formal Marine Corps schooling had been expanded to include courses in the following fields: barrage balloon, parachute, chemical warfare, landing boats, and the Japanese language. Some Marines were assigned to courses conducted by the Marine Corps; others attended schools established by the other Services; and still others were trained by civilian facilities, either industrial or academic.

Specialist training at all times reflected the current needs of the Marine Corps. New courses were adopted, others changed, and still others dropped whenever it was required that such action be taken. Parachute and barrage balloon training, for example, was dropped when those units were deactivated.

INTELLIGENCE MATTERS

In an authoritative summary of American participation in the Pacific War, the United States Strategic Bombing Survey stated:

At the start . . . our strategic intelligence was highly inadequate, and our overall war plans, insofar as they were based on faulty information and faulty interpretation of accurate information, were unrealistic. . . .

In the field of operational intelligence considerable forward strides were made during the Pacific War....⁹

⁸ MajGen Oscar R. Cauldwell ltr to CMC, dtd 27Feb56.

^{*} USSBS, Summary Report (Pacific War) (GPO, 1946), p. 31.

This is true when comparing the status of American intelligence operations at the beginning of the war with those at the end. But judging by the numerous gaps in our knowledge of the enemy existing as late as the time of the planning periods for ICEBERG and OLYMPIC, a great deal had yet to be accomplished in the intelligence program before it could be considered to be operating at an optimum level.

Much has been written in the earlier volumes of this series about poor aerial photographic coverage and subsequent mapping of targets from Guadalcanal on. During the discussion in this work of the planning for Okinawa, it was observed that the same problems existed. Also, American knowledge of Japanese strength and defenses on Okinawa "... was minimal, and ... as late as L minus 1," the G-3 of the 6th Marine Division "was told that the Hagushi beaches were held in great strength." ¹⁰ This was, of course, proved incorrect by the uncontested landing on 1 April 1945.

Intelligence problems existed on the division level and below, or perhaps this should be reversed since intelligence production by the G-2 depended upon the timeliness and wealth or paucity of information provided by lower echelons. Throughout the 1930s and well into World War II, American commanders of all Services generally did not understand or appreciate how important it was to staff their intelligence sections properly. Because of this attitude, the people most experienced or knowledgeable in intelligence matters were not

very often assigned to work in the G-2 or S-2 sections, and those who were, produced intelligence which commanders usually disregarded. An additional liability accruing from all of this was that intelligence training and an awareness of its importance suffered throughout most commands. In this respect, the Marine Corps was as guilty as the other Services.

At Guadalcanal, the division intelligence section was the weakest component of the 1st Division staff throughout the planning period and into the first weeks of combat. Compounding this weakness, regimental and battalion intelligence teams were not well integrated with either one another or with division. As the campaign progressed, signs appeared that both commanders and subordinates were becoming conscious of the importance of complete, up-to-date information of the enemy and how to acquire it. It was a slow and tedious process, however, to indoctrinate all hands with the importance of saving and

¹⁰ LtGen Victor H. Krulak ltr to ACofS, G-3, HQMC, dtd 4Dec65.

 $^{^{11}}$ General Omar Bradley spoke of this in ASoldier's Story (New York: Henry Holt and Company, 1951), p. 33, when he related the intelligence gap to his experiences as an Army officer and said "The American army's long neglect of intelligence training was soon reflected by the ineptness of our initial undertakings . . . Misfits frequently found themselves assigned to intelligence duties. And in some stations G-2 became a dumping ground for officers ill suited to line command . . . Had it not been for the uniquely qualified reservists who so capably filled so many of our intelligence jobs throughout the war, the army would have found itself badly pressed for competent intelligence personnel." In this context, it should be noted that Lieutenant Colonel Edmond J. Buckley, mentioned on page 686, was a Marine Corps reserve officer.

turning in every scrap of material pertaining to the enemy.

On 8 September, the 1st Raider Battalion landed east of Tasimboko on Guadalcanal, the site of a suspected enemy base. Following this raid, Lieutenant Colonel Edmond J. Buckley, division intelligence officer who had replaced Lieutenant Colonel Frank B. Goettge after the latter's death, remarked:

It did not occur to any of the intelligence personnel present to collect any of the large amount of documentary material that was lying among the rest of the [enemy] supplies . . . a newspaper correspondent on his own initiative, collected a poncho full of maps, diaries, and orders and brought them to me personally. 12

The intelligence gap existing at the 1st Division level was not solely a result of its own deficiencies, but occurred also because higher headquarters did not supply General Vandegrift with important information made available to other commanders. Until mid-October, the division was not on the distribution list for the daily intelligence report published by Commander, South Pacific, headquarters in Noumea. Vandegrift's G-2 learned of the existence of this report only after the 164th Infantry had landed on Guadalcanal and the regimental intelligence officer informed him of this particular publication.13

For the invasion of Cape Gloucester, 1st Division intelligence officers worked hard to assemble information on the objective and the enemy in order to brief assault troops. In addition, they devoted as much attention to the very real problem of acquiring information after the landing. Part of the preinvasion training deliberately and repeatedly stressed the importance of immediately passing along to intelligence agencies any enemy papers or material that were found. Members of the 1st Marine Division were shown through repeated demonstrations and a review of combat experience that a seemingly insignificant enemy document or item of equipment might provide the key that would shorten the battle and save lives. In order to overcome the indifference that most Marines showed toward the taking of prisoners, intelligence staff personnel reminded the New Britain-bound Marines that the ordinary Japanese soldier was willing to cooperate with his captors and provide military information once he had surrendered.

Following these two operations, the attitude of Marines respecting battle-field intelligence and how to acquire it generally improved. This was apparent not only in the 1st Marine Division but also in the Marine divisions which subsequently arrived in the Pacific. Intelligence training paid off at Bougainville, for instance, when a patrol from the 3d Battalion, 3d Marines, turned in a sketch

¹² Col Edmond J. Buckley interview by Hist-Div, HQMC, dtd 3Jul47. (Guadalcanal Comment File).

¹³ Ibid. According to Lieutenant General Louis E. Woods, Cactus Air Force commander after 7 November 1942, Marine aviation on Guadalcanal also suffered an intelligence gap, for "I received very little pertinent intelligence information from the 1st Division Headquarters. However, I did receive the information

about the big Japanese invasion force directly from General Vandegrift in time to have some fighter planes flown in prior to the [enemy] November 13-15th landing." LtGen Louis E. Woods ltr to Hd, HistBr, G-3 Div, HQMC, dtd 18May66, hereafter Woods ltr 1966.

of enemy positions found in the map case of a dead Japanese officer. Based on this intelligence, the battalion was able to attack the next day to keep the enemy off balance. This incident of intelligence awareness was not an isolated one, for similar instances appeared in succeeding operations.

Because of Stateside training based on lessons learned in combat, most Marines sent to the Pacific after the campaign for Guadalcanal received a fairly thorough indoctrination in the importance of battlefield intelligence. Other aspects of intelligence besides basic combat intelligence interested the Marine Corps. These ancillary fields encompassed Chinese and Japanese language study and the training of aerial photography interpreters.

By the end of 1944, the Marine Corps had 242 trained Japanese language personnel and 63 enrolled in a study program. At the same time, some 38 Chinese interpreters were available to the Corps. 14 To provide the FMF with officers trained in Order of Battle techniques, commissioned personnel were sent to a course in that subject conducted by the War Department at the Pentagon. 15 Other Marines received specialized training at the Combat Intelligence School, Camp Lejeune, and the Army Military Intelligence Training Center, Camp Ritchie, Maryland. This training, in addition to that conducted in the field, pointed up the increased importance given to intelligence matters in the Marine Corps.

UNIT FORMATIONS: CHANGES AND DEVELOPMENTS

With the creation of the FMF, the Marine Corps acquired the tactical structure necessary to carry out its primary wartime mission; namely, to serve the fleet by seizing advance bases for naval operations, and, once captured, to occupy and defend these bases. Accordingly, a tactical organization had to be developed to perform these functions. Although authorization had granted to form a brigade for the FMF. other Marine Corps commitments prevented the Commandant from assigning the personnel and equipment initially required to bring the FMF up to strength.

In pace with the ever-changing development of amphibious warfare doctrine and techniques were changes in the tactical formations of the units slated to employ these techniques. Additional men and material were needed to beef up the FMF, but the isolationist attitude of the American people was well reflected in congressional reluctance to appropriate any money to any of the Services for any purpose which seemed offensive in character. To obtain the approval of Congress for an increase in Marine Corps strength, following a discussion with Admiral Leahy, the CNO, General Holcomb hit upon the stratagem of making it appear that an increase in Marine Corps manpower would actually constitute an increase in the defensive poten-

¹⁴ G-2 Sec, Div P&P, OpD, 7Dec41-31Dec44, p. 3.

¹⁵ Ibid., p. 4.

tial of the United States. 16 In keeping with the defensive aspects of the advance base force, Headquarters Marine Corps planners developed a new unit admirably suited and entitled for this purpose—the defense battalion. Credit for the creation and development of the defense battalion has been attributed to Colonel Charles D. Barrett, the head of the War Plans Section, Division of Plans and Policy, and his artillery assistant, Lieutenant Colonel Robert H. Pepper.

As it transpired, the defense battalion program, commencing with the activation of the 3d Defense Battalion on 10 October 1939, was one of the major activities of the Marine Corps in the first two years of the war. In that time, the Corps activated a total of 18 defense battalions—numbered in sequence—and two composite defense battalions, the 51st and 52d. These last two units were comprised almost entirely of Negro Marines.

Concerning defense battalions, in his annual report for 1940 to the Secretary of the Navy, General Holcomb said:

(1) During the fiscal year ending 30 June 1940, the Marine Corps organized and trained four defense battalions for the

purpose of providing efficient and readily available organizations for the defense of bases. These battalions are heavily armed and are relatively immobile. The overhead, administration, supply, etc., has been reduced to the minimum. A battle station has been assigned to every man. The defensive fire power of these battalions is very large.

(2) The organization of two additional defense battalions has recently been authorized. The use of all six of these defense battalions can be foreseen in existing plans. In addition, inquiries, preliminary to requesting the service of defense battalions in areas not contemplated in present plans, have recently been made.

(3) These defense battalions and those to be organized will be under the command of the Commanding General, Fleet Marine Force, and therefore at the disposal of the Commander in Chief of the U. S. Fleet.¹⁷

The complete development of the defense battalion provided the Marine Corps with a balanced force designed to accomplish the seizure and securing of bases for the Fleet. The advent of the defense battalion liberated infantry and artillery units of the FMF from any inherent responsibility for the protection of bases. As originally conceived and organized, defense battalions consisted of seacoast and antiaircraft artillery batteries, searchlight and sound locator units, and antiaircraft and beach defense machine gun units.

On 2 October 1941, the Commandant approved Defense Battalion Tables of Organization D-155a through D-155d, each T/O representing a defense battalion that was organized differently from the other three. Common to each defense battalion under this T/O were a Headquarters and Service Battery and

¹⁸ Concerning this particular matter, General Thomas recalled that in 1941 General Holcomb told him: "If you said, 'I want an offensive outfit,' the politicians would say, 'No sir, you want to fight a war.' But if you said, 'I want a defensive outfit and I want to defend this country,' you could get men and we got men for defense battalions and we got them just that way because they were going to a defensive outfit and we were going to defend this area." Gen Gerald C. Thomas interview by HistBr, G-3 Div, HQMC, dtd 26Sep66 (Oral History Collection, HistBr, G-3 Div, HQMC).

¹⁷ CMC Rpt, 1940.

a 90mm or 3-inch AA Group. The addition of two of the following other components would then complete the organization of the battalion: 155mm Artillery Group; Special Weapons Group; 5-inch Artillery Group; Machine Gun Group; or a 7-inch Artillery Group. At this time it was stated that "The particular table which will govern the organization of a defense battalion will depend upon the type of equipment furnished and will be prescribed by the Commandant from time to time." 18

Approximately seven months later, the defense battalions were reorganized, this time with an increase of strength and the addition of a fifth type of battalion formation, but all still using the components mentioned above. Under this T/O, dated 25 May 1942, the D-155a formation, for instance, consisted of a Headquarters and Service Battery, a 155mm Artillery Group, a 90mm or 3-inch Antiaircraft Group, and a Special Weapons Group. The total strength of this groupment was 1,146 Marines; the D-155d unit was even larger-1,196 Marines. The naval medical component of 25 doctors, dentists, and corpsmen was the same for each groupment. As a matter of comparison, it is interesting to note that the strength of the D-Series T/O infantry battalion was 933, and never during World War II did the strength of the various T/O infantry battalions exceed 996 men.

On 13 May 1942, the CMC approved a recommendation to organize, equip, and train a "colored composite Defense Battalion, the 51st, at Montford Point," in North Carolina.¹⁹ The strength of this unit was 1,085 Marines, and it consisted of a Headquarters and Service Battery (Reinforced), a Machine Gun Group, a 90mm or 3-inch Antiaircraft Group, a 155-mm Artillery Battery, a 75mm Pack Howitzer Battery, and a reinforced Rifle Company.

Officers assigned to defense battalions usually were graduates of the Base Defense Weapons Course, a component of the Marine Corps Schools at Quantico. This course was designed to train company grade officers in the techniques and employment of light field artillery and weapons utilized in the defense of advanced bases. Prior to the outbreak of World War II, the 10-month course was fairly evenly balanced between instruction in field artillery and base defense.20 Mobilization of Marine reservists and general expansion of the Corps necessitated in turn an expansion of the training program and general reduction in the length of most courses. In 1940 the Base Defense Weapons Course was reduced to a period of 16 weeks.

Under the pressures of the short-ofwar period, the Base Defense Weapons Class, as it had been retitled, was split into Field Artillery and Base Defense Sections (antiaircraft and coast artillery). Further reductions in the length of the course ensued under the pressure of wartime needs. In January 1943, the Base Defense Section was transferred to Camp Lejeune and redesignated the Officers Base Defense School, which became a part of the Base Artillery Bat-

¹⁸ G-3 OpD, Dec41.

¹⁹ G-3 OpD, May42.

²⁰ Condit, Diamond, and Turnbladh, Marine Corps Training, p. 88.

talion, which, in turn, was an element of the Training Center, Camp Lejeune. Beginning in March 1944, two separate courses were set up—one designated the Antiaircraft Course dealing with 90mm guns, and the other, which actually began in May, titled the Special Weapons Course to instruct in the employment of 20mm and 40mm guns and .50 caliber machine guns. Beginning in June that year, the emphasis in training began to shift towards instruction in field artillery at the Camp Lejeune school. This change reflected the progress of the Pacific War, for as the offensives in the South and Central Pacific went into high gear, the need for base defense artillery began to pale and the attacks on the strongly fortified Japanese-held islands in the Gilberts, Marshalls, Marianas, and Palaus demonstrated the requirement for more and heavier field artillery.

It was intended that defense battalions would land on an objective after the assault troops had landed, and then assist in the defense of that objective either while the fighting was still going on or after the target had been secured. In practice it did not work out that way, for in many instances, defense battalions landed immediately after the initial assault and began operations soon after. In the case of the defense battalions—or detachments thereof-on Wake, Midway, and certain other Pacific islands, the enemy came to them. At any rate, once the Central Pacific campaign began, the defense battalions in the South Pacific area found themselves in the backwash of the war and, like the aviation activities based in these islands, became beset by doldrums with only the

appearance of intermittent enemy air raids to relieve their boredom.

This was the case in late summer 1943, when General Vandegrift-who had recently been appointed as the commander of I Marine Amphibious Corps when General Barrett died suddenlymade an inspection trip in the Solomons in company with his chief of staff, Colonel Gerald C. Thomas. "What interested Vandegrift most were these defense battalions . . . in the Guadalcanal area. ... The war had gone on beyond them." 21 It was found that each battalion had an excess of five or six majors, "and here these kids were pleading just to get into the war." 22 IMAC then made arrangements with Headquarters Marine Corps to send approximately 35 of these officers back to the States assigned to the Command and Staff Course at Quantico. and then back to the Pacific, "because our crying need at the division and corps level [was] for junior staff officers." 23

The problem concerning the future of the defense battalions, however, was not solved until 1944, when all of them, with the exception of the 6th Defense Battalion and the two composite units, were first redesignated antiaircraft battalions, and shortly thereafter designated antiaircraft artillery battalions. On 1 November 1944, for the Okinawa operation, four of these AAA battalions—the 2d, 5th, 8th, and 16th—were formed into the 1st Provisional Antiaircraft Artillery Group, which was later placed under the operational control of

²¹ Gen Gerald C. Thomas interview by Hist-Br, G-3 Div, HQMC, dtd 26Sep66 (Oral History Collection, HistBr, G-3 Div, HQMC).

²² Ibid.

²³ Ibid.

the Army 53d AAA Brigade of the Tenth Army.

Although the defense battalions loomed large in the Marine Corps overall, it appears that "almost until the disaster at Pearl Harbor, there existed in the G-3 [Division of Plans and Policies at HQMC] a divided opinion as to the relative value of 'Defense Battalions' and 'Divisions.'" ²⁴

According to General del Valle, in 1939 Executive Officer of the Division of Plans and Policies:

A study of the problem we might encounter in the Pacific, especially the Ellis estimate, inspired me to work with the then Lt. Col. H. D. Harris, our G-2, to make available rough T.Os of various types of divisions. This was done on our own.... 25

Both del Valle and Harris:

... made a study of all the divisions in the civilized world, the composition of the divisions we went into war with, the first World War... And we decided that some time that the Marines may get a division. ... So, I did it all with Harris. He did the research and I did the pictures, and we made up a division, in fact we made up three type divisions for the Marine Corps. One of them had a battalion of tanks.²⁶

One of the protagonists for the defense battalions then told del Valle: "That's all the Marine Corps is going to need, defense battalions." ²⁷ Soon after this, the Head of the Division of Plans and Policies came to the then Colonel del Valle and asked to see the prototype divisions that Harris and del Valle had drawn up; ". . . we produced our crude products, one of which was selected as the basis for the division which we took to Guadalcanal." ²⁸

THE MARINE DIVISION

During the course of World War II, the organization of the Marine division underwent numerous changes to reflect revisions and new developments in the conduct of amphibious assaults. Although the unit designation was the same, there was considerable difference in the strength and organization of the 1st Marine Division which landed on Guadalcanal in 1942 and the 1st Division which landed on Okinawa three years later. All other Marine divisions activated during the war years were similarly affected by various organizational changes.

General Vandegrift's Guadalcanal division was organized in accordance with Marine Corps T/O D-100, which had been approved on 1 July 1942. The total strength of the D-Series Marine division was 19,514, which was broken down into 865 commissioned and 16,987 enlisted Marines, and 115 commissioned and 1,547 enlisted Navy personnel, who were members of the Medical, Dental, Chaplain, and Civil Engineer Corps.

The organization of this division was as follows:

²⁴ LtGen Pedro A. del Valle ltr to Hd, Hist-Br, G-3 Div, HQMC, dtd 13Apr66, hereafter del Valle ltr 1966.

²⁵ Ibid.

²⁶ LtGen Pedro A. del Valle interview by HistBr, G-3 Div, HQMC, dtd 17Nov66 (Oral History Collection, HistBr, G-3 Div, HQMC).

²⁷ Ibid.

³¹⁰⁻²²⁴ O - 69 - 45

²⁸ del Valle ltr 1966.

Signal Company
Military Police Company
Special Weapons Battalion
Headquarters and Service Battery
40mm Antiaircraft Battery
90mm Antiaircraft Battery
3 Antitank Batteries
Parachute Battalion
Headquarters Company
3 Parachute Companies
Tank Battalion (Light)
Headquarters and Service Company
Scout Company
3 Tank Companies
Service Troops 1,946
Service Battalion
Headquarters Company
Service and Supply Company ²⁹
Ordnance Company
Division Transport Company
3 Regimental Transport Companies
Medical Battalion
Headquarters and Service Company
5 Medical Companies
Amphibian Tractor Battalion
Headquarters and Service Company
3 Amphibian Tractor Companies
Engineer Regiment 2,452
Headquarters and Service Company
Engineer Battalion
Headquarters and Service Company
3 Engineer Companies ³⁰
Pioneer Battalion
Headquarters Company
3 Pioneer Companies ³¹
 ·

²⁰ The Service and Supply Company consisted of a company headquarters and a service platoon. The latter was comprised of a platoon headquarters and service and supply, bakery, commissary, post exchange, chemical services, salvage, and bath sections.

Headquarters and Service Battery
105mm Howitzer Battalion
Headquarters and Service Battery
3 105mm Howitzer Batteries
3 75mm Pack Howitzer Battalions
Headquarters and Service Battery
3 75mm Pack Howitzer Batteries

3 Infantry Battalions Headquarters Company Weapons Company³⁴ 3 Rifle Companies³⁵

Throughout the series of wartime T/Os, the Marine division was organized on a triangular basis. This triangular formation was reflected pri-

³⁰ Each company consisted of a company headquarters and an assault and an engineer platoon.

³¹ There were a company headquarters and three pioneer platoons in each company.

³² The versatility of the Seabees is reflected by the composition of each construction company, which had: a maintenance and operations platoon, two construction platoons, a road blasting and excavation platoon, a waterfront platoon, and a tanks, steel, and pipe platoon.

³³ The regimental weapons company consisted of a company headquarters, a 75mm gun platoon, and an antiaircraft and antitank platoon.

³⁴ The battalion weapons company consisted of a company headquarters, a 20mm antiaircraft and antitank platoon, an 81mm mortar platoon, and three machine gun platoons. The D-Series Tables of Equipment (T/E) specified that when the 20mm dual-purpose gun was not available, the 37mm gun was to be substituted, which was fortunate, for the Marines employed this weapon with good effect throughout the war.

³⁵ Each rifle company had a company headquarters, a weapons platoon (consisting of a 60mm mortar section and a light machine gun section), and three rifle platoons. The rifle platoon was broken down into a platoon headquarters, a BAR squad, and three rifle squads.

marily in the organization of the three infantry regiments in each division. Within the infantry regiment, groups of three formed the whole: three squads (under the F- and G-Series T/Os, the lowest component was the fire team) comprised a rifle platoon, three platoons a rifle company, three companies an infantry battalion, and three battalions an infantry regiment. Some of the support units organic to the division were likewise triangularly organized in order to give maximum assistance to the infantry elements.

Slightly less than a year after the D-Series T/O for a Marine division had been approved and published, on 15 April 1943 the E-Series T/O appeared. There were certain marked changes in the composition and strength of the new T/O division. Some units were taken away from the division, some were added, and others completely or slightly revamped. The aim of the reorganization was to make the Marine division a more effective and flexible fighting machine.

The E-Series Marine division was stronger than the D-Series by 451 sailors and Marines. Although under the new T/O, the strength of special troops was decreased by 714 men, primarily because of the transfer of the parachute battalion to corps troops, and a reduction in the size of the special weapons, light tank, and service battalions, these losses were overbalanced by the strengthening of certain other division organizations. Among these

were: service troops, which was enlarged slightly when the division transport company and the three regimental transport companies were taken from the service battalion and formed into a division motor transport battalion; the engineer and infantry regiments, which were given nearly 100 more men; and the artillery regiment, which was expanded with the addition of a second 105mm howitzer battalion. Along with the formation of the motor transport battalion, which gave the division an increase of 84 personnel in this field, 130 more vehicles were assigned to the division.37

The F-Series tables for a Marine division, approved on 5 May 1944, had 2,500 less men than its predecessor. In the 1944 organization, special troops in essence a command headquarters groupment—was abolished and in its stead a division headquarters battalion, which became a separate battalion within the division, took control of the units formerly under special troops cognizance. The headquarters battalion troop listing was changed somewhat at this time, for the special weapons battalion was disbanded, and the light tank battalion became an independent battalion. It was given a numerical designation which reflected the number of the division to which it belonged, e.g., the 1st Tank Battalion was organic to the 1st Marine Division, etc. Division service troops was reduced in strength at this time with the transfer of the amphibian tractor battalion to corps troops.

³⁶ See App I, "Comparison of Organization, Marine Division," for a tabular representation of the composition of the four World War II T/Os for a Marine infantry division.

³⁷ See App J, "Comparison of Equipment, Marine Division."

Along with its redesignation, the composition of the tank battalion was also changed. The reduction in battalion strength to 594 men was primarily caused by the loss of the scout company, which was redesignated as the division reconnaissance company (1st Reconnaissance Company, 1st Marine Division, etc.) and placed in the division headquarters battalion. Here, the company became the instrument of the division commander. The duties of this company more nearly reflected the amphibious mission of the division, for reconnaissance personnel more often travelled by jeep or on foot on land and in rubber boats over water whenever they were on a reconnaissance mission. The ancestry of the reconnaissance company can be traced to the concept and the needs underlying the formation of Colonel William J. Whaling's scoutsniper group on Guadalcanal.38 Quite a few Marines who were assigned to the new unit came from the parachute and raider battalions, which were disbanded in 1944.

The engineer regiment, as such, was disbanded when the F-Series T/O was published, and like the headquarters and battalions. the engineer pioneer battalions became separate entities in the division. They, too, were given the numerical designation of their division. The engineer battalion was enlarged somewhat, while the pioneer battalion remained relatively unchanged in size. The naval construction battalions (Seabees) were detached at this time because they were continuously

needed elsewhere in the Pacific for airfield construction and it would have been uneconomic to have them remain inactive with their Marine divisions between operations. Despite this T/O change, the Seabees were attached to Marine divisions as a component of the landing force in assault landings.

The only specific change in the artillery regiment in the F-Series tables was that the number of 75mm pack howitzer battalions was reduced from three to two. The Marine artillery regiment now had two 75mm pack howitzer battalions and two 105mm howitzer battalions. In deference to the amphibious character of the Marine division, it contained lighter organic artillery than its Army counterpart, which had three 105mm howitzer battalions and a battalion of 155mm howitzers. During combat operations, however, Marine divisional artillery was usually supported by the 105mm and 155mm howitzers and 155mm guns of corps artillery.

Although the G-Series T/O was not published until 4 September 1945, after the Pacific War had ended, the tables of some division units had been published earlier. For example, the T/O for an infantry regiment is dated 1 May 1945. but this is misleading because many of the changes inherent in the G-Series had been made before this time. A case in point is the fact that the Marine infantry regiments which landed on Okinawa just a month before the T/O publication date were organized in accordance with these tables. Each division of IIIAC was up to or close to T/O strength, 19,176 men—a considerable increase over the previous T/O—plus

³⁸ See Hough, Ludwig, and Shaw, Pearl Harbor to Guadalcanal, p. 319n.

an overage which reflected the normal reinforcement given a combat-bound division.

In the 1945 version of the tables of organization, the division had been given an assault signal company, a rocket platoon, and a war dog platoon. Other division units that had been augmented were the service troops, whose motor transport battalion was enlarged from 539 to 906 men (overall transportation in the division was increased from a previous total of 1,548 pieces of rolling stock to 1,918), and a slight expansion of the artillery and infantry regiments. Further indicating that the 1st and 6th Marine Divisions were organized on Okinawa in accordance with the G-Series tables is the fact that the 75mm self-propelled gun platoon had been replaced by the 105mm self-propelled howitzer platoon in the infantry regimental weapons company prior to the landing.

THE MARINE INFANTRY REGIMENT

At first glance, it would appear as though the various wartime T/O regiments differed only slightly in size from one another, and that there had been but few changes in their compositions.³⁹ Appearances are deceiving, however, for the Marine infantry regiment and its components experienced perhaps the most dramatic revolution of all of the types of Marine Corps units each time new tables of organizations were published. Not only was the composition of the infantry regiment affected by these

T/O changes, the types and numbers of the different weapons with which it fought similarly underwent change. Conversely, the development and assignment of new weapons and the augmentation of existing tables of equipment strongly influenced each succeeding infantry regiment T/O change.

The most outstanding changes in the infantry regiment took place on battalion and company levels. Within the regimental headquarters complex, the only element significantly modified during the war was the regimental weapons company, which lost its three antiaircraft/antitank platoons in the E-Series T/O and instead picked up three 37mm gun platoons. These were reduced by one in the G-Series tables. At the same time, the 75mm gun platoon was replaced by a platoon of 105mm selfpropelled howitzers. This larger-caliber weapon proved to be of inestimable value in the cave warfare of Okinawa.

With the inception of the F-Series T/O, the battalion weapons company was abolished. Its 81mm mortar platoon placed in the battalion headquarters company, where it became the infantry battalion commander's artillery, and its three machine gun platoons were parcelled out on the basis of one to each rifle company. The weapons platoon of the rifle company was also disbanded at this time. The 60mm mortar platoon was incorporated with the company headquarters and the light machine gun section became part of the newly established company gun platoon.

The size of the rifle company grew with the appearance of each succeeding table of organization. In the D-Series

³⁹ See App K, pt 1, "World War II Development of the Marine Infantry Regiment."

tables of 1942 company strength was 183; 196 in the E-Series; 235 in the F-Series; and 242 in the G-Series. This growth rate was caused in part by the fact that the machine gun platoon (44 men in 1944, 56 in 1945) was added to the rifle company and offset the loss of the weapons platoon, which was only a paper loss. Actually, when the 60mm mortar section was transferred to the company headquarters, it gained four men, and despite the fact that the light machine gun section was abolished, the loss of its 19 Marines was more than made up for by the addition to the rifle company of the 44-man machine gun platoon.

Another element of the rifle company increased during the war was the rifle platoon, or more importantly. squads of that platoon. The D-Series rifle platoon had 42 Marines in a platoon headquarters of 7 men, an 8-man automatic rifle (BAR) squad, and three 9-man rifle squads. The BAR squad consisted of a squad leader armed with a submachine gun, two BAR-men, and five riflemen. Although assistant BARmen were designated as such in subsequent T/Os, they did not appear in the D-Series tables. The rifle squad in this T/O consisted of a squad leader, a BARman, six riflemen, and a rifle grenadier, who was armed with the trusty Springfield M1903 .30 caliber rifle and a grenade launcher.

At this juncture, it must be pointed out that, although the D-Series table of equipment for a Marine division ⁴⁰ listed 5,285 carbines, 7,406 M-1s, and

only 456 '03s,41 this was not, in fact, the case for the 1st Marine Division on Guadalcanal was not so armed. The M-1 rifle was issued to the 1st Division in April 1943, after it had left Guadalcanal, and was in Australia training for the impending New Britain operation. "Nostalgia for the reliable '03 was widespread, but the increased firepower of the M-1 would not be denied." 42 This is not to say that no Marines had M-1s on the 'canal, for some acquired them through a "moonlight requisition" after Army units arrived on the island. Others obtained the new rifle by picking up the dropped weapons of soldiers who had been wounded and evacuated. This last occurred in October 1942, during the time that the 164th Infantry fought alongside of the 7th Marines in stemming Japanese attacks on the perimeter.43

Returning to the D-Series rifle squad, it was not particularly suited for operating other than as a whole and, unlike the rifle squads of later T/Os, it was the lowest component of the triangular organization and could not be broken down into a smaller tactical unit. At this point in the development of Marine assault tactics, the chain of command extended down only as far as the squad

⁴⁰ See App J.

⁴¹ Apparently only the rifle grenadiers were to be armed with the '03 since the division was equipped with an equal number of grenade launchers in this T/E.

 $^{^{\}rm 42}\,\rm Shaw$ and Kane, Isolation of Rabaul, p. 307.

⁴³ Mr. George C. MacGillivray comments to HistBr, G-3 Div, HQMC, dtd 7Feb66, hereafter MacGillivray Comments. Mr. MacGillivray was a crewman of a 37mm gun team with Weapons Company, 7th Marines, in the operations on Guadalcanal and Cape Gloucester.

level. This was the lowest echelon on which control was maintained and fire supervised. The problem of control in combat has always plagued commanders; and the more difficult the terrain over which a battle was being fought, the more difficult it was to maintain control.

Marine Corps units committed to the jungle war and antibandit activities in Central America during the early 1900s found it necessary to devise methods for achieving better infantry control and accuracy under fire. In face of the hit-and-run tactics and ambuscades of such bandit leaders as Augusto Sandino in Nicaragua, and in areas where mobility was curtailed by the jungle, fire-power became the key to success. Additional firepower came from reliance on the assignment of an additional number of automatic weapons to each squad.

The practical experience gained from using automatic weapons in Nicaragua influenced greatly the development of the fire team. The ratio of automatic weapons in the squad was increased by most leaders from one for every eight men to one for every three or four. Most important was the growth of the automatic rifle as a base of fire and as the nucleus of a small fire group.⁴⁴

A further development leading to a more responsive infantry unit occurred in China in 1938, with the development of a rifle company specially organized to quell street riots. At the heart of this organization were three platoons composed of six fighting teams of four men each.

Each team was led by a senior private or junior NCO, and could be employed flexibly in independent action as well as in performing its primary mission as an integral part of the riot company as a whole.

The equipment of each man in the 1st and 3d Platoons was a rifle, bayonet, cartridge belt with 100 rounds of ammunition, gas mask, and steel helmet. Two men of the 1st and 6th Teams in the 2d Platoon carried BARs; the other two men in each of these teams were armed with Thompson sub-machine guns.

Marines in the 2d and 5th Teams carried rifles with bayonets fixed, and they too had 100 rounds of ammunition in their cartridge belts. Rifle grenadiers comprised the strength of the 3d and 4th Teams, and they each wore a grenade carrier holding eight tear gas grenades.⁴⁵

The four-man fighting team was the solid foundation on which the riot company was based, for although:

. . . the company commander and the platoon leaders would retain control for as long as the situation warranted, the fighting team could have been quickly detached on independent assignments such as search missions or the establishment of a strong point at a street intersection. In any case, the team could be detached without destroying the basic riot formation or the unit integrity of the company. The success of the riot company would result from its simple line formations and signals, and more importantly, from the emphasis on the decentralized control of the four-man fighting team.

... The decentralization of command and independent coordinated action by small units were as necessary in the

[&]quot;2dLt Lee M. Holmes, "The Birth of the Fire Team," Marine Corps Gazette, v. 36, no. 11 (Nov52), p. 21, hereafter Holmes, "The Fire Team."

⁴⁵ Gen Wallace M. Greene, Jr., "Shanghai 1937," *Marine Corps Gazette*, v. 49, no. 11 (Nov65), p. 63.

crowded streets of the International Settlement [of Shanghai] as they were in the jungles of Nicaragua and the Pacific islands....⁴⁶

An answer to some of the problems of rifle squad control appeared in the E-Series T/O. The BAR squad was dropped and replaced by a third rifle squad. The rifle squad was increased in size to 12 men: a squad leader, an assistant squad leader, six riflemen, and two assistant BAR-men, all armed with M-1s, and two BAR-men. Now the squad could be broken down into two six-man units, each containing a total of one automatic and five semiautomatic rifles. While meeting some of the requirements for better control and heavier firepower in jungle fighting, this formation provided only a partial solution. Prior to the adoption of the E-Series T/O, some Marine units, especially the 1st Parachute Battalion-then in training at Camp Lejeune—experimented on their own. Based on the recommendations of the battalion operations officer and because some extra BARs were available to the battalion at the time (1941), the parachutists trained with their rifle squads organized into three three-man teams in which one man was armed with the BAR. Soon other Marine Corps organizations were adopting this formation, if the extra weapons were at hand.

Liaison between the Parachute and Raider units was very close and ideas on tactics, technique, organization, and equipment were freely exchanged. Both Raider and Parachute units operated with the 3d Marine Division during the Bougain-ville campaign and the advantages of the

fire team organization over the squad were soon noted. 47

The mission of the Marine raider battalion and the organization of a squad of raiders was described by the commander of the 2d Raider Battalion, Major Evans F. Carlson, in a letter to President Roosevelt, who was told that:

I designed the organization and equipment with a view to providing a battalion capable of high mobility and possessing the maximum fire power compatible with such mobility . . . The emphasis is on speed of movement on foot, endurance, selfsufficiency and great fire power . . . The squad, consisting of a corporal and nine others, is armed with five Thompson submachine guns, four Garand rifles and one Browning automatic rifle. These nine men operate in three fire groups of three men each. Each group, led by a scout armed with a Garand, is supported by two automatic riflemen . . . The three fire groups, of course, are mutually supporting. A group so armed and so trained can cover a front of from 100 to 300 yards, as against the 50 yard front covered by the orthodox infantry squad of eight men, armed with the 1903 rifle and one BAR.48

At Camp Pendleton in July 1943, Company L, 24th Marines, conducted experiments in the problems of controlling infantry units in combat. The basis for this training were the lessons learned by veteran FMF units in the Pacific. The company was organized according to the E-Series tables with

⁴⁶ Ibid.

⁴⁷ Col Robert T. Vance ltr to 2dLt Lee M. Holmes, n.d., cited in Holmes, "The Fire Team," p. 22. It should be noted that the term "fire team" did not officially appear until the F-Series T/O was published in 1944.

⁴⁸ Maj Evans F. Carlson ltr to President Franklin D. Roosevelt, dtd 2Mar42 (NARS, Franklin D. Roosevelt Library, Hyde Park, N. Y.), hereafter *Carlson ltr*.

12-man rifle squads. Heralding the future, an additional man and an extra BAR were added to each squad, which then conducted training with this formation. The results of field tests proved the practicality and ease of control of such an organization, and the officers observing the tests recommended "that the rifle companies of the 24th Marines be organized on the group basis for exhaustive tests of this method with a view to its possible adoption by the Marine Corps." 49 Major General Harry Schmidt, commander of the 4th Marine Division, forwarded this report to the Commandant by way of Major General Clayton B. Vogel, Commanding General, Fleet Marine Force, San Diego Area, who further recommended that "experiments be carried out with a company and a battalion organized along these lines, possibly in the school organization at Quantico. . . . " 50

On 14 October 1943, the Commandant, Marine Corps Schools, was asked to conduct experiments along the lines indicated in the reports which General Holcomb had received from California. A board was convened on 15 December at Quantico; the senior member was Lieutenant Colonel Samuel B. Griffith, II, a former Marine Raider, and Majors Thomas J. Meyers and Lyman D. Spurlock.⁵¹

The troops provided the board for these experiments consisted of a rifle platoon furnished by the Training Battalion, Marine Corps Schools. Each squad was organized into four groups of three men each. The platoon was oriented on the purpose of the experiments at a two-hour lecture and blackboard talk conducted by Colonel Griffith's board, and on the following day a number of formations and "plays" were described to the members of the platoon, who then practiced them in the field under the board's observation.

Although the board generally concurred in the findings following the experiment conducted by the 24th Marines, it believed that instead of the four three-man teams recommended by that regiment's board for the rifle squad, the new formation should consist of three groups of four men each. Griffith's board reasoned that in a threegroup squad, battle casualties could be absorbed more easily, control would be easier, and the principle of the Marine infantry triangular formation would be preserved. One further point that the board made was that "From the psychological point of view the use of the word 'team' infers a unit of effort and a spiritual cohesiveness that the term 'group' does not." 52 Reinforcing the recommendations of the board, Colonel Griffith included as an enclosure extracts of a letter he had written in September 1943, as 1st Raider Battalion commander, relating the organization of the raider companies to the experi-

⁴⁰ LtCols John J. Cosgrove, Aquilla J. Dyess, and Homer L. Litzenberg, Jr., ltr to CO, 24th Mar, dtd 2Aug43.

⁵⁰ CG, 4th MarDiv ltr to CMC, dtd 23Sep43, and CG, FMF, San Diego Area, 1st End to same, dtd 30Sep43.

⁵¹ CMC ltr to CMCS, dtd 14Oct43, Subj: Employment of the Rifle Squad; CMCS ltr to LtCol Samuel B. Griffith, II, dtd 15Dec43, Subj: Board of Officers.

⁵² LtCol Samuel B. Griffith, II, ltr to CMCS, dtd 7Jan44, Subj: Report of Board of officers relative to experiments conducted with a rifle squad organized into groups.

ences of his battalion in the New Georgia operation.

In preparation for this campaign, in March 1943, the 10-man rifle squads of the 1st Raider Battalion were reorganized into "three groups of three men each, with a corporal squad leader. Each group was designated as a 'fire team' and the senior man was appointed leader of the fire team. Each fire team was equipped with one BAR, one carbine, and one M1." 53 Colonel Griffith continued, "As a result of this combat training experience, the officers and enlisted men of this battalion were of the opinion that the fire team organization was superior to normal organization," and "Our experience in the Georgia operation confirmed" this opinion.54

The findings of the Griffith Board were then sent to Headquarters Marine Corps, where the Division of Plans and Policies noted that a similar plan for the reorganization of the rifle squad had been submitted to FMF field units for comment. ⁵⁵ Upon receipt of the Griffith Board report at Headquarters, it was routed through the various sections of "Pots and Pans" for comment. Based on his experiences as the commanding officer of the 2d Parachute Battalion, which had conducted the diversionary raid on Choiseul nearly three months earlier,

Lieutenant Colonel Victor H. Krulak—now head of the G-4 Section—noted:

The squad organization recommended by the Marine Corps Schools is believed to be fundamentally sound. All squads in the Battalion which I commanded were organized on a three group system—each group being built around an automatic weapon (in this case the Johnson light machine gun). The organization stood up well in combat.⁵⁶

The reports from the FMF field units indicated that the new formation was satisfactory, and it was adopted and appeared in the new rifle squad T/O published in March 1944.

The F-Series rifle squad was a great improvement over its predecessors and its organization seemed to give the commander the requisite control and additional firepower found to be so necessary in both jungle and island fighting. The 1944 squad was improved in several ways-it had 13 instead of 12 men, it was armed with a third BAR, and was susceptible to greater control over its Marines. Whereas in previous T/Os, the responsibility and authority of command was vested in only one man-the squad leader-four men were given command authority in the F-Series squad. These were the squad leader and his subordinates, three fire team leaders. The new squad consisted of a squad leader armed with a carbine, three fire team leaders and three riflemen armed with M-1s and M-7 grenade launchers, three assistant BAR-men armed with carbines and M-8 grenade launchers, and three BAR-men.57 The

⁵³ Extracts of CO, 1st Raider Bn ltr to CO, 1st Mar, dtd 17Sep43, Subj: Organization of Marine Raider Companies, encl (A) to *Ibid*.
⁵⁴ *Ibid*.

⁵⁵ CMCS ltr to CMC, dtd 10Jan44, Subj: Employment of the Rifle Squad; CMC ltr to CMCS, dtd 17Jan44, Subj: Employment of the Rifle Squad.

⁵⁶ LtCol Victor H. Krulak memo AO-644-gg for M-3, dtd 13Jan44.

⁵⁷ MCTrngBul No. 101, dtd 29Mar44, Subj: Rifle Squad, T/O F-1, approved 27Mar44.

composition, concept of employment, and combat principles underlying the organization of the fire team were a culmination of Marine Corps tactical experience to that time. By the delegation of command authority to the squad and fire team leaders, it was believed that the principle of military leadership would be more widely disseminated and that the rifle squad would become more aggressive and efficient.

Under the fire team concept, the squad leader was responsible for the training, control, and general conduct of his squad. He was to coordinate the employment of his fire teams in a manner that would accomplish the mission assigned by his platoon commander. He was also responsible for the fire control, fire discipline, and maneuver of his fire teams as units. The fire team leaders were similarly responsible for their fire teams.

As it evolved, the fire team was organized primarily around the base of fire provided by the automatic rifle. Reflecting the uniform organization and balanced equipment of the team, it was capable of operating independently as a reconnaissance, observation, security, or outpost group. Maintenance of the principle of triangular organization in the Marine division beginning at the rifle squad level was apparent with the advent of the fire team. In addition, the establishment of this unit meant that control and coordination of effort under battle conditions in general and in amphibious operations in particular could be sustained. Other benefits accruing from the employment of the fire team were: maintenance of mutual support in the defense; decentralization of fire

control; decentralization of command; mobility; flexibility; rapid absorption of replacements during reorganization under combat conditions; and adaptability to special training and the accomplishment of missions involving the employment of special equipment.⁵⁸

Regarding this last factor, the F-Series T/E gave the Marine division a sufficient number of flamethrowers and demolition kits to permit the distribution of one of each per squad when the employment of this equipment was required. The flamethrowers and demolitions were kept in the infantry battalion supply section, and were available when the battalion commander called for them.

In 1st Marine Division preparations for the Peleliu operation, however, there was a shortage of flamethrowers and replacements were late in arriving. Nineteen of these, together with three bazookas and some demolitions, were placed directly under battalion control. To employ these special assault weapons, a battalion weapons platoon composed of 60 men drawn from the rifle companies was, in some cases, organized. These Marines were evidently drawn from the company headquarters, for the

Tools in a combat situation was uppermost in the minds of Marine planners when they adopted the fire team concept. Regarding this, General Gerald C. Thomas, Director of Plans and Policies at that time, has written: "The fire team leader should not take his place in the firing line, but stay in [the] rear to control his fire team. We went to this squad because a leader could not control seven men in combat, so, we certainly would not expect him to control twelve." Gen Gerald C. Thomas memo to Hd, HistBr, G-3 Div, HQMC, dtd 26Apr66.

rifle platoons generally were maintained at full strength. 59

To forestall the necessity of denuding the rifle companies of men in order to form special assault units, the G-Series T/O provided the infantry battalion with a 55-man assault platoon. This organization was composed of a platoon headquarters and three assault sections of two seven-man squads each. Comprising the squad was a squad leader, a flamethrower operator and his assistant, a bazooka operator and his assistant, and two demolitions men. In 1942, the Marine division had 24 not-too-satisfactory flamethrowers, which were carried and employed by the combat engineers. Each infantry battalion supply section in the F-Series T/O had 27 flamethrowers to be put into action on the battalion commander's order. In the G-Series tables, there were only 12 flamethrowers per battalion, but the one advantage in this case was that a trained unit had been established to make optimum use of the weapon.

From 1942 on, many changes were made in the composition of the division—some transitory, some long-lasting, and all reflecting combat lessons learned as well as immediate or future refinements. Many T/O changes resulted from the experimentation of individual units; a new tactical formation or an improved combat tactic often proved successful and was adopted throughout the Marine Corps after official approval had been given. In retrospect, each successive T/O change served to make the World War II Marine division the most effec-

tive and deadliest amphibious assault unit in history to that time.

WEAPONS AND EQUIPMENT

Some note has been made in preceding paragraphs of the weapons and equipment organic to the Marine division. The point has been emphasized that a division did not always possess the types and amount of equipment specified in a particular T/E. The comments regarding the number of M-1 rifles in the hands of Guadalcanal Marines bear this out. Although the D-Series T/O called for the antiaircraft and antitank platoon of the regimental weapons company to be armed with 20mm guns, they were not in fact so equipped. Organized at Parris Island, the Weapons Company, 7th Marines trained at New River with the old wooden-wheeled. 88-pound. 37mm gun before the division left for the Pacific. The company later received a wholly different 37mm gun, which proved most effective in combat.60

Another notable difference between what the D-Series T/E indicated the Marine division should have and what it actually possessed relates to the 75mm self-propelled gun platoon of the regimental weapons company. Officially, each platoon was equipped with two half-track 75s, but in reality, until near the end of the Guadalcanal campaign, the platoon fired 75mm guns which had a modified recoil system on a wholly new carriage with a new sighting, elevating, and training system. The special weapons battalion also had some half-tracks, which were employed in defense of the

⁶⁹ Garand and Strobridge, "Western Pacific Operations," MS, pt III, chap 8, p. 61.

⁶⁰ MacGillivray comments.

1st Division perimeter on the beaches of Guadalcanal.⁶¹

Marine equipment was continuously repaired (until no longer serviceable), replaced, and replenished throughout the war. Some gear could be refurbished by service units in the division, but more often, combat organizations would have to send damaged items to maintenance and repair facilities in rear areas. Normally, the replacement and replenishment system functioned as well as could be expected under conditions of war, with combat units receiving the supplies they had requisitioned or those which were automatically replenished. As soon as modified or new weapons and vehicles were received, they were sent to the units which would use them.

In May 1943, for instance, the light tanks (M3A1, mounting 37mm guns) of Company A, 1st Tank Battalion, were replaced by 33-ton General Sherman medium tanks (M4A1, mounting 75mm guns). This event is noteworthy because the first 24 mediums to arrive in the SWPA were received by the Army and turned over to the Marine company. When subsequent models of the Sherman (M4A2, M4A3), which were heavier and more fully armored, were shipped to the Pacific, other Marine division tank battalions began using them also. The two later versions of the

medium tank were employed on Iwo Jima and Okinawa.⁶³

Soon after improved tank models began appearing in the Pacific, armored flamethrowers became available. Much of the successful introduction and employment of this infantry weapon in combat depended upon the rapid development of the portable flamethrower earlier. At the beginning of the war, American troops had only the M1 flamethrower, which had a range of a mere 10-15 yards and frequently misfired. Despite the knowledge that the enemy had no better weapon, it "did not overcome the dislike and distrust the American troops felt for the M1." 64

Although this model was gradually improved, the basic problem remained, the too-rapid burning of the flame-thrower fuel, which in the beginning was gasoline alone. The development of napalm (a three to eight percent mixture of aluminum soap with gasoline) came later after much experimentation. When the correct formula for napalm was achieved, its use as a fuel almost

⁶¹ LtCol George Janiszewski comments to HistBr, G-3 Div, HQMC, dtd 8Feb66. LtCol Janiszewski served as an enlisted Marine in the 75mm Gun Platoon, Weapons Company, 7th Marines, on Guadalcanal.

⁶² LtCol Frank O. Hough and Maj John A. Crown, *The Campaign on New Britain* (Washington: HistBr, HQMC, 1952), p. 22.

⁶³ The 1st Marine Division's tank battalion on Okinawa, however, retained its M4A2 tanks, which had welded hulls and were equipped with diesel motors. "LtCol [Arthur J.] 'Jeb' Stuart's fight to keep these instead of accepting the gasoline driven ones was carried by me all the way back to Pearl Harbor before the Okinawa landing. In my opinion, considering all factors, this feature helped keep casualties [among tank battalion personnel] to a minimum. The [tanks] were not so easily set on fire and blown up under enemy fire. We salvaged many using a 4.2 mortar smoke barrage and a tow tank under fire." del Valle ltr 1966.

⁶⁴ 1stLt Lewis Meyers, "Tactical Use of Flame," *Marine Corps Gazette*, v. 29, no. 11 (Nov45), p. 20, hereafter Meyers, "Tactical Use of Flame."

doubled the range of the flamethrower and gave greater adhesion of the liquid on the target, it burned for a longer period than earlier fuels, and was much safer for the flamethrower operator to handle. The M1 was modified for use with napalm, and when fully loaded, it weighed 68 pounds—a heavy burden for an infantryman to carry, especially in combat when he was being shot at. 65

The M2-2 flamethrower was introduced into combat in late 1943 (the E-Series division had 24, the F-Series had 243, and the G-Series had 108), and although it had an improved ignition system and could be maintained better in combat, it had the same 4-gallon capacity and 40-yard range of the earlier model.

By the end of the war, the portable flamethrower had become an important addition to the arsenal of Marine infantry weapons. But in face of the Japanese defenses encountered in the Central Pacific operations, it was found that it could not provide flame in sufficient quantity and that flamethrower operators could not advance through coordinated enemy fires to apply it without tremendous loss of American lives. The two solutions most likely to succeed were to drop some sort of fire bomb on a target and to develop an armored vehicle capable of delivering large amounts of flame for greater periods than heretofore.

The napalm bomb was first employed

in support of a combat operation at Tinian, where Army pilots used it on an experimental basis. Various gasoline/ napalm mixtures, types of fuses and fuse settings, and methods of delivery were attempted to ascertain what the potentials and limitations of the napalm bomb were. On the basis of reports received from his Navy and Marine Corps observers, the commander of Amphibious Group 2, Rear Admiral Harry W. Hill. concluded that "the bomb gave great promise of success as an amphibious weapon in future assaults densely covered islands." 66 This conclusion was verified in later operations as air delivery of napalm was perfected as an offensive weapon.

Fitting LVTs and tanks with flamethrowers gave the infantry a better weapon for the destruction of enemyheld caves, cliffs, and canefields. Appearing in the Pacific in early 1944 was the "Ronson," a Canadian Army-developed. heavy-duty, long-range flamethrower which had a 150-gallon tank. It was initially mounted on an LVT and experimented with in the Hawaiian Islands and later used at Peleliu. In the spring of 1944, the Marines in the Pacific created "Satan," an M3 light tank which had been converted to carry the Ronson and 170 gallons of fuel, and had a range of 60-80 yards. VAC took 24 Satans into the Marianas campaign, where they

⁶⁵ Casualties among flamethrower operators were especially high in proportion to their numbers because of the nature of the tactics in which they and their weapons were employed in the assault of fortified positions. Also, the weight of the loaded flamethrower, and its high silhouette combined to make the operator particularly vulnerable to enemy fire.

^{**}Ov Adm Harry W. Hill ltr to Dr. Jeter A. Isely, dtd 15Jun49, cited in Isely and Crowl, Marines and Amphibious War, p. 364. Commenting on this matter, General Woods has written: "Marine aviation did much experimenting with napalm, mixes, etc., in the Marshall Islands prior to Tinian, and much of it was dropped on Japs in bypassed islands." Woods ltr 1966.

were employed with spectacular results.⁶⁷ The Satan was improved upon with the appearance of the Army H1 Flamethrowing Tank, which mounted a newer model Ronson on the M4 Sherman. It carried 290 gallons of fuel, had the same range as the Satan, and a firing time of 2½ minutes. This was the weapon employed by Tenth Army troops on Okinawa.

A new type of tracked vehicle making its Marine Corps appearance in combat on Iwo Jima was the "Weasel," a light cargo carrier (M29C) that was capable of hauling a half-ton load. VAC, which received these vehicles in November 1944, distributed them to the 3d, 4th, and 5th Marine Divisions the same month. While not seaworthy, the Weasel proved of inestimable value on land, where it was fast, maneuverable, and could pull trailers and light artillery pieces over terrain untrafficable for wheeled vehicles. 68

A recital of the numerous items of new and modified equipment—aviation, ordnance, communications, transportation, armor, etc.—assigned to Marine Corps organizations would require more space than is available here. An accounting of their employment is found in the five volumes of this series.

SPECIAL UNITS

Whenever there is a discussion of what special units the Marine Corps had in World War II, the two organizations most readily thought of are the parachute and the raider battalions. There were, however, other specialist-type groups of brief life and briefer memory, and still others which were developed and activated late in the war. Although some of the units to be mentioned in this section were short-lived, the lessons learned from their training and combat experience in many cases proved valuable to other FMF organizations.

Marine parachutists, or Paramarines as they were often called, appeared on the scene in the fall of 1940, when the Commandant solicited requests from Marine volunteers to undergo parachute training. The first group began training at the Naval Air Station, Lakehurst, New Jersey, on 26 October of that year. As this and succeeding classes became qualified parachutists, they formed the nucleus of the first parachute battalion organized. Company A, 1st Parachute Battalion, was activated at Quantico on 28 May 1941, and the battalion itself some two months later on 15 August. At the same time that this battalion was organizing on the east coast, the 2d Parachute Battalion was being formed at Camp Elliott on the west coast. On 3 September, the 2d Battalion was at full strength.

From Quantico, the 1st Battalion moved to New River for further training. Many World War II Marines will recall seeing the parachute towers at Hadnot Point when they reported to Camp Lejeune for duty. In order to apply Marine Corps concepts of parachute training, parachute training schools were established at Camp Gillespie, San Diego, on 6 May, and at New River on 15 June 1942. In July 1943, the New River complex was closed, and Camp

⁶⁷ Meyers, "Tactical Use of Flame," p. 21.

⁶⁸ VAC G-4 SAR, Iwo Jima, dtd 30Apr45, p. 45.

Gillespie became the center of Marine Corps parachute training activities.

The 1st Parachute Battalion departed the United States for New Zealand in June 1942. It landed on Gavutu, British Solomon Islands, on the same day that other elements of the 1st Marine Division landed on Guadalcanal and Tulagi. Following its commitment in the heavy fighting on Tulagi and later on Guadalcanal, the battalion was withdrawn from action and sent to Noumea. New Caledonia, where it was joined by the 2d and 3d Parachute Battalions in 1943. On 1 April 1943, the 1st Parachute Regiment was formed of these three battalions. A fourth battalion was activated the next day at San Diego, but never was sent overseas and was disbanded the following January.

Meanwhile, after a lengthy training period, the regiment left Noumea to return to Guadalcanal, arriving there in September 1943. At the end of the month, the entire regiment was transferred to Vella Lavella, New Georgia Group, where it participated in operations against the Japanese. The 2d Parachute Battalion, Reinforced, landed on Choiseul on 27 October in a raid intended to divert Japanese forces from the area of the 1 November target of the 3d Marine Division, Bougainville. The diversionary group withdrew on the 3d.

Before the Bougainville operation was over, most of the 1st Regiment had been committed to action. In December 1943, however, a decision was reached in Washington to disband Marine parachute units. The 1st Regiment, less its air delivery section, was ordered to San Diego, where the Paramarines were used

to cadre the newly forming 5th Marine Division. The air delivery section was divided equally, and its elements were redesignated as corps air delivery sections for I Marine Amphibious Corps and V Amphibious Corps. The 1st Parachute Regiment was formally disbanded on 29 February 1944.

In retrospect, the Marine parachute program proved of little value to the Corps in the sense that no Marine combat paradrops were made during the war, although some had been considered. Militating against such action were several cogent factors. First, the Marine Corps did not have an adequate lift capability. At no one time could existing Marine aviation organizations muster more than six transport squadrons for a single operation, which meant that only one reinforced battalion could be lifted to an objective. Moreover, there were no shore-based staging areas within a reasonable distance of proposed targets. Further, the long distances between objectives were prohibitive. Finally, the objectives assigned to the FMF were generally small, densely defended areas. and therefore unsuitable for mass parachute landings. For these reasons, the Marine parachute program passed into history.

Although the Paramarines never made a combat jump, they did fight as ground troops in several actions and fought exceptionally well before the parachute battalions were disbanded. Marine parachute troops had outstanding spirit and, because of the emphasis on physical conditioning and small-unit tactics in their training program, they excelled in these areas. Their combat knowhow and aggressiveness were fully

demonstrated at Iwo Jima, where a large proportion of 5th Division personnel who were awarded Medals of Honor and Navy Crosses had been Paramarines.⁶⁹

Another group of Marines whose members, like the Paramarines, considered theirs an elite organization, were the Raiders. One reason for the formation of several Marine raider battalions was the apparent need for specially trained hit-and-run troops who could harass the enemy based on the long chain of Japanese-captured islands in the Pacific. Presumably, Marine raider battalions were formed because of the notable success of British commandotype organizations at a time when everything else was going badly for the Allies. Although unsubstantiated and undocumented, it has been rumored that not all Marine Corps officers were particularly enthusiastic about the raider concept. 70 In writing to President Roosevelt about his 2d Raider Battalion, Major Carlson said:

The whole thing is unorthodox, in the military sense, but it will do the job . . . Of course, we are meeting with opposition from the orthodox brass hats. However, General Vogel, the Force commander, and [Major] Generals [Charles F. B.] Price

and [Joseph C.] Fegan are sold on the idea and are giving their full support.⁷¹

One recent critic of special units, who believes that any good organization can be trained for special operations, has written that "Most of the pressure for this organization came from Navy." 72 This might be rebutted by a comment Admiral Nimitz made in 1957 concerning the assignment of Carlson's 2d Raider Battalion to CinCPac in 1942: "Here I was presented with a unit which I had not requested and which I had not prepared for." 78 A partial explanation for the high level of interest evinced in the Marine raider battalions can possibly be inferred from the following excerpt of President Roosevelt's reply to Carlson's letter:

I am delighted to have your letter and to know that all goes so well with you.

What you tell me about the new outfit is most interesting and surely there will be a chance to use it.⁷⁴

Regardless of the quarter from which the impetus to organize Marine raider battalions came and despite Marine Corps attitudes pro and con regarding their formation, a program of special raider training began on 6 January

⁶⁰ Col Frank C. Caldwell comments to Hist-Br, dtd 15Feb66. Colonel Caldwell, a former Paramarine, was the commander of Company F, 26th Marines, on Iwo Jima.

^{70 &}quot;Any such organization, as was the British Commandos, is suitable only for minimal counter-offensive [action] pending the time when the offensive is resumed. Their operational use was limited by their organization and equipment." del Valle ltr 1966.

⁷¹ Carlson ltr.

⁷² LtCol Don P. Wyckoff, "Super Soldiers," *Marine Corps Gazette*, v. 47, no. 11 (Nov63), p. 24.

⁷³ FAdm Chester W. Nimitz ltr to ACofS, G-3, dtd 10Mar57. On 28 May 1942, however, Admiral Nimitz proposed to General MacArthur that the 1st Raider Battalion, then at Tutuila, be employed to raid Tulagi, which the Japanese had captured on 3 May.

⁷⁴ President Franklin D. Roosevelt ltr to Maj Evans F. Carlson, dtd 12Mar42 (NARS, Franklin D. Roosevelt Library, Hyde Park, N. Y.).

1942. The 1st Battalion, 5th Marines, was redesignated the 1st Separate Battalion and transferred from the 1st Marine Division to Amphibious Forces. Atlantic Fleet. Shortly thereafter, Lieutenant Colonel Merritt A. Edson and Major Evans F. Carlson were directed to organize, train, and command the first two Marine raider battalions activated. Both officers had the requisite experience necessary to guide the formation and training for this type of specialized organization. Edson had been a company commander with experience in fighting bandits in Nicaragua, and Carlson had been a military observer with General Chu Teh's Eighth Route Army in North China during the Sino-Japanese War. Carlson's raider concept was based, at least in part, on his analysis and admiration of Mao Tse-tung's guerrilla tactics and operations, about which he wrote in two books published in 1940.75

A reason for President Roosevelt's interest in the raiders and Carlson may stem from the fact that before the Marine officer had begun a tour as observer in China (1937–1938), he was the commander of the guard at the "Little White House," Warm Springs, Georgia. Also, while still a company grade officer, Carlson had a number of personal appointments with the President, and "during his tour..., he sent the President, at his request, a number of reports dealing with politics, political, diplomatic and military figures,

American business policy, and the role of the British and French in China." 76

Edson's 1st Separate Battalion was redesignated the 1st Raider Battalion on 16 February 1942. The battalion executive officer, Major Samuel B. Griffith, II, joined it after observing commando training in England. On 29 March, the 1st Raiders and 3/7 were sent to the west coast for transfer overseas to Samoa. Arriving at Tutuila on 28 April, Edson's outfit moved once again, this time in July, to Noumea, New Caledonia, where it prepared for the Guadalcanal operation.

The 1st Battalion landed on Tulagi on 7 August together with the 2d Battalion, 5th Marines as part of the 1st Marine Division invasion force, whose other elements landed on Guadalcanal, Gavutu, Tanambogo, and Florida Islands. Although the initial operations on Tulagi were unopposed by the enemy, during the night 7–8 August the raiders repulsed four separately launched Japanese attacks. Organized enemy resistance was eliminated by nightfall of the 8th, and the battalion remained on Tulagi until the end of August.⁷⁷

At this stage in the Guadalcanal campaign, a growing need for more troops led to the move of the battalion across to the bigger island on 31 August to strengthen the 1st Division perimeter. Two raider companies patrolled Savo Island, on 2 September, but found no enemy. Following this, the 1st Raider and 1st Parachute Battalions were consolidated into a provisional battalion and

⁷⁵ Evans F. Carlson, The Chinese Army: Its Organization and Military Efficiency (New York: Institute of Pacific Relations, 1940); same author, Twin Stars of China (New York: Dodd, Mead and Company, 1940).

⁷⁶ Dr. Elizabeth B. Drewry, Dir, Franklin D. Roosevelt Library, Hyde Park, N. Y., ltr to Hd, HistBr, G-3 Div, HQMC, dtd 8Mar66.

^{77 2/5} moved to Guadalcanal on 21 August.

moved into defensive positions on the southern rim of the division perimeter, inland from the airfield.

Here, Edson and his staff planned for an amphibious raid around to the east in the Tasimboko area, where an enemy buildup was reported. The raid was launched on 8 September with a landing just before dawn. Although light at first, enemy resistance became heavier. Upon the arrival of the Paramarines, Edson pushed the attack into the village, where he found that the Japanese had withdrawn, leaving some guns, ammunition, and food.

Despite the disappearance of the enemy forces, intelligence sources indicated that the Japanese were massing for another attack on the Marine defenders. To forestall enemy incursions and to protect the airstrip, General Vandegrift ordered the raiders and parachutists to prepare positions on a long, low ridge extending south of Henderson Field and paralleling the Lunga River. Following sporadic probing attempts on the night 12-13 September, the Japanese launched a full-scale attack the following night and lasting until early the next day. The defenders of Bloody Ridge, or Edson's Ridge as it also became known, turned back a serious threat to their precarious foothold on Guadalcanal in a violent and bloody fight that was crucial to the defense of the perimeter. Edson took over the command of the 5th Marines on 21 September, at which time Griffith, now a lieurelieved him colonel, tenant commander of the raider battalion.

The next action in which the 1st Raider Battalion took part occurred on 26 September, when it was to establish a permanent patrol base on the coast of Guadalcanal at Kokumbona. Meanwhile, at the mouth of the Matanikau River, 1/7 and 2/5 had become involved in a heavy fire fight with a strongly entrenched enemy force and had become pinned down. Griffith's raiders were ordered to join the two battalions and to prepare for a renewal of the attack the next day. It began early on the 27th and the raiders were stopped short when they ran into a Japanese force which had crossed the river during the night to set up strong positions on high ground some 1,500 yards south of the beach. The raiders as well as the other two Marine battalions were hit hard and finally were forced to evacuate from Point Cruz.

The final action on Guadalcanal in which the understrength 1st Raider Battalion participated was the Matanikau offensive on 7–9 October. Because of losses suffered in this fighting, the battalion was no longer an effective unit, and it was withdrawn soon after from Guadalcanal. It was detached from the 1st Marine Division and attached to Corps Troops, I Marine Amphibious Corps. The battalion embarked for Noumea, arriving there on 17 October.

At San Diego, on 19 February the 2d Separate Battalion (formed on the 5th) under the command of Major Carlson was redesignated the 2d Raider Battalion. Carlson's executive officer was Major James Roosevelt. The 2d Battalion (less Companies D and E, which were sent to reinforce the Marine detachment on Midway) departed the west coast for the Hawaiian Islands for training in landing from submarines and rubber boat handling. On the day

after the Guadalcanal landings, Carlson and the remainder of his battalion boarded submarines and sailed from Pearl Harbor for a raid on Makin in the Gilbert Islands, landing there on 17 August.

The purposes of this raid were to destroy enemy installations, gather intelligence data, test raiding tactics, boost morale in America, and perhaps divert some Japanese attention from Guadalcanal. Although the greatest asset of this operation was in relation to its effect on home-front morale, it also gained a modicum of success in its other objectives. The raiders lost 30 of their force in the course of which the battalion destroyed the 85-man Japanese garrison. and the accompanying radio stations, fuel and supply dumps, and other installations before reboarding the submarines for the return to Pearl.78

Carlson's battalion next moved to Espiritu Santo, arriving there on 20 September. On 4 November, the 2d Raider Battalion landed at Aola Bay, about 40 miles east of the Lunga River. From this point, Carlson marched his command through the jungle west to Lunga Point to clear the region of the enemy. For 30 days, until 4 December, the 2d Raider Battalion conducted a 150-mile combat and reconnaissance patrol through some of the most difficult terrain on Guadalcanal. In the course of this patrol, the raiders fought more than a dozen actions and killed nearly 500 of

the enemy at a loss to themselves of 16 killed and 18 wounded. The battalion left Guadalcanal for Espiritu Santo on 17 December 1942, and moved from there to Wellington, New Zealand the following 4 February for a brief rest period, and then back to Espiritu Santo, where it remained awaiting orders for commitment to further action.

A third raider battalion was formed in the Samoan area on 20 September 1942 of volunteers from various 3d Marine Brigade infantry and defense battalion units. The commanding officer Lieutenant Colonel Harry Liversedge. The 3d Raider Battalion departed Samoa on 15 January 1943 and joined the 2d Battalion at Espiritu Liversedge's battalion spear-Santo. headed the unopposed Army landing in the Russell Islands on 20-21 February 1943, and remained there until it was committed to combat later in the year.

Major James Roosevelt organized the 4th Raider Battalion on the west coast on 23 October 1942. It left the United States in February 1943 and went into camp at Espiritu Santo. On 15 March, the 1st Marine Raider Regiment was activated here and consisted of the four raider battalions organized to date. Liversedge, promoted to colonel earlier, was the first regimental commander. At this time, the raiders were scattered throughout the South Pacific with the regimental headquarters and the 2d and 4th Battalions at Espiritu Santo, the 1st at Noumea, and the 3d in the Russells.

Upon its assignment to the New Georgia operation, the regiment, less the 2d and 3d Battalions, moved to Guadalcanal, arriving there the first

⁷⁸ Nine of the Marine casualties were raiders who had been tragically left behind and later captured when the rest of the Carlson force withdrew under most difficult circumstances. See Appendix A, "Marine POWs," infra., for an account of the fate of these men.

A FINAL ACCOUNTING 711

week in June, when it became part of the New Georgia Occupation Force. The first element of the regiment committed in this operation was the 4th Raider Battalion (-), now commanded by Lieutenant Colonel Michael S. Currin. which landed at Segi Point on New Georgia Island, on 21 June 1943. Before the New Georgia campaign ended four months later, the regimental headquarters, the 1st Battalion, and the remainder of the 4th Battalion, together with Army units, took part in the hardfought operations leading to the conquest of the New Georgia group. On 29 August, the regiment left Enogai for Guadalcanal, and on 4 September left the Solomons for Noumea.

Here, on 12 September, the 2d Raider Regiment (Provisional), was activated. Consisting of a regimental headquarters and service company, and the 2d and 3d Raider Battalions, Lieutenant Colonel Alan Shapley's new organization was slated as a reinforcing element of the 3d Marine Division for the Bougainville operation. Prior to the assault landing, the division attached the regimental headquarters and the 2d Battalion to the 3d Marines and the 3d Battalion to the 9th Marines for the campaign.

Both the 1st Raider Regiment on New Georgia and the 2d Regiment on Bougainville fought well during their relatively short spans of life. The same may be said about their battalions which fought as independent units before the regiments were formed. But, by the summer of 1943, the siphoning off of trained men both individually and in battalion-sized organizations, as raider and paramarine battalions were activated, proved to be a severe drain on

the Marine Corps as a whole and a luxury which it could not afford. Four Marine divisions (three overseas and one Stateside) were then in existence and the activation of a fifth one was in the offing. The American war effort was in full gear at this time and additional manpower was needed for regular Marine Corps ground formations. The center of the argument here is that the weapons and tactics with which they fought were no different from those employed by regular Marine ground troops. As a matter of fact, a certain cycle is apparent when applied to the history of the formation and disbandment of the raider and parachute battalions: special unit, to groups of special units, and a return to regular infantry formations.

The raiders were too small in organization, too lightly armed (initially, their heaviest weapon was the 60mm mortar), and too specialized in T/O and T/E. Unlike the Paramarines, the raiders did conduct at least one operation of a type for which they had been trained—the raid on Makin. But there was insufficient justification by 1944 for the Marine Corps to maintain special units organized solely to conduct hit-and-run raids. On 26 January, the 2d Raider Regiment (Provisional) was disbanded at Guadalcanal, and the 2d and 3d Raider Battalions were assigned to the 1st Raider Regiment. This unit, in turn, was disbanded on 1 February, when the Headquarters and Service Company and the 1st, 3d, and 4th Battalions were designated the regimental headquarters company and the 1st, 2d, and 3d Battalions of the 4th Marines. The 2d Raider Battalion became the regimental weapons company. The new regiment was organized to bear the name and honors of the "old 4th," which fought so gallantly in the Philippines in 1942, and was employed first in the Emirau landing and subsequently as a component of the 1st Marine Brigade in the invasion of Guam. Later, at Okinawa, as an element of the 6th Marine Division, the regiment was in the foremost of the fighting.

Two other World War II Marine Corps organizations of passing interest which were abandoned because of general unsuitability were the barrage balloon and glider squadrons. Late in 1941, the Navy had undertaken a barrage balloon program, which was turned over to the Marine Corps for development because those naval bases not defended by the Army came under the cognizance of the FMF. One of the final steps leading to implementation of the Marine program was the recall to active duty of Major Bernard L. Smith as officer-in-charge of barrage balloon development. Major Smith, a reservist, was a pioneer Marine aviator who had served in World War I. On 18 October 1918, he had made the first successful long-distance dirigible flight in the United States, from Akron, Ohio, to Rockaway, New York.

A barrage balloon school was organized at Quantico in April 1941, and later transferred to Parris Island. The longrange goal envisioned a total of 20 balloon squadrons, but in fact by 1943, only five had been organized and sent into the field. The 1st, 3d, 5th, and 6th Barrage Balloon Squadrons were employed at Noumea under the operational control of the Army; the 2d Squadron was at Samoa.

Unfortunately for the time, expense, and effort put into the program, barrage balloons proved to be of little value and hindered rather than supported friendly air operations. In addition, 90mm antiaircraft artillery fire was far more effective in the defense of American installations. On 15 June 1943, in a memorandum to General Marshall. Admiral King stated that a separate Marine Corps barrage balloon program was "an uneconomical use of men and materiel," 79 and recommended that the Army take over the program in order that existing Marine Corps squadrons could be disbanded. General Marshall concurred with the CominCh recommendation, whereupon Admiral King advised the Commandant on 1 July of the decision and directed that all balloon materiel and equipment was to be turned over to the Army.80

By the end of 1943, all of the Marine squadrons had been disbanded, their materiel transferred to the Army, and their personnel absorbed by Marine defense battalions. An interesting sidelight to the story of the barrage balloon program is the fact that one of the three original officers in the program at Quantico was Captain Aquilla J. Dyess, who was later posthumously awarded the Medal of Honor for heroism while

⁷⁰ CominCh memo for CofS, USA, dtd 15Jun-43, FF/1A16-3, Ser: 001187, Subj: Assignment of Barrage Balloon Defense Activities in the Pacific Areas to War Department and Liquidation of the Marine Corps Barrage Balloon Program (OAB, NHD).

⁸⁰ Gen George C. Marshall memo for Adm King, dtd 26Jun43, encl A to CominCh ltr to CMC, dtd 1Jul43, FF1/A16-3, Ser: 001318, Subj: Barrage Balloons (OAB, NHD).

leading his infantry battalion at Roi-Namur.

Close upon the heels of the beginning of the balloon program came the inception of the naval aviation troop-carrying glider program, which similarly was to be executed by the Marine Corps. In 1941, President Roosevelt initiated a revision of existing war plans and goals, which, in essence, increased the size of Marine Corps aviation, among other things, and envisioned four glider groups with a lift capacity of 10,000 Marines.⁸¹

The responsibility for developing the glider program was given to the Division of Aviation, Headquarters Marine Corps, and called for extensive planning in the development of gliders, personnel, and training. On 9 July 1942, CominCh approved a CMC letter which recommended that certain Marine battalions, designated as air infantry. be transported by gliders. The establishment of three glider bases was authorized: Eagle Mountain Texas; Edenton, North Carolina; and Shawnee, Oklahoma. Personnel to man these bases came from Marine Glider Group 71, consisting of Headquarters Squadron 71, Service Squadron 71, and Marine Glider Squadron 711, which was stationed at Parris Island until 15 November 1942. At that time, the group moved to its permanent station, MCAS, Eagle Mountain Lake; the other two bases were never utilized for glider operations. Glider program training ended in March 1943 and the group was disbanded the following June.82

Shortly after the program had begun, the impracticality of Marine Corps employment of gliders was realized. Quite simply, transport-type aircraft were required to haul gliders and the glidertransport combination could not fly in bad weather over long distances, both of which were common in the Pacific. Additionally, as in the case of the Paramarine program, the Marine Corps did not have enough transport planes to support the glider program. These reasons, combined with the island-hopping mission of the Marine Corps in the vast expanses of the Pacific, caused the termination of the glider program after it had reached a strength of 282 Marines and 21 gliders.83

Another Marine Corps program, begun in response to a real wartime need, was the training of dogs for use in combat. On 26 November 1942, the Commandant directed the establishment of "a training program for dogs for military employment when personnel and materiel become available." ⁸⁴ At that time, 20 Marines were being trained by the Army at Fort Robinson, Nebraska, and 4 other Marines were training at Fort Washington, Maryland.

Soon after the War Dog Training Company was organized at New River, the Marine Corps determined that there was little use in tying up the manpower and effort necessary to support the pro-

⁸¹ DivAvn OpD, Supplement dtd 1Jun45, p. 4.

⁸² Ibid., p. 5.

sa Maj John H. Johnstone, United States Marine Corps Parachute Units—Marine Corps Historical Reference Series No. 32 (Washington: HistBr, G-3 Div, HQMC, 1962), p. 8.

⁸⁴ CMC ltr to CG, TC, FMF, MarBks, New River, N. C., dtd 26Nov42, cited in "War Dogs in the U. S. Marine Corps," n.d., p. 2 (War Dog Subject File, HistBr, HQMC).

gram unless the use of the dogs contributed directly to killing the enemy and keeping down casualties in units for which the dogs were helping to supply security. Therefore, although at the beginning of the program a certain number of the dogs were trained for guard or sentry duty, as soon as the program was in full operation, the Marine Corps trained only scout and messenger dogs. A 14-week training period was established at Camp Lejeune for both dogs and handlers. Following the completion of each training period, a platoon of 1 officer, 64 Marines, and 36 dogs (18 scout and 18 messenger) was formed. One man was assigned to handle each of the 18 scout dogs, and two handlers were assigned to each of the messenger dogs. Although it was anticipated that a war dog platoon was to be attached to each infantry regiment, in the G-Series T/O the platoon was organic to the division headquarters battalion, from which the dogs and their handlers were to be assigned to frontline units.

The first of its kind to see action in the Marine Corps was the 1st War Dog Platoon, which departed San Diego on 23 June 1943, and landed with the 2d Marine Raider Regiment (Provisional) on Bougainville. War dogs participated in the Guam, Peleliu, Iwo Jima, and Okinawa assaults, and they were employed in mopping up operations on Saipan and in the occupation of Japan. Until 11 August 1945, the Marine Corps procured dogs or accepted offers of donations of dogs for combat training. Approximately six days later, the program ended.

The last special unit which deserves a brief mention here is a rocket platoon, which became organic to the Marine division in the G-Series T/O and was placed in headquarters battalion. Early in the war, purely because the United States was late in beginning the development of the weapon, employment of rocket organizations was strictly on a hit-and-miss basis. An IMAC experimental rocket detachment participated in the Bougainville operation, but its were projectiles highly inaccurate against small area targets and when fired, the rocket launchers revealed Marine positions.

Four provisional rocket platoons were organized by FMFPac during the war. Each detachment had 12 one-ton trucks mounting M7 rocket launchers which fired the Navy 4.5-inch finned barrage rocket. Lighter installations sometimes supplemented this basic armament. The detachments' capabilities were admirably suited for situations where conventional supporting arms could not do the job, and Marine rocket personnel, dubbed "Buck Rogers Men," 85 were often called upon. The sudden and intense concentration of fire from this weapon was ideal for last-minute preparation of an objective, also, and was often used as a signal for the attack to jump off.86 Ground-fire barrage rockets were effectively employed in this fashion from the invasion of Guam on. Their fires wrought havoc among the enemy both as a destructive and a morale-breaking agent. The appearance

^{*}Sgt George Doying, "The Buck Rogers Men," Leatherneck, v. 23, no. 4 (Apr45), p. 27.

se Bartley, Iwo Jima, p. 141n.

A FINAL ACCOUNTING 715

of rocket launchers at the frontlines generally evoked a hail of Japanese fire, but Marines quickly learned to dig in when the rockets were called up, and by the end of the war, the employment of this weapon in difficult situations was commonplace.

In connection with this discussion of rocketry, their use by Marine aircraft is of interest here. A Marine squadron, VMTB-134, flying TBFs claimed the distinction of having fired the first Navy aircraft rocket at the Japanese:

That this squadron carried off the pioneering honors was due to their own enterprise and the ingenuity of a service squadron in locating and installing launchers and securing rockets. The rockets reached the squadron on 8 February 1944. On 15 February, with only 3 days training, the squadron took part in a strike on Rabaul. Despite their lack of experience, they used their rockets with considerable success.⁸⁷

One of the rockets developed for air delivery and used extensively by Marine aviation was the 5-inch HVAR (High Velocity Aircraft Rocket), which was 6 feet long, weighed 140 pounds, and had a velocity of 1,375 feet per second. This

missile first went into use in July 1944.88 Marine pilots also employed the "Tiny Tim," the 11.75-inch rocket that was 12 feet long, weighed approximately 1,200 pounds, and carried a punch that equalled the projectile of a 12-inch naval rifle. These were employed with some success by planes from the carrier Intrepid at Okinawa, but the results could not be completely assessed because "so many things were being thrown at the Japs on Okinawa that it was impossible to distinguish the wreckage caused by "Tiny Tim" from the general destruction." 89

MARINE CORPS AVIATION

Perhaps no other arm of the Services was so profoundly affected by technological advances during the war as aviation, and the air organization of the Marine Corps was no exception. Merely viewing a procession of the types of planes employed by Marine pilots from 7 December to V-E Day supports this statement. The staff agency at Headquarters Marine Corps responsible for supervising the expansion of and supporting the Marine air program throughout World War II was the Division of Aviation.

Previous volumes in this series, especially Volumes II and IV have dealt extensively with Marine Corps air operations in the Pacific fighting. The sections of combat narrative in each of the other three volumes describe in detail the tremendous strides Marine Corps aviation made during the war,

s⁷ Joint Board on Scientific Information Policy, U. S. Rocket Ordnance, Development and Use in World War II (Washington: GPO, 1946), p. 29. The VMTB-134 Hist, dtd Feb44 (OAB, NHD), states that the date of the attack was 17 February 1944. The fact that claims of "firsts" are tenuous is proved by USS Manila Bay (CVE-61) AR, ser 014, dtd 18Feb44 (OAB, NHD), which indicates that TBFs of VC-7 employed "air-to-ground rockets in attacking Japanese shore and ship targets in the Kwajalein Atoll area on 31 January and 1 February 1944." Dir, NHD, ltr to Hd, HistBr, G-3 Div, HQMC, dtd 3Jun66.

^{**} Joint Board on Scientific Information Policy, op. cit.

⁸⁹ Ibid., p. 28.

and the valuable support it provided in most of the operations in the Pacific.

Although the 1st and 2d Marine Aircraft Wings had been established nearly six months before the outbreak of the war, only one group in each wing-MAG-11 at Quantico and MAG-21 at Ewa—were operational. The Japanese attack on Pearl Harbor destroyed all but one of the planes at Ewa. Just prior to 7 December, half of the combat strength of MAG-21 had been sent westward. Eighteen dive bombers of VMSB-231 being ferried on the carrier Lexington to garrison Midway were rerouted to Pearl Harbor, arriving there on 10 December after having been launched from the flattop on the same day. A week later, 17 of the planes made a long over-water flight to their original destination. On Christmas Day, the aircraft complement on Midway was augmented when VMF-221 pilots flew in 14 fighter planes. Throughout the following months, and until the 1st Marine Division landed on Guadalcanal on 7 August 1942, a greater number of Marine pilots and planes entered the Pacific. But at first, the numbers were all too few.

The importance of the relation of aviation to Marine ground tactics was graphically demonstrated at Guadalcanal, where, despite a severe shortage of planes, fuel, and spare parts, the Cactus Air Force—as the first squadrons to be based on Henderson Field were collectively called—devastated the myth of Japanese superiority in the air. Guadalcanal-based pilots flew cover for Allied shipping coming into and anchored off of the island, and they also went up to intercept Japanese raids com-

ing from the north. A post-Guadalcanal analysis of its operations states, "The Cactus Air Force performed beyond all proportion to its facilities and equipment. . . ." 90

By 8 February 1943, when Guadalcanal was secured, Marine aviation strength on the island had been built up dramatically. No longer were Allied planes content to play a strictly defensive role; they were carrying the battle to enemy air bases elsewhere in the Solomons, and indeed to the heart of Japanese air operations at Rabaul on New Britain. The plane which was to become the basic weapon of Marine fighter pilots in the war appeared over Guadalcanal on 12 February, when VMF-124 flew its gull-winged F4U-1Vought-Sikorsky "Corsairs" up from Espiritu Santo. This plane not only could fly faster than any aircraft the Japanese possessed, but it could also climb nearly 3,000 feet a minute and had twice the range of the Grumman Wildcats, the Marine fighter planes flown heretofore. With these and other modern aircraft. Marine squadrons claimed a total of more than 2,344 Japanese planes downed in air combat.

There were 120 Marine aces in the war—that is, pilots who had shot down five or more enemy aircraft. Lieutenant Colonel Gregory Boyington, a Medal of Honor winner, was the leading Marine ace with 28 planes to his credit; six of these were downed while he was with the Flying Tigers in China before the United States entered the war. Not available for the record is the amount

⁰⁰ Hough, Ludwig, and Shaw, Pearl Harbor to Guadalcanal, p. 294. CACTUS was the code name for Guadalcanal.

of damage accomplished by Flying Leathernecks during their support of ground operations.

It was in this area, Marine air support of Marine ground troops, that close coordination between the Marine air and ground components worked so well and laid the basis for the postwar development of the balanced air-ground task force. Close air support techniques were pioneered during World War II as a result of the close working relationship and cooperation between Marine aviation and ground commanders, and a knowledge of what the requirements of each were. Beginning in the Bougainville campaign, and improved upon constantly in each succeeding operation, close air support of ground forces came to be as important as artillery and naval gunfire support, and in many cases was more effective.

The strength and numbers of Marine air organizations, like the ground forces, grew apace with the expanding American war effort. With the capture and occupation of Pacific islands formerly held by the Japanese, Marine squadrons were based on newly built or previously established fields on these islands and became available for a vast number of missions against the enemy. By the war's end, the Marine Corps had activated four aircraft wings in the Pacific, one in the States, a number of training commands, 128 tactical squadrons, and had an aviation strength of 116,628 Marines—of whom 10,049 were pilots.

Because of the nature of Marine Corps aviation activities in the course of the war, it is not possible to trace the development of wing and group T/Os in the same manner that the organization

of the Marine division and regiment was traced earlier in this chapter. For one reason, throughout the Pacific War period there was constant development in and manufacture of different types of tactical aircraft, which formed the basis of new tactical squadrons. Therefore, the character and makeup of the wings and groups changed constantly from 1941–1945. The wartime wings were in reality task organizations whose composition depended primarily upon the mission which they had been assigned.

In early 1942, the D-Series T/O for a Marine aircraft wing consisted of a headquarters squadron, an air regulating squadron, an observation-utility group (headquarters squadron, observation squadron, and two utility squadrons), two scout bombing groups (headquarters squadron, service squadron, and four scout bombing squadrons), and two fighter groups (headquarters squadron, service squadron, and four fighter squadrons). A year later, the 1st MAW -with squadrons based on Espiritu Santo, New Caledonia, Guadalcanal, and Efate—consisted of a headquarters squadron, an air depot squadron, an air repair and salvage squadron, an air base squadron, an observation squadron, and four composite aircraft groups in which were fighter, scout bombing, and transport squadrons, as well as the usual headquarters and service squadrons for each of the groups. The makeup of each group was different. And so, throughout the war, the composition and, in fact, the strength of the wings changed in keeping primarily with assigned tactical missions.

Marine air operations in the Pacific War can be divided roughly into sev-

eral phases. Encompassed in the first are the operations following Pearl Harbor and leading to Guadalcanal. Included in the second phase is the advance up the Solomons chain and the complete reduction of enemy air power centered in Rabaul, the story of which is found in Volume II, Part V, "Marine Air Against Rabaul." In a third phase, the role played by Marine pilots during the Central Pacific drive and in the Philippines campaign forms Parts IV and V, "Marines in the Philippines" and "Marine Aviation in the Central Pacific," of Volume IV. Finally, "Marine Carrier Air," leads off Part III of this volume. In these many pages are found the outstanding record of achievement of Marine Corps aviation in World War II.

TACTICAL INNOVATIONS

Paralleling the changes in the composition of the Marine rifle squad was the development of Marine infantry tactics. Some of the senior officers and noncoms landing in the Solomons with the 1st Marine Division had been schooled in jungle fighting during tours of duty in the Caribbean in the 1920s and early 1930s. Most of the rest of the division had participated in one or more of the numerous fleet landing exercises of the prewar era. Prewar concepts and tactics had to be changed, however, when subjected to test in combat.

The combined training and experience of division personnel was sound and proved successful in the initial phases of the Guadalcanal campaign, but more was required of Marines than to defend the division perimeter or to

beat off enemy attacks. It would not be enough to patrol the island aggressively in search-and-kill missions. In the final analysis, these were the tactics employed to seize and hold Guadalcanal, but there were other islands to be taken, other Japanese positions to be overcome, and other tactics to be developed.

Japanese bunker defenses encountered on Munda during the New Georgia campaign gave impetus to the development of a new set of ground tactics which emphasized close tank-infantry coordination. In this operation, the Marines provided the tanks, the Army supplied the infantry. At the conclusion of the fighting, Marine and Army commanders submitted a number of recommendations which were aimed at improving tactics, communications, and fire coordination. The experience of New Georgia pointed up the need for the infantry to be supported by heavier tanks and tank-mounted flamethrowers. The light tanks used at that time were not capable of destroying the wellconstructed Japanese bunkers.

Training in small-unit tactics against a fortified position paid dividends to the 1st Battalion, 3d Marines, on D-Day at Bougainville. The assault wave of the battalion was hit hard by effective fire from an undamaged Japanese 75mm artillery piece, and Marine elements which landed were thoroughly dispersed. Only one infantry company landed on its assigned beach. Rifle groups soon began forming under ranking men, however, and as the fight to extend the beachhead ensued, Marines became oriented to their location and tactical integrity was restored. The pace of the assault then intensified.

A FINAL ACCOUNTING 719

While in New Zealand preparing for Bougainville, 3d Division training had consisted first of small-unit tactics, and then progressed to battalion and regimental combat team rehearsals. On the lower level, all Marines had been thoroughly briefed on the mission of each assaulting element, and each squad. company platoon. and was familiar with the mission of adjacent organizations. Additionally, each Marine was given a sketch map of the Cape Torokina shoreline. Because of this sound preinvasion indoctrination, and despite the confused situation on the beach on D-Day, control was regained and "bunker after bunker began to fall to the coordinated and well-executed attacks" of the reformed infantry groups.91

As the Bougainville campaign progressed and after three major engagements with the enemy, 3d Division Marines became as adept at jungle fighting as the veterans of Guadalcanal. The Marines on the Northern Solomons island learned to take cover quickly and quietly when attacked and learned to employ their supporting arms effectively.

The 3d Division developed a formation it called "contact imminent," which was employed for an approach march through the jungle to enemy positions. This formation, ensuring a steady and controlled advance, had several variations. Basically, it consisted of a march column of units which had flank guards deployed to cover the widest possible front under existing conditions

of visual or physical contact. The formation was spearheaded by a security patrol and avoided all trails. Control was maintained by means of telephone wire which was unrolled at the head of the column and reeled in again at the tail. Upon stopping or at the time of contact with the enemy, unit and supporting arms commanders clipped their hand-carried sound-powered telephones into the lines and were in instant communication with the formation commander. The officer at the head of the main body controlled the speed and direction of the column.

Experience at Bougainville demonstrated that a command employing the "contact imminent" formation could expect to move at a rate of 500 yards per hour through swamps—and Bougainville had swamps aplenty inland of the beachhead. It was also discovered that a unit in this formation could fend off small enemy attacks without a delay in forward movement. At the same time, the formation was flexible enough to permit the commander to deploy his troops for immediate combat on the flanks, in the front, or at the rear.

By the end of the Bougainville campaign, 3d Division Marines had amassed a bookful of lessons learned in combat which, together with the experiences gained by others in previous operations, would profit Marines assigned to the Pacific area when they entered combat. Bougainville proved, as did Guadalcanal and New Georgia earlier, that with few exceptions, jungle tactics were based simply on common sense applied to standard tactical principles and methods generally employed in tropical terrain and vegetation. Although it was diffi-

 $^{^{91}}$ Shaw and Kane, Isolation of Rabaul, p. 213.

cult to maintain troop control in the jungle, the "contact imminent" formation proved eminently sound. Another lesson of Bougainville was that, like in the "Banana Wars" of Central America, rapid-fire weapons were most suitable for jungle fighting; the light machine gun was particularly favored because of its rapid rate of fire, mobility, and low silhouette.

Less than two months after the Bougainville D-Day. Major General William H. Rupertus' 1st Marine Division landed on New Britain at Cape Gloucester, which was the last major Marine ground operation in the Southwest Pacific area. The terrain on New Britain for the most part was very similar to that found on Bougainville. Jungle, swamps, and unknown and unforeseen heights abounded. The tactics the Marines employed here, therefore, were the "book" tactics for jungle warfare, with basic techniques refined by these now combat-wise veterans. General Rupertus' men maintained excellent night fire discipline and patrolled aggressively throughout the campaign. In essence, they successfully employed tactics which had once been the exclusive province of the enemy in the Pacific; the tables had been turned. Marines captured enemy weapons and used them expertly against their former owners. Again, as before, small-unit leaders were capable of independent action in "brush-choked terrain, where the bitterest fighting was often done at close range with an unseen enemy." 92

While fighting on Bougainville was underway and before it had started in

New Britain, Marines opened the Central Pacific campaign with the invasion of Tarawa, where Marines met a determined enemy well ensconced in heavily fortified defenses. An overall evaluation of the Tarawa operation called this "a battle where perseverance dominated over adversity, where individual courage and collective knowhow defeated a strong Japanese garrison on its own ground and in its own positions." 93

A post-operation analysis determined what factors militated for success on Tarawa. In this context, both 2d Division engineers and tankmen praised the preinvasion training they had received in coordinating their employment of demolitions, flamethrowers, and firepower in knocking out the coconut palm log, coral, and concrete bunkers and pillboxes.

Tarawa served as a bloody testing ground where valuable lessons were learned for storming a heavily defended beach. It was found that in their training for future combat commitments, the Marine divisions had to emphasize more thorough coordination of tanks, artillery, flamethrowers, demolitions, and riflemen in isolating and overrunning strong Japanese defenses. A further conclusion based on the Tarawa experience was that all Marines, regardless of their specialties, had to be taught something about the use of demolitions. Up to that point, explosives had been employed almost exclusively by combat engineers.

⁹² Ibid., p. 438.

Oapt James R. Stockman, The Battle For Tarawa (Washington: HistSec, DivPubInfo, HQMC, 1947), p. 65.

A FINAL ACCOUNTING 721

The lessons of Tarawa were absorbed at Camp Pendleton by the 4th Marine Division, which was forming and training for its impending assault of the islands of Kwajalein Atoll. Great stress in the training phase was placed on the destruction of pillboxes. To achieve this, the infantry regiments organized two types of assault demolition teams each numbering about 20 men—for use against these and other fortified positions. Both teams contained demolitions, bazooka, and BAR groups, but the nucleus of the first was a flamethrower, and the second was built around a light machine gun. The 4th Division selected infantrymen from all of the assault units for special demolitions training and to act as demolition men in the above-mentioned teams. They were, in fact, to take the place of combat engineers in this formation and elsewhere, whenever necessary.

The success of this training was emphasized at Roi-Namur and the other islets of Kwajalein. At the end of this operation, the VAC commander, General Holland Smith, made the following comments, which could have applied equally to subsequent campaigns:

The technique of the infantry-tank teams pushing rapidly forward, closely followed by demolition and flame thrower teams is concurred in by this Headquarters as sound. However, emphasis is placed on the fact that it must be a continuous movement in which light enemy resistance is neutralized and bypassed by the forward elements of the infantry-tank teams, then the supporting elements of the infantry equipped with demolitions and flame throwers reduced these isolated enemy positions before they can recover and fire on the rear of our troops moving forward.

This technique is particularly effective

in searching out the real strongpoints and thereby avoiding holding up the attack by weak and scattered resistance. When a strongpoint is encountered, the infantrytank team and demolition-flame thrower team become integrated and operate together until the strong point is reduced.

In reducing a strong point, emphasis must be also placed upon the value of supporting fires from air, naval gunfire and artillery. Field artillery continues to be the most reliable and effective weapon for neutralization purposes in close support of infantry. Proper use of supporting fires in reducing strong points calls for the artillery-infantry-tank team to be closely coordinated. The greatest neutralization value is gained by the infantry and tanks moving quickly into the neutralized area as artillery fires lift. The closer the advance behind our own neutralization fires the more the benefit derived from the neutralization. Team work, firing, must be practiced in training periods to develop thoroughly the use of combined arms.94

In a personal letter to the Commandant, General Smith more vividly described the Kwajalein battle:

The fighting on Namur was fierce. Heavy underbrush filled with Japs throughout the entire back area. The [enemy] had concrete tunnels connecting their pill boxes, and in addition trenches dug at the base of trees running zigzag across the entire island. The 24th [Marines] had to dig them out with hand grenades, flame throwers, and bayonets.⁹⁵

The refinement of existing tactics rather than the development of new ones marked the Saipan operation,

⁶⁴ CG, VAC, comments, n.d., in CominCh, Amphibious Operations, The Marshall Islands, Jan-Feb44, dtd 20May44.

⁹⁵ MajGen Holland M. Smith ltr to CMC, dtd 4Feb44 (Vandegrift Personal Correspondence File HistBr, HQMC).

where the technique of tank-infantry coordination was improved. Although artillery served admirably as a supporting arm, the fighting in the Pacific demonstrated the "need for a weapon which could operate closer to the infantry, a weapon which the infantry could direct and control, and from this came the tank-infantry team." ⁹⁶

Standard infantry arm and hand signals and radio communication were employed whenever infantry and armor worked together. Neither was a satisfactory link, however, and at Arawe, 1st Tank Battalion personnel installed field telephones at the rear of their light tanks through which the riflemen could contact the tank commanders. "The improvement in tank-infantry cooperation was immediate, and the innovation proved to be sound enough to have a permanent part in armored support tactics." ⁹⁷

Tank-infantry cooperation was based on a mutuality of needs. The tanks had the crushing ability and firepower which, under optimum conditions, provided excellent support to the infantry. On the other hand, in the midst of battle, the tank, a large lumbering vehicle, was a target which the enemy could hardly expect to miss, and, in fact, often hit. Under most combat conditions, the tanks were tightly buttoned up and vulnerable because the vision of the tankers inside was restricted to a very great degree. The infantry, therefore, was responsible for protecting the

tank from suicide-inclined Japanese who threatened to blow up both tanks and themselves. As the eyes and ears of the tank, the infantry was also responsible for designating suitable targets for the guns of the armored vehicle and directing its fire.

The tank-infantry concept reached full maturity at Saipan. Not only because of earlier experiments but because the terrain here was more suited for armored operations. Infantry-tank coordination was excellent at Tinian. "Indeed, much of the operation took on properties of a tank-infantry sweep." 98 There were few tank losses here primarily because enemy antitank fire was ineffective, and also because the most dangerous antitank weapon, the magnetic mine, was offset by a Marine technique used first at Roi-Namur, later employed in the Marianas, and nearly perfected at Iwo and Okinawa. This simple field expedient merely consisted of covering the flat areas of the most vulnerable surfaces of the tank with oak planking.99

Each infantry regiment on Tinian was assigned one reinforced company of 18 medium tanks plus a platoon of four flamethrower tanks and two light tanks. Throughout this operation, these tank companies supported the same infantry units to which they had originally been assigned. This led to constantly improving tank-infantry tactics.

As at Tarawa, the only infantry tactics feasible at Peleliu were those

⁹⁸ Capt Leonard G. Lawton, "Tank-Infantry Team," *Marine Corps Gazette*, v. 29, no. 11 (Nov45), p. 30.

⁹⁷ Shaw and Kane, Isolation of Rabaul, p. 394.

os Maj Carl W. Hoffman, The Seizure of Tinian (Washington: HistDiv, HQMC, 1951), p. 131.

OLtCol Richard K. Schmidt ltr to CMC, dtd 5Dec49, cited in *Ibid*.

employed by determined flamethrower, demolition, and infantry assault teams. The Japanese had fully utilized the terrain on the island to their advantage. It has been said of enemy defenses on Peleliu that "never before in the Pacific War had the Japanese displayed greater resourcefulness or exploited their capabilities more successfully." 100

To overcome these nearly impregnable defenses, 1st Marine Division troops employed their bazookas, portable flamethrowers, and demolitions with savage expertise. When afforded profitable targets, artillery supported the infantry. Tank-infantry tactics proved satisfactory, but only on level ground where the tanks could maneuver.

General Rupertus, the commander of the 1st Marine Division, noted after Peleliu that portable flamethrowers were not at first employed satisfactorily because the infantry did not receive them until immediately before embarking for the target area. The 1st Division commander commented favorably on the results achieved by the Ronson flamethrower, but added that he believed it should not be mounted on the LVT. Instead Rupertus thought that the General Grant tank would prove a more suitable platform. The Grant mounted a 75mm gun on its right side and in a power turret on top, a 37mm gun and a machine gun. caliber .30 Rupertus recommended that:

The 37mm gun . . . could be removed and the Navy flame-thrower installed therein; you would still have the 75mm gun available. . . . If in addition to such installation a bulldozer blade were made

For the invasions of Iwo Jima and Okinawa, the Marine divisions had dozer and flamethrower tanks.

But these tools of war were not available to Captain George P. Hunt's Company K, 3/1, at Peleliu on D-Day, when it landed on White Beach, the extreme left of the 1st Marine Division beachhead. Hunt's Marines encountered here a classic Japanese defense, set in:

... solid, jagged coral, a rocky mass of sharp pinnacles, deep crevasses, tremendous boulders. Pillboxes, reinforced with steel and concrete, had been dug or blasted in the base of the perpendicular drop to the beach. Others, with coral and concrete piled six feet on top were constructed above, and spider holes were blasted around them for protecting infantry. It surpassed by far anything we had conceived of when we studied the aerial photographs. 102

It was such a narrow thing that at one stage during the first night, Hunt was holding the point with 18 men and depending heavily on a captured Japanese machine gun to stave off annihilation. Later it proved possible to send in reinforcements and needed supplies by LVTs, and Hunt was able to attack and overcome the enemy position.

After the Peleliu operation, Hunt was returned to Quantico to instruct a course in the rifle company in the attack. With the cooperation of Colonel Lewis

¹⁰⁰ Isely and Crowl, Marines and Amphibious War, p. 412.

a part of the tank, you would have one of the finest weapons possible for this mopping up of caves, pillboxes and blockhouses that you could devise.¹⁰¹

¹⁰¹ MajGen William H. Rupertus ltr to CMC, dtd 18Oct44 (Vandegrift Personal Correspondence File).

¹⁰² George P. Hunt, *Coral Comes High* (New York: Harper and Brothers, 1946), p. 58.

W. Walt, "in charge of the attack division" at the Marine Corps Schools, a problem was designed and entitled "Assault of a Fortified Position," based on the experiences of Company K on White Beach, for use in the course of instruction at the Schools. The exact layout and construction of Japanese defenses were reconstituted for this problem. "Later Colonel Walt added the lake and amphibious craft," which gave additional realism to students and visitors alike whenever this particular problem was demonstrated.103 For a number of years thereafter, "Assault of a Fortified Position" was a highlight and necessary ingredient in the education of young lieutenants at the Basic School.

Iwo Jima confronted invading Marines with defenses and an enemy opposition which were in many ways very much like those encountered in the Gilberts, Marshalls, and Palau Islands. The objective was relatively small in comparison with those in the Marianas. At Iwo, defensive weapons and installations were mutually supporting and thoroughly fortified. Their destruction depended upon closely coordinated teamwork by Marine infantry and supporting arms.

The hard-working infantry, as usual, was called on to perform this mission in the face of murderous enemy fire. Marine tactics generally employed upon meeting a strongpoint were these: a "pin up" team consisting of a bazooka, two BARs, and an M-1 rifle would direct a heavy volume of fire on the target. When the Japanese were sub-

jected to this base of fire, the demolition teams would move in for the kill. One such team might be armed with several sections of bangalore torpedoes, and such other explosives as pole, satchel, and shaped charges. The other team would have two flame-throwers and their operators, which in turn were protected by two riflemen. In the end, the application of these tactics, which were graphically but aptly described at Okinawa as the "corkscrew and blowtorch" method by General Buckner, was enough to destroy

104 A bangalore torpedo is a long iron pipe filled with an explosive, and fitted with a detonating cap and a long fuse. Several bangalore sections could be fitted together, and after a rounded cap was fastened to the head end, these sections could be pushed forward over most types of terrain and exploded to destroy barbed wire entanglements or to detonate buried mines. The pole charge was simply about 15 pounds of block TNT tied together, capped, fuzed, and mounted at the end of a long pole, ready to be fired. The beauty of the pole charge was that it could be placed in position out of hand-reach. Satchel charges also consisted of about 15 pounds of explosives either taped to a board fitted with a rope or wire loop for carrying, or placed in a haversack for the same purpose. Once the fuze was lit, the satchel could be flung at an enemy fortification or position. A shaped charge was as the name suggests, a charge composed of cast TNT shaped like a cone so that the explosive energy was focused and concentrated to move in one direction. Fastened to a pole and emplaced against a concrete blockhouse, when exploded the shaped charge would blow a small hole on the outside of the position, but once having penetrated the wall, the concentrated energy fanned out with tremendous force, carrying with it concrete and steel fragments and a concussive blast, which in itself was capable of killing all the defenders within the fortification.

¹⁰⁸ Mr. George P. Hunt ltr to author dtd 17Jun66.

even the most steadfastly held Japanese defensive position.

It was tactics such as these which moved Secretary of the Navy James V. Forrestal, who was present and an observer at Iwo Jima, to express great admiration "for the guy who walks up beaches and take enemy positions with a rifle and grenades or his bare hands." ¹⁰⁵ Mr. Forrestal gave an exaggerated description, of course, of how Marine infantry overcame General Kuribayashi's island fortress, but the Secretary of the Navy was not far off the mark.

Okinawa was the ultimate amphibious assault landing in the Pacific War, and the ultimate weapon here was the infantryman and his supporting arms. The most complete employment of tankinfantry tactics perhaps best characterizes the nature of the fighting on Okinawa. In the rapid drive north which led to the decisive and successful battle for Motobu Peninsula, 6th Division Marines rode the tanks which later provided fire support in the heavy fighting to rid northern Okinawa of the Japanese. But it was in the southern portion of the island, both on level ground and in cave-studded draws that the development of the tank-infantry team reached a climax.

In both the 1st and 6th Marine Divisions, tanks functioned as a major direct-fire, close-support weapon. At all times, IIIAC tanks operated within the limit of observation and control of the infantry. Generally depending upon the tactical situation, tank-infantry teams were employed in one of two ways on

Okinawa. In the first instance, following the neutralization of an objective by supporting fires, the ground troops—preceded by Shermans—advanced to secure the area. This type of attack proved successful only against ground lightly defended by the enemy. In cases where there were heavy and well dug-in Japanese positions, the pre-attack preparation had a temporary effect only, and when American forces were on or near the objective, the enemy would level furious fire on the attackers, pinning them down and prohibiting their movement forwards or backwards.

A second method was widely employed in southern Okinawa. Prior to a general tank-infantry advance. Shermans—protected by fire teams delivered close-range direct fire on caves, bunkers, and tomb emplacements in the path of the assault. Tanks and armored flamethrowers ranged ahead of the front lines to distances up to 800 yards, systematically destroying enemy positions on forward and reverse slopes by putting point-blank 75mm fire and flame right into cave mouths and embrasures. In the fighting for Sugar Loaf, tanks were emplaced in hull defilade firing positions at the front to deliver flat trajectory fire into enemy lines opposite. Of proven worth in the tank-infantry attacks were the M-7s with their 105mm guns. These vehicles served admirably as siege guns and were the most powerful organic weapon in the infantry regiment. Like the tanks, the M-7s could and did roll right up to the face of Japanese emplacements to deliver their fire.

Peculiar to the terrain of Okinawa is a series of sharp, rocky coral ridges

 $^{^{105}\,\}mathrm{Quoted}$ in $New~York~Times,~26\mathrm{Feb}45,$ p. 1, column 6.

which the enemy defended with skill and ferocity against all attackers. These ridges form the precipitous walls of valleys, upon the floors of which were emplaced mutually supported weapons, concealed in caves, and sited for murderous crossfire. The entrances to the valleys were very often mined to discourage tank operations. Usually, the cave positions enfiladed any advance in the open space leading to the valleys. In most cases, the caves were so high on the cliff faces that the infantry was unable to close to assault them.

As demonstrated by the fighting for the Awacha Pocket, and later at both Dakeshi and Wana Ridges, the maneuver of Marine forces was restricted by the funnelling influence of the ever-narrowing cliffs. This, in effect, forced the infantry to mount what generally became a frontal attack, "a slugging match with but temporary and limited opportunity to maneuver." ¹⁰⁶

Born of the necessity for reducing Japanese emplacements in the areas just named, the Marines devised a suitable tactic employing all arms organic and available to the infantry. According to this solution, it was important for attack elements first to take the high ground, from where they could support a methodical cleaning out of the draws and valleys below by tank-infantryflamethrower-demolitions teams. Once a ridge position had been secured, combat engineers cleared mines from the entrances of the valleys. From the ridgetops, all supporting arms were called upon to place as much fire as possible on the valley walls. Closely following this fire, the tank-infantry teams started into the pocket, working both sides of the valley simultaneously to prevent the numerous enemy positions from supporting each other. "Each cave position is attacked by fire until neutralized, then burned out with flamethrowers, and eventually sealed by demolitions." 107

It may be clearly seen from this brief exposition on the evolution of Marine infantry tactics in the war that the way of the Marine infantryman in no way became safer, although his path was made easier as new methods and deadlier weapons became his. This in no way mitigates the fact that under any condition infantry combat simply is a dirty and hard business, where training, discipline, and courage earn dividends.

SPIRITUAL AND MEDICAL SERVICES

The most important thing that can be said about chaplains, doctors, and corpsmen in any war is that they were "there," and that they were there with the troops when they were needed. The services performed by these naval personnel in Marine Corps uniforms have been praised by generals and privates alike. The members of the Navy Corps of Chaplains and Medical and Dental Corps ministered to the spiritual and physical needs of all ranks and religions under all conditions. Although unarmed, they were subjected to the same rigors and discomforts in combat as Marine assault troops.

¹⁰⁶ MajGen Pedro A. del Valle, "Cave Warfare," *Marine Corps Gazette*, v. 29, no. 7 (Jul45), p. 58.

¹⁰⁷ Ibid., p. 59.

Early in World War II, the Navy Chaplains Division established the policy of assigning a Protestant and a Catholic chaplain to each Marine regiment, and six other chaplains to serve the other units in the division. This complement of chaplains in each division came to a total of 16 with the addition of a Division Chaplain and his assistant, a Jewish chaplain who ministered to the Marines of his faith throughout the division.¹⁰⁸

Like the Marines to whom they had been assigned, Navy chaplains often landed with the assault waves. In the midst of the fighting, they would go from man to man, giving aid and comfort as best they could, and assisting the doctors and corpsmen in treating the wounded. It made no difference what faith a chaplain represented, for he had learned a cardinal rule when first entering the Chaplain's School: Compromise."109 "Cooperation with Therefore, it was not unusual for a Protestant chaplain to counsel or comfort a serviceman of another religion, or for a fellow chaplain of another persuasion to do the same for a Protestant, a Catholic, or a Jew. As soon as the combat situation permitted, chaplains held divine services, very often within the range of enemy guns. Several times during the war, a major religious holiday occurred after a combat operation had begun. Such was the case at Peleliu, where the Jewish New Year. Rosh Hashonah, fell when the fighting was heaviest. But by Yom Kippur, the Day of Atonement, which is the holiest of all Jewish religious observances, conditions were fairly secure at the beach area. Of this holiday on Peleliu, Rabbi Edgar E. Siskin, the Jewish chaplain of the 1st Marine Division, wrote afterwards:

We held services in the morning in the Division CP area. Word had got around somehow and the boys drifted in from all parts of the island. Some had come from lines where fighting was still going on. They straggled in—bearded, dirty, carrying their weapons. The altar rigged by Chaplain Murphy, Division Chaplain, was improvised out of ammunition boxes, and was covered over by a length of captured Japanese silk. Over this we draped our Ten Commandments Banner. The symbolism of this act was not lost to our small congregation.

And there we were—72 men—praying, chanting the old Yom Kippur mode, summoned by a call heard above the tumult of battle. There we were not 200 yards from a ridge still held by the Japs, within range of sniper and mortar fire. And throughout the service the artillery kept up a shattering fire overhead. . . . This Yom Kippur no service anywhere, I dare say, surpassed in the significance ours, for all its makeshift appointments and bedraggled worshippers. 110

It was commonplace in the experience of all chaplains who served with Marines to have held religious services in a combat area while the guns were still firing. Innumerable Catholic masses and Protestant observances were held on the hood of a jeep, which served as an altar, and many confessions could not be heard over the sound of firing,

The History of the Chaplain Corps, United States Navy, 1939-1949, v. 2 (Washington: BuPers, ND, 1950), p. 110.

¹⁰⁹ Ibid., p. 214.

¹¹⁰ Lt Edgar E. Siskin (ChC), USN, "Yom Kippur on Peleliu," *Hebrew Union College Bulletin*, Apr45, pp. 7-8.

although they were being whispered directly into the ears of confessors.

Naval Medical Corps personnel played no less an important role in their support of Marine Corps assault units than the chaplains. Unless one has been in combat and has heard the anguished cry of "Corpsman!" above the din of battle, much of what Navy doctors and hospital corpsmen do in combat is diminished greatly in telling. And unless one has himself been wounded in combat, treated where he has fallen, and evacuated under fire, it is even more difficult to convey the feeling of blessed relief experienced by a casualty who knows the tender care and expert treatment he is soon to receive. It was important for combat troops to know that, if they were unfortunate enough to become wounded in action, they would not have to wait long before they received medical assistance.

With but few variations, the operations of medical units in amphibious assault landings generally remained the same throughout the war. At the time that a division operation plan was prepared, the medical annex to the administrative plan was written and published. In this document were the basic instructions for the employment of medical units in the impending assault. In the ship-to-shore movement, medical personnel landed in approximately the same wave as the headquarters of the unit to which they were attached. Company corpsmen sometimes were assigned to individual rifle platoons. Medical officers were never assigned below the battalion level and remained at their respective aid stations during combat. Shore party medical personnel and the

collecting station group landed as soon as possible after the shore party command group. Whenever the tactical situation permitted, the hospital section, medical battalion, and malaria control unit were sent ashore. The normal chain of evacuation of a casualty was through the battalion aid station via the regimental aid station to the beach, and from here to an attack transport, a hospital ship, or the division or corps hospital. "The first link in the elaborate chain of care established by the Medical Department" was formed by the infantry company aid men who landed with and closely followed the assault wave. 111 The respectful disposition of the remains of both friendly and enemy dead was an important element in this chain of care.

Battalion aid stations were set up behind the units they supported at a distance in relation to the size of the beachhead and the depth to which it had been extended. Here, they could give more complete treatment than that available in the midst of the fighting. These aid stations moved forward progressively in pace with the rate of the advance.

The advance element of the medical company, the collecting party, landed soon after the aid station was set up and in operation. With its ambulance jeeps, the collecting parties went forward to the company aid areas to evacuate the wounded to either the battalion aid stations or the beach, where landing craft carried the casualties to transports and

¹¹¹ Capts Bennett F. Avery, Louis H. Roddis, and Joseph L. Schwartz (MC), USN, eds., The History of the Medical Department of the United States Navy in World War II, v. 1 (Washington: BuMed, ND, 1953), p. 67.

A FINAL ACCOUNTING 729

hospital ships offshore. As soon as the airfield on an objective had been seized and put into operation, transport planes flew in to evacuate casualties to hospitals in the rear areas or to the United States. On Okinawa, the artillery spotting planes were pressed into service to fly Marine casualties to field hospitals north of the fighting.

The use of LSTs for casualty handling and evacuation was developed early in the South Pacific campaigns. Designated LST(H)s and staffed with surgical teams from rear echelons for each operation, these vessels became an important link in the chain of evacuation. In the Central Pacific fighting and until the Iwo Jima and Okinawa operations, there was a shortage of LSTs for this purpose, but their availability at these later landings proved ideal for giving early care when further evacuation was impossible.

The heroism of medical personnel under fire in combat has been well chronicled in almost every action report submitted during the Pacific fighting. During the early phases of the Saipan assault, for instance, the beach was shelled continuously and had become a scene best described as one of extreme confusion. Into this inferno landed the medical section of the beach parties. "Working for as long as 48 hours at a time without rest . . . , they gave emergency medical treatment and set up casualty evacuation stations in the sand. ... From these stations, the company aid men went out to administer first aid exposing themselves to enemy fire in order to reach the wounded." 112

These gallant efforts resulted in a high casualty rate amongst hospital corpsmen. Iwo Jima, like other Marine assault operations, was no less costly in the loss of medical personnel. In the 4th Division alone, the casualty rate among corpsmen was 38 percent.¹¹³

On all combat operations, the work of dental officers and technicians was invaluable. In addition to carrying out their regular duties, dental officers also assisted in the sick bays and operating rooms. They often relieved the medical officers of routine functions, anesthesia, and aided in identifying the dead. Dental surgeons were also trained "to work as a team with otorhinolaryngologists in treating gunshot wounds of the jaws and face." 114

Proof of the devotion to duty and professionalism of Navy Medical Corps personnel is exhibited by the numerous lives they saved, the high proportion of casualties they sustained, and the number of decorations they were awarded. All seven Medals of Honor given to members of the Medical Corps went to company aid men serving with the FMF. In addition, 69 Navy Crosses and 486 Silver Stars, plus numerous lesser combat decorations, were awarded the doctors, dentists, hospital corpsmen, and dental technicians. 115

TAPS

In the final analysis, battles are not won by machines, but by men filled with the zest of life and imbued with a sense of discipline and a willingness to sacri-

¹¹² Ibid., p. 83.

¹¹³ *Ibid.*, p. 95.

¹¹⁴ Ibid., p. 161.

¹¹⁵ *Ibid.*, v. 2, pp. 88–111.

fice self for others. The Marine Corps campaigns of the Pacific War came to symbolize the courage and offensive spirit that brought victory to this nation in World War II. In these battles, 80 Marines won the Medal of Honor "For conspicuous gallantry and intrepidity" at the risk of their lives "above and beyond the call of duty"; 48 of these men were given posthumous awards. A total of 957 Navy Crosses were presented other Marines for heroism in the same actions. That these decorations and American victory were not won easily is evident by the following World War II Marine casualty statistics:

Killed in action	15,161
Died of wounds	3,259
Captured and died	268
Missing, presumed dead	795
	195
Prisoner of war,	
presumed dead	250

Non-battle casualties in a	
combat zone	4,778
Wounded in action	67,207
	
Total	$91,718^{116}$

The Tomb of the Unknowns at Arlington Cemetery exemplifies the sacrifice of every American who gave his life in battle for his country. Perhaps no words that have been said here in eulogy to our fallen heroes are as meaningful to the living as those lines written many years ago by the English author John Donne in "For Whom the Bell Tolls":

Any man's death diminishes me, because I am involved in mankind

¹¹⁶ These figures were collated by the Reports and Statistical Unit, Personnel Services Br, Data Systems Div (APB/5), HQMC, n.d.

Marine POWs¹

CAPTURE

All but four of the 2,274 Marines who became prisoners of war in World War II were taken by the Japanese. The known exceptions were Marines assigned to the Office of Strategic Services, better known as the OSS, who were captured in 1944 by German forces while engaged in covert activities in company with the French underground. Of the remainder of the Marines who were captured, 268 died en route to or in prison camp, and 250 men, who were known to have been captured but are

otherwise unaccounted for, are presumed to have died. A total of 1,756 captured Marines returned to the jurisdiction of the United States; a very small number of these were escapees, and the rest were liberated at the end of the war.² The majority of the Marine POWs had been captured early in the war. The rest, mostly aviation personnel, fell captive to the Japanese after the beginning of Marine air operations in the Allied South Pacific drive.

On 8 December 1941 (Manila Time), Japanese forces took their first Marine prisoners of war—the officers and men of the American Embassy Guard, Peiping, and of the Marine Legation Guard, Tientsin. A detail of 22 men from the Tientsin detachment was captured while stockpiling supplies at the Chingwangtao docks in anticipation of an immediate evacuation. The North China Marines were scheduled to depart Chingwangtao on 10 December 1941 in the President Harrison, which had evacuated the 4th Marines from Shanghai during the last week of November.

At approximately 0800 on the 8th, however, about 1,000 Japanese troops surrounded the Tientsin barracks, while three enemy planes circled overhead. The Marine gate sentry phoned his commanding officer, Major Luther A. Brown, and stated that a Japanese officer wanted

¹ Unless otherwise noted, the material in this appendix is derived from: 4th Mar Unit Hist, Philippine AreaOp, and POW, WWII Files, all in HistBr. HQMC: Col Gregory Boyington, USMC (Ret), Baa Baa Black Sheep (New York: G. P. Putnam's Sons, 1958), hereafter Boyington, Black Sheep; Martin Boyle, Yanks Don't Cry (New York: Bernard Geis and Associates, 1963) hereafter Boyle, Yanks Don't Cru, excerpts reprinted with the permission of Bernard Geis Associates from Yanks Don't Cry by Martin Boyle. @1963 by Martin Boyle: Kenneth W. Condit and Edwin T. Turnbladh, Hold High the Torch: A History of the 4th Marines (Washington: HistBr, G-3 Div, HQMC, 1960), hereafter Condit and Turnbladh, Hold High the Torch; James P. S. Devereux, The Story of Wake Island (Philadelphia: J. B. Lippincott Company, 1947), here-Devereux, Wake Island; Col Jack Hawkins, Never Say Die (Philadelphia: Dorrance & Company, Inc., 1961), hereafter Hawkins, Never Say Die; Hough, Ludwig, and Shaw, Pearl Harbor to Guadalcanal; Lodge, The Recapture of Guam; Shaw, Nalty, and Turnbladh, Central Pacific Drive.

² Casualty figures provided by Reports and Statistical Unit, Personnel Services Branch, Data Systems Division (APB/5) HQMC, n.d.

to speak to him.³ The officer, a Major Omura who was well known to Brown, brought a written proposal that all officers and men be assembled in one place in the barracks compound, and all of their weapons and equipment in another, while the Japanese took over. The alternative to surrender was "that the Japanese would enforce their proposal with the troops at hand." ⁴

Brown told the major that he would sign the proposal only if the Japanese accorded his men the privileges due them under the Boxer Protocol to which Japan and the United States had been signatories. Following a telephone conversation with the local Japanese commander. Lieutenant General Tominaga, with whom Brown had been friendly in prewar days, Major Omura stated that Tominaga agreed to the stipulation and that Japan would honor it if valid. Brown believed that this stipulation should have guaranteed the repatriation of his men.5

General Tominaga arranged for Brown to telephone Colonel William W. Ashurst, senior Marine officer in North China and commander of the American Embassy Guard in Peiping. Ashurst told Brown that he was accepting a similar Japanese proposal and advised the Tientsin Marine commander to do the same. The embassy and legation guards

thought that if they offered no resistance, they would be considered part of the diplomatic entourage and therefore would be repatriated. Unfortunately, the basis for this belief was nonexistent. Because their initial treatment was relatively mild, and because they received repeated informal Japanese assurances that they would be repatriated, the Marines made no attempt to escape.

Following the establishment of communications with the Japanese Government through Swiss diplomatic channels for the purpose of setting up the exchange of Japanese and American consular officials, the United States attempted to get Japan to recognize the diplomatic status of the North China Marines. In a telegram on 26 December 1941, the Swiss Government was requested to inform Japan that "The United States Government considers that its official personnel subject to this exchange includes . . . the marine guards remaining in China and there under the protection of international agreement. . . . " 8

In reply, Japan stated that "it is unable to agree to include United States Marine Guards remaining in China as they constitute a military unit." The United States was busy at this time setting up the exchange program overall,

³ Col Luther A. Brown ltr to Hd, HistBr, G-3 Div, HQMC, dtd 5Oct66, hereafter Brown ltr.

⁴ Col Luther A. Brown interview with HistBr, G-3 Div, HQMC, dtd 29May58, hereafter Brown interview.

⁵ Brown ltr.

⁶ Ibid.

⁷ MIS, G-2, WD, Escape Rpt Nos. 665, Capt Richard M. Huizenga, and 666, Capt James D. McBrayer, Jr., both dtd 12Jul45 (NARS, FRC, Alexandria, Va.), hereafter *Escape Rpt*, with number and name of individual concerned.

⁸ U. S. Department of State, Foreign Relations of the United States, Diplomatic Papers, 1942, v. 1 (Washington: GPO, 1960), p. 382, hereafter U. S. Diplomatic Papers, 1942.

⁹ Ibid., p. 389.

MARINE POWS 733

and informed the Imperial Government through Swiss channels that it would revert to this point at a later date. Japan inferred from this statement that "the United States Government do not insist in inclusion of the Marine Guards in the present exchange." 10 This inference was incorrect because on 13 March, when it provided a list of the Americans to be repatriated, the Department of State referred to what it had said previously regarding the return of the Marine guards and stated that it expected the Japanese Government "to take cognizance of their true status as diplomatic guards." 11

Neither Major Brown nor Colonel Ashurst, who had surrendered the Peiping guard at 1100 on 8 December, knew of this diplomatic interchange. On 3 January 1942, the Peiping Marines were brought to Tientsin and quartered with Brown's troops. At Major Brown's intercession, Major Edwin P. McCaulley, who had retired and was living in Peiping but was recalled to active duty as the Quartermaster for the Peiping Guard, was relocated by the Japanese to a Tientsin hotel, and later returned to the United States on the first exchange ship.¹²

On the 27th, the entire group of Marines was moved, together with all personal effects, by train to Shanghai, where a Japanese officer told them in English as they entered the prison camp, that "they were not prisoners of war although they would be treated as such and that North China Marines would

be repatriated." 13 Until the exchange ships left without the Marines, the men believed that they would be repatriated. Brown said after the war that they were convinced that they were at least slated to be returned to the United States, but that the excuse the Japanese gave for failing to send them back was that there was not enough room for them on board the exchange ships.14 This may have been a valid excuse, for many grave problems concerning shipboard accommodations arose which threatened the whole repatriation process.15

On 2 February 1942, the North China Marines arrived at Woosung prison camp, at the mouth of the Whangpoo River near Shanghai, where they joined the Marine survivors of Wake Island who had arrived on 24 January. Also at Woosung were a handful of Marines, who, unlike the others, received diplomatic immunity and were to be repatriated later in 1942. These men were Quartermaster Clerk Paul G. Chandler, First Sergeant Nathan A. Smith, Supply Sergeant Henry Kijak, and Staff Sergeant Loren O. Schneider, all members of the 4th Marines who had been left at Shanghai to settle government accounts after their regiment had sailed for the Philippines. 16 For some unknown reason, unless they had been gulled into

¹⁰ Ibid., p. 402.

¹¹ Ibid., p. 404.

¹² Brown ltr.

¹³ Brown interview.

¹⁴ Ibid.

¹⁵ U. S. Diplomatic Papers, 1942, pp. 427ff.

¹⁶ LtCol William T. Clement (Fleet Marine Officer, U. S. Asiatic Fleet) ltr to CMC, dtd 6Apr42, Subj: Dispositions and employment of U. S. Marines on the Asiatic Station during the initial stages of the War (MiscRpts File, Philippine Area Ops Files, HistBr, HQMC).

believing so, the Japanese thought that these last four were part of the U.S. consular staff at Shanghai and therefore entitled to diplomatic immunity.

Chandler and the other three Marines became prisoners on 8 December, and were transferred several times to other prisons in the Shanghai area before they, too, arrived at Woosung. This was a former Japanese Army camp, approximately 20 acres overall, and completely enclosed with two electrified fences. The buildings were all frame structure and unheated. Most of the prisoners were not dressed warmly enough to withstand the biting Chinese winter, and all were insufficiently fed.¹⁷

The second group of Marines to become captives of the Japanese were the 153 members of Lieutenant Colonel William K. MacNulty's Marine Barracks,

Sumay, Guam, including the 28 Marines assigned to the Insular Patrol (Police). Saipan-based Japanese bombers hit the island of Guam on 8 December (Manila Time) and again on the 9th. The Guam Marines took up positions in the butts of the rifle range on Orote Peninsula and, after making all possible preparations for a stiff defense, awaited the anticipated Japanese assault.

It was not long in coming, for early on the 10th, two separate enemy forces landed, one above Agana, and the main group below Agat. Aware of the overwhelming superiority of the enemy and in order to safeguard the lives of Guamanian citizens, Captain George J. McMillin, USN, Governor of Guam, surrendered the island to the Japanese shortly after 0600. Scattered fighting continued throughout the day as the enemy spread out over the island and met isolated pockets of opposition. Nonetheless, the defenders could offer only token resistance to the well-armed Japanese, who quickly had control of the entire island.

On 10 January 1942, the American members of the Guam garrison were evacuated to prison camps in Japan. After a five-day sea voyage, the prisoners arrived at the island of Shikoku and were imprisoned at Zentsuji, 18 where they remained until they were transferred in June 1942 to Osaka on


¹⁷ Capt Paul G. Chandler interview in Columbus, Ohio, Citizen, 16Sep42. A thorough check of known available sources does not indicate that any other Marine besides McCaulley and the quartet from the 4th Marines was repatriated. This group was taken from Woosung on 9 June; and together with other diplomatic personnel being exchanged they boarded either the Japanese Asama Maru or the Italian Conte Verde, which departed Japan on 25 June 1942. On 22 July, these liners arrived at the Portuguese Southeast African port of Lourenco Marques. Here, the Swedish liner S. S. Gripsholm had arrived a short time before with Japanese officials to be returned to their country. On 24 July, with the repatriates on board, the Gripsholm steamed for the United States and arrived there on 25 August after having stopped at Rio de Janeiro to drop off South American diplomats and their families. Because discussions for a second exchange of this type were then underway, the returnees were requested to keep their statements to the press regarding their conditions of imprisonment while in Japan to a minimum.

¹⁸ Of interest is the fact that Zentsuji Prison Camp was built to house German prisoners of the Japanese in World War I. Upon the release of the Germans, the camp was inactivated until it was reopened to hold Guam Marines in 1942. CWO Earl B. Ercanbrack ltr to Hd, HistBr, G-3 Div, HQMC, dtd 21Oct66, hereafter Ercanbrack ltr 1966.

MARINE POWS 735



NORTH CHINA MARINES, en route to prison camp in Shanghai, are paraded through the streets of Nanking by their captors on 10 January 1942. (Photograph courtesy of Colonel Luther A. Brown)



POW QUARTERS at Fengt'ai, where the Woosung prisoners were held for a short time before being transferred to camps in Japan. (Photograph courtesy of Colonel Luther A. Brown)

Honshu. First Sergeant Earl B. Ercanbrack, as senior Marine noncommissioned officer of the Guam men, became camp leader at Osaka from the date of their capture until October, when Japanese Army authorities turned the POWs over to the tender mercies of civilian guards and work supervisors. Until that time, the Marines were treated fairly. Although the Marines were assigned to heavy manual labor both at Osaka and Zentsuji, none of the men felt that the "work was unfair or the treatment other than just and honorable." 19 This situation changed after the middle of October when the POWs were treated "as criminals, subjected to ridicule and humiliation, and . . . suffered cruel and unjust

19 Marine Gunner Earl B. Ercanbrack ltr to International Red Cross Representatives, dtd 30Aug45, Subj: Report of Treatment while held as Prisoners of War, hereafter Ercanbrack ltr I. To explain the discrepancy between Ercanbrack's rank noted in the text and that given in this citation, he stated in a report to the Commandant that he assumed the warrant rank of Marine Gunner in February 1945. He took this action because "Realizing the responsibility resting on me [as Camp Leader] should I act in taking over the camp . . . and further realizing that the situation of the war was developing where American invasion seemed possible and imminent," he believed that this rank would give him the fuller authority of a commanding officer. 1stSgt Earl B. Ercanbrack ltr to CMC, dtd 12Nov45, Subj: General Report of Commanding Officer, Independent Detachment of American Forces Held as Prisoners of War, Osaka Prisoner of War Camp, Hirohata Sub-Camp, for the period 6Oct43-2Sep45, hereafter Ercanbrack ltr II.

Ercanbrack vacated the warrant rank when he was liberated but upon his return to the United States, he was officially promoted to the rank of Warrant Officer, with the appointment backdated to 31 January 1943. punishment without opportunity to offer protest or seek justice." ²⁰

Some of the Guam prisoners believed that it was not entirely proper to work so hard for the enemy, and a number of the POWs at Osaka "formed a somewhat informal, loose group or faction who felt that it was our duty to slow down the National (Jap) War Effort. We never seemed to properly understand the Jap guards, we stumbled, spilled bags, caused minor damage and bettered our own morale but did little real damage to their war effort." 21 In October 1942, 80 men of the Osaka camp were called out of formation, advised that they had been observed by prison authorities, who had decided that the Americans were non-cooperative and therefore to be transferred to a more severe camp. "So this group, USMC and half USN (known thereafter as the 'Eighty Eight Balls') were sent to Hirohata to work as stevedores shoveling coal and iron ore at Seitetsu Steel Mills." 22

Perhaps some insight into the reasons underlying Japanese treatment of prisoners may be found in the following statement made by a senior enemy officer to Ercanbrack's group on the day that it was transferred to Hirohata camp, west of Osaka. The Japanese colonel told the Americans that:

We were cowards, else we would have killed ourselves as brave Japanese soldiers would have done, that he could not forget that our comrades in arms were killing Japanese brothers and husbands, that we

²⁰ Ercanbrack ltr I.

²¹ Ercanbrack ltr 1966.

²² Ibid.

MARINE POWS 737

chose the disgrace of a cowardly surrender and that we must suffer.²³

As Japanese war reverses mounted and Allied planes began bombing the Home Islands, the lot of the POWs grew worse.

After a heroic stand against tremendous odds, on 23 December the defenders of Wake Island surrendered to become the third group of Marines to be captured by the enemy. The Wake prisoners were comprised of the survivors of the 1st Defense Battalion detachment and VMF-211.²⁴ Also taken at the same time with these Marines and a few Army Air Corps and Navy personnel were some 1,100 civilian contract employees who were actively engaged in constructing new and extensive defenses on the island when war struck.

Immediately following the capitulation of the Wake Island garrison,²⁵ the men were subjected to numerous indignities regardless of rank. By sunset of 23 December, all of the Americans on the island had been rounded up. Commander Winfield S. Cunningham, the island commander, Major James P. S. Devereux, the senior Marine officer on

Wake, and eight others were confined in a one-room cottage. Most men of the Marine detachment had been taken at their defense positions, but not before they had dismantled and destroyed their personal weapons and had damaged beyond any further use their crew-served pieces. Those wounded prior to 23 December and those who had been hospitalized for other reasons had been placed in an underground ammunition magazine for protection from Japanese bombs.

Both the wounded and others captured after the enemy landings were held under guard at the VMF-211 aircraft parking area until dusk on 25 December, when they were marched around the island to the vacated civilian barracks. At this time, the wounded who were completely unable to walk were taken to the improvised hospital mentioned above. "During this period of approximately 54 hours, there was no medical attention of any kind, no form of protection from the sun by day and cold rain by night, no food, and almost no water." ²⁶

On 11 January 1942, the Americans were alerted that they would be evacuated to prison camps shortly. A group of regulations, violation of any one of which could result in the death penalty, was read to the prisoners. Amongst the heinous crimes for which they could be executed were such things as: "talking without permission and raising loud voices," "carrying unnecessary baggage in embarking," and "using more than two blankets." ²⁷

²³ Ibid.

²⁴ Actually, "VMF-211 was represented on Wake Island by only 12 aircraft, 13 pilots, and, if I remember correctly, 13 of its own enlisted men plus 27 Marines from the other squadrons of the parent Group, and 1 hospital corpsman; in short, 50% of its aircraft, approx. 40% of its pilots and about 10% of its own enlisted personnel. It was 'the squadron' only in the sense that its CO was present." BGen Paul A. Putnam ltr to Hd, HistBr, G-3 Div, HQMC, dtd 170ct66, hereafter Putnam ltr.

²⁵ For the events leading up to and including the surrender, see Devereux, Wake Island, and Hough, Ludwig, and Shaw, Pearl Harbor to Guadalcanal, pt III, "The Defense of Wake," pp. 95-149.

²⁶ Putnam ltr.

²⁷ Devereux, Wake Island, p. 211.

Early on the morning of 12 January, the prisoners were herded aboard the Nitta Maru, a relatively new Japanese passenger liner : enlisted Marines. sailors, and civilians were placed in the holds, while the officers and the senior civilian supervisor were locked in the mail room. Left on the island were approximately 300 civilian construction workers, who were to rebuild installations there, and another 100 or so civilians and servicemen who were too ill to be moved. Most of those who remained were later evacuated to prison camps in either China or Japan. Tragically, nearly 100 of the civilians were lined up on a beach on Wake the night of 7 October 1943 and executed by a machine gun firing squad. For this crime, Rear Admiral Shigematsu Sakaibara—the Japanese commander Wake—and a number of his officers were tried, found guilty, and hanged after the war's end.28

Dressed in whatever tattered tropical clothing they could find ²⁹ and carrying only the barest minimum of personal possessions allowed by their captors, the Americans spent 12 days on board the ship under very difficult conditions. They were systematically deprived of their valuables, fed only sporadically, not permitted to talk to one another, and given no room for exercise. On 18 January, the ship arrived at Yokohama, where the squadron commander of VMF-211, Major Paul A. Putnam, and a number of other

men were removed and taken to camps in Japan. Six days later, the Wake prisoners arrived at Shanghai. Here they were told that they would be paraded through the city and marched out to the Woosung camp. Somehow the parade did not materialize.30 Major Devereux particularly remembered the bitter cold the prisoners felt at Yokohama and Shanghai, for they were only partially clad in khaki uniforms and not acclimated to the change from the tropical weather of Wake.31 Once the Americans arrived at Woosung, the Japanese Navy relinquished its responsibility for the POWs to the Army. Most of the Wake prisoners remained at Woosung until they were transferred in December to Kiangwang, five miles away. In May 1945, they began a journey that was, for most of them, to end eventually in Japan.³²

²⁸ See pt III, chap 3, supra.

²⁹ "Most of the POWs had been stripped of all clothing during the capture." BGen John F. Kinney ltr to Hd, HistBr, G-3 Div, HQMC, dtd 20ct66.

³⁰ Escape Rpt No. 667, 1stLt John F. Kinney, dtd 12Jul45.

³¹ Because of the extreme cold and their lack of proper clothing, the Wake prisoners made a practice of wrapping blankets over their shoulders when they were marched into the camp compound for exercise. Ishihara, one of the civilian interpreter-guards soon put a stop to this. According to one of the former prisoners, the conversation went as follows: "Ishi: (Infuriated, waving his saber) 'Why you take blankets from bed, you stupid individualists?' (His supreme insult). Marine: 'We're cold!' Ishi: 'It's wintertime, you're supposed to be cold! No more blankets!'" SgtMaj Robert R. Winslow ltr to Hd, HistBr, G-3 Div, HQMC, dtd 19Oct66, hereafter Winslow ltr.

³² A number of the Wake Marines and civilians had been shipped to Japan previously. One detail was sent in the spring of 1943, and "If I remember correctly, my detail was shipped to Osaka in August 1943. We were placed in barracks located in the shipyard area and worked as stevedores and longshoremen until early spring of 1945." *Ibid.*

Chronologically, the next group of Marines captured belonged to the Marine detachment of the USS Houston. This heavy cruiser, together with the Australian light cruiser HMAS Perth and two other Allied naval vessels, had been ordered to block the Japanese invasion of Java and to destroy the enemy attack force headed for Banten Bay on the northwest corner of the Dutch colonial possession. Shortly after midnight of 28 February, Perth and Houston, outnumbered in a punishing engagement with Japanese warships guarding the landing force, were sunk within 40 minutes of each other. Of the more than 1,000 men on the Houston, only 368 survived; 24 of this number were Marines from the 74-man detachment.

Even before their capture, the lot of the survivors was not an easy one. Oilsoaked and half-drowned—many of them wounded—they remained in the water or on life rafts for eight hours or more. Some of the men were picked up by Japanese landing craft between dawn and 0800 on 1 March. They were taken to the beach on St. Nicholas Point, Banten Bay, where they were pressed into unloading enemy transports and hauling supplies.³³ Many of the

men had neither clothes nor shoes and were covered from head to toe with fuel oil from the ships that had been sunk. These men became badly sunburned, and to aggravate matters, they were given little or no medical attention or food and "no water . . . as the Japs didn't have any themselves. There were a few cases of beating to hurry up the work—this was the main Japanese landing and the invaders were obviously pressed for time." 34

The captives were fed rice and meat balls late that night and the following morning, when the officers were separated from the enlisted prisoners and trucked to the town of Serang. On 2

Other Powers, 1923-1937, v. IV (Washington, 1938), p. 5234, hereafter Geneva Convention with article number.

The Geneva Convention of 1929 was ratified by the United States on 16 January 1932, and by other countries before and after this date. Although not one of the states which had ratified this code before the war, Japan informed the Swiss Government in February 1942 that it "is strictly observing Red Cross Convention as a signatory state" and while it didn't consider itself bound by the Convention relative to the treatment of prisoners of war, it would apply "provisions of that Convention to American prisoners of war in its power." U. S. Diplomatic Papers, 1942, p. 382.

A review of the depositions taken for, the testimony given at, and findings of the court of numerous trials of the Far East War Crimes Tribunal indicate that Japanese officials in charge of prisoner of war activities observed neither the spirit nor the letter of any of the articles of this treaty.

34 1st Lt Edward M. Barrett POW Rpt, n.d. (POW WWII (USS Houston) File, HistBr, G-3 Div, HQMC). One of the four officers of the ship's Marine detachment, Lieutenant Barrett presumably made this report shortly after his liberation from prison camp on 7 September 1945.

³³ Article 31 of the Geneva "Convention of July 27, 1929 Relative to the Treatment of Prisoners of War" states in part: "Labor furnished by prisoners of war shall have no direct relations with war operations. It is especially prohibited to use prisoners for manufacturing and transporting arms or munitions of any kind, or for transporting material intended for combatant units." S. Doc. No. 134, 75th Cong., 3d sess, Treaties, Conventions, International Acts, Protocols, and Agreements Between the United States of America and

March, in a temperature of 100 degrees, the enlisted sailors and Marines, barefooted and lightly clad, were marched the nearly 30 miles to Serang over a concrete highway, pushing Japanese ammunition and supply carts all of the way.

Some Houston survivors were picked up by a Japanese transport ship, which took them on board, searched them, and then returned them to their life rafts. One of the Americans put on a life jacket, swam to shore, and spent three days in the coastal hills trying to join Allied forces on Java. Unfortunately for this Marine, natives found him and turned him over to Japanese troops. Another life raft, with four Marines and two sailors aboard, drifted for three days around the northwest coast of Java and through the Sunda Strait. On the afternoon of 3 March, it was beached at Laboehan (Labuan), and the six Americans took to the jungles. After two days of thrashing about, they met Javanese natives who promised to guide them to Dutch forces, but instead led them right to a Japanese machine gun position.35

It was believed that many of the men who survived the sinking of the *Houston* reached the beaches of Java, only to be killed outright by natives armed with knives. On the march from Serang to Batavia, the natives stoned the POWs and otherwise abused them with little or

no interference from the Japanese guards.³⁶

Before the end of the week following the loss of the *Houston* and *Perth*, all Allied survivors of the naval engagement had been captured and detained in Serang. Conditions here were very bad; dysentery and malaria broke out among the prisoners, who were afforded little medical relief. The captives went almost completely without food, and by the end of March, they began succumbing to beriberi and other diseases caused by malnutrition.

Between 12 and 15 April, the POWs were removed from Serang to Batavia, where they were interned in a former Dutch military cantonment known before the war as the Bicycle Camp, for some unknown reason. Under vastly improved conditions, the prisoners remained here until October, when after a transfer first to Shanghai, they were again transferred, this time to Burma where their real ordeal began.

When they were captured, members of the 4th Marines experienced somewhat different circumstances than had the Houston Marines. Following its withdrawal from Shanghai, the 4th Marines landed on 30 November 1 December 1941 at the U.S. Naval Station, Olongapo, on Subic Bay, Luzon, Philippine Islands. Immediately after the Japanese attack on the Philippines, the regiment was committed to action along with other forces which had been stationed in the islands. After an epic, four-month-long stubborn resistance, the American and Filipino defenders of Bataan were forced to surrender on

³⁵ PFC Bert E. Page, Jr., POW Rpt, dtd 24Aug45. Hereafter, all like reports by Marine survivors of the *Houston* will be cited *Houston* POW rpt and name of individual making statement.

³⁶ Houston POW rpt, Cpl Howard R. Charles.

MARINE POWS 741

9 April 1942, and the men on Corregidor, nearly a month later on 6 May.³⁷ Collectively, the number of Marines taken prisoner in the Philippines formed the largest Marine contingent the Corps lost at any one time.

Included in the ranks of the 4th Marines captured in the Philippines were men from Marine organizations which had been stationed in the islands when the 4th arrived from China. These units—Marine Barracks, Olongapo, and 1st Separate Marine Battalion, Cavite—were absorbed by the regiment in December 1941 and January 1942. As the fighting progressed, the 4th detached some of its units for commitment where fighting was heaviest and they were needed—and where they were finally captured.

At the end of the war, after Marine Corps authorities had checked all possible sources, official Marine records listed 105 Marines captured on Bataan and 1,283 on Corregidor. Of this number, 490 men never survived for a number of reasons. Some succumbed to wounds received during the fighting, others died because of malnutrition, beatings, and various diseases. Finally, a number of men were executed for illegal or real violations of Japanese prison regulations, some were killed when American aircraft bombed enemy ships transporting prisoners to Japan, and still others were outrageously murdered in a massacre at the Puerto Princesa prison camp.

One of the most difficult and trying periods experienced by American POWs is better known as the Bataan Death March, which followed the fall of that peninsula. Much has been written of the suffering, indignities, and atrocities which constituted the common fate of the Americans and Filipinos who surrendered to Lieutenant General Masaharu Homma's forces. Primarily because of his responsibility for the insensate and uncontrolled brutality of his soldiers during this infamous event, Homma was tried, found guilty, and executed after the end of the war. It would serve no purpose to recount, step by step, the bloody and tragic evacuation of the POWs from Bataan to Camp O'Donnell, a trek that was approximately 85 miles of hell.

Corregidor held out a month longer than Bataan-to 6 May 1942, when at 1200, the white flag of surrender was hoisted over this and the other fortified islands in Manila Bay. Despite these obvious signs of capitulation, the Japanese on Bataan continued to pour artillery fire on Corregidor and enemy aircraft flew sortie after sortie over the island, dropping bombs that day and night. Early the next morning it was quiet; the fighting had ended for the embattled inhabitants of Corregidor, but not the war—and the Japanese were to remind them constantly of this fact in both word and deed until the Americans were liberated over three years later.

Late on the afternoon of the 7th, the Japanese began collecting and concentrating their prisoners in a small beach area near a large galvanized iron build-

³⁷ See Condit and Turnbladh, Hold High the Torch, pp. 195-240; Hough, Ludwig, and Shaw, Pearl Harbor to Guadalcanal, pp. 155-202; and Hanson W. Baldwin, "The Fourth Marines at Corregidor," Marine Corps Gazette, vols. 30-31, nos. 11-12 and 1-2 (Nov-Dec46, Jan-Feb47.)

ing which had been the garage of an Army coast artillery unit. Enroute to this place of confinement, which eventually was to hold nearly 13,000 Americans Filipinos, the prisoners seached many times by Japanese soldiers who took "watches, fountain money, clothing, canteens, mess gear, etc., in fact anything we had that they wanted." 38 This unmitigated thievery, in which Japanese officers also took part. was a commonplace experience of nearly every American prisoner, no matter where or when he had been captured.

Initially, there was neither food nor water for the Corregidor prisoners except for the meager amount they may have been able to keep with them, and "for one well near a partially destroyed garage. The water was of doubtful quality and the amount of water in the well was very small." 39 The POWs' thirst was so great that they drained the radiators of wrecked automobiles, trucks, and tractors and drank the rusty fluid. A water pipeline was finally installed, "... one spigot of one-half inch pipe for the Americans and one spigot of the same size for the Filipinos," 40 who had been segregated from the others. It was frequently necessary for an individual to stand in line for 24 hours before he could fill his canteen, and often a guard would walk up and turn off the spigot,

apparently as a form of punishment. Particularly aggravating the suffering of the prisoners was the weather, for May is the hot season in Luzon.

This in itself created serious health problems, because many bodies on the island remained unburied until approximately 10 days after the surrender. A Navy chaplain, who remained on Corregidor for two months after the Japanese took over, told another prisoner that some bodies were not found and buried until the first or second week of June.

In addition to the hardships imposed upon the prisoners by the enemy and their difficulty in adjusting to their status as captives, all POWs-regardless of rank—were required to salute or bow to every Japanese soldier-from private to general—whose paths they crossed. Non-observance of this regulation resulted in a beating of various degrees of severity. As a matter of fact. prisoners could be and very often were beaten on the slightest pretext or for no reason at all. This was one aspect of the character and personality of the Japanese which American POWs were unable to fathom for the entire period of their captivity.41

Prisoners were fed sporadically during their first few days of captivity on Corregidor, and only those who were

³⁸ Capt Austin C. Shofner Rpt of Experiences and Observations, dtd 3Dec43, hereafter Shofner rpt.

³⁰ BGen Curtis T. Beecher ltr to Hd, HistBr, G-3 Div, HQMC, dtd 70ct66, hereafter *Beecher ltr*.

⁴⁰ Shofner rpt.

⁴¹ As noted later in this appendix, one reason for the beatings may have been the fact that such treatment was a common form of punishment in the Japanese Army. The language barrier that very often existed between captive and captor may be another possible reason for these beatings, because the guards may have felt that a stick was more effective in getting results than an unintelligible order.

lucky or energetic ate during this time.⁴² At the first Japanese ration issue, the food was distributed inequitably. After this, some form of discipline and order appeared in the ranks of the POWs, and the Americans took charge of the ration issue.

The Japanese numbered each prisoner and divided the entire group of POWs into divisions of 1,000. These divisions were then sub-divided into groups of 100. Rations were allotted according to the strength of each division, which issued the food to the 100-man groups. In some cases, group kitchens had already been established. In other instances, three or four cooking groups were formed which took the entire ration, cooked it, and then apportioned it to their members on an equitable basis. In this manner, every prisoner was fed and nourished on the same sort of starvation diet as his fellows.

Because the Japanese authorities were not unduly concerned with enforcing sanitary regulations and establishing some sort of discipline and order within the ranks of the POWs, the prisoners took it upon themselves to organize a military police company of approximately 100 men, nearly half of whom were Marines. Physical and moral persuasion were employed by the MPs since the company had no real authority to enforce its orders. In spite of the boiling sun, the swarms of flies, the

paucity of food and water, and the lack of even minimal sanitary facilities, conditions improved considerably once the full weight and effect of the MP company were asserted.

On the night of 22 May, a heavy, cold rain fell on Corregidor, worsening the miserable lot of the prisoners. At dawn the next day, they were told to pack their belongings and prepare to leave the island bastion. After considerable confusion and milling about, the POWs were marched to the docks, and loaded aboard several vessels in the bay, where they spent the night under absurdly crowded conditions. Early on the morning of 24 May, the men were herded into landing barges, put ashore at the southern end of Dewey Boulevard in Manila, and marched through the city to Bilibid Prison in the infamous Japanese "Victory Parade." The Japanese, in the words of one of the prisoners:

... compelled the Filipino civilians to attend the parade, many of whom cried while others tried to slip us food. The Filipinos . . . caught giving food to the Americans were brutally punished by the Japs. We had only one short water stop during the hike. Many people dropped out because of the terrific heat, heavy packs, almost no sleep for three days. . . . Everyone had to keep hiking until they passed out, then a truck picked up the unconscious and brought them in.⁴³

The prisoners were herded into old Bilibid Prison, where all remained until the morning of the 25th. Early that day, the first of several groups to be transferred was moved by train to prison camps located in the vicinity of Cabanatuan, approximately 75 miles north of

⁴² Prior to this ration issue, "the Japanese did permit some parties to go foraging for rations. I personally led one group to the Navy supply tunnel where we found various dry stores and brought them back to the beach. We also foraged for wood for fuel for cooking fires." Beecher ltr.

⁴³ Shofner rpt.

Manila. The rail trip was a trying ordeal for the already ill-treated prisoners. At some stops on this trip, "the Filipinos tried to give the prisoners food and candy and sometimes succeeded." 44 Groups of 100 were crowded into boxcars in which there was just enough room for each man to stand up during the six-hour trip. A total of 1,500 men in four groups left Bilibid and were sent to Cabanatuan Camp 3, a march of 20 kilometers from the town. The remainder of the Corregidor prisoners were sent to Camps 1 and 2, not too far from 3. Because of a severe water shortage at Camp 2, it was evacuated after the POWs had been there two days and the men were sent to one of the other two camps.

While at Bilibid Prison, all American officers in the grade of colonel and above were segregated from the rest of the prisoners for transfer to camps other than those set aside for lesser ranked POWs. 45 One of the officers transferred was Colonel Samuel Howard, the commander of the 4th Marines. His group was moved on 3 June to a prison camp outside of Tarlac, Luzon, where it remained until 12 August. Among these officers was Lieutenant General Jonathan M. Wainwright, the former commander of American forces in the Philippines and the senior American officer present in camp. On 12 August, the officers were entrained for Manila, and placed on board the Nagara Maru, which sailed the following day for Formosa, leaving behind American soldiers, sailors, Marines, and civilians, and Filipino servicemen. All were to endure months of hard labor, starvation, mistreatment, and numerous indignities at the hands of the Japanese before General MacArthur's forces liberated the Philippines.

Tragically, the last Marines captured in a group in the Pacific War were nine members of Lieutenant Colonel Evans F. Carlson's 2d Raider Battalion, which raided Makin Island in the Gilberts on 17–18 August 1942. Although this raid was successful within the limits imposed on the overall operation, serious consequences resulted from its aftermath.

Following their surprise landing, the Marine raiders had killed every enemy soldier on the island and destroyed many of the Japanese supply dumps and facilities there. When the battalion had completed its mission and attempted to return to the submarines which had carried it to Makin, the Marines found that the surf was heavier than had been expected and were unable to maneuver their rubber craft through the breakers to clear water. The submarines remained submerged through most of the 18th, but moved into the mouth of the island lagoon at approximately 1930 that evening. There they met and took aboard tattered raiders, who had managed to jury-rig their rubber boats to a native outrigger canoe, in which they were able to negotiate the tossing surf. Both submarines then immediately departed for Pearl Harbor.

Nobody knew it at the time, but nine Marines had been left behind. They were captured later by Japanese reinforcements which mounted out of a nearby

⁴⁴ Beecher ltr.

⁴⁵ The exceptions were "two Army colonels who arrived in Camp 3. They were later (in September, I believe) taken to join other colonels and general officers." *Ibid.*

island garrison on 18 and 20 August. Thirty-three Japanese flew in to the atoll on 20 August, and a larger group arrived at Makin on a ship the following day. These Japanese reported that they found 21 Marine bodies, 5 rubber boats, 15 machine guns, 3 rifles, 24 automatic rifles, 350 grenades, "and a few other things." 46

The captured Marines received satisfactory care at the hands of their captors on Makin, and humane treatment continued for nearly a month after they had been moved to Kwajalein. Early in Vice Admiral October. Koso Abe. Marshall Islands commander, was advised that he need not send these prisoners to Tokyo. A staff officer from a higher headquarters told Abe that a recently established policy permitted the admiral to dispose of these men on Kwajalein as he saw fit. Abe then ordered the Marines beheaded. A native witnessed the executions, and based on his and other testimony in war crimes trials after the war, Abe was convicted of atrocities and hanged at Guam. Captain Yoshio Obara, Kwajalein commander who had been ordered to arrange the executions, was sentenced to 10 years imprisonment, and Lieutenant Hisakichi Naiki, also involved in the affair, was sentenced to 5 years in prison.47

After the capture of the men left on Makin, the only Marines to fall into

Japanese hands were individual pilots and aircraft crewmen whose planes were shot down over or near enemy territory. The story of Major Gregory Boyington, VMF-214 commander and recipient of the Medal of Honor, who was shot down over Rabaul on 3 January 1944, in general reflects the experiences of other Marine aviators who were downed and survived, only to become prisoners.

After Boyington's plane was hit and set afire, he parachuted and landed in the water. He spent eight hours in his life raft before being picked up and taken to Rabaul by a Japanese submarine. In the middle of February 1944, Boyington and five other POWs were flown from Rabaul to an airport on the outskirts of Yokohama by way of Truk, Saipan, and Iwo Jima. Upon setting down on Japanese soil, the six prisoners were walked from the airport to a point outside of Yokohama and trucked a distance to a streetcar terminal. Here they boarded a trolley which took them to a Japanese Navy-run POW camp at Ofuna, the prewar Hollywood of Japan.

Processed through or at Ofuna were captured Allied submariners, pilots, and technicians whom the enemy believed could provide special information of value. Holding Boyington and some others as captives rather than POWs, the Japanese never reported their whereabouts or existence to the International Red Cross and these men were therefore listed as missing or killed in action. Boyington remained at Camp Ofuna until the last months of the war, when he was transferred to Camp Omori near Tokyo, and there he was liberated.

With the exception of those aviators who were downed near Chichi Jima in

[&]quot;WDC Japanese Docs Nos. 161,013, 161,110, and NA12053, "Records of Various Base Forces" and "Base Force Guard Units and Defense Unit Records," 17-22Aug42 (OAB, NHD).

⁴⁷ ComMarianas, "Recordings of Proceedings of a Military Commission, 1946," Files 149234–150837 (JAG, ND).

the Bonin Islands and executed there, most pilots and crewmen underwent to a greater or lesser degree the same incessant round of beatings and interrogations as had Major Boyington. The severity of their initial period of captivity depended on where they had been captured and who their captors were as well as how long it took before they were transported to POW camps in Japan.

OSS MARINES

The circumstances of the capture and subsequent imprisonment of the four Marines captured by the Germans in Europe were considerably different than the experiences of the men taken in the Pacific. Interestingly enough, the Marines in Europe were captured within a few days of each other, although they were on different missions. Major Peter J. Ortiz, and Sergeants John P. Bodnar and Jack R. Risler went into captivity on 16 August 1944, and Second Lieutenant Walter W. Taylor on the 21st.

Ortiz was a veteran OSS-man who, before entering the Marine Corps in 1941, had served with the French Foreign Legion and risen through the ranks of that organization. He was an officer at the time of the fall of France when captured by the Germans for the first time. He escaped from a POW camp in Austria and made his way to the United States by way of Lisbon, Portugal. He returned to France as a member of a three-man interallied mission called UNION, which was dropped in southeast France on the night of 6-7 January 1944 to impress maquis 48 leaders in

the Rhone Valley and Savoy regions that "'organization for guerilla activity especially on or after D-Day is now their most important duty.' "49 Although the agents on this mission were dropped in plain clothes, they took their uniforms with them, and the leader of the group claimed that they were "the first allied liaison officers to appear in uniform in France since 1940." 50 "Ortiz, who knew not fear, did not hesitate to wear his US Marine captain's uniform in town and country alike; this cheered the French but alerted the Germans, and the mission was constantly on the move." 51 Their task completed, the UNION group was withdrawn from France and returned to England in late May 1944.

The Marine officer returned to the Haute Savoie region of France again on 1 August 1944 with a mission entitled

⁴⁸ A maquis was a French resistance or guerrilla unit. There were a number of these throughout France during the latter period of the German occupation, and Americans were attached to some of them as advisors and instructors.

⁴⁰ Undated ordre de mission [operation order] in an SOE file, cited in M.R.D. Foot, SOE in France: An Account of the British Special Operations Executive in France 1940–1944 (London: Her Majesty's Stationery Office, 1966), p. 367, hereafter Foot, SOE in France. The SOE was, loosely speaking and for want of a better definition, analogous to the American OSS. When the OSS was formed, its personnel were introduced into many sections of the SOE and received their initial training under the British.

 $^{^{50}}$ SOE, $History,\ v.\ XXIVA,\ 1944,\ p.\ 8,\ cited$ in Ibid.

⁵¹ Ibid. While in France, Ortiz had been promoted to major, a rank which he assumed upon his return to England in May.

UNION II. This was an all-American group of seven men headed by an OSS Army major and containing Ortiz, Sergeants Bodnar and Risler, a third Marine sergeant, Frederick J. Brunner, and several other men. Dropped with these agents were numerous containers of supplies for the *maquis* in the region. The quickening pace of French guerrilla activities here as well as elsewhere in France made these units the objects of German search parties, and particularly in this area for it was still under the control of strong enemy forces. For the Haute Savoie, Allied liberation was still in the future.

On 16 August, Ortiz and his group were surrounded by a *Gestapo* party in the vicinity of Centron, a small village in the Haute Savoie region just south of Lake Geneva, the local headquarters of the OSS team. Ortiz surrendered because he believed that if he and his men shot their way out of the entrapment, local villagers would undoubtedly suffer reprisals for German deaths which a fire fight surely would have produced.⁵²

Brunner, however, managed to escape the trap, swam a swiftly flowing river to the other side of the village, and traveled across 15 miles of enemy-held territory to reach the relative safety of another resistance group.⁵³

Upon their capture, Ortiz and the others passed through a series of German POW camps before they finally arrived at Marlag-Milag Nord. This was a group of POW camps for Allied naval and merchant marine personnel in Westertimke (Tarmstadt Oest), which was located in a flat, sandy plain between the Weser and Elbe Rivers, 16 miles northeast of Bremen.

Lieutenant Taylor, the other Marine captured in Europe, was the operations officer of the OSS intelligence team assigned to the 36th Infantry Division, Seventh Army, for the invasion of Southern France in the Cannes-Nice area. On D plus 5 (20 August 1944),

surrounded during a special mission designed to immobilize enemy reinforcements stationed in that area, he disregarded the possibility of escape and, in an effort to spare villagers severe reprisals by the Gestapo, surrendered to this sadistic Geheim[e] Staats Polizei." In grateful recognition of his services leading to the liberation of France, the French Government made Ortiz a Chevalier of the Legion d'Honneur and awarded him the Croix de Guerre with Palm. Great Britain honored him by making him an Officer of the Most Excellent Order of the British Empire.

⁵³ During the balance of his stay in France, Brunner actively participated in the liberation of Albertville, and elsewhere in the Haute Savoie region. In recognition of his services, the French Government awarded him the Croix de Guerre with Silver Star. Unfortunately, this was a posthumous award because Brunner was killed in a plane crash in Germany on 19 March 1945 while on another OSS mission.

⁵² Ortiz had ample evidence on which to base his estimate of what the Gestapo might do. The destruction of the population and town of Lidice in Czechoslovakia following the assassination of Reinhard Heydrich, the Gestapo overlord of the country, and the mass murder of 700 inhabitants of the French village of Oradour-sur-Vayres in retaliation for the killing of a German officer was all too-wellknown to Ortiz and he did not want to subject the population of Centron to the same fate. Ortiz was awarded a Navy Cross for heroic accomplishments during his first mission into France in early 1944. He was awarded a Gold Star in lieu of a second Navy Cross for his activities during UNION II, and a portion of the citation accompanying this award reads: "When he and his team were attacked and

Taylor, his section chief, and a Marine sergeant attached to the team went behind German lines to determine what German intentions were—retreat or fight. Taylor and an agent recruited from a local resistance group were to reconnoiter Grasse—15 miles inland and directly west of Nice. Recalling this mission, Taylor said:

I was to stay behind with the agent and the Citroen [a car the two had "liberated"], accomplish the mission of taking him in and waiting and then taking him out; and then we were to get to the 36th as fast as we could. The agent had been leading the Resistance fight against the Germans ever since the landing and was absolutely exhausted, falling asleep time and time again while we were briefing him. . . . At dawn the next morning, the agent and I headed for the town of St. Cezaire, which was declared to be in the hands of the Resistance and where I was to let the agent down and wait for his return from Grasse. However, during the night, due to Allied pressure on Draguignan and Fayence, what evidently was a company of Germans had taken up positions in St. Cezaire. On approaching the dead-still town by the steep and winding road, we ran into a roadblock of land mines; we both thought it was Resistance, and the agent took my carbine and jumped out of the car to walk toward the line of mines. He lasted just about 10 feet beyond the car and died with a bullet through his head. I still thought it was the triggerhappy Resistance but started to get out of there . . . even faster when I finally saw a German forage cap behind some bushes above the road. But the car jammed against the outer coping, and a German jumped down on the road in front of me and threw a grenade under the car, I tried to get out of the right door and luckily did not, because I would have been completely exposed to the rifle fire from the high cliff on that side above the car. The grenade exploded and I was splashed unconscious on the road. When I came to, I was surrounded.

It might be interesting to note that when I have thought about the incident of my capture I have always pictured us as coming down a long hill and seeing, across a wooded stream valley, the site of the road-block with men in uniform scurrying about and climbing the cliff-embankment. I have always blamed myself for thinking them to be Resistance and not recognizing them as Germans . . . and thus causing our trouble and the death of the agent. However, after years of trying, in 1963 I returned to the scene and found that the reality was quite different from my image, that the road did not go down the opposite side of the valley, that there were no trees, that the actual site of the road-block is completely invisible from any part of the road until one is within about 20 yards, in other words that I could not possibly have seen men . . . scurrying or been aware of the block.54

The Nazis took Taylor to Grasse for treatment and interrogation. The hand grenade had shredded his left thumb and there were approximately 12 shell fragments embedded in his left leg, "6 of which at last count remain." 55 On the ride to Grasse, being strafed by Allied aircraft all the way, Taylor managed to get rid of an incriminating document by stuffing it behind the seat cushion of the vehicle in which he was riding. In Grasse he was subjected to intensive interrogation, which ended when he vomited all over the uniform of his inquisitor. From 21 August to 10 September, he was passed through and treated at six different Italian and German hospitals in Italy. On the 10th, he was sent to a POW hospital at Freising,

⁵⁴ Mr. Walter W. Taylor ltr to Hd, HistBr, HQMC, dtd 31May66, hereafter *Taylor ltr*.

⁵⁵ Ibid.

Oberbayern, some 20 miles north of Munich and approximately 17 miles northeast of infamous Dachau.

Six weeks later, Taylor was transferred to a hospital 15 miles further east at Moosburg, where he remained until the end of November, when he was well enough to be placed in a transient officers' compound nearby. At the end of January, Taylor was sent to the same camp in which Ortiz was imprisoned. On 9 April 1945, the prisoners at the Westertimke camp were given three hours to move out of camp because of the imminent approach of British forces. The suddenness of this move disrupted the escape plans of Taylor, who had prepared and laid aside false identity cards, maps, compass, civilian clothes, food, and other items necessary for an escape between 15 and 20 April. By the 10th, the Germans had moved the prisoners out and onto the road toward Luebeck, northeast of Hamburg. Taylor, Ortiz, and another man planned to leave that night. During the afternoon, however, continuous Allied strafing of the area created such confusion that the three Americans were able to break from the column in which they were marching and make for the nearby woods, where they were joined by a sergeant major of the Royal Marinesanother escapee.

For eight days, the men hid in the woods by day and moved at night, intent on evading German troops and civilians. The escapees waited to be overrun by British forces and made some attempt to find Allied front lines, whose positions were uncertain and, from the sound of the gunfire they heard, were constantly changing. When they could

not make contact with the British, the escaped POWs returned to the vicinity of the camp from which they had been moved. Their food soon gave out and two of the party became sick from drinking swamp water, whereupon they returned to the camp to find it, to all intents and purposes, in the hands of the Allied prisoners. Merchant seamen and ailing military personnel had replaced the nominal guard left behind by the Germans. In fact, on the night that the runaways returned, the British prisoners took over the actual guarding and administration of the camp. On 29 British forces April. liberated prisoners, and on the next day they were trucked out of the area for return to their respective countries.

PRISON CAMPS: LOCATIONS, CONDITIONS, AND ROUTINE

Article 77 of the Geneva Protocol states that, on the outbreak of war, each of the belligerents was to establish an information bureau, which would prepare POW lists and forward them to a central information agency, ostensibly to be organized by the International Red Cross. By this means, information about POWs could be sent to their families. The Protocol, in addition, stipulated that each of the belligerents was bound to notify the others within the shortest possible time of the names and official addresses of prisoners under its jurisdiction.

For nearly a year after the attack on Pearl Harbor, it was virtually impossible for the United States to obtain reliable information concerning Ameri-

cans imprisoned by the Japanese.⁵⁶ It was not until the war had ended and the POWs were liberated that the families of a number of them found out that they were still alive. The special prisoner category into which Major Boyington fell is an example of this. Another was that of the survivors of the *Houston* whose existence was not known until very near the end of the fighting.

Casualty Division at Headquarters Marine Corps maintained the records of Marines reported to have been taken prisoner. Information concerning Marine POWs came from such sources as the Provost Marshal General of the Army, the Department of State, the International Red Cross, as from reports of well as prisoners. As soon as the Casualty Division definitely learned that a Marine was a POW, his next of kin was notified and asked to keep in touch with the HQMC Prisoner of War Information Bureau. As long as the individual Marine continued in a POW status, his allotments were paid and his pay and allowances accrued to his benefit. If authoritative word was received that a Marine had died in a prison camp or that he had been killed in action, his account was closed out and all benefits paid to his beneficiaries.

Soon after the North China, Wake, and Guam Marines had been captured, the Casualty Division was able to list them as POWs. Little of what had happened to the Marines captured in the

Philippines was learned until a considerable time after their imprisonment. The Japanese were quite slow in reporting the names of prisoners or of Allied personnel who had died in prison camp. The enemy also had an irresponsible attitude about forwarding mail from POWs to their families or delivering mail to the prisoners despite major attempts to open lines of communication through neutral powers for this purpose.

In the summer of 1943, the Japanese restricted the number of words on incoming letters to 25 per message, and mail sent by POWs was limited to only a few words on a form with a printed message supplied by their captors.

Marine POWs were imprisoned in some 33 camps located in Burma, China, Formosa, Japan, Java, Malaya, Manchuria, the Philippines, and Thailand. Very often they were transferred through a series of camps before they were liberated. The North China and Wake Island Marines were imprisoned initially at Woosung camp, outside of Shanghai. The prisoners' quarters consisted of seven ramshackle barracks, each of which was "a long, narrow, onestory shanty into which the Japs crowded two hundred men." 57 Adjacent to the end of the buildings were toilets and a wash rack. Facing the toilets, much too close for normal standards of sanitation, was the galley where the POWs' food was prepared. Administrative offices, quarters for the guards, and storerooms comprised the rest of the camp area. Surrounding Woosung was an electrified fence, and inside that

⁵⁰ IstLt Clifford P. Morehouse, "Prisoners of the Enemy," *Marine Corps Gazette*, v. 28, no. 1 (Jan44), p. 23. Lieutenant Morehouse was a member of the War Prisoner's Aid Committee, YMCA.

⁵⁷ Devereux, Wake Island, p. 217.

IMPERIAL JAPANESE ARMY.

I am still in a P. O. W. Camp near Moulmein, Burma, There are 20,000 Prisoners, being Australian, Dutch. English, and American. There are several camps of 2/3000 prisoners who work at settled labour daily.

We are quartered in very plain huts. The climate is good. Our life is now easier with regard to food, medicine and clothes. The Japanese Commander sincerely endeavours to treat prisoners kindly.

Officers' salary is based on salary of Japanese Officers of the same rank and every prisoner who performs labour or duty is given daily wages from 25 cents (minimum) to 45 cents, according to rank and work.

Canteens are established where we can buy some extra foods and smokes. By courtesy of the Japanese Commander we conduct concerts in the camps, and a limited number go to a picture show about once per month.

LAVE TA ALL AM PAINS FINE Storge & Boss

another electrified fence was erected around the barracks and the toilets. In the time that the prisoners remained at this camp, two of them were electrocuted when they accidentally touched the wire barrier. According to Colonel Luther A. Brown, who was in this camp, "one Marine POW was murdered by a Japanese sentry with rifle fire at close range. Colonel Ashurst demanded that the sentry be tried and punished, however, the Japanese transferred the sentry." ⁵⁸

Each prisoner was given a mattress filled with straw and two cotton blankets

... not half as warm as one ordinary American blanket. The jerry-built barracks gave little protection against the intense cold, and during the bitter winter we were soon pooling our blankets and sleeping four in a bunk to keep from freezing to death.⁵⁹

Living conditions at Woosung were not particularly good, nor was Japanese treatment of the prisoners gentle. Each morning and evening, the POWs fell out in sections of approximately 36 men for a roll call. Invariably one or more of

for his bedding, but the Japanese covers were so skimpy, they were:

⁵⁸ Brown ltr.

⁵⁹ Devereux, op. cit.

the men would be slapped or beaten for such minor offenses as not standing at attention or appearing to be inattentive.⁶⁰

According to Major Devereux:

The guards were brutal, stupid, or both. They seemed to delight in every form of abuse, from petty harassment to sadistic torture, and if the camp authority did not actively foster this type of treatment, they did nothing to stop it.61

One former Marine POW has written in retrospect:

Possibly their actions reflected their basic training. On the first night in Woosung, Major Brown heard a rumpus in the guard-room nearby. On going to the door he saw the Japanese sergeant of the guard strike a private in the face, then the private bowed to the sergeant, and the same routine [was] repeated several times until the private's nose was bloody. 62

One of the most brutal guards at Woosung was a civilian interpreter by the name of Isamu Ishihara, who had learned English in Honolulu where he had been educated and later worked as a taxi driver. This man was dubbed the "Beast of the East" by the prisoners he "flogged, kicked, and abused..."63

One day in Woosung, for no apparent reason, Ishihara became infuriated with Sir Mark Young, the former Governor General of Hong Kong, and whipped out his sword to strike the elderly Briton. Major Brown of the Tientsin Marines twisted the sword out of Ishihara's hands and made him back off. Brown suffered no punishment for this daring act. Immediately after this episode, Captain Endo, the Japanese camp executive officer, beat Ishihara with a 2x4 board, and the interpreter was forbidden thereafter to wear a sword.⁶⁴

Other incidents in the camp reflected what appeared to be the Japanese respect of force, firm action, or courage. At one evening check, Ishihara struck a Marine platoon sergeant. The sergeant returned the blow knocking the Japanese to the ground. On rising, the latter approached the sergeant, placed his hand on the Marine's shoulder, and said, "You are a good soldier." 65 Later, on the event of the Emperor's Birthday, the Marine sergeant was given a reward for being a "model POW."

One of those who experienced Ishihara has written:

The following anecdote may well be apocryphal, but I have heard it from several sources. Ishihara . . . tried to turn himself in as a war criminal when the trials were being conducted in Japan. At first the investigators brushed him off as the Japanese version of the compulsive confessor who harasses our police with confessions to all the crimes he reads about in the newspapers. But he was persistent, and finally his story was confirmed by statements made by the survivors of his lunatic fits of rage. . . . At his trial, the prosecutor asked Ishihara why his hand was bandaged. Ishihara replied, 'If I were Japanese soldier, I commit harakiri when Japan surrenders; but since I am only civilian working for Army, I only cut off little finger, that's enough.' Anyway . . .

⁶⁰ Sworn statement of Cpl Jerold Story, dtd 9Apr45, hereafter *Story*. After several unsuccessful attempts, Story finally escaped from a jail in Shanghai on 6 October 1944.

⁶¹ Devereux, Wake Island, p. 218.

⁶² Brown ltr.

⁶³ Devereux, op. cit.

⁶⁴ Brown ltr.

⁶⁵ Ibid.

all of us who knew 'Ishi' believe it fits him to a 'T.'" 66

The Japanese attitude toward their prisoners was expressed many times in various ways. One Christmas, a prison camp commander left no doubt in the minds of his charges about their status when he told them:

From now on, you have no property. You gave up everything when you surrendered. You do not even own the air that is in your bodies. From now on, you will work for the building of Greater Asia. You are the slaves of the Japanese. 67

Colonel Ashurst, the senior officer prisoner, continually protested the treatment the POWs were receiving and attempted to get the Japanese authorities to recognize the Geneva Protocol as the basis on which Woosung should be run, but to no avail. A representative of the International Red Cross visited Woosung after the POWs had been there for eight or nine months, and managed to arrange for a few shipments of food and supplies to the prisoners. The general attitude of the Japanese captives was that without these Red Cross food and medical parcels, many more prisoners would not have survived the war.

The food at Woosung consisted of a cup of rice and a bowl of watery vegetable soup for breakfast and dinner, and a loaf of bread weighing approximately 150–160 grams (less than half a pound) and vegetable soup again for supper. These rations were supplemented with whatever else the prisoners could obtain from the guards by paying exorbitant prices on the black market.

The protests of Colonel Ashurst and the continued visits of members of the Swiss Consulate as representatives of the International Red Cross finally bore fruit, for in December 1942, the prisoners were moved to Kiangwan, five miles distant from Woosung. Here conditions were just slightly improved. At Kiangwan, Colonel Ashurst agreed to have the officers work on a prison farm. The officers labored for approximately 8 to 10 hours daily, from 0730 until 1200 and then from 1300 to 1730 in the summer. Enlisted prisoners worked about the same hours, but their duties were more onerous. The six-acre farm produced vegetables intended for the prisoners, but the produce was occasionally confiscated by the guards.

Following a Japanese raid on the POW farm, Major Brown and several other officers in turn conducted a night raid on the small Japanese garden. Colonel Otera, the camp commander, sent for Brown and permitted him to speak after a long heated tirade during which he brandished his sword in a menacing manner. Brown pointed out that many difficult situations had arisen:

differences between the Occidental and Oriental philosophies and that therefore the POWs never knew what to do and not do, even though specific rules governing POWs had been requested, but refused since they were 'part of Japanese Army Regulations and therefore secret.' Hence the solution to a dangerous situation—watch the Japanese and follow their example. Otera received this remark with great mirth and replied, 'Don't ever take Japanese vegetables again and the Japanese will not take yours.' Thereafter all POW farm produce went to [their] galley

⁶⁶ Winslow ltr.

⁶⁷ Devereux, op. cit., p. 220.

except two shipments Colonel Ashurst agreed to send to the American Civilian Internment Center in Shanghai. 68

In another encounter with the Japanese over the POW truck farm, when camp authorities ordered the officers to spread "night soil" on the garden, Colonel Ashurst told them, "'No, they will not do it. You will have to kill me first.' The Japanese cancelled the order." ⁶⁹

The enlisted POWs at Kiangwan worked on a rifle range north of the local military airport from about the beginning of January 1943 to September 1944. This work consisted of very heavy labor, and this, added to their poor diet, resulted in many cases of malnutrition and tuberculosis. In September 1944, the enlisted men were put on other details, such as digging ditches and building emplacements and gasoline storage dumps.

For these labors, the prisoners were paid, but in such small amounts that little was left after ever-increasing deductions were made for such items as food, clothing, heat, electricity, rent, and anything else the Japanese authorities could assess them for. The POWs pooled their last few payrolls at Kiangwan to buy a few pounds of powdered eggs for the sick. To The POWs began a recreation program, using "recreational equipment donated by the people in Shanghai and delivered . . . by the International Red Cross." To

On 17 March 1942, after the prisoners at Woosung had been forced to sign a paper promising not to escape, Corporals Jerold Story, Connie Gene Battles, and Charles Brimmer, and Private First Class Charles Stewart, Jr., escaped from the prison camp. They headed for the Jessfield Road area outside of Shanghai, where they made contact with a British woman who hid them. The Japanese learned of their presence in the woman's house, surrounded it on 16 April, and the Marines gave themselves up. The four men were imprisoned in the Jessfield Road Jail in separate cells, interrogated, and beaten. The next day, they were removed to the infamous Bridge House Jail in Shanghai, and questioned for long hours at a stretch over a period of nine days.

During the time that he spent at the Bridge House, Story was beaten on an average of once every three days, and on 29 June 1942, he and his companions were transferred to Kiangwan. Here they were tried by court-martial. The Marines were not told what the charges were, were not given counsel of any sort, and were not even allowed to make a plea. It would not have done any good anyway, because the trial was conducted in Japanese. After the trial was over, the men learned that Battles, Stewart, and Story had been sentenced to four years in prison, and Brimmer, seven years. It appeared that the latter had been given the longer sentence because the Japanese believed him to be the ring leader. Story recalled that Brimmer had admitted this, even though it was not true, to stop the Japanese from beating him.

When they told Brimmer he got seven

⁶⁸ Brown ltr.

⁰⁹ Col James D. McBrayer, Jr., ltr to Hd, HistBr, G-3 Div, HQMC, dtd 14Oct66, hereafter McBrayer ltr.

⁷⁰ Brown ltr.

⁷¹ BGen James P. S. Devereux ltr to Hd, HistBr, G-3 Div, HQMC, dtd 5Oct66.

years, we all started to laugh and told him he would be an old man before he left the prison. As we started to walk out of the courtroom the Japs called us back and raised Brimmer's sentence to nine years, evidently because we had laughed.⁷²

For about 10 days after their trial, the Marines were kept at Kiangwan, but on 9 July 1942, they were removed to Ward Road Gaol in Shanghai. This was a completely modern prison used only for those POWs convicted and sentenced by Japanese courts for "criminal offenses." On 9 October 1944, Story, together with a British and an American naval officer, sawed the bars out of their cells, climbed down ropes which they had manufactured from blankets, and escaped over the prison wall into Shanghai. The three eventually made their way to Chungking and freedom.

On the night of their escape, they met other prisoner-escapees from the jail. These men were Commander Winfield Cunningham, Brimmer, Stewart, another Marine, and a Navy pharmacist's mate. These men were recaptured. In March 1942, Cunningham and the head of the construction gang on Wake, Nathan Dan Teeters, had escaped from Woosung, only to be recaptured almost immediately. Apparently in response to continuous American complaints about the treatment of U.S. prisoners, on 11 Japan notified the December 1942 United States by cable through Swiss channels of the attempted escape in March of Cunningham and the Marines and said:

Plan escape made by persons in question constitutes grave violation (Japanese Law of 1915) regarding punishments inflicted prisoners war, their chief in this case Commander Cunningham liable death penalty according this law. Nevertheless, Japanese authorities showed clemency and condemned them to punishment which considered very light compared gravity accusations. As consequence Japanese government does not see itself in position entertain protest of American Government.⁷³

Commander Cunningham was sentenced to 10 years' close confinement in prison for the crime of desertion from the Japanese Army, and jailed with Story and the other Marines at Ward Road Gaol in mid-1942. Through various channels of information, the United States Government was able to obtain accurate and documented accounts of Japanese violations of alleged Geneva Protocol occurring in prison camps near large cities which were visited, when permitted, by the representatives of the International Red Cross and neutral observers.

In response to the information it had received about the trials of Cunningham and the others, on 12 December 1942, the United States drew up a well-documented list of complaints, containing the names of the individuals concerned and the incidents in which they were involved, and indicted the Japanese Government for its treatment of civilian and military POWs. The Department of State vehemently protested the illegal sentences imposed on the escapees by the Japanese military court, and emphatically denied the legality of the courtsmartial themselves. The United States demanded that the sentences be cancelled, the punishments for the at-

⁷² Story.

⁷³ U. S. Diplomatic Papers, 1942, p. 832.

tempted escapes be given in accordance with the provisions of the Protocol, and that the prisoners be treated with the respect due given to the prisoner's grade or rank and position. The Japanese did not respond to these demands.⁷⁴

At Kiangwan as at Woosung earlier, the POWs continued the dull, uneventful routine of prison camp life. Evening roll call was held at 2030, and depending upon the season, between 2100 and 2300, when taps was sounded, the lights went out in the barracks. "Then the hungry, weary prisoners lay in the dark, trying to forget the thoughts a man cannot forget, hoping to sleep until the bugle called them out to slave again." 75

Of these days, Major Devereux recalled:

That was our routine, our way of life for almost four years-except when it was worse. But . . . that is only part of the story of our captivity, the easiest part. Hidden behind the routine, under the surface of life in prison camp, was fought a war of wills for moral supremacy-an endless struggle, as bitter as it was unspoken, between the captors and the captives. The stakes seemed to me simply this: the main objective of the whole Japanese prison program was to break our spirit, and on our side was a stubborn determination to keep our self-respect whatever else they took from us. It seems to me that struggle was almost as much a part of the war as the battle we fought on Wake Island.76

To retain their self-respect and maintain a form of unit integrity, even in prison, the POWs established their own internal organization. Such principles of military discipline as respect for seniors and saluting continued despite the situation. The prisoners were generally under continuous pressure from their fellow Americans to remain clean and neat, even under the most difficult circumstances. A recreation program was begun, but was limited in scope because some forms of athletics were too strenuous for the POWs' weakened condition. Some attempt was made to institute an education program, and in 1942 the men organized classes in mathematics, history, and other subjects of interest. No more than 10 men were allowed to meet at any one time, for any group larger than that was immediately suspected of planning an escape. After the movement to Kiangwan, the education project was abandoned because the work load became too heavy.77

American prisoners at all camps soon discovered that no matter how badly they were treated, they had one defensive weapon they could employ to prevent the Japanese from breaking their pride entirely, and that weapon was their universal observance of military discipline and continued existence as a military organization. Without this de-

⁷⁴ Ibid., p. 838. One reason for the trials by court-martial of the escapees was that all POWs were under the Japanese military regulations normally imposed on recruits in the Japanese Army.

⁷⁵ Devereux, Wake Island, p. 222.

⁷⁸ Ibid.

⁷⁷ Major Brown made good use of the time he spent in prison, for he learned Russian so well that a handbook on Russian verbs he prepared while a prisoner was suitable for use by advanced students of the language. Brown interview. "Major Brown . . . was known as 'Guidebook Brown' due to his authorship of the forerunner of the present 'Guidebook for Marines.'" Winslow ltr.

fense, at isolated times the POWs became only a mob of craven creatures upon whom the enemy prison guards could and did visit all forms of cruel and unusual punishment. By maintaining military discipline even while in prison, the officers were able to represent their men properly in dealings with the Japanese and very often prevented the men from suffering heavier beatings than those which were meted out. By acting as a buffer, the officers at times received the punishment due to be given to someone else. And most important, the realization that they were still part of a military organization was a very vital factor in maintaining POW morale at as high a level as possible.

Although the health of the prisoners at Kiangwan could not by any stretch of the imagination be categorized as good, it was not critical and the death rate was very low. A primary reason for this condition was that the POWs were not in a tropical climate and the weather, by and large, was not too bad. Overwork and malnutrition, however, contributed to the high incidence of diarrhea, dysentery, tuberculosis, malaria, influenza, and pellagra. During their more than three years at Woosung and Kiangwan, the prisoners received from the United States three shipments of Red Cross food parcels and medical supplies which undoubtedly sustained the men, although Japanese soldiers pilfered from these shipments and sold the stolen items in Shanghai.

Of these three shipments, the only large one:

... was held by the Japanese while they put pressure on Colonel Ashurst to sign a receipt for the lot. This he refused to do, based on the fact that the supplies (medical and individual boxes) were not under his control. The Japanese tried in many ways, over a considerable time, to get Colonel Ashurst to sign the invoices, but he was adamant. There were some prisoners who wished Colonel Ashurst to sign, evidently hoping to receive some part of the shipment. Apparently under orders from higher authority the camp Japanese finally turned the supplies over to Colonel Ashurst, and he signed for them. As against the strong possibility that little benefit to the POW's would have been derived from the supplies, if signed for without control, Colonel Ashurst's superb handling of the issue provided us with a significant amount of essential food and medical supplies.78

The Marines at Kiangwan were kept fairly well abreast of the progress of the war, as:

. . . Sgt Balthazar Moore, USMC, and Lt John Kinney, USMC, and [I] manufactured a short wave radio out of stolen parts and listened fairly regularly to KWID in San Francisco, and BBC from New Delhi. Unfortunately the true reports had to be mixed with spurious information because of the tendency of a lot of people to talk too loud, too long, and in the wrong place at the wrong time. Col Ashurst, Major Brown and Major Devereux were regularly informed of the true context [of the news]. Additionally, small crystal sets were manufactured; lead and sulphur for the crystal; and wire and a 'Nescafe' can for the earphone. The shortwave radio set was hidden in various places but perhaps the best place was in the forty to fifty gallon 'ordure crocks' in the toilets, or buried under the barracks. The information provided by the short wave radio and the crystal sets (which obtained

⁷⁸ MajGen Frank C. Tharin ltr to Hd, HistBr, G-3 Div, HQMC, dtd 19Oct66, hereafter *Tharin ltr*.

Russian newscasts from Shanghai) served to stabilize the morale of the prisoners. 79

By March 1945, the POWs began hearing numerous rumors to the effect that they were to be moved from Kiangwan. Although the prison guards insisted that nothing like that was to take place, the POWs began preparing for a journey by discarding possessions they no longer needed and hoarding food and the like for what might turn out to be a difficult trip. Still other prisoners began preparations for an escape during the move. One of the Wake prisoners recalled:

On 8 May 1945 the Japanese organized a working party to go into Shanghai to prepare railroad cars for a move of the prisoners. Two Marine Officers volunteered to accompany the working party in the hope that something could be done that would assist in an escape during the trip. It was well known from information gained from recently captured aviators that the 100 mile stretch of the railroad north of Nanking was virtually in the hands of the Chinese. On arrival at the railroad yard in Shanghai, it was found that the cars to be used were standard Chinese boxcars with sliding doors in the center and windows on either side of the ends. The Japanese instructions were that barbed wire was to be nailed over the windows and barbed wire put up to enclose the ends of the boxcars leaving a space between the doors free for the guards. It was obvious that the only means of escape would be through the windows and that this would be impossible if within full view of the guards. Also provided by the Japanese for each end of the car was a five gallon can to be used as a toilet during the trip. After considerable discussion with the Japanese, they finally agreed that the Officer's car should provide some privacy for the toilet. This was to be accomplished

by removing doors from a nearby Japanese barracks and installing these in the corner of the boxcar, thus enclosing not only the toilet but the window. The barbed wire was carefully put on the window so that it would be easily unhooked. Directly outside of the windows were metal rungs that would provide a ladder to descend prior to jumping to the ground. With this arrangement, it appeared that certainly one person could make an escape, and if the guards were not alert it was possible that several might escape before the decreased numbers would be noticed.⁸⁰

The main party of 901 prisoners left on 9 May; remaining behind in Shanghai were 25 seriously ill and wounded men. The first leg of the trip, Shanghai to Nanking, approximately 100 miles, took 24 hours. Upon arrival at Nanking, the POWs were taken from the train, marched through the city, and boated to the other side of the Yangtze River, where they reboarded their trains, which had crossed the river empty. On the night of 10-11 May 1945, First Lieutenants John F. Kinney and John A. McAlister, taken prisoner at Wake Island, First Lieutenants Richard M. Huizenga and James D. McBrayer, captured in North China, and Mr. Lewis S. Bishop, a former pilot with the Flying Tigers, escaped from the train.

The following is McBrayer's account of the escape:

These four Marine officers had long planned for an escape, slowly accumulating tools necessary to cut through a fence, etc. Once they learned of the planned move of the prisoners by train, they laid plans to cut a hole in the bottom of the boxcars and escape via the 'rods' while the train was moving. Fortunately the boxcar in

⁷⁹ McBrayer ltr.

so Col William W. Lewis memo to Hd, HistBr, G-3 Div, HQMC, dtd 10Nov66.

which they were placed had a small window in the corner which was covered with barbed wire and small iron bars, which they could cut with their stolen tools.

The boxcars had contained forty to fifty officers, about twenty to twenty-five being wired in by barbed wire in each end. Four Japanese guards were in the wired-off middle section between the sliding doors of the boxcars. Blankets and blackout equipment was placed over all openings in the car because of U. S. aircraft strikes. Huizenga, Kinney, McAlister, and McBrayer placed the 'five gallon gasoline can toilet' near the window in their end of the car so as to give a reasonable excuse to be near the blacked out window.

The POW train left Nanking traveling north toward Tientsin about midnight, the four Marine officers took turns going to the 'head,' and cutting the wires and bars when it appeared the Japanese guards were not looking or alert, particularly while the guards were eating supper.

The four Marine officers planned to jump off the train about midnight near the Shantung border because of the Communist 8th Route Army operations in that area. They planned to jump in pairs as Huizenga and McBrayer each spoke some Chinese, but Kinney and McAlister did not. However, each had a small 'pointeetalkee,' which a Chinese-American had prepared for them in camp in the event the officers became separated. When the time came to escape—about midnight—the officers discovered there were no hand holds on the side of the car, consequently they could not hang on and jump in pairs. [Therefore,] it was out of the window and out into the black night.

The prison train was making about forty miles per hour when each jumped into the black unknown. Each officer had to time his approach to the window when the four Japanese guards were not looking, and slide up under the blanket covering the window and jump. Consequently the individual officers were strung out up and down the track for many miles. Lewis Bishop . . . had not been included in the

escape plans, but when he saw the hole he followed. Each officer was quite battered by the jump from a fast moving train. Each one also had . . . [a] harrowing experience prior to establishing contact with friendly Chinese guerrillas. The latter brought the five escaped officers together in about five days; it was only then that the four Marines knew Bishop had jumped from the train.

The five . . . stayed with the Chinese guerrillas and made a long swing to the east and joined elements of the Chinese Communist New Fourth Army. They traveled with the Chinese Communist troops until they reached the boundary between the Chinese Communist and Chinese Nationalist Armies. An apparent armistice was declared between the two Chinese forces, and the escapees were transferred to the Nationalist troops. At this point the escape seemed in doubt as both the . . . Communists and the Nationalists told [the Americans], 'the other side will kill you and blame it on us to cause trouble with your government.' Fortunately, the treatment of the escapees by the guerrillas, the Communists and the Nationalists, was excellent, and former POWs gained strength and weight.

During their tour of the Anwhei-Shantung provincial areas the escapees attended many patriotic rallies, and always they were requested to sing the American National Anthem. As they could not really sing the 'Star Spangled Banner' and do it justice, they invariably responded with the Marine Corps Hymn. So if part of China today thinks 'From the Halls of Montezuma' is the U. S. National Anthem, you know who to blame: Huizenga, Kinney, McAlister, and McBrayer, Marines, and Bishop, a Marine 'by adoption.'81

Aided by the Chinese forces, the five Americans finally reached an emergency airstrip at Li Huang on 16 June, and subsequently returned to the United States. The night after these five

⁸¹ McBrayer ltr.

escaped, two civilian prisoners also left the train; one made a successful getaway, but the other was recaptured and badly beaten.

On 14 May, the prison caravan reached Fengt'ai, slightly west of Peiping, where there were fewer facilities, less food, and more miserable conditions than at either Woosung or Kiangwan. At Fengt'ai:

All prisoners were put in a large warehouse. Instead of rice, flour was announced as the staple food. Claiming that flour, per se, was an impossible diet the POW mess officer demanded that the Japanese provide some means to process this into bread. An oven was finally located (it had belonged to the N. China Marines in Peiping) and bread production started.

Later, the Japanese ordered the mess officer to make hardtack 'for the Japanese Army' and hundreds of pounds of hardtack poured out of the oven, put into sacks and stored. Much thought went into the manufacture of this hardtack, unfortunately. When the prisoners later arrived in Hokkaido the hardtack was there, to be a part of our ration. It was completely spoiled and inedible. Our sabotage of the Japanese war effort had boomeranged.⁸²

Approximately a month later—on 19 June—the POWs began another trip by boxcar, this time to the port of Pusan in Korea, which had an infinitely worse camp than the previous ones the prisoners had been in. After three days here, they were packed into the crowded lower deck of a ferry steamer, which transported them to Honshu. When unloaded, the POWs:

... again were crowded into trains and sent around the island of Honshu via Osaka and Tokyo by train and ferry to the island of Hokkaido, where they were regrouped in various camps in the mining area. The officers were separated from the enlisted men and put in a small compound, meeting there a group of Australian officers. The men were sent to a number of camps where they found Australian, Indonesian and other prisoners.⁸³

They remained on Hokkaido until liberated.

In the southern part of Japan, the Guam Marines were put to work in earnest at Zentsuji in early March 1942, two months after their arrival. For their first major task, they had to construct rice paddies on the side of a mountain near the prison camp. As one Marine recalled:

The axes that were used to knock down the trees were the most modern equipment I saw on the entire project. The rest of the equipment was even more basic—hoes, rakes, a shovel or two, and hands.⁸⁴

Groups of prisoners were continually transferred to other camps from Zentsuji in the months following their arrival. In May 1942, one such group was sent to Osaka Prisoner of War Camp 1, which was actually a warehouse not far from the docks of this port city. As a matter of fact, most of the POW camps situated in such metropolitan areas of the country as Tokyo, Osaka, Kobe, and Yokohama were in warehouses or buildings of the same type. In violation of other articles of the Geneva Protocol, many of these city camps were directly in the center of strategic areas, and the men imprisoned there were forced to work as stevedores, loading and unloading war material from military trans-

⁸² Tharin ltr.

⁸³ Ibid.

⁸⁴ Boyle, Yanks Don't Cry, p. 42.

ports. The majority of the camps in Japan, however, were situated in rural or suburban locales. The stockades consisted of several areas of fenced-in grounds and one- and two-story wooden barracks of the kind generally used by the Japanese Army.

Some Guam Marines were transferred in October 1942 to Hirohata Sub-Camp, which was within the Osaka camp groupment. Hirohata was administered by enlisted Japanese Army personnel, and by hanchos, or civilian labor supervisors who wore a red armband to mark their authority, and who had the power of life and death over their hapless captives. Although otherwise unarmed, the hanchos carried clubs or bamboo sticks of some sort which they wielded with relish on all ranks whether provoked by the prisoners or not.85 Most of these civilians and many of the soldiers at the camp conducted black market activities, selling at exorbitant prices to the prisoners Red Cross supplies, food, and other items that the men were entitled to.

As far as the beatings were concerned, the Marines soon noticed that it was commonplace for senior Japanese Army personnel to beat their juniors for some major or minor provocation, real or imagined. Beatings were admin-

istered right down the chain of command, from officer to NCO, from sergeant to private. One prisoner noted that these Japanese beatings took "place daily in their own army and Jap civilians suffered the same indignities and brutal, savage treatment from the Jap Army as we did." ⁸⁶

Although Japanese authorities constantly told the prisoners that the rations they were issued were equal in amount and quality to those issued to the Japanese Army,87 the physical condition of the POWs proved otherwise. Hirohata prisoners lost on the average 45 pounds per man during the period of their imprisonment. Their daily ration usually consisted of 600 grams (21 dry weight of either rice, wheat, beans, corn, or flour. This ration was increased to 680 grams per day for a short while, and then reduced to 540 grams in the winter of 1943-1944. During the growing season, the men's diet was supplemented to a limited degree by green vegetables which were used to make a watery soup. Even though the Hirohata men were engaged in the heaviest types of manual labor, such as shoveling iron ore, coal, and slag and required a more nourishing diet than that which they were given, they received very small amounts of fish or meat once a month, if they were lucky. On their rest days, "men were permitted to make hikes through the rice paddies," where they obtained such supplements to their diet as "... snakes,

⁸⁵ Although under no compulsion to say so at the time, some of the liberated POWs reported during initial interrogations after they had been freed that they had been beaten for some infraction of a petty but strict prison rule. Undoubtedly, the prisoners very often did all that they could to try the patience of their captors. They expected quick punishment when caught for violating a camp law, and were not often disappointed. CinCPac Surrender and Evacuation Rpt, p. 51.

⁸⁶ Ercanbrack ltr II.

⁸⁷ It is possible that the considerable height and weight differences between Japanese and Americans may have resulted in what the latter believed to be a starvation ration.

grasshoppers, small frogs, turtles, and edible roots." 88

The Hirohata prisoners alleviated the food problem somewhat by pooling all foodstuffs, tobacco, and relief supplies they received. Thereafter, an equal ration was given to each man. Men who had been weakened by hunger and disease and were dying were given double rations by common agreement.

First Sergeant Ercanbrack of the Guam Marines was made the senior commander of the Hirohata prisoners, and in turn organized the men imprisoned with him into platoons. To lessen the punishment which the prison authorities might want to mete out, he maintained tight control over his command. All matters pertaining to internal discipline, cases of theft, or any disputes that arose amongst the other POWs were referred to him for action. Ercanbrack managed to keep detailed records of what transpired during his imprisonment, including deaths, treatment of POWs, and the conduct of the POWs-good or bad. Since any action of an individual prisoner might result in mass punishment for the entire camp, the maintenance of stringent internal discipline by the prisoners themselves was a necessity. Theft of Japanese supplies was not only condoned, but was actually necessary for survival. To be uncooperative with the guards or to show them disrespect generally would result in a beating or worse, but this was something the individual brought upon himself.

On the other hand, the theft of a fellow prisoner's rations or possessions,

or any action which would affect the general welfare of the prisoners overall, was a matter which had to be and was handled by the POWs' own leaders. They took a very serious view of any misconduct and for the common survival of all, harsh but just punishment was given. Although it might seem somewhat humorous to read at this late date. the senior POW was undoubtedly quite serious when he made the following comment alongside the names of several men in the report he submitted upon his liberation: "Not recommended for reenlistment." 89 Their offenses: "profiteering and theft of food during starvation times"; their victims, fellow prisoners.

The basic drive for self-preservation and an innate belief in the fact that, in the end, the United States would win the war did more than anything else to bolster the morale and instinct for survival of the POWs. If they were caught talking to Japanese natives, the prisoners were beaten severely, and so were the civilians. Nonetheless, the captives were able to keep somewhat abreast of the general trend of the war through the good intentions of these civilians, who were pro-American, but surreptitiously so for obvious reasons. One of these was the interpreter at the Hirohata camp, of whom more shall be said later.

A Guam Marine who was at the Osaka Prisoner of War Camp remembered that:

. . . the last three or four months of 1943 were about the best months we had as prisoners of war, or anyway the least bad. We had a lot of reasons for feeling

ss Ercanbrack ltr II.

⁸⁹ Encl (D) to Ercanbrack ltr II.

pretty good in late 1943. For one thing, the Japanese civilians were keeping us fairly well posted on how the war was going, and we had every reason to expect it to end soon. After all, we knew that the Japanese were finally getting their lumps . . . because the civilians told us about the beating their Navy took in the Coral Sea and at Midway, and we knew that the Marines had pushed the Japs out of the Solomons and that the Japanese had made similar 'strategic withdrawals' out of New Guinea and Attu Island in Alaska. All in all it looked like we were doing all right. 90

If nothing else, most of the prisoners still had hope.

There were some, however, who almost wished death would come to relieve them of their misery, so terrible were the conditions of their imprisonment. Among this forlorn group were the Marines and sailors captured when the Houston went down. Again, as in the case of other groups, it is difficult to trace the travels of each man from the Houston. Most of the Marines from the ship's detachment had very much the same experiences, however. While at the Bicycle Camp prison in Batavia, Java, these men were joined by other Americans, survivors of the 2d Battalion, 131st Field Artillery.91

Japanese rations at Bicycle Camp were no better than they had been at Serang, but, fortunately, the U.S. artillerymen had been able to bring their clothing and supplies into the prison with them. These items they shared with the Marines. The soldiers had been able also to retain battalion funds amounting to several thousand quilders with which they purchased food in Batavia. These rations, too, they shared with the Houston men, who, in addition, were each given 10 guilders for purchasing tobacco and a little extra food at a canteen operated by Australian POWs. In post-liberation interrogations, Houston Marines universally praised the officers and enlisted men of the 131st Field Artillery for their unstinting generosity during their difficult times together.

In addition to the Americans and the Australians, Bicycle Camp held British and Dutch POWs, all of whom worked at a local oil refinery, handling barrels and loading trucks and trains. The prisoners found that the guards were Koreans for the most part, and very brutal. Most prisoners thought that the reason for the general cruelty was the pressure applied to the guards by the Japanese authorities.

The most serious incident occurring at this camp took place on 3 July 1942, when the Japanese produced a paper for all American prisoners to sign. It was an affidavit requiring them to pledge allegiance to the Japanese Army and to promise to neither escape nor attempt an escape. The POWs protested the order and sent it back to the camp commandant. It was returned with a demand that the Americans sign it, whereupon they said they would obey only those orders that did not conflict with the oath they had taken to their own government. When the Japanese

⁹⁰ Boyle, Yanks Don't Cry, p. 137.

or This battalion was originally scheduled to join the 148th Field Artillery on Luzon, but the ships transporting it could not break the Japanese blockade of the Philippines. Instead, the artillerymen were landed at Soerabaja, and thrown into the Banten Bay defenses at St. Nicholas Point, where they were overrun and captured in the Japanese invasion.

camp commander received this answer, he took away all privileges the Americans had, closed down their kitchen, confined them to their barracks, and caused many of them to be beaten. On 4 July, with some sort of twisted logic, the camp commander marched the entire group of American POWs to his head-quarters, where he forced them to sign the document.⁹²

Bicycle Camp POWs could purchase food and other items from the natives when they were on working parties outside of the camp, but the Japanese would allow nothing to be brought back into the prison compound. Guards beat all violators, and in addition, forced them either to kneel in the sun for an entire day without water or stand at attention for 12 to 72 hours at a stretch.

In the first week of September 1942, a large group of prisoners, including the Americans, was transported to Singapore on the *Dai Naichi Maru*. With 1,400 POWs and a number of Japanese troops on board, the ship was bulging at the seams. After a five-day voyage, the prisoners debarked at Singapore and were immediately taken to Changi, an English Army barracks before the fall of the crown colony. Here, British troops were also imprisoned.

Although housing conditions were not too bad at Changi, the place had been stripped clean by the Japanese. Shortly after their arrival, the Marines were given a Red Cross food supply issue, containing corned beef, cocoa, milk, and a meat and vegetable ration. This was manna to men who had been on an allrice diet for eight long months.

At Changi, the Americans were put to work clearing a rubber plantation so that vegetable gardens could be started. There was continuous bickering between the English and the American POWs. because each side had its own concept of how much cooperation the Japanese should receive. In general, the British favored a more ordered relationship which was based on an established pattern of conduct between the prisoners and their captors. Few Americans were disposed to accept either the British disciplinary system or the limited degree of cooperation with the Japanese which was the basis of this working relationship.93

Although they were in POW status, most Americans believed that they should and could sabotage the Japanese war effort. This they did in every possible way whenever disruptive acts could be accomplished surreptitiously or made to look like accidents.

Generally, the work of POWs was very closely supervised. Nevertheless, the prisoners were able to commit acts of sabotage which were not very often discovered. Some Marines were assigned to an oil refinery at Saigon. Here they drained gasoline drums and then added water to fill the drums again. Their work was not inspected and the drums were immediately loaded on barges and taken to the local military airport. Word came back from the field that four or five planes cracked up daily because of the contaminated fuel. At the refinery there was a large dynamo which was out of order and an American sailor was directed to repair it. Instead he threw sand

⁹² Houston POW rpt, Sgt Charley L. Pryor.

⁹³ Ibid., p. 8.

into the moving parts, but unfortunately was caught and severely beaten by the Japanese; he could have been executed.

A group of the men from the 4th Marines, after transfer from the Philippines to Japan, was assigned to build a dam on Honshu, at Mitsushima on the Tenryu River. The POWs were put to work building the dam under the supervision of a Japanese construction company. After the end of the war, Master Sergeant Fred Stolley visited the scene of his labors as a POW. Here he met the president of the construction company who took him on a tour of the dam which had been completed in the postwar era. The Japanese told Stolley:

'I never would have finished it if I had to depend on your work alone. You people were very bad at times . . . what did you do with my machine tools?'

I winced. We had taken two cases of valuable machine tools and used them for reinforcing in the cofferdam. It was one of the few ways we had of fighting back at the time. 94

Other Marines had other ways of fighting back. The Guam men, working as stevedores on the Osaka docks, became quite adept at unloading ships as slowly as possible. They found that their military or civilian guards didn't care how much work was accomplished as long as they made some headway,

and we took advantage of this laxity and got away with a lot of gold-bricking. We were never in a rush to get a ship unloaded until later on in the war when it was a lead-pipe cinch that the ship would be sent to the bottom by our sub-

marines a day or so after clearing the Inland Sea.95

765

Another gambit successfully attempted was to overload cargo nets so that they would burst and drop their loads, often over the side of the ship into the water. At one time, the Guam Marines managed to sabotage the major winch on one of the ships on which they were working, and to hold up its unloading for many hours. When the POWs were fortunate. they found that the ship's cargo contained food supplies and other valuable items which they pilfered and smuggled back to camp. Very often the guards would look the other way until the POWs had their fill, and then the Japanese would take what remained to their families or to the black market. On other occasions the prisoners were discovered with these stolen items on their persons by the camp guards, who then severely punished the Americans or withdrew their limited privileges.

Once, the Guam men were unloading a pig-iron cargo from a freighter into barges alongside. The man on the cargo winch purposely set an overloaded net down on a barge which obviously could not carry the four-ton load. The barge sank slowly, followed by the bars of pig-iron. A Marine who observed all of this philosophically commented: "There wasn't anything heroic about sending a big barge load of pig-iron to the bottom of Osaka Harbor, but it made a gang of horios [prisoners] a little bit happier as we trudged back to our barracks." ⁹⁶

Actually, while their acts of defiance did not seem very heroic to the POWs

⁹⁴ Fred Stolley, "Return to Mitsushima," Leatherneck, v. XLV, no. 3 (Mar62), p. 83.

⁹⁵ Boyle, Yanks Don't Cry, p. 98.

⁹⁶ Ibid., p. 108.

who committed them, they were heroes in a real sense. If they were caught, as a number were at various times, they could be beaten, tortured, or executed. Despite the knowledge of what could happen to them if discovered, the POWs determinedly continued committing minor and major acts of sabotage. It was their way of fighting the war.

Less than a week after their arrival at Changi in 1942, some of the Houston Marines were again put aboard a ship bound for Burma, and were taken ashore and imprisoned in Moulmein. From this city, located across the Bay of Chaungzon from Rangoon, the POWs were marched five miles to a train which carried them to Thanbyuzayat. This was a base camp for the railroad to Bangkok, which the Japanese were building wholly with prisoner labor. Thanbyuzayat housed the hospital and supply dumps servicing the subsidiary work camps built temporarily along the railroad right of way. The sub-camps were titled 5 Kilometer Camp, 25 Kilometer Camp, 40 Kilometer Camp, etc., each deriving its name according to the distance they were located from Thanbyuzayat.

On their first day at the main camp, the Japanese officer in charge tried to impress on the POWs the futility of escape because of the isolation of the locale. He called the prisoners the rabble of a defeated army and reminded them that they were under Japanese control. The enemy officer added that he had orders to build a railroad to Bangkok and assured them that he was going to do it, even if it meant the burial of an Allied soldier under every rail tie along the way. Two days after this jolly wel-

come to Burma, the POWs were marched to the 40 Kilometer Camp and immediately put to work excavating rail beds. The extremely difficult labor lasted from dawn to dark and under living conditions that ranged from poor to hardly bearable. Each man was given a daily work quota to fulfill. If soil conditions were good, the work day lasted 14 hours, which was considered a relatively short day. At other times, the work assigned required 20 hours to complete.

This group remained at 40 Kilometer Camp until the end of November 1943, when it marched back to 26 Kilometer Camp, remaining there through Christmas. At this time, they began organizing for an escape, for they had received word from fellow prisoners at Thanbyuzayat base—where a clandestine radio receiver was located—that British forces were making a drive in their direction. Under the leadership of two officers from the 131st Field Artillery, the POWs formed squads and managed to steal four or five machine guns and a dozen or more hand grenades from their Japanese guards. Unfortunately, nothing developed from the rumor of the English advance, although planning for the uprising "did wonders for the men's spirits." 97

The 25 or 26 Kilometer Camp, as it was variously called, was a cholera-infested area in which at least 60 native laborers had died of the disease before the POWs had arrived. Some unburied bodies were still in evidence when the prisoners marched in. In addition to the malnutrition, dysentery, and other diseases common to the POWs, many

⁹⁷ Houston POW rpt, Cpl Howard R. Charles.

men were suffering from skin ulcers. In the work that they were doing, it was very easy for the prisoners' legs to be bruised or cut, and every cut or bruise meant an ulcer. Once a prisoner's limbs became ulcerated, they were difficult to heal. Sometimes it was impossible for the men with ulcers even to stand up to work, but nevertheless, they were taken out on stretchers and given a hammer to break rocks. Not only did the oppressive jungle heat and humidity prevent healing, there were few medicines available with which POW doctors could treat the men.

Throughout the following months, whenever the work in the vicinity of one camp was completed, the men would be moved to another, only to begin the same cycle of construction all over again. Work at the 30 Kilometer Camp progressed under the most difficult conditions, because the rainy season began while the prisoners were here. Heavy rains caused the road beds to wash out and cave in. The POWs were often forced to work day and night, and sometimes did not get to bed until 0200, only to be called out again to begin their labors again at daybreak. During the heavy rains, many of the prisoners contracted malaria and were unable to work at all.

In December 1943, the railroad was finally completed, and the men were given a three-day rest at Thanbyuzayat, the first such break they had experienced since they began working in Burma. Late in the month, the POWs were loaded 35 to 40 men each into 6 x 20-foot boxcars and transported out of the jungle into Thailand. In the three-day trip, they were fed fish and rice once

a day. Just after Christmas, they arrived in Thailand, where the men were separated into several different groups and sent to a number of camps throughout the country. In April 1944, some of the prisoners were sent out of Thailand to Saigon, where they worked as stevedores in the dock area. Allied bombing raids were by that time on the increase. and without shelters of their own, the POWs "took a beating from the planes." 98 When the war ended, a number of the prisoners were liberated in Saigon. An interesting sidelight of this period was that just after V-E Day, na-Annamites began an uprising against French authorities who had returned to power and street fighting erupted. Fortunately, none of the POWs was hurt.

Some prisoners remained in Thailand following their departure from the jungles of Burma. These men were taken to Kanchanburi, which was the largest city they had been in to that time, excluding their brief stay in Singapore. The Thai people with whom the POWs came in contact treated them decently and did what they could to ease their suffering. After approximately a year in this area, these men were moved places in the various country. wherever the Japanese had work for them. Conditions depended upon the attitude of the guards, which ranged from complete indifference to thoroughgoing brutality. Most of this group were liberated from a number of different camps in Thailand at war's end.

Those Houston Marines who had remained in Singapore at Changi when

⁹⁸ Ibid.

the first group left in December 1942, were moved several weeks later, in January 1943. Some followed in the tracks of the first, and ended up working on the railroad. They too were forced into the hard labor that became the lot of all Allied POWs in this area. One Marine told about work at 100 Kilometer Camp, where there were many sick prisoners, most of them suffering from fever and tropical ulcers. This camp was located at the foot of a mountain in a low place on the Burma side of the Burma-Thailand border.

Rain was a constant factor in the lives of the POWs who lived here in almost knee-deep mud all of the time. The route of the railroad in this area was laid over ground that consisted of a very hard lava formation. The prisoners had to break up the volcanic rock with hammers, and each time the hammer fell. showers of stone splinters flew off, some piercing uncovered portions of the men's bodies and embedding themselves like shell fragments in the POWs' flesh. Scratches developed into ulcers, and the ulcerations soon began suppurating. Very often, because of inadequate treatment and the lack of drugs, blood poisoning set in. Those afflicted were so run down to begin with that their bodies could not throw off the effects of the blood poisoning and their systems were unable to develop antibodies. As a result. they died.99

This second group of *Houston* POWs, like the first to leave Singapore, also worked on the railroad until it was completed and was transferred first to Thailand and later to Saigon. Existing rec-

ords show that one Marine from the detachment Houstonremained Batavia until April 1943, when he and other POWs were transferred first to one camp and then another within a period of several months. In June, the group to which this Marine belonged was transferred to Singapore, where it remained approximately a month loading Japanese transports. In July 1943, it was taken across the Straits of Malacca to the South Siak River and up it to the vicinity of Pakanbaru, approximately in the center of Malaya. Here the POWs were employed in construction of a railroad from the time they arrived until they were liberated.

Like the Houston Marines, the Marines captured in the Philippines found their captors neither compassionate nor gentle and their future existence a matter of doubt. It was questionable whether the American POWs would succumb first from malnutrition and disease, brutal and inhumane treatment, or death by execution. Initially, it appeared that any one or all of these factors would have an equal opportunity of depleting the ranks of the prisoners which General Homma's forces held.

Upon his removal from Manila together with other senior American POWs, Colonel Howard of the 4th Marines was taken to Formosa, arriving there at Karenko prison camp on 16 August 1942. Up to this time, Howard, General Wainwright, and the others had been accorded satisfactory treatment, except for an insufficient diet. Things quickly changed at Karenko, however, for they were all placed on a starvation diet here, forced to perform coolie labor, and suffered many personal indignities.

³⁵ Houston POW rpt, Sgt Charley L. Pryor.

In late October 1943, the group was moved to Japan, and moved again in November, this time to Manchuria via Korea. Howard's group finally was sent to Mukden, where it remained until liberated on 20 August 1945 first by an OSS team and then by a party of Russian soldiers.

At Camp O'Donnell on Luzon, the Corregidor prisoners learned the horrible details of the Bataan Death March from the survivors of that infamous episode. Approximately 2,000 Bataan men died before the POWs were shifted to Cabanatuan.

Here, conditions were slightly improved. The death rate of Americans at Cabanatuan continued at 40 to 50 daily. This situation prevailed until 16 January 1943, which was the first day in the history of the camp without a death. Colonel Beecher constantly complained to the Japanese about the ration. 100 Causing these deaths was a combination of malnutrition, disease, exposure, and the constant mistreatment by Japanese guards who found every POW fair game for their excesses. 101 The Japanese made no effort to furnish medical supplies, to establish a hospital, or even to alleviate the suffering of either Americans or Filipinos. Army and Navy medical personnel captured with the rest did their best under the circumstances, but in view of the limited resources available to them, their best was not good enough.

Sometime in December 1943 the ration issue was materially increased,

"Not so much due to my complaints," wrote General Beecher, "but due to a change of policy. We also received bulk Red Cross supplies, which were issued to the messes; medicine, food, etc. They saved our lives." 102

On the morning of 26 October 1942, 1,000 POWs hiked from the Cabanatuan Camp 1 to a rail loading point at Cabanatuan, were loaded into boxcars—80 men to each car—and transferred to Bilibid prison.

At one of the frequent train halts, a town about 30 miles from Manila, all the American prisoners received quite a surprise. A group of Filipino children tested the Jap guards on our boxcar and found out that they did not understand English. The children then sang, 'God Bless America.'103

After one night in Bilibid, the POWs were crowded aboard a coal-burning transport which carried them to Davao, on Mindanao, making stops at several other Philippine island ports along the way. Disembarking at Davao on the morning of 7 November, the prisoners began an 18-mile march to the Davao Penal colony. Formerly a civil prison, the Japanese had converted it into a POW camp. Conditions here were a distinct improvement over those experienced previously.

The Davao Penal Colony actually was a plantation of many thousands of acres. Before the war, it had produced all of the food required for the 2,000 inmates imprisoned there, and in fact shipped the surplus production to other Philippine prisons. Approximately 75 acres were devoted to banana trees, and a

¹⁰⁰ Beecher ltr.

¹⁰¹ 1stLt Jack Hawkins Rpt of Experiences and Observations, dtd 3Dec43, hereafter Hawkins rpt.

¹⁰² Beecher ltr.

¹⁰³ Shofner rpt.

large orchard contained papaya, citrus, avocado, and other tropical fruit trees. There were several hundred cows and water buffalo roaming about. The farm also had about 10,000 egg-producing poultry. In fact, there was plenty of food, but not for the POWs. Nonetheless, the prisoners found that their food here was better than that which had been received elsewhere in captivity, and they were issued rations of meat and fish once or twice a week. Rice, however, remained the staple item in their diet.

All officers and enlisted POWs were forced to work at Davao. Some of the projects to which they were assigned consisted of hauling gravel from a creek bed to a railroad siding, cutting logs in the jungle, building Japanese defensive positions, different farming chores, and prison housekeeping duties. Depending upon the work detail involved, the workday began between the hours of 0600 and 0800 and ended at 1700, with two hours for lunch.

Before Christmas 1942, a group of Davao POWs, consisting of Captain Austin C. Shofner and First Lieutenants Jack Hawkins and Michiel Dobervich of the 4th Marines and seven other American servicemen, began formulating plans to escape. Their primary aim was to reach Allied territory (Australia) to report the inhumane Japanese treatment of POWs. 104 The escape party was increased to 12 men with the addition of two Filipino prisoners who were to guide the rest to safety.

The would-be escapees spent two months accumulating necessary supplies and rations, which they cached at a spot outside of the prison camp. One aspect of the method of escape was solved by getting all members of the escape group on one or the other of two labor details which worked outside of the camp in close proximity to each other. On 14 March 1943, these men made a successful dummy escape run.

On 4 April, the day set for the actual escape, everything went according to schedule. At 0800, the work parties left the camp, headed for the direction of their work areas, and then doubled back to the rendezvous point, evading Japanese sentries. When they met at 0830, they uncovered their previously hidden supplies, and waited two suspense-filled hours within 300 yards of the Japanese barracks for their Filipino guides to arrive. These two men had been delayed for some minor reason by the enemy guards.

At 1030, the escapees quickly left the camp area. "It was a great feeling to be free again, and when we finally got started we literally flew through the jungle for the first hour," recalled Captain Shofner. 105 In their hurry and the guides' nervousness, the men missed the trail they were heading for. Fortunately, a heavy rain began falling and lasted all day, washing away the tracks they may have left. After three rainy days and two sleepless nights in a swamp, all the while plagued by voracious mosquitos, the men became increasingly exhausted. At 1730 of the third day, they heard some rifle, machine gun, and mortar fire and observed what appeared to be huts burning in the distance. They changed the direction of

¹⁰⁴ Ibid.

¹⁰⁵ Ibid.

their march away from this area.

On the fourth day, 7 April, the escape party headed in the direction of the previous night's firing, and upon arriving found evidence of a fight. Heading north away from the camp, about 10 kilometers beyond the scene of the fire fight, they arrived at an occupied house, whose inhabitants conducted the party to a guerrilla outpost at Longaog.

The 12 fugitives remained here several days, resting up and being treated to the hospitality and generosity of their hosts. At the outpost, they were given interesting information: the swamp that they had just crossed was infested with crocodiles. When the former prisoners told the local guerrilla commander of their plans to reach the east coast of Mindanao and to sail to Australia, he said that they would have to contact his superior, who was in control of the whole area and whose assistance was required to obtain the necessary equipment and guides for the trip.

A guide from this man, Captain Claro Laureta of the Philippine Constabulary, soon arrived to conduct the escapees on a two-day journey to Laureta's headquarters, where they met the guerrilla chieftain and detailed their plans and requirements. Laureta told them of some of the difficulties they might encounter in the long sea voyage and then informed them that a large guerrilla organization officered by Americans existed in the northwest portion of the island and that it had radio communication with Australia. Furthermore, he had learned that an American submarine recently landed and supplied the guerrillas.

Shofner, Hawkins, Dobervich, and the others discussed the relative merits of adhering to their original plan or hazarding a hike to the north over hundreds of miles of mountainous terrain, uninhabited except for tribes of savage headhunters, who "killed for the sake of killing." ¹⁰⁶ Laureta offered to send with the group an armed escort and two guides who had just recently returned from the north.

After they had agreed on this new course of action and all preparations for the trek had been made, the escaped prisoners and their escort left the guerrilla encampment on 21 April. They reached Medina, a town on the northwest coast of Mindanao, following a long, tiring, and dangerous journey. Here they were greeted by Lieutenant Colonel Ernest E. McLish, USA, who had been serving with a Philippine Army regiment when Corregidor fell. and had hidden in the mountains of Mindanao rather than surrender. After a period of hiding, he began organizing a resistance movement, which, when formed, became the 110th Division and subordinate to the 10th Military District, the senior command responsible for coordinating all guerrilla activity on Mindanao. Its commander Colonel Wendell W. Fertig, a U. S. Army reservist, who "had over 33,000 men on his rolls in February 1945, some 16,500 of them armed."107

While waiting to be evacuated from the Philippines by submarine, the

¹⁰⁶ Hawkins, Never Say Die, p. 135.

¹⁰⁷ Robert R. Smith, Triumph in the Philippines—The War in the Pacific—United States Army in World War II (Washington: OCMH, DA, 1963), p. 586.

former prisoners were asked to join the 110th Division to assist in directing guerrilla activities. On 11 May, Shofner was appointed a major and Hawkins and Dobervich made captains in the Army of the United States. Shofner became deputy chief of staff and assistant operations officer of the division, Hawkins became the division intelligence officer, and Dobervich, the supply officer. For nearly six months, they held these positions while, at the same time, taking part in the raids on Japanese garrisons on Mindanao. Finally, on 15 November 1943, the three Marines boarded an American submarine at Nasipit. Butuan Bay, Mindanao, which took them to Australia, and they reported for duty with United States forces eight days later.

Of the American prisoners remaining in the Philippine Islands, a group of approximately 350 was transferred at the end of July 1942, from Cabanatuan Camp 3 to Puerto Princesa, Palawan Island, where it was put to work constructing a Japanese airfield. The treatment of the POWs here was as brutal as that received by the men on the Death March. One of the three Japanese interpreters at Puerto Princesa was a small man who constantly carried brass knuckles and delighted in punching the prisoners in the mouth with them. 108

Another instance of Japanese cruelty to prisoners occurred when two Marines were caught eating a papaya they had picked in violation of a camp order. A Japanese cook saw them eating the fruit and decided to punish them himself. He broke the left arm of each man with an iron bar and then beat them about the buttocks with it. At another time, upon being told by a prisoner that the food was no good, this same cook threw a dipper-full of boiling tea on the man's feet. Although the prisoner jumped away, the liquid reached his ankles. Suffering third-degree burns and lacking adequate medical attention, his foot, as a result, healed slowly and became heavily scarred.

In January 1944, the Puerto Princesa prisoners received some Red Cross supplies, but the Japanese took out and kept all drugs and medicines, leaving only adhesive tape, gauze, and sulfa powder. It was presumed that this last item was left in the boxes because enemy medical personnel were ignorant of either its presence or use.

During one of the Allied air raids on the Palawan field, one POW had a large gash opened in his head by a flying rock which hit him. His side became paralyzed, his eyes crossed, and he appeared to have suffered a bad concussion. All that the Japanese offered in the way of medical aid was a supply of cotton. One of the doctors amongst the prisoners made some instruments for operating on the injured man to ease his suffering. Despite these ministrations, the man did not improve and remained a stretcher case, helpless and incoherent. Later, Japanese guards shot him while he was still on the stretcher.

As bad as conditions were at Puerto Princesa, they became increasingly worse after the American air raids, beginning in October 1944, seemed to indicate that friendly forces were un-

¹⁰⁸ Sworn statement of Sgt Douglas W. Bogue and PFC Glen W. McDole, signed and dtd 17Feb45.

doubtedly going to return to the Philippines soon. During the previous month, all Japanese guards at the camp were replaced by veteran combat troops, the POW food ration was cut, and 159 of the surviving Americans were returned to Manila. Once Allied bombings began in earnest, camp authorities took out their frustrations on the Americans by beating and starving them. In some cases, but not until after a few of the POWs were wounded in the first air raids, they were allowed to build shelters for themselves.

In anticipation of early liberation, the Americans at Puerto Princesa attempted to maintain a high degree of morale and to take whatever maltreatment came their way as best they could.109 The climax of the whole situation on Palawan came on 14 December 1944, when Japanese seaplanes operating from Puerto Princesa sighted an American invasion convoy in the Sulu Sea headed for Mindoro. Upon receiving this sighting report and believing that Puerto Princesa was the target for the landing, the Japanese camp commander prepared to carry out his orders to kill the prisoners remaining in his custody.

At approximately 1400 on the 14th, all of the POW working parties were returned to the prison compound and forced to remain in the immediate vicinity of their air raid shelters. These shelters were nothing more than trenches, each about five feet deep, and long enough to hold about 50 men.

There was a roof of some type overhead and a small entrance at each end of the shelter. Some men had constructed individual shelters of a similar type close to the barbed wire fence enclosing the compound and near the edge of a cliff which dropped to a beach some 60 feet below.

After the prisoners had been sitting near their shelters for approximately 30 minutes, two American P-38 aircraft appeared overhead, whereupon Japanese guards forced the Americans into their shelters. Immediately, some 50 or 60 Japanese soldiers rushed forward carrying light machine guns, rifles, and buckets of gasoline. They surrounded all of the shelters, and into the first one tossed a lighted torch followed by a bucket of gasoline; they repeated this in the other two. As soon as the burning and screaming prisoners ran out of the shelters, they were mowed down by the machine guns and rifles. Several wounded Americans. flames shooting from their clothes and bodies, rushed the Japanese and fought them hand to hand.

Prisoners in the shelters near the barbed wire fence without hesitation tore through the wire and scrambled down the cliff to the beach. Some 30 to 40 managed to reach the water's edge and began swimming across Honda Bay, towards the northern section of Palawan. Most of these men were shot by riflemen standing at the edge of the cliff overlooking the beach. Meanwhile, in the camp, the Japanese began throwing dynamite into the shelters to kill those prisoners whom the guards believed were still alive.

¹⁰⁰ CinCPac-CinCPOA Escape and Evasion Rpt No. 23, dtd 15Feb45, interrogations of Sgt Douglas W. Bogue, PFC Glenn W. McDole, and RM1 Fern J. Barta, USN.

One Marine managed to escape and hid in the rocks immediately below the bluff, where he remained all the while the butchery above him was in progress. After dark, and before enemy soldiers began patrolling the beaches, this man and four other survivors of the shooting and burning swam to the opposite shore. Reaching it, the five immediately plunged into the Palawan through which they wandered for five days and nights without food and water. escapees finally reached The Iwahig Penal Colony, where a thriving Filipino underground organization took them in, fed and clothed them, and then evacuated them to a point where an American submarine could pick them up.

Approximately 140 men died in the Puerto Princesa Massacre. Those who escaped learned later that, after all of the remaining POWs had been killed, the Japanese authorities had let it be known to Filipinos in the area of the camp that the Americans had all been killed in bombing raids by American planes. To ensure that this story would be the only one told, the Japanese camp authorities executed all of the Filipinos working at Puerto Princesa at the time. 110 Altogether, 23 Marines perished in the massacre.

Luckier, it appears, were the Hirohata prisoners, who were destined for a similar end. According to Ercanbrack:

Our Camp Interpreter, Mr. Tahara, was ... elderly (about 65) ... educated in the U. S. and professing to be a Christian. For the last 2 years of the war, he was increasingly friendly with me . . . and

often [asked] that if and when Japan lost the war [would I] give him a letter of some kind to prove that he had not, as an individual, been cruel to POWs. He aided us to the best of his ability, often helped us to deceive the . . . authorities to preclude punishment and, in general, tried to help us.

In 1944... Tahara came to me and advised 'I am very sorry—we must all die.' Tahara told me that orders had been issued by Tokyo which would require, the moment the first American set foot on Japanese soil, that all POWs be killed and that the camp authorities then commit suicide.

Shortly afterwards, the Japs began daily drills. A platoon of Japs would arrive at our camp from Himeji barracks (they were required to move on the double for the 11 kilometers), hastily set up their machine guns to completely encircle the camp and execute other maneuvers clearly indicating a plan they wished to execute without mistake. Their arrival, their maneuver, their critique, and their departure took place two or three times each week. The . . . authorities made mention that the soldiers were being trained to protect us from irate civilians who might wish to harm us if U.S. troops started to invade. On one occasion, I made a point blank statement to the [Japanese second in command], Sgt. Fukada, that it was regrettable that we should have to die after so long a term in prison camp—he agreed and stated he would have liked to have lived after the war was over, perhaps the country would some day be a good country again.

I believed that orders directing massacre of the prisoners had been issued and am still of that opinion.

I confided in only my senior Staff NCOs and drew up 'Plan A' for escape. The plan contemplated cutting the wires to Himeji (their phone line was buried and connected with Himeji barracks as a 'hot line'—Tahara had pointed out where the line could be cut), heading for the hills in squad units (our squads numbered about

¹¹⁰ Ibid., and sworn statement of Sgt Douglas W. Bogue, dtd 17Feb45.

60 men) and hiding out until we could contact friendly forces. I am quite sure we could have taken over the camp and made a break-out—but am very doubtful that we could have survived for long due to the proximity of Himeji where about 35,000 [Japanese troops] were garrisoned. Tahara obtained some maps of the surrounding country (rather melodramatic at this time—but I had the control map sewn into my shoes by Cpl Ward USMC who was camp cobbler) and, with the NCOs we held 'command post exercises' frequently to perfect our break-out plan. Tahara, of course, was to go with us.¹¹¹

Fortunately, the Japanese plan was never implemented.

Another shocking incident involving Marine POWs as well as prisoners from the other services occurred in late 1944. Early that year, the Japanese high command apparently realized that it would be unable to retain its hold on the Philippines, and it gave orders for the evacuation of Japanese nationals and the remaining POWs in the islands to Japan. Some of these POWs had been brought back to Manila in mid-1944 from the Davao Penal Colony. Early in October 1944, the Japanese authorities began bringing in the prisoners from other outlying areas, collecting them all at Bilibid Prison.

A majority of the men were in fair physical condition when they arrived in Manila, but after a 60-day starvation diet, they were all in very poor health for an impending sea voyage. On 13 December, they were formed up into a column of 100-man groups and marched to the Manila docks. Along the way, "People lined the streets to see us pass and many gave us 'V' signs when they

thought the Jap guards weren't watching them." 112

When the prisoners arrived at the docks, they saw that Manila Bay was glutted with the hulks of Japanese ships sunk in American air raids. A total of 1,619 POWs were herded aboard the *Oryoku Maru*, a relatively new passenger vessel of approximately 10,000 tons. Also boarding the ship were 2,000 Japanese sailors whose ships had been sunk, and about 3,000 Japanese women and children. By 1800, all of the prisoners and the rest of the passengers had been crowded into all available space; the POWs, jammed into the holds "at bayonet point." 114

After the POWs boarded the ship, Japanese guards attempted to lower food and water to the men in the holds, but owing to the confusion and the crowded conditions, few men got rations that night. The holds were stifling, hot, crowded, and lacking in sanitary facilities, except for a number of two-gallon wooden buckets, which were inaccessible to most of the prisoners. As a result of the cumulative effect of these conditions, several men went berserk that night, and killed a number of their fellow POWs. Other prisoners suffocated. Among this number was Lieutenant Colonel John P. Adams, the former commander of the 3d Battalion, 4th Marines. Some of the men became so

¹¹¹ Ercanbrack ltr 1966.

¹¹² Personal Diary of LtCol Roy L. Bodine, Jr., DC, USA, p. 7. A copy of this handwritten diary was introduced into evidence in the war crimes trial of General Tomoyuki Yamashita in Manila following the war.

^{113 &}quot;I know the exact figure because the roster was turned over to me." Beecher ltr.

¹¹⁴ Ibid.

crazed by thirst, they even drank their own urine and cut their wrists to drink their own blood. About 15 prisoners failed to survive the first night.¹¹⁵

Colonel Beecher asked Toshino, the guard commander, to evacuate the prisoners that night, but "an attempt to go up a ladder to go... on deck resulted in a guard shooting into the hold." Beecher "pointed out to the interpreter who was the go-between to Toshino that we would surely be bombed in the morning." 116

Early the next morning, in company with six or seven cargo vessels, a cruiser, and a destroyer, the Oryoku Maru steamed out of the harbor and up the coast of Luzon. At approximately 0800, U. S. Navy aircraft spotted the convoy sneaking up the coast, and sank all ships except the cruiser, which hightailed it back to Manila, and the Oryoku Maru. The prisoners in the holds hugged the bulkheads in an attempt to escape the shell fragments and bullets which ricocheted through the open hatch, but a number of the POWs became casualties. The attack continued throughout most of the day. At 2200 the POW-laden vessel limped into Subic Bay. The Japanese then removed the women and children and landed them at Olongapo. Next, the sailors left, swimming the 500-800 yards to the

beach because all of the remaining life rafts and boats had been riddled in the air attacks.

The POWs were not evacuated until the morning of the 15th and at the exact time that Navy planes resumed the attack on the ship. One bomb dropped directly into a hold, killing many of the trapped prisoners. The men who attempted to climb up the ladders to the deck during the attack were shot to death by the Japanese guards. Finally, at 0900, the prisoners received word to evacuate the ship as best they could. This they did, leaving behind all of their meager belongings, including clothes and shoes, on the ship.

Just after the POWs evacuated the ship, "a flight of four planes came in on a bombing run. The leader apparently recognized the fact that we were American prisoners. He waggled his wings and the planes did not drop their bombs. Thus, we were spared many more casualties." 117

Many of the POWs drowned while swimming ashore, as the two days and the night aboard the ship had drained them of what slight physical strength they might have had. On the beach, the Japanese guards had set up and fired machine guns to mark the boundaries of the zone in which the prisoners were to come ashore; anyone carried outside of that zone by the tide or current was shot at. Only 1,200 of the original group of 1,619 survived the ill-fated trip. A total of 21 Marines was killed.

Once ashore and rounded up, the POWs were marched to the tennis court of the old Marine base at Olon-

US v Toshino et al (POW, WWII, Philippines File). Toshino was the commander of the guards charged with escorting the prisoners to Japan. He and another guard were sentenced to be hanged for what later happened to their remaining charges; the rest of his men were sentenced to imprisonment for periods varying from 10 to 25 years.

¹¹⁶ Beecher ltr.

¹¹⁷ Ibid.

gapo, and it seemed to many of the Marines in the group who had been stationed here in prewar days that their lives had now gone full circle. The POWs sat in the wire-enclosed court from 15 to 21 December without protection against the elements. For two days they received no food whatsoever, and at no time did the Japanese give them either medical supplies or treatment. Toshino told Colonel Beecher "that there was no rice available." But Beecher noted that although this "was true during the first day but not thereafter, I could not prevail upon him to feed us." 118 On the 21st and 22d the men were loaded on trucks and taken to San Fernando, Pampanga, approximately 22 miles away. Half of the group was put in a schoolhouse, and the other half in a theater. Here they were permitted to cook an issue of rice and given an adequate supply of water.

On the 21st, Colonel Beecher and the POW doctors were ordered by the Japanese to pick out 15 men who were in the worst physical condition. These individuals were to be sent back to Manila where they could be treated properly. At 1900 on the 21st, the 15 men—one of whom was Lieutenant Colonel Samuel W. Freeny, Beecher's former executive officer—were put on a truck, driven two miles to a nearby cemetery, and beheaded.

The prisoners were moved once again, this time by train in crowded boxcars, in a 17-hour journey with neither food nor water. This trip was to San Fernando, La Union, a port city on the west coast of Luzon and slightly north of

Lingayen Gulf. Ten men did not survive the journey. The others remained here for two days before they were crammed aboard two ships on 27 December, at which time they began what can only be described as a hell voyage. In the four day period en route to the port of Takao on Formosa, they were furnished an extremely inadequate supply of food and water. The conditions in the holds of the two ships, the Brazil Maru and the Enoura Maru, both indescribably filthy. were such that the POWs were reduced to living an animal-like existence in a dank, dark, and fetid atmosphere that beggars the imagination. As the vessels approached Formosa, the weather grew colder, and the suffering of the POWs increased apace.

When the ships arrived at Takao, all of the prisoners were crowded aboard the *Enoura Maru*. If, as the records indicate, there were only 350 POWs on the other ship, and discounting the approximate number of men who may have died prior to and immediately following the second departure from the Philippines, it would appear that the *Enoura Maru* then was loaded with more than 1,300 prisoners. They were crowded into two large holds of the ship, and forced to remain there for the entire 11 days it lay in the port of Takao.

Over 400 prisoners were killed on their ninth day in the Formosan harbor when American aircraft bombed the area and hit the unmarked ship. Colonel Beecher asked that doctors and medical supplies to aid the wounded be sent aboard. For two days the Japanese authorities left the POWs in the after hold—which was the worst hit—with no attention whatsoever. Eventually, the dead were taken

¹¹⁸ Ibid.

out in cargo nets, and a doctor boarded the ship, "but did not even go into the after hold." 119 In addition to those killed, many others were wounded. A number of men succumbed en route to the port of Moji, on the island of Kyushu, when the trip to Japan resumed. After the bombing raid, the healthy, the sick, the wounded, and the dying were again transferred to the Brazil Maru for the voyage north. To evade Allied planes and submarines, the ship headed for the China coast, following it until nearing Shanghai. The civilian master of the vessel wanted to put in there to obtain food and clothes for the POWs, but he was overruled by the Japanese guard commander. Approximately 30 to 40 prisoners died daily from the cold, starvation, and lack of water during this part of the voyage. The other POWs stripped the corpses of their clothes before the bodies were hoisted from the holds and thrown overboard without even the pretence of a burial service.

Moji harbor was reached on 29 January 1945; only 470 prisoners had survived the trip, and within 30 days after their arrival in Japan, nearly 300 more died in the various camps and hospitals to which they had been sent. Between 25 and 29 April 1945, the hapless remnants of the original group of 1,619 prisoners were sent to prison camps in Korea, where they were liberated at the end of the war.

Japanese ships carrying American POWs were sent from the Philippines in increasing numbers in the last half of 1944, and like the ships mentioned above, these too were attacked by Ameri-

can aircraft and submarines with a resultingly high loss of life amongst the prisoners. Existing records indicate that 184 survivors of the 4th Marines died under these circumstances. Attacking pilots had no way of knowing what cargo the Japanese ships were carrying. On the other hand, submariners very often attempted to pick up survivors of ships they sank. It is not difficult to imagine the horror and the heartbreak of the subs' crews when they discovered that the men they had rescued were emaciated and dying American POWs.

The American invasion occurred before the Japanese were able to evacuate all of the prisoners they held in the Philippines. General MacArthur, extremely anxious about the fate of the American civilians and military personnel imprisoned in jails and camps in Manila and elsewhere in the islands, directed his commanders to bend every effort to liberate these people. As a result of this order, Army units mounted special operations keyed to retrieve the prisoners from the enemy. On 3 February 1945, troopers of the 1st Cavalry Division crashed through the gate of Santo Tomas prison in Manila, where some 3,700 Americans had been interned. Later that evening, another 3.767 prisoners were freed from Bilibid Prison. Marines were among the POWs liberated in both groups; in addition, some of the men recovered at Cabanatuan were also survivors of the 4th Marines. The remainder of the surviving members of the regiment as well as other Marines who had been captured elsewhere were still suffering and starving in prison camps in Japan, China, Korea, Formosa, and other isolated areas in

¹¹⁹ Ibid.

MARINE POWS 779

Southeast Asia, and waiting for their day of liberation.

RECOVERY

Through the various diplomatic channels discussed earlier and based on the reports of men who had escaped from prison camp, the Allied powers had amassed a fairly accurate, if not altogether complete, picture of where and under what conditions their nationals were being held captive. The anxiety of American officials and their determination to liberate the POWs as soon as possible was heightened by their knowledge. Accordingly, they prepared contingency plans for the recovery of Allied military personnel, who were dubbed Recovered Allied Military Personnel (RAMPs) in these plans.

Meanwhile, as the intensity of American air raids over the Home Islands stepped up in 1945, and carrier planes and bombers zoomed over the prison camps in increasing numbers, morale of the POWs rose accordingly. Now and then in little ways, the Japanese guards indicated to the prisoners that they knew Japan had lost the war and that the end was not too far in the future. The appearance of Allied aircraft over Japan did not always work to the favor of the prisoners, for in some cases when areas near the camps were bombed, the guards took out their resentment and frustration by beating their captives. In a few cases, POW camps, which never were marked as such by the Japanese, were bombed by American planes.

On one of these attacks, in April 1945, Osaka was raided by B-29s the

day after the death of President Roosevelt. The primary target in this raid was the dock area, where the Guam prisoners worked daily. When the bombs began falling, the Marines were herded into a brick and wood warehouse at the edge of the harbor, and once they were in this building, the steel doors were slammed shut and barred from the outside. Soon some incendiary bombs landed on the roof of the fire trap and set the building ablaze. Climbing up a wall of human bodies to reach a small ledge at the base of the rafters, one Marine managed to break a window and drop the 20 feet to the street outside. He then grabbed an iron bar that was close by, and pried the warehouse door open. At the end of an hour, when the raid was over, the POWs marched back to Osaka Prisoner of War Camp 1, and all that they found of their former barracks was the cinder foundation. 120

Two hundred of the prisoners from this camp were moved approximately 50–60 miles northwest of Osaka to Notogawa, a small village on the western banks of Biwa-ko, the largest lake in Japan. Other men from the Osaka camp were moved elsewhere to makeshift camps away from the city. The work at Notogawa was hard and did not provide the kinds of opportunities for looting and easing the lot of the POWs as their jobs in unloading cargo ships in Osaka harbor had.

The only bright spot in the monotonous and tiring days at Notogawa was the large formations of B-29s and carrier planes which, with increasing frequency, appeared overhead. Despite the

¹²⁰ Boyle, Yanks Don't Cry, pp. 196-199.

threat of frenzied beatings and deadlier punishment, the POWs cheered on the American planes as though they were at a football game and the aircraft were the players on the field.

Following the dropping of the atomic bomb on Hiroshima, Allied prisoners became aware of the fact that something spectacular had taken place. One day a Japanese noncommissioned officer tried to question Major Boyington about the bomb. It was beyond the ability of the Japanese to explain what had happened and beyond the comprehension of the American to accept that just one bomb could have caused all of the damage and deaths about which he was told.

For most of the prisoners in Japanese camps, the end came suddenly and without warning. One day they were under close guard and subjected to all forms of harassment, and the next, all was quiet, and they were given food and medicine, which up to that time had been withheld from them.

A Guam Marine remembered:

The August sunlight slowly brightened the room and one by one the men awoke, grumbling to themselves as they went outside to the wash rack. The mess cooks came back, lugging the buckets, and ladled out the rice and soup. We ate in silence. It was unusually quiet; it seemed as if the last spark of our energy had been burned out during the excitement of seeing our Navy planes so close to us.

We finished eating and waited for the work whistle to blow. A half hour passed and still we waited. Slowly, the time crept by, and the odd silence gripped the barracks, a silence so heavy I felt I could reach out and grab a handful of it. Still no whistle, no shouting guards.¹²¹

Finally, one of the men in the barracks got up from the table, opened the door, and went out to see what had happened. The rest of the prisoners followed him, and saw the POWs in the other barracks looking out of their windows. Those who had gone out discovered that:

The big, heavy inner gate that separated us from the guard shack and the outside gate was locked, but the soldiers who usually manned the sentry boxes overlooking the inner compound were not at their posts.

Then, slowly, it dawned on us. The war was over. Somehow, somewhere, it must have ended. 122

The men at the Hirohata camp were told on 15 August that because there was a lack of raw materials at the mill in which they had been working, they were not required to report there. Informally, the pro-American interpreter said that the war was over. On the 27th, the POWs painted the letters "P. W." on all of the roofs of the camp buildings,123 and later that same day four carrier planes flew over with a supply drop. Three days later, B-29s dropped food and clothing to the men. Sergeant Ercanbrack, the senior man at Hirohata. arranged for a flag-raising ceremony on 2 September, and using parachute silk and the red lining from the barracks black-out curtains, devised American and British flags. The Japanese colors were struck that day, the National

¹²¹ Boyle, Yanks Don't Cry, p. 213.

¹²² *Ibid.*, p. 214.

¹²³ When the Japanese received instructions to paint these letters on the roofs, the men at Hirohata had a problem, ". . . there was no yellow paint. . . . Marine/Japanese ingenuity solved that—we used white paint and tinted it with every can of curry powder on hand. Did not look bad, either." Ercanbrack ltr 1966.

MARINE POWS 781

Colors and the Union Jack were raised, and the camp superintendent surrendered his command.¹²⁴

In northern Hokkaido, where Major Devereux and other Woosung prisoners had been taken to join some Australian officers captured at Rabaul, it was not known that an atomic bomb had been dropped. Also at this camp were some British soldiers, one of whom cryptically told Devereux that "We're having a bowl of caviar tonight," and another officer was told, "Sir, Joe is in." 125 In this manner, it was learned that Russia had entered the war against Japan. Following this news, the guards began treating the prisoners with kid gloves. On 14 August, all of the Japanese in the camp gathered at the main office to listen to a radio broadcast, which appeared to have been an official announcement of some kind. When it was over, all of the Japanese appeared stunned; they had just heard that their country had sued for peace. None of the prisoners were told, but they were informed that there would be no need for working parties the following day. All rations were increased and little by little the restrictions were relaxed.

Even before the surrender ceremony on the USS *Missouri* in Tokyo Bay, the Allied forces began implementing the plans they had prepared for the liberation of the POWs. The Allies were faced with the difficult task of supplying the prisoners in widely scattered camps with food, clothing, and medical supplies until the men could be evacuated. Although

evacuation proceedings were not to begin until after the surrender document had been signed, Admiral Halsey ordered the commander of Task Group 30.6, the organization assigned the mission of liberating, evacuating, and giving medical assistance to POWs in the Third Fleet area of responsibility, to begin emergency evacuation of prisoners in the area of Tokyo Bay.¹²⁶

In the period between the inception of this task group on 15 August and the beginning of actual evacuation operations on the 29th, Commodore Rodger W. Simpson, Commander, Task Group 30.6, had organized and trained special medical and communications units and small landing forces. Prior to this time, in preparing his plans, Commodore Simpson had made extensive use of the detailed information of POW camps acquired from carrier plane visual and photographic reconnaissance and material derived from other intelligence sources.

The plan developed for evacuation activities had two phases. One, "Operation Spring-Em," was to cover the evacuation of prisoners in and around the Tokyo Bay Region. Included in each of the forces to be employed in this phase was a company of Marines which was set to act as the security element. This unit was to spearhead the landing and to act as military police to ensure the orderly and unopposed activities of the evacuation party. The second phase of the operation plan, called "Jail Break," provided for the evacuation of POWs in areas east of the 135th meridian, and those parts of Japan not easily acces-

¹²⁴ Ercanbrack ltr II. There were also Commonwealth prisoners at Hirohata.

¹²⁵ Devereux, Wake Island, p. 237.

¹²⁶ See pt IV, chap 1, p. 484, above.

sible from the initial areas of occupation.

On the 29th, the task group proceeded up Tokyo Bay and anchored off Omori. The task group commander with medical and evacuation parties loaded in LCVPs, and with the assistance of an air spotter overhead in a TBM from the carrier USS *Cowpens*, headed towards the beach and Omori Camp 8. As the evacuation team neared the shore:

The appearance of the landing craft in the channel off the prisoner of war camp caused an indescribable scene of jubilation and emotion on the part of hundreds of prisoners of war who streamed out of the camp and climbed up over the piling. Some began to swim out to meet the landing craft. After some difficulty in being heard, the prisoners of war were assured that more boats would be coming and that they should stand steady for an orderly evacuation, and that the liberation party wanted to go immediately to those who were ill and extend medical assistance and evacuate them first.¹²⁷

Commodore Simpson learned from the senior POW officer that there were many seriously ill prisoners at the Shinagawa hospital camp. The party that went to this place later reported that "it was an indescribable hell hole of filth, disease, and death." ¹²⁸

By the early morning of 30 August, all of the men at Shinagawa together

with the entire prison population at Omori had been evacuated. Each POW was taken on board the hospital ship USS Benevolence and put through a clearing and examination process. This procedure, which most of the prisoners liberated from Japan experienced before their trip home, involved a bath, medical examination, and an issue of clean clothes. They were then fed and afterwards filled out a mimeographed form which requested information about camp conditions and instances of brutality. Following this, the RAMPs were assigned to a bed in the hospital ship, or, if ambulatory, transferred to billets on an APD alongside of the AH. During the night of the 30th, the CTG 30.6 staff evaluated the mass of information it had received from the RAMPs about the location of other POW camps. As a result of this intelligence, the evacuation unit was divided into two separate groups in order to expand overall operations.

A conference was held at the Yokohama headquarters of the commander of the Eighth Army on 1 September, when Admiral Halsey agreed to coordinate Third Fleet evacuation operations with those of the Eighth Army Recovered Personnel Officer. Once this joint program had begun, and both ships and personnel were assigned to various areas coming under the cognizance of the two major commands, all means of transportation—both Japanese and American—were to be employed to evacuate the POWs.

Without the outstanding assistance of members of the Swedish Legation, the Swiss Legation, and the International Red Cross, in arranging train schedules

¹²⁷ CTG 30.6 AR, dtd 22Sep45, Subj: Covering Evacuation of POW during period 29Aug-19Sep45 (OAB, NHD).

p. 20. It is interesting to note that two members of the Swiss Legation in Tokyo visited the camp on 19 February 1945 and gave it a fairly favorable report. MID, WD, Extracts of POW Camp Information Rpt No. A-P 85, dtd 17May45, in USAF Japanese Prison Camps 1943-45 File No. 142.7511 (ASI (HA), Maxwell AFB, Ala.).

MARINE POWS 783

and in furnishing information on the location of POW camps, the composition of the occupants, and their general condition, the success of this joint venture would have been less than it was. The United States assumed the responsibility for the evacuation of all liberated prisoners and civilians from Japan to either Manila or Guam, and from Guam to the States, using both surface and air transportation. Commonwealth POWs, with the exception of Canadian servicemen, were to be transported from Manila to their destination in British vessels. Canadian ships carried their own nationals home.

At the same time that Allied prisoners were being liberated in the Tokyo-Yokohama area, steps were being taken to evacuate the men from camps located in Manchuria, Korea, North and Central China, Formosa, and the outlying sections of the Home Islands. The authorities responsible for taking steps to recover these other POWs estimated that it would take 30 days to get them all, and further recognized that to save many of the critically ill, prompt and adequate supply of these camps by air drops was essential. The air supply task was shared by Marianas-based B-29s and FEAF aircraft located on Okinawa. After the program had begun, the Twentieth Air Force became responsible for its functioning.

In planning these activities, the most difficult problem that arose was determining the exact locations of the camps to be supplied. Although some lists had been compiled, there was little assurance of their accuracy. At first and until 27 August, the only basis on which the Twentieth Air Force could prepare its


plans was a document entitled the "Black List," which had been issued by the Headquarters, United States Army Forces, Pacific, and a similar CinCPac-CinCPOA publication. Not only were these lists incomplete, they were inaccurate as well because, during the wholesale bombing of Japanese coastal areas in the last months of the war, the POWs had been removed from many of the camps listed.

One of the surrender conditions imposed upon the Japanese was the requirement that it furnish General Mac-Arthur a complete list of the names, locations, and populations of all POW camps in existence under Japanese control, and that all such camps be clearly marked. On 27 August, the first such list, the "Yellow List," was made available and it contained a total of 73 camps. Before the supply drops could take place, however, the camp locations had to be verified. Two days later, the 314th Bombardment Wing on Guam began the first of a series of reconnaissance flights, which took its planes over the islands of Honshu, Shikoku, and Kyushu. Planes of the same wing flew over Hainan, Peiping, Hong Kong, Shanghai, and Mukden on 31 August. These flights verified the existence and location of 57 additional camps.

From 27 August to 20 September, AAF aircraft flew 900 effective sorties over 158 POW and civilian internment camps, dropping supplies. After the first three days of operations, the planned altitude of 500 to 1,000 feet for dropping the supplies was found to be too low for efficient operation of the cargo parachutes. As a result, the air crews were directed to release the paradrops at alti-



SHADOW of a B-29 on a supply-drop mission passes over the POW camp at Nagasaki. ($USAF\ 58504$)



AMERICAN AND BRITISH POWs (r.) raise their nations' colors over the camp at Hirohata. (Photograph courtesy of CWO Earl B. Ercanbrack)

785

tudes above 1,000 feet in order that the chutes could function more effectively, avoid casualties among the prisoner personnel, and prevent the destruction of the bundles of supplies.¹²⁹

Various other factors reduced the effectiveness of the B-29 supply drops to the POWs. The B-29 crews had no previous experience in this work and there was no time for them to test supply drop techniques before the missions began. Because there was such a short supply of cargo parachutes, they were used only for dropping food and medicine containers; the other bundles were dropped free.

The B-29s had accurately located the warehouse in Osaka where the POWs from Guam and elsewhere had been imprisoned. The men soon had plenty of food and medicine and wore the new clothes included in the supply drops. These prisoners found the food drops exciting and it seemed to them that the plane crews in each of the aircraft were trying to outdo the others in seeing how close to the ground they could come. One group of POWs saw "a big Superfortress dip in for an air drop and watched it level off not over 50 feet from the ground, dipping even lower as it roared straight for the building we were standing on." And then to their amazement, the B-29 approached "with breathtaking speed, then, at the last second, it lurched upward, swooping to within ten feet of the roof's edge, and the thundering noise almost shook the warehouse apart" as the men fell flat. 130

Some of the air drops also brought death as the heavily loaded pallets hurtled from the sky. The parachutes were not always big enough to hold the heavy loads, and as they collapsed, the food pallets and steel drums rained down and exploded like bombs when they hit the ground. Major Boyington remembered heading for the nearest air raid shelter when the drops began. In his camp, three or four prisoners were hit and killed by the parcels dropping from the sky. Many of the loads went right through ramshackle roofs of the POW barracks.

One such instance was recalled by Sergeant Major Robert R. Winslow, a Wake Marine, who was in a camp at Naoetsu—on the northwest coast of Kyushu—on V-J Day. Upon receiving news of the end of the war, Winslow reported:

... we took over the camp, set up an MP force, and actually ran liberty details into town. Some of our hale and hearty survivors spent some time futilely searching the vicinity for our former guards and Camp Commander, who had mysteriously disappeared. . . . After about two weeks we commandeered a train and traveled to Tokyo where we were met by the occupation forces. 131

At the Hokkaido camp:

A day or two after the Japanese surrendered, the officers were informed. Immediate steps were taken to send officers to the other camps, locate Marines and see that discipline was maintained. Radios were provided and food brought in. An announcement was made over the radio directing POWs to identify POW camps in such a manner as to be seen from the air and to remain there until U. S. teams arrived to evacuate the ex-POWs. About

¹²⁰ Twentieth AF TacMissionRpt, Subj: POW Supply Missions, 27Aug-20Sep45, n.d. (ASI(HA), Maxwell AFB, Ala.).

¹³⁰ Boyle, Yanks Don't Cry, p. 232.

¹³¹ Winslow ltr.

three weeks after the surrender a team arrived in the area, a trainload of exprisoners was transported to Chitose and flown out (to Atsugi). 132

At the same time that these activities were under way and after the surrender instrument had been signed, a Fifth Fleet delegation conferred with SCAP authorities regarding the evacuation of RAMPs from southern Japan. The plan agreed upon called for the Eighth Army to extend its evacuation operations west and to evacuate POWs through Osaka to Tokyo until relieved by Fifth Fleet and Sixth Army units. Similar to the joint program established by the Third Fleet and the Eighth Army, the other two major commands organized two evacuation groups comprised of landing craft, truck companies, hospital ships, Army contact teams, and Navy medical units. The ports of Wakayama and Nagasaki were to be employed as evacuation centers for all of western Japan. Though the responsibility of delivering RAMPs to these two ports belonged to the Army. the mission of medical examinations and processing became a Fifth Fleet function.

Repatriation began at Nagasaki on 11 September. A medical examination and processing station was set up in a large dockside warehouse, and the hospital ship *Haven* was tied up at the dock to serve as a screening hospital. It also provided the processing station with steam, hot water, general utilities, and food.

A total of 9,061 RAMPs was evacuated from Nagasaki; of this number 685 were stretcher cases or patients so

weak they required hospitalization. The remainder were ambulatory troop passengers, who, after arriving at Okinawa, were flown to Manila in C-46s for further transfer to the United States. By 22 September, the evacuation of POWs from Nagasaki was completed.

Operations at Wakayama began on 14 September. Because of the excellent port facilities in this city and the fact that it was a rail center, all RAMP processing was completed here by the next day. A total of 2,575 men was handled this quickly. Only a handful of the prisoners were civilians; the rest were military personnel from camps in the Hiroshima area. These POWs had been captured on Guam, Wake, Corregidor and Bataan. There were also Australians taken in Java, Dutch from Sumatra, and British from Singapore and Hong Kong.

At all the stopping-off places of the homeward-bound RAMPs, everything possible was done for the comfort and well-being of the returning former POWs. On Okinawa, the 2d MAW commander recalled:

General 'Vinegar Joe' Stilwell . . . took a personal interest in them and made many inspections to ensure that their every want was taken care of.

For example, I had a request from him one day to send planes of different types over their barracks to perform maneuvers, etc., for such an exhibition had been requested by the POWs. Shortly after I had complied with the request, he called me and asked me to tell my pilots not to do quite such a good job, for one had just hit the flagpole. Luckily, no one was killed, and the plane was damaged but slightly! 133

¹³² Tharin ltr.

¹³³ LtGen Louis E. Woods ltr to Hd, HistBr, G-3 Div, HQMC, dtd 19Oct66, hereafter Woods ltr II 1966.

MARINE POWS 787

It is difficult in the extreme to describe or to plumb the depths of the emotions and the attitudes of the former POWs at the moment of and following their liberation. Considerable literature concerning prisoners of war and prison camps has been published since the end of World War II. Despite the close attention to detail in the almost day-today accounts appearing in these works, they could not provide the essential spirit or the feelings of the men when they had learned that the war was over and that they were to go home, because most were published long after the actual date of liberation. For the most part, news of the end of the war was anticlimactic and to many of the prisoners, it seemed that they were emerging from a bad dream that had lasted much too long. Others, concerned about their homes and families, could hardly wait to send messages to their loved ones, stating that they were safe and well. For still other former prisoners, liberation was a moment of triumph, a time for which they had waited so long, when they could inflict just retribution on the men who had kept them in such abject captivity.

One former prisoner stated:

It's not pleasant to recall the humiliation, degradation and endless days of monotonous drudgery, and looking back on it now the whole experience has an unreal aspect as though it may have happened to someone else and I read about it somewhere. I suppose it's human nature to suppress unpleasant memories and there are very few bright spots to remember from 44 months in prison camp. 134

On the other hand, there is considerable evidence to indicate that in some

prison camps the life of the prisoners was not a continuous hell on earth. As the former commander of VMF-211 has written:

True, there were some tough times and rough times and hungry times for all of us. But there were also times, at least in some camps, when a man could laugh heartily at a truly humorous incident or situation. And there were even times—short times, I grant—when a man could almost enjoy life if only he would try. Too . . . broader recognition [should be given] to the really surprising number of Japanese who went far out of their way, and even risked their own safety, to make things a little better for the prisoners. 135

Yet, there are few indications that the Japanese guards and camp commanders were punished other than as a result of sentences handed down after the war crimes trials. Although the POWs could have resorted to mob violence and killed their brutal captors, they did not. Summed up, the general attitude of the former prisoners was that if they themselves punished the Japanese in a manner similar to their treatment in prison. then they would have descended to their former guards' level of inhumanity. This reaction was enough to deter the most bitter POW from venting his pentup hatred on the men who had forced him to live under conditions that very often were not fit even for the lowest forms of animal life.

Some prisoners encountered kindly guards, men who would keep them informed of the true course of the war and relate how Japan was being defeated on all fronts. Other Japanese would slip the POWs extra rations or

¹³⁴ Winslow ltr.

¹³⁵ Putnam ltr.

cigarettes or medicine. These individual acts of charity and mercy shone like rays of hope in a dark sea of despair, and often sustained the lagging morale of prisoner groups.

A question that remains for the most part unresolved to this date is why the Japanese treated prisoners of war as they did in World War II. A partial explanation for the initial treatment of Americans taken in the Philippines may rest in the fact that the Japanese forces were woefully unprepared to handle the unexpectedly large number of men they had captured. This may in some small way answer the question of why there was a Bataan Death March. But what of the treatment meted out to POWs after this period, after the enemy had consolidated his hold on the islands and he could establish some sort of prison camp administration? Why were the prisoners so brutally and miserably handled? There seems to be neither rhyme nor reason for the treatment of POWs in camps in the Home Islands and elsewhere or for the subhuman conditions in which some of them were forced to live.

It was noted earlier in this appendix that all Allied POWs were subject to military regulations normally imposed on Japanese Army recruits. In essence, the regulations were harsh, restrictive, and demanding of immediate obedience. Viewed in this light, the Japanese treatment of POWs is somewhat more comprehensible, for life in the Japanese Army reflected the authoritarian and strict society from which it was derived. The basic philosophy underlying the way of the military was the Samurai

code of Bushido—the "way of the war-rior."

For centuries this rigid code had affected every aspect of Japanese life and all classes were bound to respect its dictates. Although *Bushido* supposedly governed the conduct and mores of the warrior and aristocratic classes alone, actually this philosophy permeated down to the lowest stratum of Japanese society. It is for this reason, perhaps, that even the lowest-ranking Japanese soldier emulated his superiors in the beliefs that to become a prisoner was the ultimate disgrace, and those who became prisoners should be treated severely.

A vital concept in the warrior's code was that suicide was preferable to capture. The general inability of American forces in the Pacific to take Japanese prisoners indicates to a degree that the average Japanese soldier firmly believed in this code. Furthermore, he was told that it was a criminal act, punishable by death, for him to fall captive. "The disgrace of becoming a prisoner was so great that Japanese troops considered it a duty to kill their own wounded rather than to permit them to be captured." 136 This uniquely Japanese attitude became part and parcel of the treatment accorded Allied POWs. If the Americans were not ashamed of having surrendered a fact which the enemy found difficulty in comprehending—then it was the duty of the Japanese Army to forcibly remind the Americans of their disgrace, their dishonor, and their lowly status.

It is difficult to assess what the effect of prolonged imprisonment was on the

¹³⁶ Stanley L. Falk, Bataan: The March of Death (New York: Norton, 1962), p. 231.

MARINE POWS 789

Marine prisoners. Some of them were broken in body and spirit at the time of their liberation, and a number of them died shortly after from the results of the treatment they had received. Other men, in much better condition, were either discharged from the Marine Corps or returned to duty in an active status. Perhaps the best indication of the frame of mind of most Marine returnees was found in the reminiscences of Lieutenant General Louis E. Woods, who, in August 1945, was the senior Marine officer on Okinawa, where many of those being evacuated by air stopped for a brief time. General Woods recalled:

Inasmuch as the Army authorities were handling all arrangements, I did not bother them [the former Marine POWs] unless they especially asked to see me. I did have a goodly number of officers and men detailed to be with them and help in any way

possible. The only requests I ever had were for Marine Corps ornaments for all and some small American flags.¹³⁷

Amplifying this, General Woods later wrote:

When I received word that the POWs wanted ornaments, I tried to get them from our source of supply on Okinawa. Imagine my surprise when I was told I could not have 500 of them. When I asked why not, I was told by the Quartermaster that if he gave me 500, he would have none left on his shelves. (You see Quartermasters haven't changed much since 1776). So I went back to my Headquarters and took all the Marine ornaments from the personnel of one of the Aviation Groups. 138

It was in this spirit that Marine RAMPs returned to the Corps and were welcomed back by other Marines of all ranks.

¹³⁷ LtGen Louis E. Woods ltr to Col William P. McCahill, dtd 29Aug65.

¹³⁸ Woods ltr II 1966.

Bibliographical Notes

This history is based principally upon official Marine Corps records, *i.e.*, the reports, diaries, journals, orders, plans, etc., of the units and commands involved in the operations described. Records of the other Services have been consulted and used when they pertained to the actions with which this book is concerned. On matters pertaining to activities and decisions at high strategic levels, the authors consulted the records of the Joint Chiefs of Staff or official publications which had made considerable use of JCS records.

To cover the inevitable gaps and inadequacies that occur in the sources consulted, extensive use was made of the knowledge of key participants in the actions herein described. These men, representing all Services, have been generous with their time in making themselves available for interviews, and in commenting critically on draft manuscripts, not only of this volume, but also of preliminary monographs. The historical offices of the Army, Navy, and Air Force have made detailed reviews of draft chapters and furnished much valuable material to the history. The War History Office of the Defense Agency of Japan has read and commented upon the passages dealing with the Okinawa operation and provided worthwhile information that has been incorporated into the narrative.

Because this volume deals with so many disparate, and yet related, subjects, many different sources were consulted in its preparation. Such sources have been fully cited in the text and are discussed here in relation to the particular operation or event for which they have the greatest pertinency. Unless otherwise noted, all records cited are obtainable through the Archives of the Historical Branch, G-3 Division, Headquarters, U. S. Marine Corps.

A number of published works of general interest have been consulted frequently in the writing of this volume. The more important of these are listed below.

Books

Wesley Frank Craven and James Lea Cate, eds. The Pacific: Matterhorn to Nagasaki—The Army Air Forces in World War II, v. 5. Chicago: The University of Chicago Press, 1953. The Air Force official history details the final year of the Pacific War. Well documented, the book is a reliable source for the actions of Air Force commands in the Pacific and the part they played in the defeat of Japan.

FAdm William F. Halsey and LCdr J. Bryan, III. Admiral Halsey's Story. New York: Whittlesey House, McGraw-Hill Publishing Company, Inc., 1947. This popular treatment of one of the most spectacular figures in the Pacific War presents a fascinating and useful picture of the final naval operations of the war in the waters of the western Pacific and surrounding Japan.

Jeter A. Isely and Philip A. Crowl. The U.S. Marines and Amphibious War. Princeton: Princeton University Press, 1951. An essential book and important source for the study of the development of amphibious tactics and techniques and their application in the Pacific during World War II. Additionally, the authors have commented on each major Marine amphibious assault landing of the war and present a number of pertinent conclusions relative to each campaign.

FAdm Ernest H. King and Cdr Walter M. Whitehill. Fleet Admiral King: A Naval Record. New York: W. W. Norton & Company, Inc., 1952. Admiral King's autobiography covers his entire naval career and provides revealing insights into the character of the man and his contributions to American strategy as well as an overview of the conduct of that strategy in the war.

FAdm William D. Leahy. I Was There. New York: Whittlesey House, McGraw-Hill Publishing Company, 1950. Another autobiography by a high-ranking naval officer who served as the wartime Chief of Staff to Presidents Roose-

velt and Truman. This account is based on the contemporary notes and diaries of the author.

Robert Sherrod. History of Marine Corps Aviation in World War II. Washington: Combat Forces Press, 1952. Although this is an unofficial history, it was written with substantial Marine Corps research support and contains valuable aviation unit historical data unavailable elsewhere. Much of the very readable text is based upon interviews and eyewitness accounts that were not retained for later study.

The War Reports of General of the Army George C. Marshall, Chief of Staff, General of the Army H. H. Arnold, Commanding General, Army Air Forces, Fleet Admiral Ernest J. King, Commander in Chief, United States Fleet, and Chief of Naval Operations. Philadelphia and New York: J. B. Lippincott Company, 1947. A convenient compilation of the official reports of the chiefs of the armed services issued during and just after the war, which provides an excellent overall review of U. S. operations in World War II.

PART I

PROLOGUE TO THE END

Official Documents

The minutes of the CominCh-CinCPac Pacific Conferences of mid-1944 were particularly helpful in developing the course that American strategy and tactics were to take in late-1944 and 1945. Added to these are the records of the JCS and CCS as cited in previously published official histories, which aided in tracing how the decision to invade the Ryukyus was determined. Intelligence surveys by higher headquarters were used extensively to build a picture of enemy troop strength and dispositions, and the nature of the terrain that the Japanese held.

The main sources for the status report on the FMF were the Annual Reports of the Commandant to the Secretary of the Navy and the operational diaries prepared at HQMC by the G-1 and G-3 Sections of the Division of Plans and Policies and by the Division of Aviation. An additionally valuable source were the monthly FMF air and ground status reports also prepared by the G-3 Section. A study

of Marine ground training in World War II, prepared by the Historical Branch, and a history of FMFPac prepared at Pearl Harbor in 1951, present an excellent picture of the posture of the six Marine divisions at the beginning of 1945.

Other valuable official sources utilized in the writing of this part are: "History of United States Army Forces Middle Pacific and Predecessor Commands During World War II, 7 December-2 September 1945, History of the G-5 Section," n.d., held by OCMH; "Department of the Army Estimate of Japanese Strength and Disposition of Forces," October 1945, File No. 320.2, Geographic V-Japan, also held by OCMH; and Military Intelligence Division, United States Army, War Department, "Disposition and Movement of Japanese Ground Forces, 1941-1945," 10 December 1945, held by the Operational Archives Branch, Naval History Division.

Japanese Sources

In the years immediately following the end of the war, former Japanese officials working under the auspices of General MacArthur's headquarters prepared a series of monographs detailing Japanese actions in many Pacific and Asian campaigns and at the various headquarters in the Home Islands. In the middle 50s, a number of these original studies were revised and expanded, again by knowledgeable Japanese. The monographs vary considerably in their value, but, on the whole, they are honestly presented and useful in gaining an insight into Japanese actions. The Office of the Chief of Military History, Department of the Army, which has a complete file of these studies, has prepared an annotated guide and index, Guide to Japanese Monographs and Japanese Studies on Manchuria 1945-1960 (Washington, 1961), which is an excellent aid in evaluating the individual items.

Among the several Japanese monographs that were used with this part, No. 45, the 382-page history of the Imperial General Headquarters, Army Section, was particularly helpful. It provides an overall view of the progress of the war as seen from Tokyo and contains appendices of Army orders. The operational record of the Thirty-second Army and its subordinate commands is embodied in Okinawa

Operations Record (No. 135 of the series), which is extremely valuable in developing how that command prepared for the inevitable invasion of Okinawa and how it fought the battle.

Books

The first three volumes of this series, Pearl Harbor to Guadalcanal, Isolation of Rabaul, and Central Pacific Drive, as well as the draft manuscript of the fourth, "Operations in the Western Pacific," were useful in reviewing how the Marine Corps fared in the first three years of the war and how it developed and employed amphibious warfare doctrine in that period. Among a number of other books concerning emerging American strategy in the last year of the war, the problems facing Japan, and the status of the FMF in the Pacific, the following were of great value.

Lt Robert A. Aurthur and Lt Kenneth Cohlmia. The Third Marine Division. Washington: Infantry Journal Press, 1948. A compact division history, this book is a good source for unit background.

Robert J. C. Butow. Japan's Decision to Surrender. Stanford: Stanford University Press, 1954. A scholarly dissertation to the steps leading from the Cairo Declaration to the Imperial Rescript and to the capitulation of Japan, and an excellent source for the diplomatic history of the Pacific War.

Bevan G. Cass, ed. History of the Sixth Marine Division. Washington: Infantry Journal Press, 1948. As the last of the wartime Marine divisions to be formed, the 6th—and its predecessor unit, the 1st Provisional Marine Brigade—were involved in only the Guam and Okinawa campaigns and the occupation of North China. By its very nature, the Ryukyus operation receives the fullest coverage in this work.

Ray S. Cline, Washington Command Post: The Operations Division—The War Department—United States Army in World War II. Washington: Office of the Chief of Military History, Department of the Army, 1951. An official Army history relating the story of high-level war planning in the Operations Division of the War Department. An excellent background study based on the important primary sources in the subject area.

Howard M. Conner. The Spearhead: The World War II History of the 5th Marine Division. Washington: Infantry Journal Press, 1950. Although this unit history is primarily concerned with the Iwo Jima operation, the only campaign of the 5th Division in World War II, it contains some interesting background material, particularly concerning the status of the division at the beginning of 1945.

Richard W. Johnston. Follow Me! The Story of the Second Division in World War II. New York: Random House, 1948. This work contains considerable information on the organization of the division and its role as a diversionary force for the Okinawa campaign.

Toshikasu Kase. Journey to the Missouri. David N. Rowe, ed. New Haven: Yale University Press, 1950. A first-hand account by a former Japanese official of the factors and considerations influencing Japan's surrender and of the fateful day on which that country signed the instruments of capitulation.

George McMillan. The Old Breed: A History of the First Marine Division in World War II. Washington: Infantry Journal Press, 1949. This unit history, which concerns itself more with the spirit of the 1st Division than with a recital of details of its combat actions, is generally accorded to be one of the finest books of its type written after the war.

Samuel Eliot Morison. History of United States Naval Operations in World War II, v. VIII, XII, and XIII. Boston: Little, Brown and Company, 1958, 1959, and 1960. These three volumes by Rear Admiral Morison, New Guinea and the Marianas, Leyte, June 1944-January 1945, and The Liberation of the Philippines-Luzon, Mindanao, the Visayas: 1944-1945, comprise a highly readable account of Navy operations in the final stages of World War II. Written with considerable assistance and cooperation from the Navy, the histories are, however, very much the personalized work of the author and are most effective in their description of American naval actions and personalities and of Japanese operations.

Carl W. Proehl, ed. The Fourth Marine Division in World War II. Washington: Infantry Journal Press, 1946. Of interest in a review of the status of the 4th Division at the beginning of 1945.

United States Army, War Department. Handbook on Japanese Military Forces. TM-E 30-480. Washington, 10ct44. A basic source on the organization and equipment of Japanese land forces with useful detail on weapons characteristics and textbook tactics.

PART II OKINAWA

Official Documents

As the largest amphibious assault of the Pacific War, Okinawa resulted in the participants generating much paperwork which took the form of operation plans and orders, action reports, message files, unit journals, and the like, much of which has been preserved and is held in the archives of the individual Services or has been retired to a Federal Records Center. Because ICEBERG was to be the prologue to the invasion of Japan, all the tactical innovations developed in the Pacific to that time were employed together with whatever new military hardware was made available to Tenth Army units. It was a matter of the highest interest, therefore, that each major unit prepare a detailed evaluation of the way it had fought the campaign, and these evaluations are found in the action reports of the Tenth Army, III Amphibious Corps, and XXIV Corps. Division action reports, and, in the case of the Marines, regimental and battalion special action reports, provide a useful insight into the conduct of the battle on battalion and regimental level.

From the naval point of view, the action reports of the Fifth Fleet and subordinate task force and group commanders are an invaluable source of information concerning naval support of the land campaign as well as some stark facts and figures which in no way tell the whole story of the Navy's desperate and magnificent fight against the Kamikaze menace. Additionally, the report of the British Combined Operations observers assigned to the Okinawa campaign provides an interesting insight into how our Allies viewed American conduct of a joint amphibious operation.

Unofficial Documents

While writing the monograph used extensively in preparing this account of the battle for Okinawa, Major Nichols and Mr. Shaw

sent copies of their preliminary draft to various individuals who had major roles in the operations. Many of these men replied and their comments have been cited throughout this part. Similarly, the draft manuscript of this volume was sent to key participants and to the historical agencies of the other Services, and the resultant replies have been used when applicable in revising the narrative. All such comments are retained in the files of the Marine Corps Historical Archives.

With the establishment of the Marine Corps Oral History Program, a new dimension was added to the techniques employed by Marine Corps historians. As a result, some of the first interviews conducted with retired prominent Marines by the author of this part of the book dwelled on matters concerning the Okinawa operation, and pertinent comments were incorporated into the body of the text with the permission of the individual interviewees. Particularly helpful were the comments of Generals Lemuel C. Shepherd, Jr., and Gerald C. Thomas, Lieutenant General Pedro A. del Valle, and Major Generals Wilburt S. Brown and Ford O. Rogers.

Several other unofficial documents exist. Through the generosity of General Vandegrift, his personal correspondence for the period of his tour as Commandant was made available for Historical Branch use. The letters he received from Lieutenant Generals Holland M. Smith and Roy S. Geiger are invaluable for an overview of the Okinawa operation. Extracts from this correspondence together with copies of some of the letters are available in the Marine Corps Historical Archives for use by qualified researchers.

Another source is a personal narrative prepared immediately after the war by General Oliver P. Smith, who, as a brigadier general, was the Marine Deputy Chief of Staff of the Tenth Army. This document is particularly important because of the insight that General Smith gives to the operations of as large a joint command as the Tenth Army and the role of Marine officers on the joint staff. The resulting 152-page typescript goes far toward giving the reader a feeling of Marine participation in high-level staff operations on what was predominantly an Army command.

A third unpublished document of value in the study of ICEBERG is "A History of the 7th Marines on Okinawa Shima," which was an ambitious project prepared at the behest of Colonel Edward W. Snedeker by his staff officers and battalion commanders. This work has some outstanding sketch maps which meld excellently with accounts of small unit actions in the regiment.

In no way has all of the material uncovered by draft comments or during the course of interviews been used in this book or in the Nichols-Shaw monograph which preceded it. The files contain much unpublished information that is of value to the student of the operation, particularly in regard to details of small unit action and the assessment of the accomplishments and character of individuals.

Japanese Sources

In addition to the previously mentioned Japanese monographs held by the Office of the Chief of Military History, two others were used: No. 86, History of the Fifth Air Fleet, which provided some data on the development of the Kamikaze as an offensive/defensive weapon, and No. 123, Homeland Defense Naval Operations, which related to confused and often thwarted Japanese preparations for the defense of the Home Islands, and Honshu, in particular.

A major Japanese source is: Takushiro Hattori. Dai Toa Senso Zenshi, v. IV [The Complete History of the Greater East Asia War]. Tokyo: Matsu Publishing Company, 1955. A manuscript translation of this excellent study is available at the Office of the Chief of Military History, Department of the Army. The author, a ranking staff officer during the war and an historian afterwards, has written a comprehensive history which contains enough detail to provide a useful strategic review from the Japanese viewpoint of every major campaign of the war.

In terms of pertinent captured documents, by the time that ICEBERG became a reality, the Joint Intelligence Center, Pacific Ocean Area, and other Allied intelligence agencies had amassed a mountain of data concerning the enemy. While much of this was not directly concerned with Okinawa, the material contained a wealth of information relating to

Japanese defensive doctrine and more than a hint of how Okinawa would be defended. A considerable volume of documents and prisoners—Okinawans primarily—were captured on the island itself. As noted in the narrative of this part, little fruitful information was gained, however, as a result of POW interrogation and translation of the documents, and the Japanese situation was very often not uncovered until after it had been met head-on by Tenth Army troops.

Books and Periodicals

Once again Craven and Cate, Matterhorn to Nagasaki, Isely and Crowl, Marines and Amphibious War, and Sherrod, History of Marine Aviation and the Hattori manuscript are invaluable sources. Among other works which shed considerable light on the Okinawa campaign are:

Roy E. Appleman, et al. Okinawa: The Last Battle—The War in the Pacific—U. S. Army in World War II. Washington: History Division, Department of the Army, 1948. Although generally concerned with the operations of the Tenth Army as a whole in the Okinawa campaign, this official Army history focuses primarily on the actions of XXIV Corps divisions. At the same time, it gives a balanced treatment to the role of III Amphibious Corps units in the fighting.

Maj Orville V. Bergren. "School Solutions on Motobu," Marine Corps Gazette, v. 29, no. 12 (Dec45). Written by the Operations Officer of the 4th Marines, this article gives a concise and clear account of the maneuvers and fighting involved in seizing Motobu Peninsula and Mount Yae Take.

RAdm Worrall R. Carter. Beans, Bullets, and Black Oil. Washington: Government Printing Office, 1953. An official Navy history of the massive logistic support of the fleet in the Pacific campaigns, with some emphasis on the Okinawa operation.

Chief of Naval Operations. Amphibious Operations—Capture of Okinawa, 27Mar-21Jun45 (OpNav 34-P-07000). Washington: Government Printing Office, 22Jan46. A compilation of pertinent excerpts of action reports by the major unit commanders at Okinawa concerning American surface, ground, and air operations in the campaign.

Orlando R. Davidson, et al. The Deadeyes: The Story of the 96th Infantry Division. Washington: Infantry Journal Press, 1947. This history is an interesting account of an Army division which made a fine record for itself both in the Philippines and on Okinawa.

MajGen Pedro A. del Valle. "Old Glory on Shuri," Marine Corps Gazette, v. 29, no. 8 (Aug45). The commander of the 1st Marine Division relates the story of the Marine battle for Shuri and how a member of the division placed the American flag over the ancient castle.

MajGen Pedro A. del Valle. "Southward from Shuri," Marine Corps Gazette, v. 29, no. 10 (Oct45). In this article, the author relates the breakout of his division following the fall of Shuri and the pursuit of the withdrawing Japanese forces.

Saburo Hayashi and Alvin D. Coox, Kōgun. Quantico: Marine Corps Association, 1959. Originally published in Japan, this English language account of the Japanese Army High Command's actions during the war in the Pacific was written by a former member of the Imperial General Headquarters.

Capt Rikihei Inoguchi and Cdr Tadashi Nakajima, former IJN, with Roger Pineau. The Divine Wind: Japan's Kamikaze Force in World War II. Annapolis: United States Naval Institute, 1958. The Japanese coauthors of this work were intimately concerned with the formation of the Kamikaze corps and the concepts which led to its origin, and therefore shed much light on the operations of the suicide units.

Capt Edmund G. Love. The 27th Infantry Division in World War II. Washington: Infantry Journal Press, 1949. Written by an official Army historian who observed the division in combat, this is a work which narrates the operations of the division on Okinawa as well as on Saipan and in the Gilberts and Marshalls.

Samuel Eliot Morison. Victory in the Pacific, 1945—History of United States Naval Operations in World War II, v. XIV. Boston: Little, Brown and Company, 1960. This last-but-one volume of the highly readable unofficial account of Navy operations in World War II tells of naval support activities in the Iwo Jima and

Okinawa campaigns as well as naval operations in the last year of the war. An especially interesting account of the Navy's war with the Kamikazes.

LtCol Max Myers, ed. Ours to Hold It High. Washington: Infantry Journal Press, 1947. The story of the 77th Infantry Division provides a good overall view of the fighting on Okinawa and helpful information on its training and personnel.

Maj Charles S. Nichols, Jr. and Henry I. Shaw, Jr. Okinawa: Victory in the Pacific. Washington: Historical Branch, G-3 Division, HQMC, 1955. This official monograph, the last of 15 written concerning Marine Corps operations in World War II, covers the fighting in good style and considerable detail, and gives adequate coverage to Navy and Army participation in the Okinawa campaign.

Capt James R. Stockman. "Night Operations on Okinawa," Marine Corps Gazette, v. 30, no. 9 (Sep46). A well-researched article concerning the many night operations conducted during the course of the Okinawa battle by Army as well as Marine Corps units.

Alexander A. Vandegrift and Robert B. Asprey. Once A Marine. New York: W. W. Norton and Company, Inc., 1964. The autobiography of the 18th Commandant of the Marine Corps written with the assistance of a former Marine officer. It contains particularly interesting details regarding the discussion of a second amphibious assault on the southeastern beaches of Okinawa.

PART III

THE END OF THE WAR

Official Documents

Although Operation OLYMPIC was never launched, Allied forces were ready. Joint staff studies, plans, orders, and other paperwork had been prepared and published, and the assault forces, in most cases, had already staged and were ready to mount for the invasion. Considerable documentation, therefore, exists to assist the researcher in following the step-by-step, day-to-day preparation for the assault on Kyushu. The researcher is not so successful in determining what the final plans were for Operation CORONET, the invasion

of Honshu. When Japan capitulated, all assault planning became moot.

Because they are so well-documented, Cline's Washington Command Post and Craven and Cate's Matterhorn to Nagasaki were utilized extensively to determine CCS and JSC activities and decisions. The historical archives of the Service historical agencies maintain in good order all of the pertinent documents published at all levels of the proposed invasion force.

Concerning the advent of Marine carrier aviation, considerably more searching was required to develop the attempts of senior Marine officers to make fuller use of Marine pilots and planes in the war. Because the commissioning of Marine escort carriers was primarily a Navy decision on the highest levels, the minutes of the CominCh-CinCPac Pacific Conferences and the items for the agenda thereof provided considerable information. Additionally, the war diaries of the first escort carriers and carrier squadrons commissioned are also quite important.

Of invaluable assistance in tracing the reduction of the Fleet Marine Force following the Japanese surrender, and then its postwar development, are the Annual Reports of the Commandant to the Secretary of the Navy, the Administrative History of the United States Marine Corps in the Postwar Period, and the Administrative Activities of the Fleet Marine Force, Pacific. In addition, the reports of the Department of the Pacific, Marine Garrison Forces, Pacific, and the various Marine barracks activities in the Pacific provide considerable data regarding the many changes that took place in the composition and missions of Marine forces in the Pacific.

Tracing the activities of Marine organizations involved in accepting the surrender of Japanese Pacific garrisons is simplified to a great degree by the existence of reports submitted by the senior Marine officers of each surrender group. The reports of the naval commands responsible for supervising the surrender are also available.

Perhaps the most important document utilized in writing the story of the surrender of former Japanese holdings in the Pacific is CinCPac Report of Surrender and Occupation

of Japan, dated 11 February 1946. This report, held in the Operational Archives Branch of the Naval History Division, is a tremendous source of information in relating how each island garrison was surrendered to American forces, what the condition of Japanese troops and civilians was in each case, and how the former enemy were repatriated home. There is some information about the search for war criminals in this document, but more on this subject is found in Historic Narrative of Special War Crimes Duties Performed by Personnel of the Marine Barracks, Guam. For the purposes of this section, the CinCPac report noted above is also a valuable source of information concerning surrender ceremonies at Tokyo Bay and the activities preceding this event-especially those relating to fleet activities.

Similarly, the Marine Corps Historical Archives holds considerable material relating to demobilization and the subsequent postwar development of the Marine Corps. Orders, bulletins, directives, and pertinent memoranda exist to enable researchers to trace the solution of personnel problems facing the Corps in this period.

Unofficial Documents

Again, the files containing General Vandegrift's personal correspondence served as a fruitful source in determining the background of the problems facing the Commandant and his subsequent decisions in this difficult period for the Marine Corps. In addition, comments received on the draft manuscript of this section from senior commanders and staff officers filled in the gaps which exist in the documentation. Of great importance was certain information concerning the Marine carrier program developed in the course of several interviews with General Thomas for the Marine Corps Oral History Program.

Books and Periodicals

Used to great advantage in this section were Aurthur and Cohlmia, The Third Marine Division, Cass, History of the Sixth Marine Division, Conner, The Spearhead, Johnston, Follow Me!, King and Whitehill, Fleet Admiral King: A Naval Record, Leahy, I Was There, McMillan, The Old Breed, Morison, Liberation

of the Philippines, and Proehl, The Fourth Marine Division in World War II. In addition, the following books and articles proved fruitful for research.

LtCol Walter L. J. Baylor, Last Man Off Wake Island. New York: Bobbs-Merrill, 1943. An autobiographical account by the Marine officer who was the last man to leave Wake Island before it fell to the Japanese. The author was also the first American to set foot on Wake at the time of the Japanese surrender.

K. Jack Bauer and Alvin D. Coox. "Olympic vs Ketsu-Go," Marine Corps Gazette, v. 49, no. 8 (Aug65). This is the combined effort of Dr. Bauer, who presents the Allied plan for the invasion of Kyushu, and Dr. Coox, who outlines the Japanese defensive plans.

Kenneth W. Condit, Gerald Diamond, and Edwin T. Turnbladh. Marine Corps Ground Training in World War II. Washington: Historical Branch, G-3 Division, HQMC, 1956. A valuable study of the training of commissioned and enlisted Marines in the prewar and World War II periods. Contains detailed information concerning infantry and specialist training.

LtCol Henry G. Morgan, Jr. "Planning the Defeat of Japan: A Study of Total War Strategy." This unpublished manuscript held in the Office of the Chief of Military History, Department of the Army, is an important source which depends to a great degree on CCS and JCS documents relating to the subject.

Harry S. Truman. Year of Decision—Memoirs, v. I. New York: Doubleday & Company, Inc., 1955. In this, the first volume of his memoirs, President Truman relates the circumstances under which he first became aware of the American development of the atomic bomb, and the agonizing decisions facing him concerning its employment.

PART IV

OCCUPATION OF JAPAN

Official Documents

A wealth of material concerning the initial period of the occupation of Japan is available in the archives of the various Service historical offices, as well as in the National Archives. General MacArthur's SCAP headquarters quite assiduously prepared and published detailed

accounts covering the period he remained in Japan. Also, the Eighth Army published monographs relating its mission and responsibilities and how they were carried out. Equally important are the reports of the naval commands involved in the occupations of Yokosuka and Tokyo initially, and later of Sasebo and Nagasaki. Pertinent information concerning the conduct of Marine occupation duties is found in VAC Operation Report, Occupation of Japan, and the war diaries of the corps covering the period it remained in Japan. The operation reports and war diaries of the 2d and 5th Marine Divisions and their subordinate commands are also valuable sources for this interesting period of the Corps' history. From the historian's point of view, documentary evidence of the last months of Marine occupation duties is not as ample as the material reflecting the first months in Japan, but it is sufficient to permit a full enough view of the period.

Unofficial Documents

Copies of the draft manuscript of this section were sent out for comment to the former commanders and staff officers of the Marine occupation force in Japan. With the advent of the end of the war, it was possible once more for individual Marines to maintain diaries and other personal records. From these documents and subsequent replies commenting on the draft, certain items of information not otherwise appearing in official reports were made available to the author. Because of the very real human interest stories which come out of an operation such as this, the occupation of a defeated nation, a vast mass of newspaper and magazine articles was written. Many such items relating to the Marines in Japan can be found in issues of Leatherneck for the period.

Books and Periodicals

Kenneth W. Condit and Edwin T. Turnbladh. Hold High The Torch: A History of the 4th Marines. Washington: Historical Branch, G-3 Division, HQMC, 1960. An official history of one of the oldest infantry regiments in the Marine Corps, this work is particularly valuable for an accounting of the occupation of Yokosuka as well as other highlights in the

history of the unit.

LtCol Michael S. Currin. "Occupation of Kyushu," Marine Corps Gazette, v. 30, no. 10 (Oct46). This article, written by the former Operations Officer of the 2d Marine Division, relates some of the problems his organization faced while occupying and disarming Japan.

Henry I. Shaw, Jr. The United States Marines in the Occupation of Japan, Marine Corps Historical Reference Series No. 24. Washington: Historical Branch, G-3 Division, HQMC, 1961. In reality a brief history of the subject, this well-researched booklet served as the foundation on which this part was written.

PART V

NORTH CHINA MARINES

Official Documents

The plans, orders, and war diaries of III Amphibious Corps units provide the basis for the accounting of the movement to and landing of the Marines in North China. The general Chinese situation at that time is developed in the Wedemeyer papers and in dispatch traffic. Once the Marines were established ashore, the G-2 sections of the IIIAC and 1st Marine Division war diaries provide the most interesting reading and give the background on the civil war action. In general, the scope and quality of reports on Marine activity dropped in direct ratio to the reduction of Marine strength. By February 1947, the requirement for submission of war diaries was dropped and the records of Marines in China after that point (and for some months prior to that time) are scant. Extensive research in retired classified correspondence files of Marine Corps Headquarters, in classified records of Commander, Naval Forces, Western Pacific, and in State Department records of evacuation of American civilians from China was necessary to establish a meaningful narrative of the 1947-1949 period.

The researcher on this period of American involvement in North China will find the records of all Services excellent in 1945, and good in the first months of 1946. After that period, the experience will be frustrating, highlighted by an occasional and sometimes unexpected find of pertinent information. Many

records that were submitted were destroyed; in a number of instances, the reports that survive provide a bare minimum of information. One exception to this observation is the multi-volumed report of General Marshall's Executive Headquarters, held by the Office of the Chief of Military History, which provides a detailed picture of the unsuccessful peace mission's activities.

Unofficial Documents

Without the active cooperation of a number of senior officers involved in Marine operations in North China, it would have been impossible to reconstruct a picture of the policy direction to commanders and to develop the rationale behind a number of deployments and decisions. In particular, General Worton's account of his trip to North China in advance of the actual occupation and the several interviews with General Rockey and his letters concerning the whole span of his command were invaluable in filling gaps in the official records. The comments on the draft manuscript by the many participants in the China action, interviews with Generals Shepherd, Rockey, Woods, Peck, and Worton, Admiral Barbey, and others, comprise a unique source file on this period. Several letters from General Rockey to General Vandegrift reporting on the first days of IIIAC involvement provide a useful contemporary picture of the landings and movements once ashore.

Japanese Sources

For a reconstruction of the Japanese situation in China and Manchuria at the end of the war, three of the monographs prepared for the Office of the Chief of Military History, Nos. 129, 154, and 155, which deal with the situation of the China Expeditionary Army and the operations against Soviet Russia, are useful. The story of Japanese repatriation is developed mainly from American official records. Highly complimentary letters from Japanese repatriates to Generals Shepherd and Peck, commenting on the attitude and behavior of the Marines supervising repatriation activities, are filed with the interviews of these officers.

Books and Periodicals

While many secondary sources touch on the situation in North China during the 1945–1949 period, there is a surprising lack of comment or recognition of the presence of Marines. Useful in developing the public attitude toward this unusual occupation duty are a number of inserts and speeches in the volumes of Congressional Record for the period. The publications of most direct use in this section were:

LtCol Henry Aplington, II. "North China Patrol," Marine Corps Gazette, v. 33, no. 6 (Jun49). An interesting account of the frustrating search for Marines captured near Chinwangtao by the Communists in July 1946.

John King Fairbank. The United States and China. Cambridge: Harvard University Press, 1958, rev. ed. A scholarly, but highly readable history of Sino-American relations.

Herbert Feis. The China Tangle. Princeton: Princeton University Press, 1953. A largely successful attempt to present a coherent picture of the involved Chinese situation with emphasis on the last years of the Nationalist hegemony.

LtCol James D. Hittle. "On the Peiping-Mukden Line," Marine Corps Gazette, v. 31, no. 6 (Jun47). A detailed accounting of the activities of 2/7 on rail and bridge guard during the winter of 1945-1946.

Chiang Kai-shek. Soviet Russia in China. New York: Farrar, Straus and Cudahy, 1957. The Generalissimo's own views of the role of the Soviets in the defeat of his forces and their forced retreat from mainland China.

F. F. Liu. A Military History of Modern China. Princeton: Princeton University Press, 1956. Very helpful book on the organization, leaders, and actions of both Nationalist and Communist forces.

Charles F. Romanus and Riley Sutherland. Stilwell's Command Problems—China-Burma-India Theater—United States Army in World War II. Washington: Office of the Chief of Military History, Department of the Army, 1956. The most pertinent of three Army histories on the China operations, this provides an excellent account of the final months of the war.

Henry I. Shaw, Jr. The United States Marines in North China, 1945-1949. Washington:

Historical Branch, G-3 Division, HQMC, 1968 ed. A preliminary study to this part which outlines the Marine participation.

Mao Tse-tung. Strategic Problems of the Anti-Japanese Guerrilla War. Peiping: Foreign Language Press, 1954. A primer for Chinese Communist guerrilla actions which provides insight into the activities of the units in North China.

U. S. Department of State. United States Relations with China. Washington, 1949. The China "White Paper," which is replete with contemporary documents, some of which apply to the Marines. A necessary source work, but one which shows the strains of its hasty preparation.

U. S. Senate. Committees on Armed Services and Foreign Relations. Hearings on the Military Situation in the Far East, 3 May-17 August 1951. Washington, 1951. The "MacArthur Hearings" contains many interesting and revealing references to the situation in China prior to the American withdrawal.

Gen Albert C. Wedemeyer. Wedemeyer Reports! New York: Henry Holt and Company, 1958. A highly personalized and opinionated account of an officer deeply involved in the American actions in China at the highest levels.

PART VI

CONCLUSION

Official Documents

Many primary sources exist to enable the researcher to trace the Marine Corps and Navy development of amphibious warfare doctrine. These documents are to be found, for the most part, in the Marine Corps Historical Archives and the Operational Archives Branch, Naval History Division. The most valuable information on this subject, as well as for studies on the role of Marine Corps Headquarters in World War II and the development of tactical innovations and changes in tactical organization, etc., was developed from the Annual Reports of the Commandant of the Marine Corps, Marine Corps orders and bulletins, Fleet Marine Force ground and air status reports, the World War II operational diaries of the Division of Plans and Policies (and of the G-2 and G-3 Sections therein) and the Division of Aviation. In addition, the following files in the Historical Archives of the Marine Corps were used with great profit: subject, exercise reports, and tables of organization. Personnel statistics were derived from a study of contemporary muster rolls.

Unofficial Documents

Interesting and valuable comments pertaining to the prewar and World War II operations of Headquarters Marine Corps and the Division of Plans and Policies, and the major policy decisions emanating therefrom, were developed in the course of Oral History Program interviews with Generals Thomas, del Valle, and Peck. Other outstanding source material derived from first-hand knowledge is found in the letters of comment on the draft manuscript. Generals del Valle and Peck were again most cooperative, as were Generals Woods, Pfeiffer, and Fellows, among others. Admiral Moore, who was chief of staff to Admiral Spruance, contributed a useful insight into the problem of command relationships in the Pacific during the early part of the war and how it was subsequently solved to a degree. Dr. Elizabeth B. Drewry, Director of the Franklin D. Roosevelt Library at Hyde Park, New York, was most cooperative in providing copies of the correspondence between President Roosevelt and Major (later Lieutenant Colonel) Evans F. Carlson concerning the establishment of the Marine raider program. Not the least important of the documentation utilized in this part are the pertinent letters which exist in the Vandegrift Personal Correspondence File.

Books and Periodicals

To provide the basis for many of the conclusions drawn in this section, the first three volumes of this series and the draft manuscript of the fourth were invaluable because of the considerable research that went into their writing. Also used once again with great profit were Condit, Diamond, and Turnbladh, Marine Corps Ground Training in World War II, Isely and Crowl, Marines and Amphibious War, King and Whitehill, King's Naval Record, Vandegrift and Asprey, Once A Marine, and War Reports. Additional sources were:

Capts Bennett F. Avery, Louis H. Roddis,

and Joseph L. Schwartz (MC), USN, eds. The History of the Medical Department of the United States Navy in World War II, v. I. Washington: Bureau of Medicine and Surgery, Navy Department, 1953. This official Navy History is an extremely valuable source primarily for the statistics that it offers.

Adm William H. P. Blandy. "Command Relationships in Amphibious Warfare," USNI Proceedings, v. 77, no. 66 (Jun51). An expert in amphibious warfare, especially in the area of naval gunfire support of the landing force, writes tellingly of the real problems of command relationships which existed in the Pacific and how they were solved.

MajGen Pedro A. del Valle. "Cave Warfare," Marine Corps Gazette, v. 29, no. 7 (Jul45). The then-commander of the 1st Marine Division details the tank-infantry tactics employed by his Marines in reducing Japanese positions in the areas of Dakeshi and Wana Ridges on Okinawa.

Sgt George Doying. "The Buck Rogers Men," Leatherneck, v. 23, no. 4 (Apr45). An informative article concerning the men and operations of Marine Corps provisional rocket platoons.

Capt Clifford M. Drury (ChC), USN. The History of the Chaplain Corps, United States Navy, 1939-1949, v. II. Washington: Bureau of Naval Personnel, Department of the Navy, 1950. This official Navy history provides a good insight into the way the naval service ministers to the religious needs of sailors and Marines in combat.

VAdm George C. Dyer. "The Amphibians Came to Conquer." MS. n.d. This is a preliminary draft of a partially completed biography of Admiral Richmond K. Turner, which is being prepared by Admiral Dyer under the auspices of the Naval History Division for publication by the Government Printing Office.

Gen Wallace M. Greene, Jr. "Shanghai, 1937," Marine Corps Gazette, v. 49, no. 11 (Nov65). The 23d Commandant of the Marine Corps recalls his days as a company grade officer with the 4th Marines in Shanghai and the development of a tactical formation for the controls of riots which possibly served as the forerunner of the World War II fire team.

Col Robert D. Heinl, Jr. "The Gun Gap and How to Close It," USNI Proceedings, v. 91, no. 9 (Sep65) A recognized historian and writer, who served as a naval gunfire officer in World War II, utilizes his knowledge and experiences to make a plea for fuller use of larger gunfire support ships in the Vietnam

Maj Robert D. Heinl, Jr. "The U. S. Marine Corps: Author of Modern Amphibious War," USNI Proceedings, v. 73, no. 11 (Nov47). A soundly written article tracing the role played by the Marine Corps in the development of amphibious warfare doctrine and techniques.

Maj Carl W. Hoffman. The Seizure of Tinian. Washington: Historical Division, HQMC, 1951. An official Marine Corps history which is particularly good in describing the development of tank-infantry tactics.

Lt Lee W. Holmes. "The Birth of the Fire Team," Marine Corps Gazette, v. 36, no. 11 (Nov52). Lieutenant Holmes conducted considerable research in attempting to develop the genesis of the fire team concept adopted by the Marine Corps, and this article goes far in answering many questions.

LtCol Frank O. Hough and Maj John A. Crown. The Campaign on New Britain. Washington: Historical Branch, G-3 Division, 1952. This official Marine Corps monograph concerning the Cape Gloucester operation describes the many changes in tactics and weapons that took place in the 1st Division following the Guadalcanal campaign.

Maj John H. Johnstone. United States Marine Corps Parachute Units—Marine Corps Historical Reference Series No. 32. Washington: Historical Branch, G-3 Division, HQMC, 1962. In addition to the detailed information about the formation, training, operations, and disbandment of the Paramarines, this useful booklet contains a brief history of the Marine Corps glider program.

Joint Board on Scientific Information Policy, U. S. Rocket Ordnance, Development and Use in World War II. Washington, 1946. This little study is valuable for the information it gives on the employment of rockets by Marine Corps aviation in the late stages of the war.

Capt Leonard G. Lawton, "Tank-Infantry Team," Marine Corps Gazette, v. 29, no. 11 (Nov45). A profitable article dealing further with the development and employment of tankinfantry teams in combat.

Lt Lewis Meyers. "Tactical Use of Flame," Marine Corps Gazette, v. 29, no. 11 (Nov45). A very interesting and fruitful study concerning the research and development of flame as a tactical weapon with emphasis on the Marine Corps role in this area.

Office of the Chief of Naval Operations. Department of the Navy. Landing Operations Doctrine, U. S. Navy, 1938 (FTP-167). Washington, 1938. The basic document which governed Navy and Marine Corps conduct of amphibious operations in World War II.

Gen Holland M. Smith and Percy Finch. Coral and Brass. New York: Charles Scribner's Sons, 1949. Reliable for the personal opinions and actions of General Smith, and not too accurate concerning details of small unit actions.

LtGen Holland M. Smith. "The Development of Amphibious Tactics in the U. S. Navy," Marine Corps Gazette, v. 30, no. 6 (Jun46) through v. 31, no. 3 (Mar47). General Smith contributed considerably to the developments which he discusses in this authoritative five-part article. The last five parts of this study—which was scheduled to be written in ten parts—were never completed; and General Smith's conclusions unfortunately do not appear in what was published.

Adm Raymond A. Spruance. "The Victory in the Pacific," Journal of the Royal United Service Institution, v. XCI, no. 564 (Nov46). An interesting but brief survey of the Pacific War with emphasis on planning and strategy.

Capt James R. Stockman. The Battle for Tarawa. Washington: Historical Section. Division of Public Information, HQMC, 1947. One of the early official Marine Corps monographs which is valuable for a study of the development of assault team tactics.

Col Donald M. Weller. "Firepower and the Amphibious Assault," Marine Corps Gazette, v. 36, nos. 3-4 (Mar-Apr52). A recognized Marine Corps naval gunfire expert writes about the employment of this supporting arm in combat.

Col Donald M. Weller. "Salvo—Splash!," USNI Proceedings, v. 80, nos 8-9 (Aug-Sep54). A valuable survey of the historical

development of naval gunfire training and operations in World War II with emphasis on Pacific operations.

LtCol Don P. Wyckoff. "Super Soldiers," Marine Corps Gazette, v. 47, no. 11 (Nov63). The thesis of this author is that regular infantry organizations are as well or better equipped to conduct the type of operations for which such special organizations as the Commandos and Marine Raiders and paratroops were established.

APPENDIX A

MARINE POWS

Official Documents

It is completely understandable that the so-called "fog of war" veils from view the condition, location, unit integrity, and wellbeing of combat organizations and individuals once they have been captured. It is a matter of record that the Services received information concerning hapless American prisoners only long after the fact of their capture. This information was acquired generally from the International Red Cross, as a result of escape reports, or, as most often was the case, at the end of the war when the POWs were recovered and interrogated. To a large extent, the material in this appendix is derived from the following files in the Marine Corps Historical Archives: POW, World War II; POW, World War II, Philippines; POW, World War II (USS Houston); Philippines Area Operations; and 4th Marines Unit History. Of great value to the researcher investigating the last days of Corregidor is the report of Lieutenant Colonel William T. Clement, who was the Fleet Marine Officer in the Asiatic Fleet (Miscellaneous Reports File, Philippines Area Operations File). The reports filed by Captain Austin C. Shofner and Lieutenant Jack Hawkins following their escape from the Philippines proved valuable in developing the events that transpired in the fall of Corregidor and their experiences following that time. Similarly, the escape reports of Captains Richard M. Huizenga and James D. McBrayer, Jr. and Lieutenant John F. Kinney were helpful in filling out the story of the Marines captured at Wake Island and in North China, and their subsequent adventures.

Conditions at the various prison camps are detailed in full in these escape reports and are also found in the sworn statements of Sergeant Douglas W. Bogue and Private First Class Glenn W. McDole, which shed light on the events leading to the Puerto Princesa massacre and its aftermath. All of these escape reports are held in the Marine Corps Historical Archives.

For postwar events, most notably the dropping of supplies to the prisoners and their eventual recovery, fuller documentation exists. The Twentieth Air Force tactical mission report of its POW supply-dropping mission is in the archives of the Aerospace Studies Institute at Maxwell Air Force Base, Alabama. Among the Navy documents relating to this period are the CinCPac Surrender and Occupation Report noted earlier, and the report of Task Group 30.6 concerning the evacuation of prisoners during the period 29 August-19 September 1945.

Although not used in the preparation of this appendix, certain classified documents were made available to the Historical Branch casting new light on the activities of Marines who were assigned to the OSS in Europe and subsequently captured there.

Unofficial Documents

Without doubt, this appendix could not have been as extensive as it is without the outstanding cooperation and full accounts given by individuals to whom the draft manuscript was sent for comment. In addition to their accounts, photographs and documents hitherto unpublished were provided by Brigadier Generals Curtis T. Beecher and John F. Kinney, Colonels Luther A. Brown and James D. McBrayer, Jr., Chief Warrant Officer Earl B. Ercanbrack, and Mr. Walter W. Taylor, whose assistance is gratefully acknowledged by the author. Unfortunately, not all accounts or documentary and pictorial material could be included in this book, but they are filed appropriately in the Historical Archives of the Marine Corps as testimony to the very real heroism and courage exhibited by all Marines who became prisoners of war.

Books and Periodicals

In researching the fall of Wake Island and the Philippines and the capture of the North China Marines, the first volume of this series was used to good advantage. Condit and Turnbladh, Hold High the Torch provided additional material on the 4th Marines on Corregidor and Bataan. Other published sources utilized for this appendix are:

Hanson W. Baldwin, "The Fourth Marines at Corregidor," Marine Corps Gazette, v. 30, nos. 11-12 (Nov-Dec46) and v. 31, nos. 1-2 (Jan-Feb47). A journalistic account based on official documents and interviews concerning the role of the 4th Marines in the defense of the Philippines.

Col Gregory Boyington. Baa Baa Black Sheep. New York: G. P. Putnam's Sons, 1958. An interesting autobiography by a colorful personality who was in addition a Marine Corps ace awarded the Medal of Honor. What he has written about his capture and treatment later at the hands of the enemy is perhaps typical of what was experienced by other Marine pilots.

Martin Boyle. Yanks Don't Cry. New York: Bernard Geis and Associates, 1963. Another autobiography by a former prisoner, in this case an enlisted Marine who was captured at Guam.

James P. S. Devereux. The Story of Wake Island. Philadephia: J.B. Lippincott Company, 1947. General Devereux relates in this book the particulars of the fall of Wake Island and his later experiences in Japanese prison camps.

M. R. D. Foot. SOE in France: An Account of the British Special Operations Executive in France, 1940-1944. London: Her Majesty's Stationery Office, 1966. The official British account of Allied covert activities in occupied France. The story of Peter J. Ortiz, a Marine officer assigned to the OSS and a member of a joint Anglo-American undercover team, is covered in this work.

Col Jack Hawkins. Never Say Die. Philadelphia: Dorrance & Company, Inc., 1961. A personalized autobiography by one of the Marines who escaped from a Japanese prison camp in the Philippines.

Maj Orlan R. Lodge. The Recapture of Guam. Washington: Historical Branch, G-3 Division, HQMC, 1954. The official Marine Corps monograph concerning the Guam operation with some material on the loss of the island at the beginning of the war.

Lt Clifford P. Morehouse. "Prisoners of the Enemy," Marine Corps Gazette, v. 28, no. 1 (Jan44). A factual article written during the war by the Marine Corps member of the YMCA War Prisoner's Aid Committee. Of interest in that the author provides considerable information on the wartime activities of the Casualty Reporting Division at Headquarters Marine Corps.

Robert R. Smith. Triumph in the Philippines—The War in the Pacific—United States Army in World War II. Washington: Office of the Chief of Military History, Department of the Army, 1963. In this official Army history, full treatment is given to the activities of those Americans who remained in the Philippines after they had fallen and participated in guerrilla activities. It was with one of these underground units that Captain Shofner and Lieutenants Hawkins and Dobervich served until evacuated to Australia by submarine.

Fred Stolley. "Return to Mitsushima," Leatherneck, v. XLV, no. 3 (Mar62). A former Marine prisoner of war relates his return to the place in Japan where he had been held for most of the war.

U. S. Department of State. Foreign Relations of the United States Diplomatic Papers, 1942, v. I. Washington: 1960. In this collection of diplomatic documents are a number of interesting and important letters concerning Marine prisoners and North China Marines in particular.

Guide to Abbreviations

A A	A 41 1 = -C1	A 3A 1	A 3. A 3. 31. 5
AA	•		Armored Amphibian
	Antiaircraft Artillery	Arty	
	Army Air Forces		Assault Signal Company
AAFPUA	Army Air Forces, Pacific		Aerospace Institute
4 4 D	Ocean Areas	Asslt	
	After-action report	Asst	
Acft		AT	
	Assistant Chief of Staff	-	Automotive repair
ADC	Assistant Division Comman-	AvGas	
. 5.00	der	Avn	
	Air Defense Control Center		Automatic Weapons
Addees			Air Warning Squadron
Adm		B-24	Army four-engine bomber,
Admin			the Consolidated Liberator
Adv		B-29	Army four-engine bomber,
AF			the Boeing Super-Fortress
AFB		Bar	Barracks
AFPOA	Army Forces, Pacific Ocean	BAR	Browning Automatic Rifle
	Areas	Btry	Battery
	Adjutant General	BB	Battleship
AGC	Amphibious command ship	BBC	British Broadcasting Corpo-
AH	Hospital ship		ration
A im Dal	A : TO 1'	DOOR	TO 141-1 O 141 O
AirDel	Air Delivery	BCOF	British Commonwealth Occu-
	Air Delivery Aircraft, Fleet Marine Force,	BCOF	pation Force
AirFMFPac	Aircraft, Fleet Marine Force, Pacific		pation Force
AirFMFPac	Aircraft, Fleet Marine Force, Pacific		- · · · · · · · · · · · · · · · · · · ·
AirFMFPac AKA Alex	Aircraft, Fleet Marine Force, Pacific Cargo ship, attack Alexandria	BENT	pation Force Beginning evening nautical
AirFMFPac AKA Alex	Aircraft, Fleet Marine Force, Pacific Cargo ship, attack	BENT	pation Force Beginning evening nautical twilight
AirFMFPac AKA Alex ALMAR	Aircraft, Fleet Marine Force, Pacific Cargo ship, attack Alexandria	BENT	pation Force Beginning evening nautical twilight Brigadier General Battalion Landing Team
AirFMFPac AKA Alex ALMAR	Aircraft, Fleet Marine Force, Pacific Cargo ship, attack Alexandria All Marine Corps (Bulletin) Air Liaison Party	BENT BGen	pation Force Beginning evening nautical twilight Brigadier General Battalion Landing Team Battalion
AirFMFPac AKA Alex ALMAR ALP Ammo	Aircraft, Fleet Marine Force, Pacific Cargo ship, attack Alexandria All Marine Corps (Bulletin) Air Liaison Party	BENT BGen BLT Bn	pation Force Beginning evening nautical twilight Brigadier General Battalion Landing Team Battalion Branch
AIrFMFPac AKA Alex ALMAR ALP Ammo Amphib	Aircraft, Fleet Marine Force, Pacific Cargo ship, attack Alexandria All Marine Corps (Bulletin) Air Liaison Party Ammunition	BENT BGen BLT Bn Br	pation Force Beginning evening nautical twilight Brigadier General Battalion Landing Team Battalion Branch Brigade
AIrFMFPac AKA Alex ALMAR ALP Ammo Amphib	Aircraft, Fleet Marine Force, Pacific Cargo ship, attack Alexandria All Marine Corps (Bulletin) Air Liaison Party Ammunition Amphibian (-ous) Amphibian tractor	BENT	pation Force Beginning evening nautical twilight Brigadier General Battalion Landing Team Battalion Branch Brigade Bureau
AKA	Aircraft, Fleet Marine Force, Pacific Cargo ship, attack Alexandria All Marine Corps (Bulletin) Air Liaison Party Ammunition Amphibian (-ous) Amphibian tractor Annual	BENT	pation Force Beginning evening nautical twilight Brigadier General Battalion Landing Team Battalion Branch Brigade Bureau Bulletin
AKA	Aircraft, Fleet Marine Force, Pacific Cargo ship, attack Alexandria All Marine Corps (Bulletin) Air Liaison Party Ammunition Amphibian (-ous) Amphibian tractor	BENT	pation Force Beginning evening nautical twilight Brigadier General Battalion Landing Team Battalion Branch Brigade Bureau
AKA	Aircraft, Fleet Marine Force, Pacific Cargo ship, attack Alexandria All Marine Corps (Bulletin) Air Liaison Party Ammunition Amphibian (-ous) Amphibian tractor Annual Army-Navy Vehicle, Radio, Communication	BENT	pation Force Beginning evening nautical twilight Brigadier General Battalion Landing Team Battalion Branch Brigade Bureau Bulletin Bureau of Medicine and Surgery
AirFMFPac AKA	Aircraft, Fleet Marine Force, Pacific Cargo ship, attack Alexandria All Marine Corps (Bulletin) Air Liaison Party Ammunition Amphibian (-ous) Amphibian tractor Annual Army-Navy Vehicle, Radio, Communication Annex	BENT	pation Force Beginning evening nautical twilight Brigadier General Battalion Landing Team Battalion Branch Brigade Bureau Bulletin Bureau of Medicine and Surgery Bureau of Naval Personnel
AirFMFPac AKA	Aircraft, Fleet Marine Force, Pacific Cargo ship, attack Alexandria All Marine Corps (Bulletin) Air Liaison Party Ammunition Amphibian (-ous) Amphibian tractor Annual Army-Navy Vehicle, Radio, Communication Annex Armor-piercing	BENT	pation Force Beginning evening nautical twilight Brigadier General Battalion Landing Team Battalion Branch Brigade Bureau Bulletin Bureau of Medicine and Surgery Bureau of Naval Personnel Caliber
AirFMFPac AKA	Aircraft, Fleet Marine Force, Pacific Cargo ship, attack Alexandria All Marine Corps (Bulletin) Air Liaison Party Ammunition Amphibian (-ous) Amphibian tractor Annual Army-Navy Vehicle, Radio, Communication Annex Armor-piercing Transport, attack	BENT	pation Force Beginning evening nautical twilight Brigadier General Battalion Landing Team Battalion Branch Brigade Bureau Bulletin Bureau of Medicine and Surgery Bureau of Naval Personnel Caliber Combat Air Patrol
AirFMFPac AKA	Aircraft, Fleet Marine Force, Pacific Cargo ship, attack Alexandria All Marine Corps (Bulletin) Air Liaison Party Ammunition Amphibian (-ous) Amphibian tractor Annual Army-Navy Vehicle, Radio, Communication Annex Armor-piercing Transport, attack Barracks ship, self-propelled	BENT	pation Force Beginning evening nautical twilight Brigadier General Battalion Landing Team Battalion Branch Brigade Bureau Bulletin Bureau of Medicine and Surgery Bureau of Naval Personnel Caliber Combat Air Patrol Captain
AirFMFPac AKA	Aircraft, Fleet Marine Force, Pacific Cargo ship, attack Alexandria All Marine Corps (Bulletin) Air Liaison Party Ammunition Amphibian (-ous) Amphibian tractor Annual Army-Navy Vehicle, Radio, Communication Annex Armor-piercing Transport, attack Barracks ship, self-propelled Transport, high speed	BENT BGen BLT Bn Br Brig Bu Bul BuMed BuPers Cal CAP Capt CAS	pation Force Beginning evening nautical twilight Brigadier General Battalion Landing Team Battalion Branch Brigade Bureau Bulletin Bureau of Medicine and Surgery Bureau of Naval Personnel Caliber Combat Air Patrol Captain Close Air Support
AirFMFPac AKA	Aircraft, Fleet Marine Force, Pacific Cargo ship, attack Alexandria All Marine Corps (Bulletin) Air Liaison Party Ammunition Amphibian (-ous) Amphibian tractor Annual Army-Navy Vehicle, Radio, Communication Annex Armor-piercing Transport, attack Barracks ship, self-propelled Transport, high speed Transport for wounded	BENT	pation Force Beginning evening nautical twilight Brigadier General Battalion Landing Team Battalion Branch Brigade Bureau Bulletin Bureau of Medicine and Surgery Bureau of Naval Personnel Caliber Combat Air Patrol Captain Close Air Support Commander, Air Support
AirFMFPac AKA	Aircraft, Fleet Marine Force, Pacific Cargo ship, attack Alexandria All Marine Corps (Bulletin) Air Liaison Party Ammunition Amphibian (-ous) Amphibian tractor Annual Army-Navy Vehicle, Radio, Communication Annex Armor-piercing Transport, attack Barracks ship, self-propelled Transport, high speed Transport for wounded Appendix	BENT BGen BLT Bn Br Brig Bu Bul BuMed BuPers Cal CAP Capt CAS CASCU	pation Force Beginning evening nautical twilight Brigadier General Battalion Landing Team Battalion Branch Brigade Bureau Bulletin Bureau of Medicine and Surgery Bureau of Naval Personnel Caliber Combat Air Patrol Captain Close Air Support Commander, Air Support Control Unit
AirFMFPac AKA	Aircraft, Fleet Marine Force, Pacific Cargo ship, attack Alexandria All Marine Corps (Bulletin) Air Liaison Party Ammunition Amphibian (-ous) Amphibian tractor Annual Army-Navy Vehicle, Radio, Communication Annex Armor-piercing Transport, attack Barracks ship, self-propelled Transport, high speed Transport for wounded Appendix Army	BENT BGen BLT Bn Br Brig Bu Bul BuMed BuPers Cal CAP Capt CAS CASCU	pation Force Beginning evening nautical twilight Brigadier General Battalion Landing Team Battalion Branch Brigade Bureau Bulletin Bureau of Medicine and Surgery Bureau of Naval Personnel Caliber Combat Air Patrol Captain Close Air Support Commander, Air Support

CCE	Chinese Communist Forces	Ed	Editor edited
	Combined Chiefs of Staff		End of evening nautical twi-
Cdr		EB1(1	light
	Commanding General	Encl	_
Chap	_	Engr	
-	=	Evac	· ·
Cin CA EBoo		Exec	
Cincarpae	Commander in Chief, Army Forces in the Pacific	FAdm	
CinCPac	Commander in Chief, Pacific		Fleet Air, West Coast
a: ana i	Fleet	FAirWing	Fire direction center
CinCPOA	Commander in Chief, Pacific Ocean Areas		Far East Air Forces
O: OTTO	Commander in Chief, United		Far East Command
Cincos	States Fleet	- ·· · · ·	Navy - Marine single - engine
0		F4U	
Cm			fighter, the Chance-Vought Corsair
CMC	Commandant of the Marine Corps	F6F	Navy - Marine single - engine
CMCS	Commandant, Marine Corps Schools		fighter, the Grumman Hell- cat
CNA	Chinese Nationalist Army	F6F-5N	Navy - Marine single - engine
	Chief of Naval Operations		night fighter, the Grum-
	Commanding Officer		man Hellcat
Co		Fld	Field
CofS			Fleet Landing Exercise
Col		Flt	
	Commander (Units)	FMF	Fleet Marine Force
Comd		FOF	Fukuoka Occupation Force
	Commander in Chief, U. S.	FRC	Federal Records Center
	Fleet	FSCC	Fire Support Coordination
Conf	Conference		Center
Const		FTP	Fleet Training Publication
CP		G-1	Division (or larger unit) Per-
Cpl			sonnel Office(r)
CT	and the second s	G-2	Division (or larger unit) In-
CV	Aircraft Carrier		telligence Office(r)
CVE	Escort Carrier	G-3	Division (or larger unit) Op-
	Chief Warrant Officer		erations and Training Of-
D	Diary		fice(r)
DA	Department of the Army	G-4	Division (or larger unit)
DC	Dental Corps		Logistics Office(r)
DE	Destroyer Escort		Garrison Forces
DepNavOps	Deputy Chief of Naval Oper-	Gd	Guard
	ations	Gen	
Dir	Director	GHQ	General Headquarters
Det			General purpose
Disp		GPO	
Dist	Distribution	Grd	
Div		GroPac	
	Died of Wounds	Gru	Group
Dtd		GSA	General Services Administra-
	Amphibian truck		tion
	-		

Hd	Head	LCVP	Landing Craft, Vehicle and
HE			Personnel
	Harassing and Interdiction	LD	Line of Departure
	History; historical		Landing Force Air Support
HMAS			Control Unit
	Ship	LMG	Light Machine Gun
HMS	His Majesty's Ship	Loc	Located
Hosp		LSD	Landing Ship, Dock
How		LSM	Landing Ship, Medium
Hq	Headquarters	LST	Landing Ship, Tank
HQMC	Headquarters Marine Corps	LST(H)	Landing Ship, Tank (Hos-
HRS	Historical Reference Section		pital)
H&S	Headquarters and Service	LSV	Landing Ship, Vehicle
HVAR	High Velocity Aircraft	Lt	
	Rocket		Lieutenant Colonel
IG	Inspector General	LtGen	Lieutenant General
IGHQ	Imperial General Headquar-	Ltr	
	ters	LVT	Landing Vehicle, Tracked
IIB	Independent Infantry Battal-	LVT(A)	Landing Vehicle, Tracked
	ion		(Armored)
IIIAC	III Amphibious Corps	MAG	Marine Aircraft Group
	Imperial Japanese Army	Maj	Major
	Imperial Japanese Navy	MajGen	
IMAC	I Marine Amphibious Corps	Mar	
IMB	Independent Mixed Brigade		Marine Fleet Air, West Coast
IMR	Independent Mixed Regiment	MarPac	Department of the Pacific,
Inf	Infantry		U. S. Marine Corps
Intel			Marine Air Support Group
Inter			Marine Aircraft Wing
	Island Command		Marine Barracks
	Judge Advocate General	MBDAG	Marine Base Defense Air-
Jnl			craft Group
JANAC	Joint Army-Navy Assessment	MCAS	Marine Corps Air Station
T 4 000	Committee	MCASD	Marine Carrier Air Support
JASCO	Joint Assault Signal Com-		Detachment
TOO	pany	MCVG	Marine Carrier Aircraft
	Joint Chiefs of Staff		Group
JICPUA	Joint Intelligence Center, Pa-	MD	Marine Detachment
IT C	cific Ocean Area Joint Logistic Command	Med	Medical
		Memo	Memorandum
	Japanese Order of Battle Joint U. S. Military Advisory	MG	Marine Gunner
JUSHAG	Group		Marine Ground Control Inter-
JWPC	Joint War Plans Committee		cept Squadron
KCRC	Kansas City Records Center	MIA	Missing in Action
KIA	Killed in Action	MID	Military Intelligence Division
KMA	Kailin Mining Administration	MilGovt	Military Government
Lant	_	Min	Minutes
	Lieutenant Commander		Military Intelligence Section
	Landing Craft, Infantry	Misc	
	Landing Craft, Support	Mm	
	or on phore		

MOTG	Marine Operational Training	Per	
	Group		Private First Class
MP	Military Police	Ph	
MS	<u>-</u>	Phib	
Msg	_		Forces
MT	Motor Transport	PhibsPac	Amphibious Forces, Pacific
N	Note		Fleet
	National Archives	Pion	
NABS		Plt	
	Naval Ammunition Depot		Pacific Ocean Areas
NARS	National Archives and Rec-	POW	
	ords Service		Division of Plans and Policies
NAS	Naval Air Station	Prelim	
Nav	Navy; Naval	Prov	
NavWesPac	Naval Forces, Western Pa-	Pt	
	cific		Public Information
NCB	Naval Construction Battalion	Pvt	Private
NCO	Noncommissioned Officer	PW	Prisoner of War
N.d	No date	RAdm	
ND	Navy Department	RAMP	Recovered Allied Military
NGF			Personnel
NHD	Naval History Division		Regimental Combat Team
No		R5D	
NOB	Naval Operating Base		transport, the Douglas
0	Officer		Skymaster
	Operational Archives Branch	Rec	
OCMH	Office of the Chief of Military	Recon	
	History	Reinf	
Ofc	Office	Ret	
OIC	Officer in Charge	Rev	
OP	Observation Post		Radioman, 1st class
Ор	Operation(s)	RN	
Oper	•	Rpt	
OPlan	-	RR'	
	Office of the Chief of Naval		Support Air Direction
Opivav	Operations		Special Action Report
0 0 1			Submarine Chaser
	Operation Order		Secret and Confidential
Ord		SCAJAP	Shipping Control Administra-
	Office of Strategic Services	CCAD	tion, Japan
OY	Navy - Marine single - engine	SUAP	Supreme Commander Allied Powers
	observation plane, the Con-	SCAT	South Pacific Combat Air
	solidated-Vultee Sentinel	SOA1	Transport Command
P, pp		SCB	Signal Corps Radio
P-47	Army single-engine fighter,	Sec	
	the Republic Thunderbolt		Secretary of the Navy
PackHow			
PBY-5A	Navy-Marine two-engine pa-		Secretary of State
	trol bomber with amphib-	Sep	-
	ian boat hull, the Consoli-	Serv	
	dated Catalina	Sgt	Sergeant

SotMai	Sergeant Major	Т	The indicate
Shpg		Trng	
_		Trps	
Sig SMS		TS	
SMS		TU	
SNLF	Squadron Special Naval Landing Force	UDT	Underwater Demolitions Team
SO		IINRRA	United Nations Relief and
	Special Operations Executive	OIVIVA	Rehabilitation Administra-
	Senior Officer Present Afloat		tion
SoPac		IISA	United States Army
SP			United States Air Force
Spd			United States Army Forces,
Spec		ODATTE	Far East
Spt		IICA EMidDae	United States Army Forces,
Sqd		ODAT MILLI ac	Middle Pacific
Sqn		IICA EDOA	United States Army Forces,
Stf		USAFFUA	Pacific Ocean Areas
Subj	•	TICACTATE	United States Army Stra-
Sum		USASTAF	
Suppl			tegic Air Forces in the Pa-
Sup		II-E-Chi-	cific
	Southwest Pacific Area	UsForChina-	TI ': 1 C: 1 T
	Table of Allowances	Tntr	United States Forces, China
Tac		Hana	Theater
	Tactical Air Force		United States Marine Corps
	The Adjutant General's Office		United States Navy
TRE	Navy - Marine single - engine		United States Naval Base
101	torpedo bomber, the Grum-		United States Naval Institute
	man Avenger		United States Naval Reserve
ТRМ	Navy - Marine single - engine		United States Ship
1011	torpedo bomber, the Gen-	USSBS	United States Strategic
	eral Motors Avenger	HOOD	Bombing Survey
TCS	Vehicle mounted, high fre-	USSK	Union of Soviet Socialist Re-
100	quency radio	**	publics
Tr/Te	Table of Equipment	V	
TF			V Amphibious Corps
TG		VAdm	
	Territory of Hawaii		Very Long Range
TIC	Target Information Center		Marine Bomber Squadron
TIO	Target Information Center	V IVI D	Marine Photographic Squad-
Tk	Tank	Mar.	ron
	Technical Manual		Marine Fighter Squadron
Tntv			Marine Carrier Fighter
	Table of Organization		Squadron
TOT		A MIL (11)	Marine Night Fighter Squad-
	Transport Quartermaster	VMO	ron
Tr			Marine Observation Squadron
	•		Marine Transport Squadron
Trans	-	VMSB	Marine Scout Bomber Squad-
	Transport Division		ron
	Transport Squadron	VMTB	Marine Torpedo Bomber
Trk	Truck		Squadron

VMTB(CVS)	Marine Carrier Torpedo	WDCOS	Chief of Staff, War Depart-
	Bomber Squadron		ment
WARCOS	Chief of Staff, War Depart-	WIA	Wounded in Action
	ment	WesPac	Western Pacific
WD		WP	White Phosphorous
WarD	<u> </u>	Wpns	Weapons
WASC	War Area Services Com-	ww	World War
	mittee	YMCA	Young Mens Christian Asso-
WD	War Department		ciation
WDC	Washington Documents Cen-	Z/A	Zone of Action
	ter	ZofA	Zone of Action

Military Map Symbols

SIZE	SYMBOLS		UNIT SYMBOLS
	Platoon/Detachment		Engineer
	Company/Battery	\boxtimes	Infantry
1.1	Battalion/Squadron		Naval Base Force
111	Regiment/Group	Recon	Reconnaissance
×	Brigade	svc	Service
xx	Division/Wing		Tank
xxx	Corps		EXAMPLES
xxxx	Army	Ō	Tank Platoon,1st Tank Battalion
UNIT	SYMBOLS	A Recon	Company A, FMF Reconnaissance Battalion
	Basic Unit	₩0-2	Marine Observation Squadron 2
	Enemy Unit	SVC 8	8th Service Regiment
USMC	Marine Unit (Serving with units of other services)	23	23d Shipping Engineer Regiment (Japanese)
EE3	Proposed Unit Location	D	Naval Base Force (Japanese)
•	Artillery	XX A mcI	Americal Division
∞	Aviation	XXX ▼	▼ Amphibious Corps
	Cavalry	EIGHTH	Eighth Army
L			

Chronology

	listing of events is limited to thin the scope of this book,	2Jan	U. S. Army troops land at Saidor, New Guinea.
and those events	treated in previous volumes to the matters discussed in	31Jan-7Feb	U. S. forces assault and capture Kwajalein and Majuro Atolls in the Marshalls.
1941 8Dec	Personnel of American Embassy Guard, Peiping, and	16-17Feb	Task Force 58 strikes Truk, revealing weakness of that base.
	of Marine Legation Guard, Tientsin, become first Ma- rine POWs in World War		U. S. forces assault and cap- ture Eniwetok Atoll in the Marshalls.
	II.	20Feb-28Mar	U. S. forces assault and cap-
	Guam surrenders to Japanese landing force.		ture the main islands of the Admiralties.
	Wake Island falls to enemy.	6Mar	1st Marine Division lands near Talasea on New Brit-
1942	U. S. and Great Britain es-	12Mar	ain in the Bismarcks. JCS issue directives to CinC-
oren	tablish Combined Chiefs of Staff (CCS).	12War	POA and CinCSWPA regarding future operations
9Mar	Java surrenders to Japanese, ending conquest of Nether- lands East Indies.	22Apr	in their respective areas. U. S. Army troops land at Aitape and Hollandia in
30Mar	Pacific Ocean divided into Pa- cific Ocean Areas under		northern New Guinea, beginning drive up the coast.
	Adm Nimitz and Southwest Pacific Area under Gen MacArthur.	6Jun	Allied forces invade the continent of Europe at Normandy.
	Bataan falls to the Japanese.		Joint War Plans Committee
6May	Corregidor and Manila Bay forts surrender.		issues study establishing 1945 Pacific invasion sched- ule for planning purposes.
1943		15Jun-9Jul	U. S. forces assault and cap-
	At Second SEXTANT Con- ference in Cairo, Allied		ture Saipan in the Marianas.
	leaders agree upon stra- tegic concept for prosecu- tion of Pacific War.	19-20Jun	Battle of the Philippine Sea. Japanese naval air arm suf- fers decisive defeat.
	don of racine war.		Premier Hideki Tojo resigns.
1944 1Jan	LtGen Alexander A. Vande-	21Jul-10Aug	U. S. forces assault and capture Guam in the Marianas.
	grift becomes 18th Com-	24Jul-1Aug	VAC troops assault and cap-
	mandant of the Marine Corps.		ture Tinian in the Mari- anas.
			811

26-29Jul	Adm Nimitz and Gen Mac- Arthur meet with President Roosevelt at Pearl Harbor	95 Nov	the Japanese capital by land-based planes. CinCPOA issues operation
11–16Sep	to determine future Pacific strategy. At OCTAGON Conference in	251107	plan for invasion of Iwo Jima; tentative date is set for 3Feb45.
	Quebec, CCS establish a new schedule of Pacific op-	15Dec	U. S. Army troops invade Mindoro in the Philippines.
	erations. Kyushu to be invaded in October and Honshu in December 1945.	25Dec	Leyte declared secure.
4 5 0			TI C A landinan an anat
15Sep	U. S. Army troops assault and capture Morotai in the Netherlands East Indies.	zJan	U. S. Army landings on east and west coasts of Min- doro.
15-30Sep	U. S. forces assault and cap- ture Peleliu and Angaur in		ComFifthFlt issues OPln 1-45 for Okinawa operation.
23Sep	the Palaus. U. S. Army troops seize	6Jan	Tenth Army Tentative OPln 1-45 for ICEBERG issued.
-	Ulithi Atoll in the Western Carolines.	9Jan	Sixth Army lands in Linga- yen Gulf area of Luzon.
30ct	JCS direct Adm Nimitz to invade Ryukyus (Operation ICEBERG) two months	15-16Jan	TF 38 carrier aircraft raid Formosa, Hong Kong, Hai- nan, and Swatow.
	following Iwo Jima operation.	24Jan	Combined air-sea bombard- ment of Iwo Jima.
	CinCPOA issues warning order for ICEBERG.	25Jan	First support mission flown by Marine dive bombers in
	First U. S. carrier raid on Okinawa.	29Jan	the Philippines. U. S. Army forces land on
140ct	VAC directed to prepare		Luzon at Subic Bay.
	plans for Iwo Jima operation.	16Feb	Final operation plan for Oki- nawa issued by Tenth
20Oct	U. S. Army troops land on Leyte in the Philippines.	16-17Feb	Army. TF 38 aircraft raid Tokyo
210ct	Marine Carrier Groups, Air-		area.
	FMFPac, activated at MC-AS, Santa Barbara, California.	17Feb	Joint Expeditionary Force for Okinawa assembles and begins rehearsals.
23–25Oct	Battle of Leyte Gulf. U. S. naval forces eliminate Jap- anese surface fleet as a	19Feb-16Mar	VAC assaults and captures Iwo Jima in the Volcano Islands.
	major threat.	1Mar	
	CinCPOA issues Joint Staff Study outlining plans for Okinawa operation.		planes begin preliminary air bombardments of Oki- nawa.
28Oct	CNO directs the formation of the Marine Air Support		U. S. Army troops land on Mindanao.
24Nov	Division. Saipan-based B-29s bomb Tokyo in the first attack on	11Mar	Gen Buckner places Tenth Army OPln 1-45 into effect by dispatch.

CHRONOLOGY 813

18-19Mar	TF 58 strikes Kyushu, Kure, and Inland Sea areas.	6Apr	XXIV Corps divisions first encounter strong enemy re-
19Mar	USS Block Island, first Marine escort carrier com-		sistance on the southern front.
	missioned, departs San Diego for war duty in the Pacific with MCVG-1 embarked.	6-7Apr	First of ten major Kamikaze attacks mounted on Allied shipping in waters off Okinawa.
	Western Islands Attack Group carrying assault troops of 77th Infantry Di- vision sorties from Leyte Gulf for the opening phase of ICEBERG.	7Apr	TAF aircraft begin operations from Okinawa fields. TF 58 planes sink Yamato, Yahagi, and four Japanese destroyers in the Battle of the East China Sea.
23Mar	Carrier strikes, intensive sur- face bombardment, under- water demolition, and mine- sweeping operations begin	-	Gen Mulcahy, commanding TAF, assumes control of aircraft ashore.
	preinvasion preparations against Okinawa.	9–10Apr	3/105 of the 27th Infantry Division assaults and cap- tures Tsugen Shima, the
	Preassault staging of ICE-BERG force begins.		only defended island in the Eastern Islands group.
	77th Infantry Division assaults and captures Kerema Retto and Keise Shima.	10Apr	27th Infantry Division (less 3/105) lands on Okinawa to reinforce XXIV Corps. 2d Marine Division returns
26Mar	TF 57 begins first of 10 attacks between this date and 20Apr against Sakashima	11Apr	to Saipan. Heavy $Kamikaze$ attacks mounted against TF 58.
27Mar	Gunto. Transport and covering forces of the Joint Expeditionary Force sortie from Leyte	12Apr	President Roosevelt dies, is succeeded by Vice President Truman.
	Gulf and Ulithi for ICE- BERG.	-	TF 58 aircraft raid Kyushu. 77th Infantry Division in-
	Demonstration Group, carry- ing troops of 2d Marine Di-	-	vades Ie Shima. Gen Buckner establishes his
1Apr	vision, leaves Saipan. Tenth Army, comprised of IIIAC and XXIV Corps makes unopposed landing	18Apr	CP on Okinawa. 81st Infantry Division released as Area Reserve by CinCPOA.
	on Okinawa; Yontan and Kadena airfields secured.	19Apr	XXIV Corps begins major assault against outer ring
2Apr	Forward elements of the 7th Infantry Division reach the eastern coast of Okinawa,	20Apr	capture Motobu Peninsula.
3Apr	severing the island. 1st Marine Division troops reach the east coast.	22Apr	Phase II of ICEBERG com- pleted with end of all or- ganized major resistance in
5Apr	Reconnaissance of the East- ern Islands begins.		northern Okinawa and Ie Shima. Phase I continues.

29Apr	German and Italian troops in	24-25May	6th Marine Division moves
	northern Italy surrender to Allied troops.		to outskirts of Naha. 7th Infantry Division ad-
30Apr	1st Marine Division begins relief of 27th Infantry Di- vision on right (west) of Tenth Army line. 77th Infantry Division re-	25May	vances on Yonabaru. JCS direct the invasion of Japan, Operation OLYM- PIC, with a target date of 1Nov45.
	lieves the 96th Infantry Division in XXIV Corps zone.	26May	Enemy movement south of Shuri observed by spotter planes.
	Attempted Thirty - second Army counterlanding on west coast of Okinawa blunted.	27May	Third Fleet relieves Fifth Fleet. Gen Buckner now directly responsible to CinCPOA for operations of
4May	27th Infantry Division re- lieves 6th Marine Division in northern Okinawa.	30May	the Tenth Army. 5th Marines captures Shuri Castle.
7May	IIIAC takes over the western zone of the Tenth Army front in southern Okinawa.	2Jun	VAC reports by dispatch to Sixth Army for purposes of planning for OLYMPIC.
	Nazi Germany surrenders unconditionally.	3-4Jun	RCT-8 secures Iheya Shima.
8May	First elements of the 6th Marine Division enter III-	4Jun	6th Marine Division assaults Oroku Peninsula.
	AC lines.	9Jun	RCT-8 secures Aguni Shima.
11May	Tenth Army launches coordinated attack across entire	11-12Jun	Organized resistance ends on Oroku Peninsula.
	front.	14Jun	JCS order commanders in Pa-
12May	Tori Shima occupied.		cific to prepare plans for
13-14May	Task Force 58 strikes launched against Kyushu.		immediate occupation of Japan.
17May	Adm Hill relieves Adm Tur- ner as control of all forces ashore passes to Gen Buck-	18Jun	Gen Buckner killed in action; Gen Geiger assumes com- mand of Tenth Army.
	ner, who assumes respon- sibility to ComFifthFlt for	21Jun	Organized resistance ends on Okinawa.
	defense and development of captured positions.	22Jun	Official flag-raising ceremony at Tenth Army headquar-
20May-4Jun	Bulk of Japanese Thirty-sec- ond Army withdraws under		ters marking capture of Okinawa.
	cover of rain from the Shuri bastion to new posi-	23Jun	Gen Stilwell assumes command of Tenth Army.
•	tions in Kiyamu Peninsula. 7th Infantry Division recommitted on the east coast to encircle Shuri.	30Jun	Completion of the mop-up of southern Okinawa. General Rockey relieves Gen Geiger as commander of IIIAC.
24May	Japanese airborne suicide group lands on Yontan air- field; all enemy destroyed.		FMFPac Reconnaissance Battalion secures Kume Shima.

1Jul	Marine escort carriers sup- port Allied landings on	28Aug	Task Force 31 enters Tokyo Bay.
	Balikpapan. TF 51 dissolved by CinCPOA: Gen Stilwell assumes re-		First advance units of occu- pation force land at Atsugi Airfield.
	sponsibility for defense and development of Okinawa Gunto.	30Aug	L-Day for the occupation of Yokosuka. Marines of 2/4 land on Futtsu Saki at
3Jul	Gen Geiger relieves Gen Smith as commander of FMFPac.		0558. General Clement accepts surrender of Yokosuka Naval Base.
	Philippines campaign de- clared ended.		Army airborne units land at Atsugi to occupy Yoko-
	TF 58 aircraft mount strike against Tokyo.		hama area. Gen MacArthur lands in
15Jul	IIIAC detached from Tenth Army and placed under op- erational control of FMF- Pac.	1Sep	Japan. VAC headquarters departs Hawaiian Islands for occupation of Kyushu.
16Jul	Atomic bomb successfully tested at Los Alamos, New Mexico.	2Sep	Japanese Empire formally surrenders to Allies in cere- monies on board USS Mis-
26Jul	Allies issue Potsdam Declaration.	6San	souri in Tokyo Bay. Disbandment of Fleet Land-
1Aug	Heaviest B-29 raid in war on Japan.	обер	ing Force. Marine component returns to duty as
4Aug	27th Infantry Division reaches Hedo Misaki, end-	7Sen	ships' detachments. Gen Stilwell accepts the sur-
	ing three and a half-month mopping up action in northern Okinawa.		render of the Japanese Ryukyus garrisons signify- ing the beginning of Amer-
6Aug	Tinian - based B-29 drops atomic bomb on Hiroshima.		ican political hegemony in Okinawa.
8Aug	ComThirdFlt OPln 10-45 for the occupation of Japan is distributed.	19Sep	Led by Gen Worton, IIIAC advance party departs Guam for North China.
9Aug	Tinian - based B-29 drops atomic bomb on Nagasaki.	22Sep	5th Marine Division arrives and lands at Sasebo.
10 4	Russia invades Manchuria.	23Sep	First elements of 2d Marine
	Japan sues for peace. 4th Marines (Reinforced),		Division (2d and 6th Marines) land at Nagasaki.
	comprising the Yokosuka Landing Force, departs Guam for Japan.		6th Marine Division (less 4th Marines) begins loading operations at Guam for de-
15Aug	Hostilities against Japan of- ficially suspended.	24Sep	ployment to China. Gen Krueger, commander of
21Aug	CinCPac issues warning order to IIIAC for occupation of North China.		the Sixth Army, assumes command of all occupation forces ashore on Kyushu.
27Aug	Ships of the Third Fleet enter Sagami Wan.		Gen Worton and his party arrive in Tientsin.

26Sep	IIIAC, less the 6th Division, departs Okinawa for China.	20Nov	4th Marines detached from administrative control of
-	VAC publishes the operation order for occupation of Fukuoka.		6th Division and placed directly under FMFPac. MAG-22 redeployed from
30Sep	IIIAC, including the 1st Marine Division and attached units, arrives at Taku Bar and begin unloading for occupation duties. Leading elements of Fukuoka	24Nov	Japan to the United States. Control of former 5th Marine Division zone of responsi- bility in Japan passes to 2d Marine and 32d Infantry Divisions as the 5th pre-
	Occupation Force under command of Gen Robinson arrive in Fukuoka.	28Nov	
	1/7 lands at Chinwangtao. In Tientsin, Gen Rockey ac-	5Dec	banded at Camp Pendleton. First ships carrying 5th Division troops leave Japan.
	cepts the surrender of the 50,000 Japanese troops in the Tientsin, Tangku, and	24Dec	Gen Shepherd relieved by Gen Howard as commander of the 6th Marine Division.
	Chinwangtao areas. First major armed clash be- tween Marines and Chinese	28Dec	3d Marine Division (less 1/3 in the Bonins and 2/21 on Truk) disbanded on Guam.
	Communists in North China takes place on Tientsin-Peiping road.	31Dec	VAC relieved of all occupa- tion duties. Eighth Army
	1st Marine Aircraft Wing headquarters established at the French Arsenal near the airfield east of Tientsin.		assumes command of all occupation troops in Japan. 3d Marine Aircraft Wing disbanded at Ewa, T.H.
110ct	6th Marine Division begins landing at Tsingtao.	1946 8Jan	VAC departs Sasebo for San
15Oct	IIIAC Corps Shore Brigade disbanded and its duties taken over by 7th Service Regiment, FMFPac.	21Jan	Diego. 2d Marine Division relieves 32d Infantry Division of occupation duties on Kyu-
22Oct	First group of Japanese repatriates leave Tientsin for home.	5Feb	banded at Camp Pendleton.
240ct	Fukuoka Occupation Force dissolved when it is relieved by 32d Infantry Division.	11Feb	2d Marine Division reduced to peacetime strength when third battalion of each in-
25Oct	Gen Shepherd and LtGen Chen Pao-Tsang, CNA, act- ing for the Nationalist gov- ernment, accept the formal surrender of the Japanese garrison in Tsingtao and on the Shantung Peninsula.	14Feb	fantry regiment and last lettered battery of each artillery battalion relieved of occupation duties and sent home for disbandment. IIIAC issues operation plan for the reduction of its forces to conform to new
19Nov	Repatriation runs begin from Tsingtao.		Marine Corps peacetime tables of organization.

15Feb	VAC disbanded at San Diego.	29Jul	Chinese Communists ambush
11Mar	IIIAC directs the formation of six liaison teams for		a Peiping-bound Marine supply convoy at Anping.
	assignment to Executive Headquarters to supervise the truce in China.	3Sep	4th Marines, less 3/4, em- barks for Norfolk to be- come a component of the
26Mar	6th Marine Division dis- banded at Tsingtao.		2d Marine Division. Marine Forces, Tsingtao, disbanded, and 3/4 (Reinbanded)
31Mar	4th Marine Aircraft Wing disbanded at San Diego. 9th Marine Aircraft Wing disbanded at Cherry Point.		forced) comes under opera- tional control of Com- mander, Naval Facilities, Tsingtao.
_	3d Marine Brigade activated at Tsingtao.1st Marine Division completes	18Sep	Gen Howard relieves Gen Rockey as commander of
101111	redeployment in Hopeh.	30Sep	1st Marine Division. Last relief of Marine rail
17Apr	command of 3d Brigade to	0020p	guards by Nationalist troops takes place.
10Jun	Gen Clement. IIIAC Corps Headquarters and Corps Troops dis- banded.	30Oct	Chinese Communists stage raid on 1st Marine Division ammunition supply point at Hsin Ho.
·	Gen Rockey becomes CG, 1st Marine Division (Reinforced) and Marine Forces, China, the latter a task force designation for the division and 1st Wing. 3d Marine Brigade disbanded		Activation of FMFLant at Camp Lejeune, with the commander of the 2d Ma- rine Division assigned addi- tional duties as CG, FMF- Lant.
	at Tsingtao. Most of its organic units now comprise 4th Marines (Reinforced) or Marine Forces, Tsingtao, with Gen Clement commanding.	1947 5Jan	7th Marines embarks and sails from Chinwangtao for the United States, re- porting to FMFPac for operational and adminis-
15Jun	2d Marine Division relieved of occupation duties in Japan by 24th Infantry Division.	18Jan	trative control. 11th Marines, in company with the 1st Tank Battalion (—), sails from Chinwang-
24Jun	2d Marine Division headquar- ters departs Sasebo for its new home at Camp Le- jeune, North Carolina.	5Apr	tao for Guam. Marine ammunition supply point at Hsin Ho struck again by Chinese Commu-
15Jul	With departure of last repatriation ship from Tangku, more than 540,000 Japanese have been repatriated from North China under Marine supervision.	1May	nists in even greater force. FMFWesPac activated at Tsingtao with Gen Pfeiffer in command. AirFMFWes- Pac activated the same date with Col Hart commanding.

12May	Marine activities in Hopeh reduced and center in Tientsin as last motor con-	1Sep	1st Marine Division rear echelon departs China.
	voy carrying 5th Marines gear clears Peiping and the regiment sails from China for Guam.		AirFMFWesPac ceases flight operations at Tsangkou Field, as last shore-based
20May	1st Marines depart Tientsin for Tsingtao.	8Feb	Marine planes fly out of China. Major portion of FMFWes-
20Jun	1st Marine Division head- quarters and detached units		Pac departs Tsingtao for United States.
	depart China for San Diego, leaving behind the division rear echelon, which reports to FMFWesPac for operational control.	26May	Last Marines leave China, as elements of Company C, 7th Marines, depart Tsingtao on board USS Manchester.

Fleet Marine Force Status-30 April 1945 1

	Strength			
Units and Locations	US	мс	USI	N
	Off	Enl	Off	Enl
Outside U.S.A.				
Hawaiian Area				
Oahu				
Headquarters and Service Battalion, FMFPac	244	1,265	42	29
Signal Battalion, FMFPac	72	415	49	0
Tactical and Gunfire-Air Observation Training Center (Pro-		ļ		
visional), FMFPac	35	12	0	0
Transient Center, FMFPac	260	8,106	40	284
45th Replacement Draft, FMFPac	36	1,012	0	0
62d Replacement Draft, FMFPac	47	1,050	0	0
Headquarters Company, Supply Service, FMFPac	103	352	0	3
6th Base Depot, Supply Service, FMFPac	134	2,865	9	62
41st Depot Company, Supply Service, FMFPac	4	160	0	0
Marine Air Support Control Units, Amphibious Forces,			_	
Pacific Fleet	95	272	0	4
Headquarters Squadron, AirFMFPac	87	232	7	0
Air Warning Squadron-11, 3d MAW	26	312	0	7
Headquarters Squadron-3, 3d MAW	102	797	10	30
Marine Observation Squadron-4, 3d MAW	11	34	0	0
Marine Observation Squadron-5, 3d MAW	11	27	0	0
Service Squadron-14, 3d MAW	15	379	1	0 8
Marine Transport Squadron-953, 3d MAW	91 18	451 86	0	0
Marine Utility Squadron-1, 3d MAW	19	70	0	0
Marine Utility Squadron-3, 3d MAW	22	141	5	15
Headquarters Squadron-44, MASG-44 Service Squadron-44, MASG-44	18	461	0	0
Marine Fighter Squadron-215, MASG-44	93	301	1	4
Marine Torpedo-Bomber Squadron-332, MASG-44	22	326	1	4
Marine Scout-Bomber Squadron-323, MASG-44	48	290	i	7
Area Sub-Total	1,613	19,416	166	457

	Strength				
Units and Locations	US	USMC		N	
	Off	Enl	Off	Enl	
Hawaii					
5th Marine Division	847	14,855	129	938	
11th Amphibian Tractor Battalion, FMFPac	27	508	2	8	
5th Amphibian Truck Company, FMFPac	7	187	0	0	
5th Joint Assault Signal Company, FMFPac	33	404	14	0	
2d Marine Detachment (Provisional), FMFPac	11	254	0	4	
3d Rocket Detachment (Provisional), FMFPac	3	52	0	0	
Corps Evacuation Hospital I, FMFPac	0	1	27	225	
6th Separate Laundry Platoon, FMFPac	1	57	0	0	
8th Field Depot, Supply Service, FMFPac	99	1,580	5	31	
1st Service and Supply Battalion, Supply Service, FMFPac	30	639	2	13	
27th Replacement Draft, FMFPac	27	213	2	12	
31st Replacement Draft, FMFPac	3	28	1	1	
Area Sub-Total	1,088	18,778	182	1,232	
Kaui					
1st Marine Detachment (Provisional), FMFPac	14	276	3	11	
3d Service and Supply Battalion, Supply Service, FMFPac	27	563	ő	9	
Area Sub-Total	41	839	3	20	
Maui					
Headquarters and Service Battalion, VAC	107	699	11	60	
Medical Battalion, VAC	1	97	29	230	
Motor Transport Battalion, VAC	6	110	0	0	
Signal Battalion, VAC	65	738	3	14	
2d Bomb Disposal Company, VAC	12	71	0	0	
Air Delivery Section, Headquarters and Service Battalion,		1			
VAC	3	83	0	0	
4th Marine Division	836	15,317	126	1,043	
1st FMFPac Amphibian Tractor Group Headquarters			ł		
(Provisional)	4	4	0	0	
3d Amphibian Tractor Battalion FMFPac	47	551	2	11	
5th Amphibian Tractor Battalion, FMFPac	31	511	3	28	
10th Amphibian Tractor Battalion, FMFPac.	33	523	3	29	
2d Armored Amphibian Tractor Battalion, FMFPac	37	812	4	34	
3d Military Police Battalion (Provisional), FMFPac	19	336	0	0	
12th Motor Transport Battalion (Provisional), FMFPac	28	518	1	1	
4th Amphibian Truck Company (Provisional), FMFPac	6	181	0	0	
1st Joint Assault Signal Company, FMFPac.	33	395	13	0	
2d Separate Topographical Company, FMFPac.	6	78	0	0	
2d Separate Laundry Platoon, FMFPac	1	64	0	0	
8th Separate Laundry Platoon, FMFPac	1	62	0	0	

		Streng	th	
Units and Locations	US	мс	usn	
	Off	Enl	Off	Enl
1st Separate Radio Intelligence Platoon, FMFPac	1	49	0	0
5th Separate Radio Intelligence Platoon, FMFPac	1	49	0	. 0
3d Marine Detachment (Provisional), FMFPac	10	272	. 0	3
1st Rocket Detachment (Provisional), FMFPac	1	5 7	0	0
2d Service and Supply Battalion, Supply Service, FMFPac	34	1,031	2	10
55th Replacement Draft, FMFPac	36	1,256	. 0	0
59th Replacement Draft, FMFPac		1,251	0	0
Area Sub-Total	1,394	25,115	197	1,470
Midway				
6th Defense Battalion	29	710	3	. 21
Headquarters Squadron 23, MAG-23	25	173	6	14
Service Squadron 23, MAG-23		602	0	0
Marine Fighter Squadron 324, MAG-23		225	1	8
Marine Scout-Bomber Squadron 343, MAG-23		291	1	8
Area Sub-Total	162	2,001	11	51
Southwest Pacific				
Lingayen				
Headquarters Squadron 24, MAG-24	36	119	8	22
Service Squadron 24, MAG-24	19	481	0	0
Marine Scout-Bomber Squadron 133, MAG-24		285	1	8
Marine Scout-Bomber Squadron 241, MAG-24	55	281	1	8
Area Sub-Total	158	1,166	10	38
Luzon	=====	_		
Marine Scout-Bomber Squadron 244, MAG-24	47	298	1	8
Mindanao			<u></u>	
At TV or the Constant O to MATE	18	S 249	0	6
Air Warning Squadron 3, 1st MAW	17	243	ŏ	6
Air Warning Squadron 4, 1st MAW	27	148	13	24
Headquarters Squadron 12, MAG-12	1	469	0	0
Service Squadron 12, MAG-12		229	i	8
Marine Fighter Squadron 115, MAG-12	52	216	1	8
Marine Fighter Squadron 211, MAG-12	64	188	2	8
Marine Fighter Squadron 218, MAG-12	50	247	1	8
Marine Fighter Squadron 313, MAG-12	50	134	9	20
Headquarters Squadron 32, MAG-32	. 28	194	<i>ਹ</i>	20

		Strength			
Units and Locations	US	мс	US	N	
	Off	Enl	Off	Enl	
Service Squadron 32, MAG-32	24	513	0	0	
Marine Bombing Squadron 611, MAG-32	70	471	1	8	
Marine Scout-Bomber Squadron 142, MAG-32		292	1	8	
Marine Scout-Bomber Squadron 236, MAG-32		278	1	8	
Marine Scout-Bomber Squadron 243, MAG-32		284	i	8	
Marine Scout-Bomber Squadron 341, MAG-32		272	1	8	
Area Sub-Total	641	4,233	32	128	
Samar					
Headquarters Squadron 14, MAG-14	31	129	9	19	
Service Squadron 14, MAG-14	23	508	0	0	
Marine Fighter Squadron 221, MAG-14	52	204	1	8	
Marine Fighter Squadron 222, MAG-14	53	196	$\bar{1}$	8	
Marine Fighter Squadron 223, MAG-14	53	194	1	8	
Marine Fighter Squadron 251, MAG-14	53	210	1	8	
Area Sub-Total	265	1,441	13	51	
Auckland, New Zealand					
3d Field Depot, Supply Service, FMFPac	15	92	0	0	
Banika, Russell Islands				·	
th Base Depot, Supply Service, FMFPac	98	2,818	6	42	
Emirau	=======================================				
Headquarters Squadron 61, MAG-61	30	158	9	18	
Service Squadron 61, MAG-61	26	429	1	15	
Marine Bombing Squadron 413, MAG-61	65	392	1	9	
Marine Bombing Squadron 433, MAG-61	68	410	1	8	
Marine Bombing Squadron 443, MAG-61	69	436	1	8	
Area Sub-Total	258	1,825	13	58	
Green Island					
Marine Bombing Squadron 423, MAG-61	70	437	1	8	
Guadal can al					
outh Pacific Echelon (Provisional), FMFPac	14	74	1	3	
th Casual Company (Provisional), FMFPac	13	104	2	28	

		Strengt	th	
Units and Locations	US	мс	US	N
	Off	Enl	Off	Enl
2d Field Service Command, Supply Service, FMFPac4th Service and Supply Battalion, Supply Service, FMFPac	12 34	34 818	0 3	0 14
Area Sub-Total	73	1,030	6	45
Los Négros				-
Marine Air Detachment 1, 1st MAW Marine Service Squadron 25, MAG-25	58 20	477 385	4 0	15
Area Sub-Total	78	862	4	15
Munda, New Georgia				
Marine Air Base Squadron 1, 4th MAW	12	357	2	15
Torokina, Bougainville				
Headquarters Squadron 1, 1st MAW Headquarters Squadron 25, MAG-25. Marine Transport Squadron 152, MAG-25. Marine Transport Squadron 153, MAG-25.	23 23 55 58	196 196 322 317	5 5 1 1	18 18 8 8
Area Sub-Total	159	1,031	12	52
Central Pacific				-
Okinawa				
Headquarters and Service Battalion, IIIAC. Medical Battalion, IIIAC. Signal Battalion, IIIAC. Headquarters Battery, Corps Artillery, IIIAC. 1st Bomb Disposal Company, IIIAC. Air Delivery Section, Headquarters and Service Battalion,	134 1 81 33 12	955 99 883 227 73	10 30 4 3 0	31 233 10 8
IIIAC 1st Marine Division 6th Marine Division Amphibious Reconnaissance Battalion, FMFPac 1st Amphibian Tractor Battalion, FMFPac 1st Armored Amphibian Tractor Battalion, FMFPac 1st Military Police Battalion, FMFPac 1st 155mm Howitzer Battalion, FMFPac	2 882 929 20 34 42 32 34	150 16,994 16,578 279 540 831 452 587	0 141 123 0 3 4 0 2	1,059 998 13 28 36 0
1st Separate Engineer Battalion, FMFPac	46 54	827 1,270	3 4	20 32

		Strength			
Units and Locations	US	мс	USN		
	Off	Enl	Off	Enl	
3d Armored Amphibian Tractor Battalion (Provisional),					
FMFPac	40	789	3	34	
3d 155mm Howitzer Battalion, FMFPac	32	591	2	10	
4th Amphibian Tractor Battalion, FMFPac.	29	468	3	29	
5th Antiaircraft Artillery Battalion, FMFPac	59	1,259	4	30	
6th 155mm Howitzer Battalion, FMFPac	32	591	2	10	
7th 155mm Howitzer Battalion, FMFPac	31	644	2	12	
8th Amphibian Tractor Battalion, FMFPac	29	531	2	28	
8th Antiaircraft Artillery Battalion, FMFPac	61	1,276	4	30	
8th 155mm Howitzer Battalion, FMFPac	31	644	2	13	
9th Amphibian Tractor Battalion, FMFPac	26	492	2	9	
9th 155mm Howitzer Battalion, FMFPac	33	638	2	13	
11th Motor Transport Battalion, FMFPac	99	558	2	10	
16th Antiaircraft Artillery Battalion, FMFPac	58	1,283	4	31	
Headquarters Battery, 1st Antiaircraft Artillery Group,		, -			
FMFPac	22	144	0	2	
Headquarters Battery, 2d Field Artillery Group (Provisional),			•	_	
FMFPac	11	77	0	1	
1st Separate Topographical Company, FMFPac	7	121	o l	ō	
3d Amphibian Truck Company (Provisional), FMFPac	6	192	0	0	
4th Joint Assault Signal Company, FMFPac	36	344	13	108	
6th Amphibian Truck Company (Provisional), FMFPac	6	188	0	0	
6th Joint Assault Signal Company, FMFPac.	39	422	13	Õ	
1st War Dog Platoon, FMFPac	1	79	0	ő	
3d Separate Laundry Platoon, FMFPac.	1	55	ŏ	ŏ	
3d Separate Radio Intelligence Platoon, FMFPac	2	46	0	0	
4th War Dog Platoon, FMFPac	$\overline{1}$	79	0	Ö	
5th Separate Laundry Platoon, FMFPac	$\bar{1}$	57	ŏ	0	
7th Separate Laundry Platoon, FMFPac	1	62	ŏ	Ö	
4th Rocket Detachment (Provisional), FMFPac	3	58	ŏ	ŏ	
5th Rocket Detachment (Provisional), FMFPac.	2	55	ŏ	Ö	
Corps Evacuation Hospital II, FMFPac	0	0	36	237	
Corps Evacuation Hospital III, FMFPac	o l	ŏ	17	151	
7th Field Depot, Supply Service, FMFPac	132	3,456	6	54	
26th Replacement Draft, FMFPac	34	961	4	23	
29th Replacement Draft, FMFPac	51	1,169	$\hat{2}$	5	
32d Replacement Draft, FMFPac	57	1,169	5	25	
33d Replacement Draft, FMFPac	43	952	ŏ	16	
Headquarters Squadron 2, 2d MAW*	70	386	28	20	
Marine Observation Squadron 6, 2d MAW	8	28	0	0	
Marine Observation Squadron 7, 2d MAW	9	28	ő	Õ	
Marine Observation Squadron 3, 4th MAW	13	29	ŏ	ŏ	
Marine Torpedo-Bomber Squadron 131, MAG-21	59	394	1	8	
Headquarters Squadron 31, MAG-31	18	100	7	20	
Service Squadron 31, MAG-31	25	522	0	0	

		Streng	th	
Units and Locations	US	MC	USN	
	Off	Enl	Off	Enl
Marine Fighter Squadron 224, MAG-31	54	224	1	8
Marine Fighter Squadron 311, MAG-31	56	224	1	8
Marine Fighter Squadron 441, MAG-31		224	1	8
Marine Night Fighter Squadron 542, MAG-31	41	218	1	8
Headquarters Squadron 33, MAG-33	31	130	6	19
Service Squadron 33, MAG-33	22	548	0	4
Marine Fighter Squadron 312, MAG-33	63	213	1	8
Marine Fighter Squadron 322, MAG-33	63	214	1	8
Marine Fighter Squadron 323, MAG-33	61	223	1	7
Marine Night Fighter Squadron 543, MAG-33	42	218	1	8
Marine Torpedo-Bomber Squadron 232, MAG-33	56	307	1	8
Headquarters Squadron 43, MAG-43	48	213	5	5
Air Warning Squadron 6, MAG-43	19	258	0	6
Air Warning Squadron 7, MAG-43	24	272	0	6
Air Warning Squadron 8, MAG-43	24	295	0	6
Area Sub-Total	4,241	65,931	516	3,555
Marine Carrier-based Aviation				
On board USS Bennington (CV-20)				
Marine Fighter Squadron 112, MAG-42 Marine Fighter Squadron 123, MAG-42	34 34	168 131	0	3 5
On board USS Block Island (CVE-106)				
Carrier Air Support Detachment 1, MCVG-1	10	227	0	2
Marine Carrier Torpedo-Bomber Squadron 233, MCVG-1 Marine Carrier Fighter Squadron 511, MCVG-1	20 29	45 9	1	1 0
On board USS Bunker Hill (CV-17)				
M : Till G lee 001 MAC 40	20	197		4
Marine Fighter Squadron 221, MAG-42 Marine Fighter Squadron 451, MAG-42	39 36	137 169	0	3
On board USS Gilbert Islands (CVE-107)				
Carrier Air Support Detachment 2, MCVG-2	11 20 30	228 45 8	0 0 1	2 0 0

		Streng	gth	
Units and Locations		SMC	U	SN
	Off	Enl	Off	Enl
On board USS Vella Gulf (CVE-111)				
Carrier Air Support Detachment 3, MCVG-3	11	226	0	2
Marine Carrier Torpedo-Bomber Squadron 234, MCVG-3	20	45	0	0
Marine Carrier Fighter Squadron 513, MCVG-3	30	8	1	0
Area Sub-Total	386	1,723	7	24
Angaur				
7th Antiaircraft Artillery Battalion, FMFPac	54	1,239	4	29
Engebi				
Headquarters Squadron 22, MAG-22	26	112	8	19
Service Squadron 22, MAG-22	23	510	Ö	0
Air Warning Squadron 1, MAG-22	19	228	0	6
Marine Fighter Squadron 113, MAG-22	55	224	1	8
Marine Fighter Squadron 422, MAG-22	52	224	1	8
Headquarters Squadron 94, MAG-94	32	225	8	19
Service Squadron 94, MAG-94	19	601	0	0
Marine Night Fighter Squadron 533, MAG-94	44	269	1	9
Marine Scout-Bomber Squadron 151, MAG-94	38	310	1	8
Area Sub-Total	308	2,703	20	77
Eniwetok =				
51st Defense Battalion, FMFPac	63	1,317	6	32
Marine Fighter Squadron 111, MAG-94	41	257	1	8
Area Sub-Total	104	1,574	7	40
Guam				
Forward Echelon, Headquarters, FMFPac	21	78	0	0
Headquarters Battery, Corps Artillery, VAC	25	218	5	9
3d Marine Division	934	15,469	127	1,046
Transient Center, Forward, FMFPac	126	1,408	22	119
War Dog Training and Administrative Headquarters (Pro-		į		110
visional), FMFPac	2	35	0	0
1st Amphibian Tractor Battalion, FMFPac	73	548	104	447
9th Antiaircraft Artillery Battalion, FMFPac.	4	1 220	0	0
14th Antiaircraft Artillery Battalion, FMFPac.	58 56	1,239	4	30
52d Defense Battalion, FMFPac.	67	1,234	4	28
	ויט	1,252	7	33

		Stren	igth	
Units and Locations	U	SMC	US	N N
	Off	Enl	Off	Enl
2d Military Police Battalion, FMFPac		418	0	1
5th 155mm Howitzer Battalion, FMFPac	32	661	2	10
10th 155mm Howitzer Battalion, FMFPac	32	684	2	12
11th 155mm Howitzer Battalion, FMFPac	35	664	2	14
12th 155mm Howitzer Battalion, FMFPac	33	653	2	13
2d Separate Engineer Battalion, FMFPac	67	844	3	20
Headquarters Battery, 2d Antiaircraft Artillery Group (Provisional), FMFPac	18	138	0	1
3d Joint Assault Signal Company, FMFPac		355	14	0
1st Separate Laundry Platoon, FMFPac		60	0	0
4th Separate Radio Intelligence Platoon, FMFPac		48	. 0	ő
3d War Dog Platoon, FMFPac.		66	0	0
6th War Dog Platoon, FMFPac		60	0	0
7th War Dog Platoon, FMFPac.	1	58	0	0
1st Field Service Command, Supply Service, FMFPac	l .	82	1 1	1
5th Field Depot, Supply Service, FMFPac	1	3,001	5	65
46th Replacement Draft, FMFPac.	J	1,201	0	1
54th Replacement Draft, FMFPac.		1,201	0	0
56th Replacement Draft, FMFPac.	35	1,210	0	0
57th Replacement Draft, FMFPac	18	570	0	0
63d Replacement Draft, FMFPac.	50	1,250	0	0
64th Replacement Draft, FMFPac.	50	1,230		0
Marine Photographic Squadron 354, 4th MAW*	47	288	1 1	4
Headquarters Squadron 21, MAG-21	47	239	9	20
Service Squadron 21, MAG-21	23	485	0	0
Air Warning Squadron 2, MAG-21	19	243	0	6
Marine Fighter Squadron 225, MAG-21		208	1	9
Marine Night Fighter Squadron 534, MAG-21	ſ	217	1 1	8
,	33 11	44	0	1
Marine Observation Squadron 1, MAG-21 Marine Observation Squadron 8, MAG-21	9	28	0	0
Marine Transport Squadron 252, MAG-21	61	_	1	8
Marine Transport Squadron 252, MAG-21	82	344 313	1 1	8
Marine Transport Squadron 255, MAG-21 Marine Transport Squadron 952, MAG-21	65	323	1	8
Marine Utility Squadron 2, MAG-21	19	118	0	0
Marine Fighter Squadron 314, MAG-22	63	225	1	8
Area Sub-Total	2,031	28,107	290	1,838
Kwajalein	====			
•				
Headquarters Squadron 4, 4th MAW	106	698	7	15
Headquarters Squadron 15, MAG-15	17	116	4	15
Marine Bombing Squadron 613, MAG-94	67	452	2	8
Marine Fighter Squadron 155, MAG-94	39	341	1	7
Area Sub-Total	229	1,607	14	45

		Stren	gth	
Units and Locations	US	вмс	US	
	Off	Enl	Off	Enl
Majuro				
Headquarters Squadron 13, MAG-13	23	130	5	19
Service Squadron 13, MAG-13		478	0	0
Marine Scout-Bomber Squadron 231, MAG-13		317	1	8
Marine Scout-Bomber Squadron 331, MAG-13		315	1	8
Area Sub-Total	154	1,240	7	35
Peleli u				
4th Antiaircraft Battalion, FMFPac	38	900	4	38
12th Antiaircraft Artillery Battalion, FMFPac		1,248	4	30
3d Base Headquarters Battalion, FMFPac		233	29	9
10th Service Battalion (Provisional), Supply Service,	1			
FMFPac	16	331	0	5
Headquarters Squadron 11, MAG-11		131	2	0
Service Squadron 11, MAG-11		736	8	19
Marine Fighter Squadron 114, MAG-11		256	1	8
Marine Fighter Squadron 121, MAG-11	1 1	221	1	8
Marine Fighter Squadron 122, MAG-11		222	0	8
Marine Night Fighter Squadron 541, MAG-11		219	1	8
Marine Torpedo-Bomber Squadron 134, MAG-11		367	1	8
Area Sub-Total	428	4,864	51	141
Saipan				
2d Marine Division	905	16,553	129	1,053
2d Amphibian Tractor Battalion, FMFPac		515	2	9
11th Service Battalion (Provisional), Supply Service, FMFPac	38	1,198	4	44
2d Amphibian Truck Company, FMFPac	6	165	0	0
2d Joint Assault Signal Company, FMFPac		362	15	0
4th Separate Laundry Platoon, FMFPac	1	58	0	0
2d War Dog Platoon, FMFPac	2	36	0	0
2d Rocket Detachment (Provisional), FMFPac		53	0	0
35th Replacement Draft, FMFPac	1 1	1,208	1	11
41st Replacement Draft, FMFPac	1 1	1,176	1	10
Marine Bombing Squadron 612, MAG-21		518	1	8
Marine Observation Squadron 2, MAG-21		33	0	0
Marine Transport Squadron 353, MAG-21	75	365	0	0
Area Sub-Total	1,308	22,240	153	1,135

	Strength				
Units and Locations	US	MC	US	N	
	Off	Enl	Off	Enl	
Tinian					
17th Antiaircraft Artillery Battalion, FMFPac	55	1,302	4	29	
18th Antiaircraft Artillery Battalion, FMFPac	53 51	1,264 308	4	28 8	
Area Sub-Total	159	2,874	9	65	
		2,614			
Ulithi					
Headquarters Squadron 45, MAG-45	28	122	1	0	
Service Squadron 45, MAG-45	29 47	504 281	9 1	18 8	
Area Sub-Total	104	907	11	26	
Miscellaneous			 -		
Aviation personnel attached to Marine divisions, amphibious corps, and JASCOs	41	55			
West Coast, U.S.A.			======================================		
San Diego					
Headquarters Company, Marine Training and Replacement				_	
Command, San Diego Area	49 91	137 566	$\begin{bmatrix} 2 \\ 2 \end{bmatrix}$	5 3	
Marine Photographic Squadron 354, Marine Fleet Air, West Coast	46	274	1	4	
Area Sub-Total	186	977	5	12	
·					
Camp Elliott			-		
Base Depot, Marine Training and Replacement Command, SDA	90	563	2	20	
Camp Gillespie					
Headquarters and Service Squadron, 2d AWG	17	159	0	1	
Air Warning Squadron 9, 2d AWG	18	220	0	6	
Area Sub-Total	35	379	0	7	

		Streng	th	
Units and Locations	US	мс	US	N
	Off	Enl	Off	Enl
Camp Pendleton				
Headquarters Battalion, Marine Training Command, SDA	86	976	20	74
Schools Regiment, Marine Training Command, SDASpecialist Training Regiment, Marine Training Command,	640	1,004	0	0
SDA	297	2,071	49	868
Training Command, SDA	164	1,793	0	0
62d Replacement Draft (Rear Echelon)	4	281	0	0
Area Sub-Total	1,191	6,125	69	942
El Centro				
Headquarters Squadron 35, MAG-35	291	749	4	19
Service Squadron 35, MAG-35	27	749	0	0
Service Squadron 43, MAG-35	16	335	2	15
Marine Transport Squadron 352, MAG-35	49	241	1	7
Headquarters Squadron 42, MAG-42	55	609	4	27
Service Squadron 42, MAG-42	34	673	0	0
Marine Fighter Squadron 214, MAG-42	32	141	0	3
Marine Fighter Squadron 452, MAG-42	35	155	1	5
Area Sub-Total	539	3,652	12	76
El Toro	-			
Headquarters Squadron 41, MAG-41	54	447	5	30
Service Squadron 41, MAG-41	19	433	0	0
Marine Scout-Bomber Squadron 141, MAG-41	1	1	0	0
Marine Scout-Bomber Squadron 464, MAG-41	49	277	1	5
Marine Scout-Bomber Squadron 474, MAG-41	52	263	1	8
Marine Scout-Bomber Squadron 484, MAG-41	16	248	1	5
Marine Torpedo-Bomber Squadron 943, MAG-41	58	332	1	8
Headquarters Squadron 46, MAG-46	76	332	7	28
Service Squadron 46, MAG-46	27	751	0	0
Marine Fighter Squadron 461, MAG-46.	90	333	1	8
Marine Fighter Squadron 462, MAG-46. Marine Fighter Squadron 471, MAG-46.	88 119	304 340	0	8 8
Area Sub-Total	649	4,061	18	108
Miramar				
Supply Squadron 5, Marine Fleet Air, West Coast	15	258	0	0
Marine Fighter Squadron 217, Marine Fleet Air, West Coast	10	12	0	0

•		Streng	th	
Units and Locations	USI	мс	USI	N
	Off	Enl	Off	Enl
Marine Fighter Squadron 217, Marine Fleet Air, West Coast	5	29	0	0
Headquarters Squadron, Personnel Group	907	239	65	0
Marine Wing Service Squadron 1, Personnel Group	. 0	3	0	0
Marine Wing Service Squadron 2, Personnel Group	0	2	0	0
Marine Wing Service Squadron 3, Personnel Group	0	2	0	0
Marine Wing Service Squadron 4, Personnel Group	0	2	0	0
Marine Air Control Squadron 1, Personnel Group	12	1,198	0	0
Marine Air Control Squadron 2, Personnel Group	9	1,495	0	201
Marine Air Control Squadron 3, Personnel Group	5	363	0	0
Marine Air Control Squadron 4, Personnel Group	5	1,588	0	0
Marine Air Control Squadron 5, Personnel Group	5	2,269	0	0
Area Sub-Total	973	7,460	65	201
Mojave				
·				
Headquarters Squadron 51, MASG-51, 2d Div, Marine Carrier Groups, AirFMFPac.	20	40	0	0
Service Squadron 51, MASG-51, 2d Div, Marine Carrier				
Groups, AirFMFPac	36	830	10	31
Carrier Air Support Detachment 5, MASG-51	5	147	0	2
Carrier Air Support Detachment 6, MASG-51	6	158	0	2
Carrier Air Support Detachment 8, MASG-51	2	38	0	2
Marine Fighter Squadron 124, MASG-51	5	5	0	0
Marine Fighter Squadron 321, MASG-51	32	30	1	1
Marine Carrier Fighter Squadron 514, MASG-51	34	38	1	0
Marine Carrier Torpedo-Bomber Squadron 144, MASG-51	24	73	0	0
Marine Carrier Torpedo-Bomber Squadron 454, MASG-51	22	63	1	0
Marine Torpedo-Bomber Squadron 621, MASG-51	30	75	0	0
Marine Torpedo-Bomber Squadron 622, MASG-51	28	46	0	0
Marine Torpedo-Bomber Squadron 624, MASG-51	26	91	0	0
Area Sub-Total	270	1,634	13	38
Port Hueneme				
Headquarters Squadron 62, MAG-62	11	169	1	4
Santa Barbara				
Air Warning Squadron 12, 2d AWG	20	231	0	6
Headquarters Squadron 48, MASG-48	18	49	ő	Õ
Service Squadron 48, MASG-48	65	747	6	32
Carrier Air Support Detachment 7, MASG-51	1	106	ő	2
Marine Fighter Squadron 213, MASG-51	8	9	ŏ	0

		Streng	th	
Units and Locations	ts and Locations USMC		US	N
	Off	Enl	Off	Enl
Marine Fighter Squadron 472, MASG-51	35	5	0	0
Marine Torpedo-Bomber Squadron 623, MASG-51	22	92	0	0
Area Sub-Total	169	1,239	6	40
Eagle Mountain Lake, Texas				
Headquarters Squadron 53, MNFG-53	46	167	1	0
Service Squadron 53, MNFG-53	21	580	4	27
Marine Night Fighter Squadron 531, MNFG-53	94	219	0	0
Marine Night Fighter Squadron 532, MNFG-53	15	185	1	0
Marine Night Fighter Squadron 544, MNFG-53	35	191	2	5
Area Sub-Total	201	1,342	8	32
East Coast, U.S.A.				
Camp Lejeune			ì	
Headquarters Battalion, Marine Training Command	34	1,592	0	0
Range Battalion, Marine Training Command	6	251	Ó	0
Quartermaster Battalion, Marine Training Command	43	458	ō	0
Schools Regiment, Marine Training Command	645	1,756	0	0
Specialist Training Regiment, Marine Training Command	370	3,327	ŏ	0
Infantry Training Regiment (10 battalions), Marine Training	·	1	,	•
Command	304	7,572	0	0
7th Separate Infantry Battalion	22	620	ŏ	23
65th Replacement Draft	36	591	0	0
66th Replacement Draft	7	41	0	Ō
Area Sub-Total	1,467	16,208	0	23
Norfolk				
Marine Base Depot	19	346	1	9
Quantico			== -	
Infantry Training Battalion, MCS	25	1 040		4.0
Field Artillery Training Battalion, MCS	35 70	1,040 657	$\begin{bmatrix} 2 \\ 0 \end{bmatrix}$	40 9
Area Sub-Total	105	1,697	2	49
Bogue				
Air Warning Squadron 19 1st AWG	.			_
Air Warning Squadron 18, 1st AWG Headquarters Squadron 93, MAG-93	$\begin{bmatrix} 13 \\ 27 \end{bmatrix}$	151 110	0 4	6 5

Units and Locations	Us Off	SMC	USI	
	Off	USMC		N
in G. Magan		Enl	Off	Enl
Service Squadron 93, MAG-93	24	485	2	14
Marine Scout-Bomber Squadron 933, MAG-93. Marine Scout-Bomber Squadron 934, MAG-93.	45 43	252 248	1 0	4 4
Area Sub-Total	152	1,246	7	33
Cherry Point				· <u>-</u>
	212	2 221		•
Marine Wing Service Squadron 9, 9th MAW	312	2,801	16	28
Headquarters Squadron 9, 9th MAW	126	891	8	19
Headquarters and Service Squadron 1, 1st AWG	48	457	5	2
Air Warning Squadron 16, 1st AWG	21	186	0	6
Headquarters Squadron 81, MOTG-81	50	668	2	26
Service Squadron 81, MOTG-81	25	679	0	0
Marine Operational Training Squadron 811, MOTG-81	37	412 370	0	0
	$\begin{bmatrix} 30 \\ 24 \end{bmatrix}$		0	
Marine Operational Training Squadron 813, MOTG-81	172	504 552	0	8
Headquarters Squadron 91, MAG-91	42	125	6	4
Service Squadron 91, MAG-91	19	528	0	14
Marine Fighter Squadron 911, MAG-91	48	225	1	4
Marine Fighter Squadron 912, MAG-91	48	190	1	4
Marine Fighter Squadron 913, MAG-91	49	191	1	5
Marine Fighter Squadron 914, MAG-91	47	191	0	4
Area Sub-Total	1,098	8,970	40	124
·				
Congaree				
Air Warning Squadron 14, 1st AWG	17	180	0	6
Headquarters Squadron 52, MAG-52	29	114	1	5
Service Squadron 52, MAG-52	22	563	4	15
Marine Fighter Squadron 521, MAG-52	58	191	1	4
Marine Fighter Squadron 522, MAG-52	30	165	1	3
Marine Fighter Squadron 523, MAG-52	37	173	1	3
Area Sub-Total	193	1,386	8	36
Greenville				
Marine Photographic Squadron 254, 9th MAW	37	317	1	12

Units and Locations Kinston	Off	SMC Enl	Off	SN
Kinston	Off	Enl	Off	
Kinston				Enl
Marine Photographic Squadron 154, 9th MAW		211	2	8
Marine Photographic Squadron 954, 9th MAW	19	256	1	4
Area Sub-Total	47	467	3	12
Newport				
Service Squadron 62, 9th MAW	15	380	5	16
Marine Bombing Squadron 614, 9th MAW	67	433	1	4
Area Sub-Total	82	813	6	20
Oak Grove	====	. !		
Air Warning Squadron 17, 1st AWG	14	171	0	6
Headquarters Squadron 34, MAG-34		124	1	5
Service Squadron 34, MAG-34		464	4	16
Marine Scout-Bomber Squadron 931, MAG-34 Marine Scout-Bomber Squadron 932, MAG-34		215 223	0 1	3 4
Area Sub-Total		1,197	6	33
Area Sub-Total				
Parris Island				
Marine Fighter Squadron 524, MAG-52	30	224	1	4
Vero Beach				==
Air Warning Squadron 13, 1st AWG	13	224	0	5
		100 -00		
Total FMF (Ground) Overseas		188,627	1,499	9,722
Total FMF (Ground) in U.S.A.	1 1	30,399 25,076	286 76	1,119 1,048
Total FMF (Air) in U.S.A.		35,451	197	788
Total FMF Overseas		219,026	1,785	10,841
Total FMF in U.S.A.		60,527	273	1,836
Total FMF	23,961	279,553	2,058	12,677

¹ Strength figures and unit designations were abstracted from the FMF Status Reports, Ground and Air, for April 1945 held in the Archives of the Historical Branch, G-3 Division, Headquarters Marine Corps. Units en route or ordered to the indicated areas (indicated by an asterisk *) are listed under those areas regardless of their temporary locations.

Fleet Marine Force Status-31 October 1946 1

		Streng	th	
Units and Locations	USMC		USN	
	Off	Enl	Off	Enl
Outside U.S.A.	-			
Hawaiian Area				
Oahu	`			
Headquarters and Service Battalion, FMFPac (less Topo-				
graphic Company)	79	540	8	16
Headquarters Battalion, Service Command, FMFPac6th Service Depot	26 51	143 1,188	4	4 23
Area Sub-Total	156	1,871	12	43
Maui	====			
18th Service Battalion	5	94	1	3
Ewa	====			
Headquarters Squadron, AirFMFPac	49	290	1	3
Headquarters Squadron 15, MAG-15	16	64	1	5
Service Squadron 15, MAG-15	14	295	1	4
Marine Transport Squadron 352, MAG-15	37	302	0	2
Marine Transport Squadron 953, MAG-15	42	299	0	3
Area Sub-Total	158	1,250	3	17
Midway				
Marine Fighter Squadron 322, MAG-15	20	73	0	0
Central Pacific Area				
Guam				
Heavy Antiaircraft Group, 1st Antiaircraft Artillery Battalion.	14	333	0	0
1st Amphibian Tractor Battalion, 1st MarDiv	7	67	0	0
5th Service Depot	59	1,254	6	22
Area Sub-Total	80	1,654	6	22

Strength	
ט	JSN
l Off	Enl
108 0	0
	=======================================
65 0	0
	!
905 110	400
295 119 707 4	420
$\begin{bmatrix} 707 \\ 0 \end{bmatrix} = \begin{bmatrix} 4 \\ 0 \end{bmatrix}$	18
001 0	0
326 4	11
40 1	0
26 0	ő
395 128	449
240 9	38
415 4	6
19 0	0
514 2	12
188 15	56
123 2	2
168 3	7
90 0	5
136 0	3
129 0	2
1 29	3
1 1	2
251 7	24
L	29 1 76 1

	Strength				
Units and Locations	US	мс	US	N .	
	Off	Enl	Off	Enl	
Frat Cond II C A					
East Coast U.S.A.			İ		
Camp Lejeune			ĺ		
2d Marine Division	231	3,373	13	104	
2d Air Delivery Platoon	1	2	0	0	
Transport Company, FMF	. 1	6	0	0	
Signal Company (Provisional), FMF		9	0	0	
8th Service Regiment	20	283	0	3	
Topographic Company, Headquarters and Service Battalion, FMFPac	0	4	0 1	. 0	
1st Antiaircraft Artillery Battalion (less Heavy Antiaircraft		-	•	,	
Group)	10	65	0	1	
2d Antiaircraft Artillery Battalion (Composite)	8	79	0	0	
3d Antiaircraft Artillery Battalion (Composite)	9	229	. 0	0	
Area Sub-Total	282	4,050	13	108	
Marine Carrier-based Aviation					
On board USS Salerno Bay (CVE-110)					
Marine Fighter Squadron 114, MAG-11	29	176	0	2	
On board USS Mindoro (CVE-120)					
Marine Fighter Squadron 225, MAG-11	26	174	0	2	
On board USS Palau (CVE-122)					
Marine Fighter Squadron 461, MAG-11	27	180	0	2	
Area Sub-Total	82	530	0	6	
Cherry Point					
Headquarters Squadron 2, 2d MAW	60	268	4	9	
Marine Wing Service Squadron 2, 2d MAW	2	2	0	0	
Headquarters Squadron, MACG-1		240	2	2	
Marine Ground Control Intercept Squadron 5, MACG-1	8	6	0	2	
Marine Ground Control Intercept Squadron 6, MACG-1	2	1	0	2	
Marine Ground Control Intercept Squadron 8, MACG-1	3	3	0	1	
Headquarters Squadron 11, MAG-11		143	2	3	
Service Squadron 11, MAG-11		332	0	5	
Headquarters Squadron 14, MAG-14		44	2	2	
Service Squadron 14, MAG-14	11	354	1	7	

	Strength			
Units and Locations	U	SMC	US	SN .
	Off	Enl	Off	Enl
Marine Fighter Squadron 122, MAG-14	. 5	47	0	0
Marine Fighter Squadron 212, MAG-14		31	0	0
Marine Fighter Squadron 222, MAG-14		31	0	0
Headquarters Squadron 21, MAG-21	18	94	2	4
Service Squadron 21, MAG-21	. 10	362	0	3
Marine Transport Squadron 252, MAG-21	. 31	249	0	2
Marine Transport Squadron 952, MAG-21	. 22	240	0	1
Headquarters Squadron 22, MAG-22	. 6	5	2	8
Service Squadron 22, MAG-22	. 18	895	0	0
Marine Fighter Squadron 113, MAG-22		0	0	0
Marine Fighter Squadron 314, MAG-22		0	0	0
Marine Fighter Squadron 422, MAG-22	1	0	0	0
Marine Observation Squadron 1, MAG-22		0	0	0
Headquarters Squadron 53, MAG-53		573	2	7
Service Squadron 53, MAG-53	1	1	0	0
Marine Night Fighter Squadron 531, MAG-53	1	1	0	0
Marine Night Fighter Squadron 532, MAG-53		1	0	0
Marine Photographic Squadron 354, MAG-53	2	7	0	0
Area Sub-Total	324	3,930	17	58
West Coast U.S.A.				
Camp Pendleton				
3d Marine Brigade (less 3d Battalion, 4th Marines (Rein-				
forced) at Tsingtao)	76	212	2	41
10th Casual Officer Detachment		0	0	0
2 Constant Officer Decommend				
Area Sub-Total	121	212	2	41
Marine Carrier-based Aviation				
On board USS Rendova (CVE-114)				
Marine Fighter Squadron 214, MarFAirWest	26	152	1	2
On board USS Badoeng Straits (CVE-116)				
Marine Fighter Squadron 452, MarFAirWest	29	179	1	2
	23	113	•	-
On board USS Saidor (CVE-117)	[ļ	
Marine Fighter Squadron 513, MarFAirWest	31	179	1	2
Area Sub-Total	86	510	3	6

ļ [*]		Strength						
Units and Locations	US	вмс	USN	1				
	Off	Enl	Off	Enl				
El Toro								
Headquarters Squadron, MarFAirWest	141	437	6	15				
Headquarters Squadron, MACG-2	16	42	0	0				
Marine Ground Control Intercept Squadron 3, MACG-2	1	1	0	0				
Marine Ground Control Intercept Squadron 4, MACG-2	2	1	0	0				
Headquarters Squadron 12, MAG-12	13	27	0	4				
Service Squadron 12, MAG-12	15	196	0	2				
Headquarters Squadron 25, MAG-25	13	71	1	2				
Service Squadron 25, MAG-25	11	227	0	4				
Marine Transport Squadron 152, MAG-25	22	213	0	3				
Marine Fighter Squadron 224, MAG-32	5	40	0	1				
Marine Fighter Squadron 311, MAG-32	3	0	0	1				
Headquarters Squadron 33, MAG-33	28	69	0	3				
Service Squadron 33, MAG-33	13	77	3	9				
Marine Fighter Squadron 223, MAG-33	37	174	0	0				
Marine Fighter Squadron 312, MAG-33	34	174	0	0				
Marine Fighter Squadron 323, MAG-33	34	174	0	1				
Marine Photographic Squadron 254, MAG-33	14	137	0	0				
Area Sub-Total	402	2,060	10	45				
Miramar								
Marine Ground Control Intercept Squadron 1, MACG-2	15	256	0	0				
Marine Ground Control Intercept Squadron 1, MACG-2 Marine Ground Control Intercept Squadron 2, MACG-2	2	1	0	0				
	29	162	ő	2				
Marine Transport Squadron 253, MAG-25 Headquarters Squadron 31, MAG-31	22	65	2	4				
	13	269	0	8				
Service Squadron 31, MAG-31	19	161	ő	2				
Marine Night Fighter Squadron 534, MAG-31	12	133	ő	3				
Marine Night Fighter Squadron 542, MAG-31	10	166	0	3				
Headquarters Squadron 32, MAG-32 Service Squadron 32, MAG-32	6	136	ŏ	3				
Area Sub-Total	128	1,349	2	25				
Total Ground (Overseas)	751	16,450	155	550				
Total Air (Overseas)	522	3,500	17	64				
Total Ground (In U.S.A.)	403	4,262	15	149				
Total Air (In U.S.A.)	1.022	8,411	32	140				
Total FMF (Overseas)	1,273	19,950	172	614				
Total FMF (Overseas)	1,425	12,673	47	289				
	-, <i>0</i>	,		903				

¹ Strength figures and unit designations were abstracted from the FMF Status Reports, Ground and Air, for October 1946 held in the Archives of the Historical Branch, G-3 Division, Headquarters Marine Corps. Units en route or ordered to the indicated areas (indicated by an asterisk *) are listed under those areas regardless of their temporary locations.

Table of Organization G-100 Marine Division

4 September 1945 ¹

Unit	USM	ıc	USN	ı	TOTALS		
Onit	Off	Enl	Off	Enl	Off	Enl	
Division Headquarters	(84)	(276)	(4)	(5)	(88)	(281)	
Headquarters Battalion	161	1,601	19	13	180	1,614	
Headquarters Company	(95)	(539)	(6)	(9)	(101)	(548)	
Signal Company	(17)	1			(17)	(331)	
Military Police Company	(6)	' '			(6)	(93)	
Reconnaissance Company	(5)	, -/		(4)	(5)	(108)	
Assault Signal Company	(34)	(418)	1		(47)	(418)	
War Dog Platoon 2	(1)	` '			(1)	(63)	
Rocket Platoon	(3)				(3)	(53)	
Tank Battalion	27	586	1	9	28	595	
Headquarters and Service Company	(12)	(91)	(1)	(9)	(13)	(100)	
3 Tank Companies	(5)	' '1			(5)	(165)	
Service Troops	86	1,673	71	417	157	2,090	
Service Battalion	(37)	(681)	(5)	(9)	(42)	(690)	
Headquarters Company	(7)	(36)	(5)	(9)	(12)	(45)	
Supply Company	(8)			` ' [(8)	(149)	
Service Company	(9)	` 1			(9)	(267)	
Ordnance Company	(13)				(13)	(229)	
Motor Transport Battalion	(48)	(848)	(1)	(9)	(49)	(857)	
Headquarters and Service Company	(8)	(58)	(1)	(9)	(9)	(67)	
Automotive Repair Company	(19)	, ,	(1)	` '1	(19)	(330)	
Amphibian Truck Company	(5)	` '\	1		(5)	(140)	
4 Truck Companies	(4)	` '/			(4)	(80)	
Medical Battalion	(1)	(144)	(65)	(399)	(66)	(543)	
Headquarters and Service Company	(1)	(24)	(30)	(49)	(31)	(73)	
5 Medical Companies	` ' /	(24)	(7)	(70)	(7)	(94)	
Engineer Battalion	40	814	i	20	41	834	
Headquarters and Service Company	(22)	(232)	(1)	(20)	(23)	(252)	
3 Engineer Companies	(6)			(-0/	(6)	(194)	
Pioneer Battalion	40	665	3	32	43	697	
Headquarters and Service Company	(13)	(86)	(3)	(32)	(16)	(118)	
3 Pioneer Companies	(9)	` '\	(-/	,/	(9)	(193)	
Artillery Regiment	177	2,421	8	55	185	2,476	
Headquarters and Service Battery	(26)	(210)	(4)	(9)	(30)	(219)	
155mm Howitzer Battalion	(37)	(588)	(1)	(10)	(38)	(598)	
Headquarters and Service Battery	(16)	(135)	(1)	(10)	(17)	(145)	
3 155mm Howitzer Batteries	(7)	(151)			(7)	(151)	
3 105mm Howitzer Battalions	(38)	(541)	(1)	(12)	(39)	(553)	
Headquarters and Service Battery	(17)	(136)	(1)	(12)	(18)	(148)	
3 105mm Howitzer Batteries	(7)	, 1			(7)	(135)	

Unit	USI	MC	USI	N	TOTALS	
	Off	Enl	Off	Enl	Off	Enl
3 Infantry Regiments	137	3,130	11	134	148	3,264
Headquarters and Service Company	(23)	(207)	(5)	(14)	(28)	(221)
Weapons Company	(6)	(169)			(6)	(169)
3 Infantry Battalions	(36)	(918)	(2)	(40)	(38)	(958)
Headquarters and Service Company	(15)	(213)	(2)	(40)	(17)	(253)
3 Rifle Companies	(7)	(235)			(7)	(235)
Division Totals	942	17,150	136	948	1,078	18,098

¹ All unit strength figures enclosed in parentheses are included in strength totals of parent units.

MAJOR WEAPONS AND TRANSPORTATION-MARINE DIVISION

Weapons	Number	Transportation	Number
Carbine, .30 Cal., M1 or M2	10,371	Ambulance:	
Carrier, personnel:		1/4-ton, 4 x 4	53
Half-track, M3, radio-equipped		½-ton, 4 x 4	12
(MAQ)	1	Car, 5-passenger	3
Half-track, M3, radio-equipped		Station wagon, 4 x 4	2
(SCR-528)	4	Tractor:	
Flamethrower:		Miscellaneous	91
Mechanized, M3-4-3	18	Trailer:	
Portable, M2-2	108	1/4-ton, cargo	219
Gun, 37mm, M3, antitank	24	½-ton, dump	19
Gun, machine:		1-ton, cargo	172
.30 Cal., Browning, M1917A1	162	1-ton, water, 300 gallon capacity	118
.30 Cal., Browning, M1919A4	356	Miscellaneous	136
.50 Cal., Browning, heavy barrel,		Truck:	
flexible	162	1/4-ton, 4 x 4	411
Gun, submachine, .45 Cal.,		$\frac{1}{4}$ -ton, 4 x 4, with radio	124
Thompson, M1A1	49	1-ton, 4 x 4, cargo	210
Howitzer:		2 ½-ton, 6 x 6, cargo	177
105mm, M2A1, w/carriage M2A2	36	$2 \frac{1}{2}$ -ton, 6 x 6, prime mover	84
105mm, M7 or M7B1, motor car-		2 ½-ton, 6 x 5, dump	61
riage, w/armament, radio-		Miscellaneous	26
equipped (TCS)	12		
155mm, M1, w/carriage M1 or			
M1A1	12		
Launcher, rocket, 2.36-inch, M9A1			
or M18	153		
Mortar:	_		
60mm, M2 or M19			
81mm, M1	36		
Pistol, automatic, .45 Cal., M1911	1,707		

² These strength figures do not include the 36 dogs assigned to each platoon. Two Marines were assigned to handle each messenger dog, and one Marine for each scout dog.

Weapons	Number	Transportation	Number
Rifle, Automatic, Browning, .30 Cal., M1918, A2	867		
Rifle, U.S., .30 Cal., M1	6,261		
Shotgun, Winchester, riot type, 12	,,,,,,		
gauge, M1912 or M1897	306		
Tank:			
Flamethrower, primary armament, w/tank, medium, radio-equipped			
(SCR-528 and AN/VRC-3)	9		
Medium, M4A2, or M4A3, radio-			
equipped (AN/VRC-3 and SCR-			
508)	16		Ì
Medium, M4A2 or M4A3, radio-			
equipped (AN/VRC-3 and SCR- 528)	30		1
Vehicle, tank recovery, M32B2 or	50		
M32B3, radio-equipped (SCR-			1
528)	4		

Comparison of Organization, Marine Division¹

Unit	D Series	E Series	F Series	G Series	Notes
Marine Division	19,514	19,965	17,465	19,176	
Special Troops	3,031	2,317			
HqBn	(697)	(851)	1,004	1,794	
HqCo	(334)	(420)	(483)	(649)	
SigCo	(267)	(340)	(292)	(348)	
MPCo	(96)	(101)	(102)	(99)	
ReconCo		*	(127)	(113)	*Prior to F-Series T/O, Recon- Co was ScoutCo of Tank Bn
AssltSigCo				(465)*	*In May 1945, JASCO reorgan- ized when J(oint) dropped and unit became organic to Marine division.
RocketPlt				(56)	
WarDogPlt				(64)*	*Not including the 36 dogs assigned to each platoon.
SpecWpnsBn	(856)	(757)			
H&SBtry	(99)	(102)			**
40mmAAABtry	(307)	(307)			
90mmAAABtry	(126)				
3 AT Btrys	(100)	(116)			
Parachute Bn	(583)*				*Became Corps Troops unit 15Apr43.

Unit	D Series	E Series	F Series	G Series	Notes
Lt TankBn	(895)	(707)	630	623	*Became 1st, 2d, etc. TankBn w/F-Series.
H&S Co	(80)	(85)	(123)	(113)	
Scout Co	(175)	(139)	*		*Redesignated to Div ReconCo w/F-Series.
4 Tank Cos	(160)	(161)*	(169)	(170)	*Reduced to 3 cos. w/E-Series.
Service Troops	1,946	2,200	1,889	2,247	
Service Bn	(959)	(661)	(751)	(732)	
HqCo	(55)	(62)	(68)	(57)	
Serv&SupCo	(352)	(455)	(502)		
Service Co				(276)	
Supply Co				(157)	
OrdCo	(109)	(144)	(178)	(242)	
DivTransCo	(116)				
3 RegtlTransCos	(109)				
MT Bn		(527)	(539)	(906)	
H&S Co		(188)	(194)	(76)	
3 TransCos		(113)	(115)		
AutoRprCo				(349)	
AmphibTrkCo				(145)	
4 Trk Cos				(84)	
MedBn	(506)	(526)	(599)	(609)	
H&SCo	(16)	(21)	(89)	(104)	
5 MedCos	(98)	(101)	(102)	(101)	
AmTracBn	(481)	(486)	*		*Became Corps Troops unit 5May44.

Unit	D Series	E Series	F Series	G Series	Notes
EngrRegt	2,452	2,513	*		*EngrRegt as such broken up into an EngrBn and a PionBn on 5May44; Seabees taken away from divisions, to be assigned/attached for specific operations.
H&SCo	(273)	(290)			
Engr Bn	(614)	(645)	904	875	
HqCo	(29)	(60)	(307)	(275)	
3 Engr Cos	(195)	(195)	(199)	(200)	
Pioneer Bn	(743)	(744)	745	740	
HqCo	(119)	(120)	(127)	(134)	
3 PionCos	(208)	(208)	(206)	(202)	
Naval ConstBn	(822)	(838)			
Artillery Regiment	2,581	3,207	2,639	2,661	
H&S Btry	(159)	(204)	(229)	(249)	
105mm HowBn	(607)	(594)*	(602)	(592)**	*Increased to 2 per regt. **Increased to 3 per regt.
H&S Btry	(154)	(150)	(161)	(166)	
3 105mm HowBtrys	(151)	(148)	(147)	(142)	
3 75mm PackHowBn	(605)	(605)	(603)*		*Reduced to 2 per regt.
155mm HowBn				(636)	
H&S Btry				(162)	
3 155mm HowBtrys				(158)	
3 Infantry Regiments	3,168	3,242	3,218	3,412	
H&S Co	(173)	(186)	(261)	(249)	
Wpns Co	(196)	(197)	(203)	(175)	
3 Infantry Bns	(933)	(953)	(918)	(996)	

Unit	D Series	E Series	F Series	G Series	Notes
HqCo	(89)	(137)	(213)	(270)	
Wpns Co	(273)	(228)			
3 Rifle Cos	(183)	(196)	(235)	(242)	

¹ All unit strength figures enclosed in parentheses are included in the strength totals of parent units. For a more complete breakdown of each of the four T/O series noted in this table, see Appendix H, supra., and the appropriate appendices in al previous books in this series with the exception of Volume I. The material in this appendix is derived from the Tables of Organization Subject File (HRS, HistBr, HQMC). The various T/Os were approved on the following dates: D-Series, 1Jul42; E-Series, 15Apr43; F-Series, 5May44; and G-Series, 4Sep45.

Comparison of Equipment, Marine Division¹

Item	D Series	E Series	F Series	G Series	Notes
Weapons					
Carbine, .30 caliber, M-1	5,285	11,074	10,953	10,371	
Flamethrower:					
Mechanized, E4-5			24		
Mechanized, M3-4-3				18	
Portable, M2-2		24	243	108	
Gun:					
20mm, AA and AT	54				
37mm, M3, AT		54	36	24	
37mm, AT, SP	20				
40mm, AA and AT,	16	16			
75mm, AT, SP	12	12	12*		*Dropped in favor of 105mm
					howitzer, M7, SP
Gun, machine:					
.30 caliber, M1917A1	544	108	162	162	
.30 caliber, M1919A4	656	682	302	356	
.30 caliber, Johnson, light	87				
.50 caliber, Browning, heavy					
barrel, flexible	360	343	161	162	
.50 caliber, Browning, water-					
cooled, flexible	32				
Gun, submachine:					
Reising, caliber .45,					
w/folding stock	4,208				
Thompson, caliber .45,					
M1A1		78	49	49	
Howitzer:					
75mm pack	36	36	24		
105mm	12	24	24	36	
105mm, M7, SP				12	
155mm				12	
Launcher:	4504				**************************************
Grenade, M1	456*				*These are for the 456 M1903
D 1 : 0.90 1 1 ATT 1/51	100	040			rifles in D-Series division.
Rocket, 2.36-inch, AT, M1	132	243	170		
Rocket, M1A1			172	153	
Rocket, M9A1 or A18				199	
Mortar:	63	81	117	117	
60mm	36	36	36	36	
81mm	798	299	399	1,707	
Pistol, automatic, .45 cal	(90	433	1 333	1,101	l

Item	D Series	E Series	F Series	G Series	Notes
Rifle:					
.30 caliber, M1903	456				
.30 caliber, M1	7,406	8,030	5,436	6,261	
.30 caliber, automatic,	1,400	0,000	0,400	0,201	
Browning, M1918M2	513	558	853	867	
Shotgun, Winchester, riot	010	000	000	""	
type, 12-gauge, M1912 or					
M1897		306	306	306	
Γank:		300	300	000	
	72	54			
Army, light, with 37mm gun	14	94			
Flamethrower-armed,				9	
medium, radio equipped				· 1	
Medium, M4A2 or M4A3			46	46	
Light, recovery				4	
Medium, recovery			3	14	
RANSPORTATION					
Ambulance:	0.1	40	70	50	
1/4-ton, 4 x 4	·21	48	52	53	
½-ton, 4 x 4		11	12	12	
ar, 5-passenger	3	3	3	3	
ar, Scout, M3A1	14				
tation wagon, 4 x 4	11	12	3	2	
ractor:					
Amphibian	100	100			
Miscellaneous	59	73	71	91	
railer:					
1/4-ton, cargo		92	135	219	
½-ton, dump		20	19	19	
1-ton, cargo	142	125	155	172	
1-ton, water, 300 gallon					
capacity	62	81	73	118	
Miscellaneous	97	123	110	136	
ruck:	l				
½-ton, 4 x 4	427	375	323	411	
$\frac{1}{4}$ -ton, 4 x 4, with radio		134	85	124	
1-ton, 4 x 4, cargo	238	268	224	210	
1-ton, 4 x 4, with radio		22			
1-ton, 4 x 4, reconnaissance	30		11		
2 ½-ton, 4 x 4, cargo	24	48			
2 ½-ton, 6 x 6, cargo	229	198	150	177	
2 ½-ton, 6 x 6, dump	33	51	53	61	
2 ½-ton, 6 x 6, prime mover				84	
Miscellaneous	36	51	68	26	
Total transportation	1,494	1,838	1,548	1,918	
Total transportation	1,434	1,000	1,040	1,310	

¹ The material in this appendix is derived from the D-, E-, F-, and G-Series Marine Division Tables of Organization (Tables of Organization Subject Files, HRS, HistBr, HQMC).

World War II Development of the Marine Infantry Regiment¹

PART 1—INFANTRY REGIMENT T/Os

Unit	D Series	E Series	F Series	G Series	Notes
Infantry Regiment	3,168	3,242	3,218	3,412	
H&S Company	(173)	(186)	(261)*	(249)	*Company supply section became a service platoon.
Weapons Company	(196)	(197)	(203)	(175)	-
Company Hq	(48)	(69)	(71)	(51)	
75mm SP Gun Platoon	(34)	(26)	(36)*	**	*Increase of two 75mm guns (total of four) in each platoon. **75mm gun platoon replaced by a 105mm howitzer (self-propelled) platoon.
3 AA and AT Platoons	(38)				proposion, process
3 37mm Gun Platoons	(00)	(34)	(32)	(40)*	*Reduced to two platoons
		(01)	(02)	(20)	without reduction in number of guns.
105mm SP Howitzer					
Platoon				(44)	
3 Infantry Battalions	(933)	(953)	(918)	(996)	
Headquarters Company	(111)	(137)	(213)	(270)	
Battalion Hq	(75)	(123)	(138)	(131)	
Company Hq	(36)	(14)	(17)	(26)	
81mm Mortar Platoon	1	1	(58)	(58)	
Assault Platoon		1		(55)	
Platoon Hq	l I			(10)	
3 Asslt Secs	- 1			(15)	
SecHq	1			(1)	
2 Asslt Sqds				(7)	
Weapons Company	(273)	(228)			
Company Hq	(29)	(41)		•••••	
20mm AA & AT Plt	(24)				
81mm Mortar Plt	(76)		**		*Platoon strength reduced without reduction of mortars **Mortar platoon placed in battalion headquarters com- pany.
3 Machine Gun Plts	(48)	(43)	*		*Machine gun platoon placed in rifle company.

Unit	D Series	E Series	F Series	G Series	Notes
3 Rifle Companies	(183)	(196)	(235)	(242)	
Company Headquarters	(29)	(28)	(53)	(51)	
Hq Sec			(33)	(31)	
60mm Mort Sec			(20)	(20)	
Weapons Platoon	(28)	(39)			
Plt Sec	(4)	(4)			
60mm Mort Sec	(11)	(16)*			*An additional mortar and
					machine gun added to pla-
Lt MG Sec	(13)	(19)*			toon; which now consisted of 3
					mortars and 3 machine guns.
Machine Gun Plt			(44)*	(56)**	
	ĺ				chine guns; 6 air-cooled, and
	1	-			6 water-cooled.
				ĺ	**G-Series T/O platoon given
9 Dida Diaka	(40)	(40)	(40)	(45)	an additional two guns.
3 Rifle Platoons	(42)	(43)	(46)	(45)	
Platoon Hq	(7)	(7)	(7)	(6)	
BAR Squad	(8)	(10) +	(10)	/4.0\	***************************************
3 Rifle Sqds	(9)	(12)*	(13)	(13)	*BAR Sqd dropped; platoor now consists of three rifle squads.

PART 2—INFANTRY REGIMENT EQUIPMENT

Unit	D Series	E Series	F Series	G Series	Notes
WEAPONS					
Carbine, .30 caliber, M1	943	1.405	1,794	1,383	
Flamethrower, portable,		_,_,	_,	_,,,,,	
M2-2			81	36	
Gun:					
20mm, AA & AT	18				
37mm, AT		12	12	8	
75mm, SP	2	2	4		
Gun, Machine:					
.30 caliber, M1917A1	72	36	54	54	
.30 caliber, M1919A4	36	69	65	66	
.50 caliber, heavy-barrel,		İ			
flexible	8	16	12	10	
Gun, submachine, .45 caliber,					
with folding stock	507				
Howitzer, M7, self-propelled				4	
Launcher:					
AT	47		•••••		
grenade, AT, M1	97				

Unit	D Series	E Series	F Series	G Series	Notes
rocket, AT, M1		53	43		
rocket, 2.36-inch, M9A1 or					
A18				35	
Mortar:					
60mm	i I	27	39	39	
81mm	12	12	12	12	
Pistol, automatic, .45 caliber	17	*	*	408	*Carbines replaced Pistols in the infantry and artillery regiments in E- and F-Ser- ies T/Os.
Rifle:					
.30 caliber, M1	1,385	1,673	1,179	1,393	
.30 caliber, M1903	97				
.30 caliber, automatic,					
Browning, M1918M2	162	162	243	243	
Shotgun, 12-gauge		100	100	100	
TRANSPORTATION					
Ambulance, $\frac{1}{4}$ -ton, 4 x 4		5	5	5	
Station wagon, 4 x 4	2	2			
Truck:	İ				
½-ton, 4 x 4	55	48	36	34	
$\frac{1}{4}$ -ton, 4 x 4, radio-equipped.		11	8	12	
1-ton, 4 x 4, cargo	. 8	8	23	20	
1-ton, 4 x 4, light repair	1	1	2		

¹ The material in this appendix is derived from the D-, E-, F-, and G-Series Tables of Organization for each of the above units (Tables of Organization Subject File, HRS, HistBr, HQMC).

Marine Task Organization and Command List

A. ASSAULT AND OCCUPATION OF OKINAWA GUNTO

(24 March-30 June 1945) 2

Amphibious Reconnaissance Battalion, FMFPac

(27Mar-30Jun45) CO Maj James L. Jones

III Amphibious Corps Headquarters
CG LtGen Roy S. Geiger (to 30Jun45)

MajGen Keller E. Rockey (from 30Jun45)

CofS BGen Merwin H. Silverthorn (to 30Jun45)

BGen William A. Worton (from 30Jun45)

G-5 Col Elmer H. Salzman ³
III Amphibious Corps Troops
CO Col Edward G. Hagen (CO, Rear Echelon)
III Amphibious Corps Headquarters and Service Battalion
CO LtCol Harry A. Traffert, Jr.
III Amphibious Corps Medical Battalion
CO LCdr Maurice A. Diehr (MC) (to 29Apr45)
LCdr Donovan C. Blanchard (MC) (29Apr-18Jun45)
Cdr Robert Mazet, Jr. (MC)
(from 19Jun45)
III Amphibious Corps Signal Battalion
CO Col Robert L. Peterson
1st Military Police Battalion
CO LtCol Alfred H. Marks
1st Separate Engineer Battalion
CO LtCol Alonzo D. Gorham
11th Motor Transport Battalion
CO LtCol Franklin A. Hayner (to 28Jun45)
LtCol James M. Ranck, Jr. (from

7th Service Regiment

28Jun45)

CO Col Harold E. Rosecrans

ExO LtCol Edwin D. Partridge

S-3 None shown

¹ Unless otherwise noted, names, positions held, organization titles, and periods of service were taken from the muster rolls of the units concerned, held in the Diary Unit, Files Section, Records Branch, Personnel Department, Headquarters Marine Corps. Units are listed only for those periods, indicated by the dates below parent unit designation, for which they are entitled to campaign participation credit. This information is derived from muster rolls and the U.S. Bureau of Naval Personnel, Navy and Marine Corps Awards Manual-NAVPERS 15,790 (Rev. 1953) with changes (Washington, 1953-1958). The muster rolls have been the final authority when there is a conflict in dates of unit entitlement within the overall campaign period as cited by the Awards Manual. In the case of Marine air units, many of which participated in the campaigns as flight or advance echelons only, the unit commander who was actually in the combat area is shown where muster rolls reveal this information. In order to conserve space, only units of battalion and squadron size, or larger, and sizeable separate detachments are listed for each operation, although smaller organizations may have participated also.

⁹ Unless otherwise indicated, the campaign period for Marine units on Okinawa was 1 April-30 June 1945.

Headquarters Battalion, 7th Service Regiment
CO LtCol Kenneth L. Moses

³ Additional duty, CO, Corps Service Group.

III Corps Artillery CG BGen David R. Nimmer	1st 155mm Howitzer Battalion CO LtCol George H. Ford
CofS Col John A. Bemis	oo Lion dealge II. Ford
G-3 LtCol Frederick P. Henderson (to 16May45)	3d 155mm Howitzer Battalion CO LtCol Robert C. Hiatt
LtCol Ernest P. Foley (from 16May45)	6th 155mm Howitzer Battalion CO LtCol Lewis A. Jones
1st Provisional Antiaircraft Artillery Group	7th 155mm Gun Battalion
(2Apr-30Jun45) CO Col Kenneth W. Benner	CO LtCol Guido F. Verbeck, Jr.
ExO LtCol Willard C. Fiske	8th 155mm Gun Battalion
S-3 LtCol John F. Dunlap (to 11- Jun45)	CO LtCol George V. Hanna, Jr.
LtCol Jack H. Brown (from 11- Jun45)	9th 155mm Gun Battalion CO LtCol Merritt Adelman
2d Antiaircraft Artillery Battalion	Headquarters, 1st Marine Division
(3Apr-30Jun45) CO LtCol Max C. Chapman	CG MajGen Pedro A. del Valle ADC BGen Louis R. Jones
5th Antiaircraft Artillery Battalion	CofS Col Robert O. Bare
(3May-30Jun45)	G-1 LtCol Harold O. Deakin
CO LtCol Harry O. Smith, Jr.	G-2 LtCol John W. Scott, Jr. G-3 LtCol Russell E. Honsowetz
8th Antiaircraft Artillery Battalion	G-4 LtCol Harvey C. Tschirgi
(17Apr-30Jun45) CO LtCol James S. O'Halloran	Division Headquarters Battalion CO LtCol James S. Monahan (to
16th Antiaircraft Artillery Battalion	20May45)
(4Apr-30Jun45) CO LtCol August F. Penzold, Jr. (to	(None shown 20–23May45) Col Kenneth B. Chappell (24– 31May45)
19Jun45)	(None shown 1-23Jun45)
LtCol Charles T. Tingle (from 19Jun45)	LtCol John D. Muncie (from 24Jun45)
2d Provisional Field Artillery Group	1st Engineer Battalion
CO LtCol Custis Burton, Jr. ExO LtCol John S. Twitchell (to	CO Maj Theodore E. Drummond
11May45) Maj Alfred L. Owens (11May-	1st Medical Battalion CO LCdr Francis Giuffrida (MC)
20Jun45) LtCol John S. Twitchell (from	1st Motor Transport Battalion
21Jun45) S-3 LtCol Ernest P. Foley (to 21Apr45)	CO LtCol Marion A. Fawcett (to 15Apr45) (None shown 15-17Apr45)
LtCol John S. Twitchell (21Apr-7May45)	LtCol Calvin C. Gaines (from 18Apr45)
Maj Alfred L. Owens (8May- 29Jun45)	1st Pioneer Battalion
(None shown for 30Jun45)	CO LtCol Robert G. Ballance

1st Service Battalion	3d Battalion, 1st Marines
CO LtCol Calvin C. Gaines (to 18Apr45) Col John Kaluf (WIA 6Apr45, 4	CO LtCol Stephen V. Sabol (to 21May45) LtCol Richard P. Ross, Jr. (from
from 18Apr45)	21May45)
1st Tank Battalion	5th Marines
CO LtCol Arthur J. Stuart (WIA 13Jun45)	CO
3d Armored Amphibian Battalion (Provisional)	ExO LtCol John D. Muncie (to 26Jun45)
CO LtCol John I. Williamson, Jr.	LtCol Robert E. Hill (from 26Jun45)
1st Amphibian Tractor Battalion CO LtCol Maynard M. Nohrden	S-3 Maj James H. Flagg
8th Amphibian Tractor Battalion	1st Battalion, 5th Marines
CO LtCol Charles B. Nerren (to	CO LtCol Charles W. Shelburne
14Apr45) Maj Bedford Williams (14–17-	2d Battalion, 5th Marines CO LtCol William E. Benedict (to
Apr45)	21Jun45)
LtCol Charles B. Nerren (from 18Apr45)	Maj Richard T. Washburn (from 21Jun45)
1st Marines	3d Battalion, 5th Marines
CO Col Kenneth B. Chappell (to	CO Maj John H. Gustafson (WIA
6May45) Col Arthur T. Mason (from 6May45)	1Apr45) LtCol John C. Miller, Jr. (4Apr-
ExO LtCol Richard P. Ross, Jr. (to	16May45) Maj Frank W. Poland, Jr. (17-
21May45) LtCol James S. Monahan (from	May-8Jun45) LtCol Robert E. Hill (9-24Jun45)
21May45)	LtCol Joseph L. Winecoff (from
S-3 Maj Bernard T. Kelly (WIA 5Apr45, 5 to 22Apr45)	25Jun45)
Maj Jonas M. Platt (from 22-	7th Marines CO Col Edward W. Snedeker
Apr45)	ExO LtCol James M. Masters, Sr.
1st Battalion, 1st Marines	S-3 Maj Walter Holomon (to 23-
CO LtCol James C. Murray, Jr. (WIA 9May45)	May45) LtCol Stephen V. Sabol (23May-
LtCol Richard P. Ross, Jr. (10-	19Jun45)
13May45)	(None shown 20–25Jun45) 1stLt Charles E. Crow (from 26-
LtCol Austin C. Shofner (from 13May45)	Jun45)
2d Battalion, 1st Marines	1st Battalion, 7th Marines
CO LtCol James C. Magee, Jr.	CO LtCol John J. Gormley
4 WIA; records show returned to duty.	2d Battalion, 7th Marines
⁵ Not evacuated.	CO LtCol Spencer S. Berger

3d Battalion, 7th Marines CO	G-1 Maj Addison B. Overstreet G-2 LtCol Thomas E. Williams G-3 LtCol Victor H. Krulak G-4 LtCol August Larson (to 17May- 45) LtCol Wayne H. Adams (from 17May45) Division Headquarters Battalion CO LtCol Floyd A. Stephenson
S-3 Maj Charles D. Harris 1st Battalion, 11th Marines	6th Engineer Battalion
CO LtCol Richard W. Wallace	CO Maj Paul F. Sackett
2d Battalion, 11th Marines CO LtCol James H. Moffatt, Jr.	6th Medical Battalion CO Cdr John S. Cowan (MC)
3d Battalion, 11th Marines	6th Motor Transport Battalion
CO LtCol Thomas G. Roe	CO LtCol Ernest H. Gould
4th Battalion, 11th Marines CO	CO LtCol Samuel R. Shaw (to 11- May45) Maj John G. Dibble (Acting, 11- May-8Jun45) LtCol Samuel R. Shaw (9-18Jun- 45) Maj John G. Dibble (19-24Jun- 45) LtCol Samuel R. Shaw (from 25- Jun45)
1st Battalion, 8th Marines CO LtCol Richard W. Hayward 2d Battalion, 8th Marines	6th Service Battalion CO LtCol George B. Bell (to 26Apr-45) LtCol Alexander N. Entringer (from 26Apr45)
CO LtCol Harry A. Waldorf	6th Tank Battalion
3d Battalion, 8th Marines CO LtCol Paul E. Wallace	CO LtCol Robert L. Denig, Jr.
2d Battalion, 10th Marines CO LtCol Richard G. Weede	1st Armored Amphibian Battalion CO LtCol Louis Metzger (to 22Jun- 45)
2d Amphibian Tractor Battalion CO Maj Fenlon A. Durand	Maj Richard G. Warga (from 22- Jun45)
Headquarters, 6th Marine Division CG	4th Amphibian Tractor Battalion CO LtCol Clovis C. Coffman 9th Amphibian Tractor Battalion CO Maj Theodore E. Watson

4th Marines CO Col Alan Shapley	1st Battalion, 22d Marines CO Maj Thomas J. Myers (KIA 15-
ExO LtCol Fred D. Beans (to 14Apr-45)	May45) Maj Earl J. Cook (from 15May45,
(None shown 14-30Apr45) LtCol Fred D. Beans (from 1- May45)	WIA 17 Jun45) LtCol Gavin C. Humphrey (from 17Jun45)
S-3 Maj Orville V. Bergren	2d Battalion, 22 Marines
1st Battalion, 4th Marines	CO LtCol Horatio C. Woodhouse, Jr.
CO Maj Bernard W. Green (KIA, 15- Apr45) LtCol Fred D. Beans (15Apr-1-	(KIA 30May45) LtCol John G. Johnson (from 31- May45)
May45) LtCol George B. Bell (from 1-	3d Battalion, 22d Marines
May45, WIA 4Jun45)	CO LtCol Malcolm "O" Donohoo
2d Battalion, 4th Marines	(WIA 16May45) Maj George B. Kantner (16-19-
CO LtCol Reynolds H. Hayden (to 27- May45)	May45) LtCol Clair W. Shisler (from 20-
Maj Edgar F. Carney, Jr. (from 27May45)	May45)
3d Battalion, 4th Marines	29th Marines
CO LtCol Bruno A. Hochmuth	CO Col Victor F. Bleasdale (to 15-Apr45)
22d Marines	Col William J. Whaling (from 15Apr45)
CO Col Merlin F. Schneider (to 17- May45) Col Harold C. Roberts (from 17-	ExO LtCol Orin K. Pressley S-3 LtCol Angus M. Fraser (to 14-
May45, KIA 18June45) LtCol August Larson (18-23Jun-	Jun45) LtCol George W. Killen (from 14Jun45)
45) Col John D. Blanchard (from 24-	1st Battalion, 29th Marines
Jun45) ExO Col Karl K. Louther (to 17May-	CO LtCol Jean W. Moreau (WIA 16-May45)
45)	Maj Robert P. Neuffer (16-25-
LtCol August Larson (17May- 17Jun45)	May45) LtCol Samuel S. Yeaton (26May-
LtCol John B. Baker (18-20Jun- 45)	14June65) LtCol LeRoy P. Hunt, Jr. (from
LtCol Samuel R. Shaw (21–23- Jun45)	15Jun45)
LtCol August Larson (from 24- Jun45)	2d Battalion, 29th Marines
S-3 LtCol John B. Baker (to 18Jun45)	CO LtCol William G. Robb (WIA 19-Apr45)
LtCol Walter H. Stephens (18– 20Jun45)	3d Battalion, 29th Marines
LtCol John B. Baker (21-27Jun- 45)	CO LtCol Erma A. Wright (to 15- Jun45)
LtCol Walter H. Stephens (from 28Jun45)	LtCol Angus M. Fraser (from 15Jun45)

15th Marines	Marine Aircraft Group 22
CO Col Robert B. Luckey	(12May-30Jun45)
ExO LtCol James H. Brower	CO Col Daniel W. Torrey, Jr.
S-3 Maj William H. Hirst	ExO LtCol Elmer A. Wrenn (to 23-
1st Battalion, 15th Marines	Jun45) LtCol Curtis E. Smith (from 23-
CO Maj Robert H. Armstrong	Jun45)
2d Battalion, 15th Marines	GruOpsO Maj Thomas C. Colt, Jr. (to 26-
CO Maj Nat M. Pace	Jun45) LtCol Nathan T. Post (from 26-
3d Battalion, 15th Marines	Jun45)
CO LtCol Joe C. McHaney	CO, Hq-
4th Battalion, 15th Marines	Sqn-22 Capt Lindsay K. Dickey
CO LtCol Bruce T. Hemphill	CO, SMS-22 Maj Bruce Prosser
2d Marine Aircraft Wing	Marine Aircraft Group 31
(Tactical Air Force, Tenth Army)	CO Col John C. Munn
CG MajGen Francis P. Mulcahy (to 11Jun45)	ExO LtCol Gordon E. Hendricks (to 21Jun45)
MajGen Louis E. Woods (from 11Jun45)	LtCol Kirk Armistead (from 22-
CofS Col Hayne D. Boyden	Jun45) GruOpsO LtCol Kirk Armistead (to 22Jun-
G-1 Capt Robert E. Coddington	45)
G-2 Maj David B. Decker	Maj Charles M. Kunz (from 22-
G-3 Col Perry O. Parmelee	Jun45)
G-4 LtCol Charles T. Young, III	CO, Hq-
(WIA 20Apr45) Capt William L. Woodruff (from	Sqn-31 Maj Leon A. Danco (to 14May45)
11Jun45)	1stLt Frederick L. Donnelly (from 14May45)
CO, Hq-	CO,
Sqn-2 Capt Richard F. Hyland	SMS-31 Maj Archibald M. Smith (to 29-
Air Defense Command	Apr45)
CG BGen William J. Wallace CofS Col Ford O. Rogers	Maj Paul T. Johnston (29Apr- 1Jun45)
G-3 Col Boeker C. Batterton	Maj Joseph A. Gray (from 2Jun-
Marine Aircraft Group 14	45)
(29May-30Jun45)	Marine Aircraft Group 33 CO Col Ward E. Dickey
CO Col Edward A. Montgomery	ExO LtCol James L. Beam
ExO LtCol Curtis E. Smith, Jr. (to	GruOpsO LtCol Eschol M. Mallory
25Jun45)	CO, Hq-
LtCol Carl W. Nelson (from 25- Jun45)	Sqn-33 Capt Richard Kilbourne
GruOpsO LtCol Robert H. Richard	CO, SMS-33 . Maj Hugh B. Calahan
CO, Hq- Sqn-14 Capt Robert M. Crooks	Marine Aircraft Group 43
CO,	CO LtCol Robert O. Bisson
SMS-14. Maj Francis H. Smythe (to 8Jun-	ExO (Not shown)
45)	GruOpsO LtCol Radford C. West
Maj Julius W. Ireland (from 8- Jun45)	CO, Hq- Sqn-43 Maj William F. Feasley

(18Apr-30Jun45) CO Capt Edward R. Stainback	Maj Robert C. Hammond, Jr. (31 May-14Jun45) Maj Allen T. Barnum (from 15 Jun45)
Marine Observation Squadron 2 (1-15Apr45) CO Capt John A. Ambler	Marine Torpedo Bomber Squadron 232 (1May-30Jun45) CO
Marine Observation Squadron 3 CO Capt Wallace J. Slappey, Jr.	Marine Fighter Squadron 311 (1May-30Jun45)
Marine Air Warning Squadron 6 (17Apr-30Jun45) CO Capt Clarence C. Gordon	CO Maj Perry L. Shuman (to 15Jun 45) Maj Michael R. Yunck (from 15
Marine Observation Squadron 6 CO Capt Donald R. Garrett	Jun45) Fight Echelon, Marine Fighter Squadron 312
Marine Air Warning Squadron 7 CO Capt Paul E. Bardet	(9Apr-30Jun45) CO Maj Richard M. Day (MIA, 14 May45)
Marine Observation Squadron 7 (6May-30Jun45) CO Capt William A. Seward	Maj Hugh I. Russell (14–24May 45) Maj "J" Frank Cole (from 25 May45)
Marine Air Warning Squadron 8 CO Maj Frank B. Freese	Marine Fighter Squadron 314 (24May-30Jun45)
Marine Air Warning Squadron 11	CO Maj Robert C. Cameron
CO Capt John L. Carnegie Marine Fighter Squadron 113	Flight Echelon, Marine Fighter Squadron 322 (9Apr-30Jun45)
(21May-30Jun45) CO Maj Hensley Williams	CO
Marine Torpedo Bomber Squadron 131	31May45)
(29May-30Jun45) CO Maj Douglas H. Bangert	Flight Echelon, Marine Fighter Squadron 323
Marine Fighter Squadron 212 (29May-30Jun45) CO Maj John P. McMahon	(9Apr-30Jun45) CO
Marine Fighter Squadron 222	Maj Martin E. W. Oelrich (from 16Jun45)
(10–30Jun45) CO Maj Harold A. Harwood	Marine Fighter Squadron 422
Marine Fighter Squadron 223 (24–30Jun45)	(23May-30Jun45) CO Maj Elkin S. Dew
CO Maj Howard E. King	Flight Echelon, Marine Fighter Squadron 441 (7Apr-30Jun45)
Marine Fighter Squadron 224 (1May-30Jun45)	CO Maj Robert O. White (to 20Jun-
CO Maj James W. Poindexter (to 31- May45)	45) Maj Paul T. Johnston (from 20- Jun45)

4th Marines RCT

Marine Night Fighter Squadron 533

maine it ight i byhter pakaaron boo	qui muines noi
(10May-30Jun45)	(2Sep-31Dec45)
CO LtCol Marion M. Magruder	CO LtCol Fred D. Beans
	ExO LtCol Bruno A. Hochmuth
Flight Echelon, Marine Night Fighter Squadron 542	S-3 LtCol Robert W. Rickert (to 13- Sep45)
(7Apr-30Jun45)	Maj Orville V. Bergren (13Sep-
CO Maj William C. Kellum (to 22-	10Nov45)
May45)	LtCol George B. Bell (11Nov-
(None shown 23May45)	1Dec45)
Maj Robert B. Porter (from 24-	2dLt David M. Mixter (from 2-
May45)	Dec45)
Flight Foholom Marine Night Fighton	1st Battalion, 4th Marines
Flight Echelon, Marine Night Fighter	• •
Squadron 543	(2Sep-31Dec45)
(6Apr-30Jun45)	CO LtCol George B. Bell (to 11Nov-
CO Maj Clair "C" Chamberlain (to	45)
18Jun45)	Maj Orville V. Bergren (from 11-
Maj James B. Maguire, Jr. (from	Nov45)
18Jun45)	2d Battalion, 4th Marines
Landing Force Air Support Control Unit 1	(2Sep-31Dec45)
CO Col Kenneth H. Weir (to 16May-	CO Maj Edgar F. Carney, Jr.
45)	3d Battalion, 4th Marines
Col Avery R. Kier (from 16-	• •
	(2Sep45–14Feb46)
May45)	CO Maj Wilson E. Hunt
Landing Force Air Support Control Unit 2	1st Battalion, 15th Marines
CO LtCol Kenneth D. Kerby (to 21-	(2–15Sep45)
May45)	CO LtCol Walter S. Osipoff
LtCol Etheridge C. Best (from	Third Fleet Marine Landing Force
21 May 45)	(2-6Sep45)
Landing Force Air Support Control Unit 3	CO LtCol William F. Lantz (to 4Sep-
CO Col Avery R. Kier (to 16May45)	45)
	40 <i>)</i>
Col Kenneth H. Weir (from 16-	LtCol Harvey B. Atkins (from 4-
Col Kenneth H. Weir (from 16- May45)	•
Col Kenneth H. Weir (from 16- May45)	LtCol Harvey B. Atkins (from 4-
May45)	LtCol Harvey B. Atkins (from 4- Sep45)
May45) B. OCCUPATION OF JAPAN 6	LtCol Harvey B. Atkins (from 4- Sep45) ExO Maj Gerald L. Eagleburger S-3 Capt Steve J. Cibik
May45)	LtCol Harvey B. Atkins (from 4- Sep45) ExO Maj Gerald L. Eagleburger
May45) B. OCCUPATION OF JAPAN 6 (2Sep45-27Apr52) Yokosuka Landing and Occupation	LtCol Harvey B. Atkins (from 4- Sep45) ExO Maj Gerald L. Eagleburger S-3 Capt Steve J. Cibik 1st Battalion, Third Fleet Marine Landing
May45) B. OCCUPATION OF JAPAN 6 (2Sep45-27Apr52)	LtCol Harvey B. Atkins (from 4- Sep45) ExO
May45) B. OCCUPATION OF JAPAN 6 (2Sep45-27Apr52) Yokosuka Landing and Occupation Fleet Landing Force (Task Force Alpha) (2-6Sep45)	LtCol Harvey B. Atkins (from 4- Sep45) ExO Maj Gerald L. Eagleburger S-3 Capt Steve J. Cibik 1st Battalion, Third Fleet Marine Landing Force
May45) B. OCCUPATION OF JAPAN 6 (2Sep45-27Apr52) Yokosuka Landing and Occupation Fleet Landing Force (Task Force Alpha) (2-6Sep45) CG	LtCol Harvey B. Atkins (from 4- Sep45) ExO
May45) B. OCCUPATION OF JAPAN 6 (2Sep45-27Apr52) Yokosuka Landing and Occupation Fleet Landing Force (Task Force Alpha) (2-6Sep45) CG	LtCol Harvey B. Atkins (from 4- Sep45) ExO
May45) B. OCCUPATION OF JAPAN 6 (2Sep45-27Apr52) Yokosuka Landing and Occupation Fleet Landing Force (Task Force Alpha) (2-6Sep45) CG	LtCol Harvey B. Atkins (from 4- Sep45) ExO
May45) B. OCCUPATION OF JAPAN 6 (2Sep45-27Apr52) Yokosuka Landing and Occupation Fleet Landing Force (Task Force Alpha) (2-6Sep45) CG	LtCol Harvey B. Atkins (from 4- Sep45) ExO
May45) B. OCCUPATION OF JAPAN 6 (2Sep45-27Apr52) Yokosuka Landing and Occupation Fleet Landing Force (Task Force Alpha) (2-6Sep45) CG	LtCol Harvey B. Atkins (from 4- Sep45) ExO
May45) B. OCCUPATION OF JAPAN 6 (2Sep45-27Apr52) Yokosuka Landing and Occupation Fleet Landing Force (Task Force Alpha) (2-6Sep45) CG	LtCol Harvey B. Atkins (from 4- Sep45) ExO
B. OCCUPATION OF JAPAN 6 (2Sep45-27Apr52) Yokosuka Landing and Occupation Fleet Landing Force (Task Force Alpha) (2-6Sep45) CG	LtCol Harvey B. Atkins (from 4- Sep45) ExO
B. OCCUPATION OF JAPAN 6 (2Sep45-27Apr52) Yokosuka Landing and Occupation Fleet Landing Force (Task Force Alpha) (2-6Sep45) CG	LtCol Harvey B. Atkins (from 4- Sep45) ExO

2d Separate Guard Battalion (Provisional) (15Feb-14Jun45)	CofS Col George F. Good (to 6Nov45) Col Gregon A. Williams (from 6-
CO LtCol Bruno A. Hochmuth	Nov45)
Marine Detachment, U. S. Fleet Activities, Yokosuka, Japan (15Jun45-30Apr47)	G-1
CO LtCol Bruno A. Hochmuth	G-3 LtCol Samuel G. Taxis (to 13-Apr46)
Marine Barracks, Yokosuka, Japan (1May47-26Jun50)	LtCol Michael S. Currin (from 13Apr46)
CO LtCol Bruno A. Hochmuth (to 31May47)	G-4 LtCol Jacob G. Goldberg (to 28- Jan46)
Col William S. Fellers (31May47- 23May48)	(None shown 28Jan46) Col James O. Brauer (from 29- Jan46)
LtCol John B. Heles (24May- 14Jul48)	·
Col Alva B. Lasswell (15Jul48-	Division Headquarters Battalion (16Sep45-7Jul46)
23Jun50) LtCol Robert C. Burns (from 23- Jun50)	CO LtCol Bennett J. Clarke (to 15- Oct45)
Kyushu Landing and Occupation V Amphibious Corps	LtCol Clarence J. O'Donnell (15- 24Oct45) LtCol Francis J. McQuillen (25-
(2Sep45-7Jan46)	Oct45-7Jan46)
CG MajGen Harry Schmidt	LtCol Francis C. Claggett (8-
CofS BGen William W. Rogers (to 21-Dec45)	26Jan46) LtCol Bennet G. Powers (27Jan-
Col Dudley S. Brown (from 21- Dec45)	2May46) LtCol William P. Spencer (from
G-1 Col David A. Stafford	3May46)
G-2 (None shown to 24Oct45)	2d Engineer Battalion
LtCol Gooderham L. McCormick (from 24Oct45)	(23Sep45–25Jun46)
G-3 Col Walter W. Wensinger (to 21-	CO Maj Richardson D. Kirkpatrick (to 6Oct45)
Dec45)	LtCol John H. Partridge (60ct-
(None shown after 21Dec45) G-4 Col Matthew C. Horner (to 18-	45-17Apr46) (None shown 18-24Apr46)
Dec45)	LtCol Kenneth P. Corson (25Apr-
LtCol John M. Davis (from 18- Dec45)	24Jun46) Maj Harry D. Clarke (from 25-
V Amphibious Corps Troops	Jun46)
CO Col Alton A. Gladden	2d Medical Battalion
2d Marine Division	(23Sep45-23Jun46) CO Cdr George Donabedian (MC)
(16Sep45-7Jul46) CG MajGen LeRoy P. Hunt	(to 22Oct45) Cdr Joseph A. Clinton (MC)
ADC BGen John T. Walker (to 29Apr-	Cdr Joseph A. Clinton (MC) (22Oct-29Nov45)
46) (None shown after 29Apr46)	LCdr Robert F. Sterner (MC) (30Nov45-26Jan46)

Cdr John J. Tordoff (MC) (from 26Jan46)	1st Battalion, 2d Marines (23Sep45-12Jun46)
2d Motor Transport Battalion (23Sep45-7Jul46)	CO LtCol Clayton O. Totman (to 22- Nov45) LtCol John A. Anderson (25Nov-
CO	45-8Apr46) LtCol William M. Barba (9Apr- 31May46)
12Apr46) LtCol George N. Carroll (from 13Apr46)	LtCol Robert C. McDonough (from 1Jun46)
- · ·	2d Battalion, 2d Marines (23Sep45-12Jun46)
2d Pioneer Battalion (23Sep45-7Jul46)	CO LtCol Carlo A. Rovetta (to 15- Feb46)
CO Maj Victor J. Simpson (to 5Oct- 45) LtCol Tom C. Loomis (5Oct-	LtCol Clarke J. Bennett (from 15Feb46)
14Nov45)	3d Battalion, 2d Marines
LtCol William I. Phipps (15Nov-	(23Sep45-26Feb46)
45–25Jan46) LtCol Donn "C" Hart (from 26-	CO LtCol Walter F. Layer (to 23- Oct45)
Jan46)	LtCol Clarke J. Bennett (from 23Oct45)7
2d Service Battalion (23Sep45-7Jul46)	6th Marines
CO Col Cyril A. Martyr (to 1Nov45)	(23Sep45-30Jun46)
LtCol Donald C. Merker (1-30-	CO Col Gregon A. Williams (to 6Nov-
Nov45) Col Lewis A. Horn (from 1Dec-	Col Jack P. Juhan (6Nov45-24-
45)	Jan46) Col James P. Berkeley (25Jan-
2d Tank Battalion	26Mar46)
(23Sep45-23Jun46)	Col John F. Hough (from 27Mar- 46)
CO LtCol John I. Williamson, Jr.	ExO LtCol Edmund B. Games (to 23-
2d Marines	Oct45) LtCol Donald W. Fuller (23Oct-
(23Sep45-12Jun46) CO Col Richard M. Cutts, Jr. (to 25-	45-26Apr46)
Oct45)	LtCol William R. Collins (from 27Apr46)
LtCol Clarence J. O'Donnell (25- Oct45-17Apr46)	S-3 Maj William S. McLaughlin (to
LtCol Ronald B. Wilde (from 18-Apr46)	3Oct45) LtCol Donald W. Fuller (3–22- Oct45)
ExO LtCol Francis J. McQuillen (to	(None shown 23-280ct45)
25Oct45) LtCol Ronald B. Wilde (25Oct- 45-9Apr46)	Maj Frederick R. Smith (from 29Oct45)
LtCol John A. Anderson (from 10Apr46)	7 Apparently in the phase-outs of the 3d battalions of the infantry regiments, when the 3d battalion com- mander was assigned as commander of the 2d battalion,
S-3 Maj Duncan H. Jewell	as in this case, the officer wore two hats for a while.

1st Battalion, 6th Marines	3d Battalion, 8th Marines
(23Sep45-30Jun46)	(24 Sep 45-26 Feb 46)
CO LtCol Richard D. Strickler (to	CO LtCol Paul E. Wallace
25Apr46)	10th Marines
LtCol Wade M. Jackson (25Mar-	(24Sep45-25Jun46)
15Jun46) Mai James B. Blackwell (from	CO Col Saville T. Clark
Maj James R. Blackwell (from 16Jun46)	ExO LtCol Edward H. Forney
100 un 40)	S-3 LtCol William C. Capehart (to
2d Battalion, 6th Marines	16Mar46) LtCol Claude S. Sanders, Jr.
(23Sep45-29Jul46)	(from 16Mar46)
CO LtCol James R. Clarke (to 28-	•
Apr46)	1st Battalion, 10th Marines
LtCol Donald W. Fuller (from 28-	(24Sep45-25Jun46)
Apr46)	CO Maj Joe B. Russell (to 200ct45)
3d Battalion, 6th Marines	LtCol Charles O. Rogers (from 20Oct45)
(23Sep45-29Jul46)	· ·
CO LtCol George D. Rich	2d Battalion, 10th Marines
•	(24Sep45-25Jun46)
8th Marines	CO LtCol John P. Leonard, Jr.
(24Sep45-14Jun46)	3d Battalion, 10th Marines
CO Col Thomas G. McFarland	(24Sep45-25Jun46)
ExO LtCol Martin S. Rahiser (to 8- Dec45)	CO LtCol Loren S. Fraser (to 15Apr-46)
(None shown 8-11Dec45)	LtCol Noah P. Wood, Jr. (from
LtCol Alan T. Hunt (12Dec45-	15Apr46)
15Jan46) LtCol Richard W. Hayward (from	4th Battalion, 10th Marines
16Jan46)	(24Sep45-25Jun46)
S-3 Maj John I. Warner, Jr. (to 14-	CO Maj Marshall J. Hooper (to 1-
Dec45)	Apr46)
(None shown 14-29Dec45)	LtCol Henry E. W. Barnes (from
Maj Donald R. Kennedy (from	1Apr46)
30Dec45)	5th Marine Division
1st Battalion, 8th Marines	(22Sep-15Dec45)
(24Sep45-14Jun46)	CG MajGen Thomas E. Bourke
CO LtCol Richard W. Hayward (to	ADC BGen Ray A. Robinson
10Jan46)	CofS Col Clarence R. Wallace G-1 LtCol Warner T. Bigger
LtCol Robert S. Howell (from 10-	G-2 LtCol George A. Roll (to 29Nov-
Jan46)	45)
	(None shown after 29Nov45)
2d Battalion, 8th Marines	G-3 LtCol Frederick R. Dowsett (to
(24Sep45-14Jun46)	29Nov45)
CO LtCol Herbert R. Nussbaum (to 28Jan46)	Maj Virgil W. Banning (from 29Nov45)
Maj William H. Junghans, Jr.	G-4 LtCol Russell Duncan (to 1Nov
(28Jan-12Feb46) LtCol Paul E. Wallace (from 27-	45) LtCol Frank C. DeSantis (from
Feb46)	1Nov45)
,	

Division Headquarters Battalion	3d Battalion, 26th Marines
(22Sep-15Dec45)	(22Sep-19Oct45)
CO LtCol Charles E. Shepard, Jr.	CO LtCol William K. Davenport, Jr.
5th Engineer Battalion	$\it 27th\ Marines$ $\it (22Sep-5Dec 45)$
(22Sep -15 Dec 45)	CO Col Thomas A. Wornham (to 24-
CO Maj William S. Kelley, Jr. (to	Nov45)
31Oct45)	Col Robert H. Williams (from
(None shown 1–13Nov) LtCol Michael C. Sodano (from	24Nov45)
14Nov45)	ExO LtCol Donn J. Robertson
111.07.107	S-3 Capt Franklin L. Smith (to 29-Nov45)
5th Motor Transport Battalion (22Sep-15Dec45)	(None shown after 29Nov45)
CO Maj Arthur F. Torgler, Jr. (to	1st Battalion, 27th Marines
12Nov45)	(22Sep-5Dec45)
Maj George Moore (from 12Nov-	CO Maj Gerald F. Russell
45)	al D // I' and Tr
5th Medical Battalion	2d Battalion, 27th Marines
(22Sep-15Dec45)	(22Sep-5Dec45) CO LtCol John W. Antonelli
CO Cdr John E. Gorman (MC) (to	CO LtCoi John W. Antonem
24Oct45)	3d Battalion, 27th Marines
LCdr Thomas C. Butt (MC)	(22Sep-5Dec45)
(from 24Oct45)	CO LtCol George R. Stallings
5th Pioneer Battalion	28th Marines
(22Sep-15Dec45)	(22Sep-5Dec45)
CO LtCol Robert S. Riddell	CO Col Harry P. Liversedge ExO Col Robert H. Williams (to 23-
	Nov45)
5th Service Battalion	(None shown after 23Nov45)
(22Sep-15Dec45)	S-3 Maj Henry R. Rolph (to 23Oct45)
CO Col Bernard Dubel	Capt Fred E. Haynes, Jr. (23-
5th Tank Battalion	Oct-29Nov45)
(22Sep-15Dec45)	(None shown after 29Nov45)
CO LtCol William R. Collins	1st Battalion, 28th Marines
	(22Sep-5Dec45)
26th Marines	CO LtCol Jackson B. Butterfield (to
(22Sep-19Oct45)	9Nov45)
CO Col Chester B. Graham	(None shown 9-11Nov45)
ExO LtCol Joseph P. Sayers	Maj William A. Wood (from 12
S-3 Maj Albert V. K. Gary	Nov45)
1st Battalion, 26th Marines	2d Battalion, 28th Marines
(22Sep-19Oct45)	(22Sep-5Dec45)
CO LtCol Daniel C. Pollock	CO LtCol Robert C. McDonough
2d Battalion, 26th Marines	3d Battalion, 28th Marines
(22Sep-31Oct45)	(22Sep-5Dec45)
CO Maj Amadeo Rea	CO Maj Tolson A. Smoak

Col John A. Bemis (from 24Oct-45)	13th Marines (22Sep-18Dec45) CO	LtCol John P. Condon (from 5-
CO Maj James F. Coady 2d Battalion, 13th Marines (22Sep-18Dec45) LtCol Wayne M. Cargill (1Dec-45-20Jun46) LtCol Wayne M. Cargill (1Dec-45-20Jun46) LtCol Wayne M. Cargill (1Dec-45-20Jun46) LtCol Wayne M. Cargill (1Dec-45-20-2-10-10-10-10-10-10-10-10-10-10-10-10-10-	Col John A. Bemis (from 240 45) ExO LtCol Edwin C. Ferguson S-3 LtCol Jack Tabor (to 190ct45) Maj James R. Crockett (from Oct45)	LtCol Nathan T. Post (from 14- Dec45) CO, Hq- Sqn-31 Capt Thomas D. Stockwell, Jr. (to 8Jan46) Capt Rudolph L. Bittman (from 8Jan46)
CO Maj William M. Miller	CO	SMS-31. Maj Joseph A. Gray (to 1Dec45) LtCol Wayne M. Cargill (1Dec- 45-30Jan46) LtCol William A. Cloman, Jr. (31Jan-9Jun46) om Maj Frank M. Maerz (from 10-
(22Sep-18Dec45) CO	(22Sep-18Dec45) CO Maj William M. Miller	<i>Omura, Japan</i> (13Nov45–15Jan46)
CO	(22Sep-18Dec45) CO LtCol John S. Oldfield Marine Aircraft Group 22	(23Sep45-7Jan46) CO Maj John W. Ryland (to 6Nov- 45)
45) ExO	CO Col Daniel W. Torrey, Jr. (to : Oct45) Col Elliott E. Bard (210ct-Nov45)	21- 6-30 Nov 45) (None shown 1-10 Dec 45) 10- Capt Richard T. Smith (from 11-Dec 45)
CO, SMS-22 . Maj Bruce Prosser Marine Observation Squadron 2 (25Sep45-20Jun46) CO	ExO	45) (None shown after 6Nov45) GruOpsO 1stLt Eugene "A" Wailes (to 6-Nov45) 1st Lt Cloyd E. Waters (6-30Nov-45)
-va vviii aii aami v (iaviii iaapa av) Valvi au)	CO, SMS-22. Maj Bruce Prosser Marine Aircraft Group 31 (7Sep45-20Jun46) CO Col John C. Munn (to 7Apr46)	Marine Observation Squadron 2 (25Sep45-20Jun46) CO

1stLt Eugene "A" Wailes (7Nov- 45-1Jan46)	Detachment, Marine Transport Squadron 253
Capt Joseph J. Callis (2-28Jan-	(20 Feb- 15 Jun 46)
46) Maj Frank L. Maerz (29Jan–4-	CO LtCol William A. Rygg (to 24- Mar46)
Jun46)	LtCol William K. Lanman, Jr.
Capt Eugene "A" Wailes (from 5Jun46)	(25Mar-15Apr46) Maj Robert V. Reilly (16Apr-
Marine Observation Squadron 5	31May46)
(22Sep45-7Jan46)	LtCol Harry H. Bullock (from 1- Jun46)
CO Capt Gordon Walker (to 310ct-45)	Marine Fighter Squadron 311 (9Sep45-20Jun46)
Capt Joseph J. Callis (31Oct45-1Jan46)	CO Maj Michael R. Yunck (to 26-
(None shown after 1Jan46)	May46) Maj James C. Otis (26May-11-
Marine Air Warning Squadron 9	Jun46) Capt James W. Baker (from 12-
(180ct-10Nov45) CO Maj William A. McCluskey, Jr.	Jun46)
	Marine Fighter Squadron 314
Marine Air Warning Squadron 12 (80ct-19Nov45)	(25Sep-19Nov45)
CO Maj Emil H. Heintz	CO Maj Christian C. Lee (to 10ct45) Maj William H. Whitaker (from
Marine Fighter Squadron 113	10ct45)
(21 Sep-19 Nov 45)	Detachment, Marine Transport Squadron 353
CO Maj Hensley Williams	(7Sep-5Nov45)
Detachment, Marine Torpedo-Bomber	CO LtCol Charles W. Somers
Squadron 131	Marine Fighter Squadron 422
(17Sep-31Oct45) CO Maj Wilbert H. Fuller, Jr. (to	(26Sep-19Nov45) CO Maj Elton Mueller
12Oct45)	Marine Fighter Squadron 441
(None shown 12–25Oct45) Maj John P. McMahon (from 26-	(7Sep45-20Jun46)
Oct45)	CO Maj William C. Voss (to 1Feb46)
Marine Fighter Squadron 224	Marine Night Fighter Squadron 542
(8Sep45-20Jun46)	(10Sep45-20Jun46) CO
CO Maj Allen T. Barnum (to 6Nov-45)	Dec45) Maj Samuel B. Folsom, Jr. (25-
Maj James K. Dill (6Nov45-19- Jun46)	Dec45-1Feb46) Maj Roscoe M. Nelson (2Feb-19-
Capt Roy S. Bachstein (from 20-	Apr46)
Jun46)	Capt Robert P. Wray (acting, 20- Apr-3May46)
Detachment, Marine Transport Squadron 252	Maj David C. McDowell (4May- 9Jun46)
(13Oct45-15Jan46)	Capt Robert P. Wray (from 10-
CO LtCol Glenn L. Todd	Jun46)

Marine Night Fighter Squadron 543 (28Sep-16Nov45)	Col Homer C. Murray (28Feb46-23Mar47)
CO Maj James B. Maguire, Jr.	LtCol Frederick L. Wieseman (24Mar-29Aug47)
Detachment, Marine Bomber Squadron 612 (7Sep-16Oct45)	LtCol William H. Barba (from 30Aug47)
CO LtCol Lawrence F. Fox Marine Transport Squadron 952 (7Sep45-1Mar46) CO LtCol Stanley W. Trachta (to 31- Oct45) LtCol Lowell S. Reeve (from 31- Oct45)	ExO LtCol Edwin D. Partridge (to 1Jan46) Col Homer C. Murray (1Jan-27Feb46) (None shown 28Feb-19Apr46) LtCol Paul A. Tyler (20Apr-18Dec46)
Marine Landing Force Air Support Control Unit 4	LtCol Frederick L. Wieseman (19Dec46-24Mar47) LtCol Paul A. Tyler (25Mar-
(20Sep-19Nov45) CO Col Robert M. Haynes	29Apr47) LtCol William H. Barba (30Apr- 29Aug47)
C. OCCUPATION OF NORTH CHINA®	(None shown after 29Aug47)
(2Sep45-26May49)	S-3(None shown to 20Apr46) Maj John J. Bukowy (20Apr-
1st Military Police Battalion, FMFPac	28May46)
(30Sep45-2Mar46) CO LtCol Alfred H. Marks	(None shown 29May-9Jun46) LtCol Marvin K. Stewart (10Jun-
11th Motor Transport Battalion, FMFPac (30Sep45-5Apr46) CO LtCol James M. Ranck, Jr.	15Sep46) LtCol William H. Barba (16Sep- 46-21Feb47)
·	Capt Robert S. Hudson (22Feb- 19Aug47)
1st Separate Engineer Battalion, FMFPac (30Sep45-16Jul46)	(None shown after 19Aug47)
CO LtCol Alonzo D. Gorham (to 1- Dec45) Maj Frank W. Poland, Jr. (1Dec-	Headquarters and Service Battalion, 7th Service Regiment, Service Command, FMFPac
45-31Mar46) LtCol John C. Brewer (1Apr- 9Jun46) Maj Wallace H. Robinson, Jr.	CO LtCol Charles W. Kelly, Jr. (to 6Feb46) (None shown 7Feb-13Mar46)
(from 10Jun46)	Maj Ralph E. Boulton (14Mar- 19Apr46)
7th Service Regiment, Service Command, FMFPac	Maj John J. Bukowy (20Apr-
(30Sep45-1Sep47) CO Col Harold E. Rosecrans (to28-Feb46)	29May46) Capt Jack M. Daly (30May- 10Jun46)
8 Unless otherwise indicated, the inclusive period of the occupation of North China by Marine units is 2 September 1945-26 May 1949. For the purposes of this listing, however, the end date of the occupation period for major units is 8 February 1949, when FMFWesPac departed Tsingtao.	LtCol Marvin C. Stewart (11- Jun-16Sep 46) Maj Victor R. Bisceglia (17Sep- 6Nov46) LtCol Marvin C. Stewart (7Nov- 46-3Jan47)

	Maj Victor R. Bisceglia (4Jan-
	5May47) LtCol Paul A. Fitzgerald (6May- 29Aug47)
	Maj Victor R. Bisceglia (from 30Aug47)
	ansport Battalion, 7th Service t, Service Command, FMFPac
	(30Sep45-20Apr46)
CO	Maj John J. Bukowy
	and Maintenance Battalion, ce Regiment, Service Command, FMFPac
CO	Maj George C. Pafford (to 4Feb46)
	(None shown 5-13Feb46)
	Maj Glen C. Taylor (14Feb- 15Mar46)
	(None shown 16Mar-19Apr46)
	Maj Franklin J. Weeman (20-26Apr46)
	Capt Nathan Siegal (27Apr-19May46)
	Capt Foy E. Jordan (20May-4Jun46)
	Capt Richard P. Brezinski (5–16Jun46)
	Capt Jack M. Daly (17-20Jun46)
	LtCol William H. Barba (21Jun- 46-17Mar47)
	Maj Louis G. Monville (from 18Mar47)
12th Servi	ce Battalion, Service Command, FMFPac °
	(17Apr46-31Jan49)
CO	LtCol Paul W. Russell (to 28Sep-46)
	LtCol Ralph L. Houser (28Sep46-30Sep47)
	LtCol Frederick L. Wieseman (10ct-8Dec47)
	LtCol Noah P. Wood, Jr. (9Dec- 47-17Jun48)
	LtCol Forest C. Thompson (from 18Jun48)

Redesignated 2d Provisional Service Group (Light),
 Service Command, FMFPac, on 1 July 1948.

CG MajGen Keller E. Rockey
CofS BGen William A. Worton

G-1 Col Harry E. Dunkelberger (to 4Feb46)

LtCol Cornelius P. Van Ness (from 4Feb46)

G-2 Col Charles C. Brown

G-3 Col Manly L. Curry (to 16Jan46) LtCol William K. Enright (from

16Jan46)

G-4 Col Earl S. Piper G-5 Col Benjamin W. Gally

> III Amphibious Corps, Corps Troops (30Sep45-9Jun46)

CO Col Edward G. Hagen (to 3Oct-

CO LtCol Cornelius P. Van Ness (3-Oct-17Dec45)

LtCol James M. Ranck, Jr. (18-31Dec45) 10

III Amphibious Corps, Headquarters and Service Battalion

(30Sep45-31Jul46)
CO LtCol Cornelius P. Van Ness (to 30ct45)

LtCol Harry A. Traffert, Jr. (3-Oct-31Dec45)

LtCol Reynolds H. Hayden (1Jan-26Apr46)

LtCol Allen B. Geiger (from 27-Apr46)

III Amphibious Corps, Medical Battalion (30Sep45-15Mar46)

CO LCdr Donovan C. Blanchard (MC) (to 29Oct45)

LCdr William H. Hanan (MC)

(290ct-1Nov45)
Cdr Nicholas Palma (MC) (2

Cdr Nicholas Palma (MC) (2-Nov45-9Jan46)

Cdr Francis X. McGill (MC) (from 10Jan46)

III Amphibious Corps Headquarters (30Sep45-9Jun46)

¹⁰ On 1 January 1946, the billet of commander of Corps Troops was merged with that of commander of the Corps Headquarters and Service Battalion as an additional duty.

III Amphibious Corps, Shore Brigade (30Sep-15Oct45) CO Col Elmer H. Salzman	Col George W. McHenr 29Apr47) LtCol Charles W. Harri
III Amphibious Corps, Signal Battalion (30Sep45-15Mar46)	30Apr47) G-3 LtCol William K. Enrig Aug46) Col Jaime Sabater (
CO LtCol Benjamin F. Kaiser, Jr.	1May47)
Marine Forces, China 11 (10Jun46–19Jun47)	(None shown 2May47) LtCol Elliot E. Bard (fi 47)
CG MajGen Keller E. Rockey (to 17- Sep46) MajGen Samuel L. Howard (18-	G-4 Col Éarl S. Piper (to 2 LtCol George A. Rol 24Aug46)
Sep46-17Jun47) Col Alva B. Lasswell (from 18-	Col James M. Smith Aug46)
Jun47) CofS BGen William A. Worton (to 26-	G-5 Col Benjamin W. Gall Jun46)
Aug46) BGen Alfred H. Noble (26Aug-	LtCol Herbert A. Verne Jun-2Aug46)
16Dec46) (None shown 17-19Dec46)	LtCol Chester A. Henr Aug46-13Mar47)
Col Alva B. Lasswell (20Dec46-	(None shown after 131
17Jun47) (None shown after 17Jun47) G-1 LtCol Cornelius P. Van Ness (to	Headquarters and Service Batte Marine Forces, China (10Jun46–19Jun47)
23Aug46) LtCol Robert W. Rickert (24Aug- 10Sep46)	CO LtCol Allen B. Geiger 46)
Col Alva B. Lasswell (11Sep- 19Dec46)	Maj Maurice L. App (from 18Jun46)
LtCol Robert W. Rickert (20Dec-46-23Jan47)	Headquarters, 1st Marine Div (30Sep45–19Jun47)
LtCol Thomas B. Hughes (24Jan- 26Feb47)	CG MajGen DeWitt Peck
LtCol Robert W. Rickert (from 27Feb47)	MajGen Keller E. Ro Jun-17Sep46)
G-2 Col Charles C. Brown (to 14Nov-46)	MajGen Samuel L. Ho Sep46-17Jun47)
LtCol Charles W. Harrison (14- Nov46-19Jan47)	Col Alva B. Lasswell Jun47)

¹¹ On 10 June 1946, III Amphibious Corps was redesignated Marine Forces, China, which was a task force designation for the 1st Marine Division (Reinforced). As indicated, General Rockey became the division commander and General Worton became the assistant division commander. Generally, corps staff officers were assigned the senior positions on the augmented Marine Forces/1st Division staff. In such cases, the muster rolls may indicate two individuals occupying a single staff billet for a brief period, or one individual occupying two staff billets on two command levels. This listing will therefore reflect the situation as it was.

ght (to 21-(21Aug46rom 3May-

24Jul46) oll (24Ju**i**– (from 25-

lly (to 24et, Jr. (25ry, Jr. (3-Mar47)

talion,

(to 18Junpleton, Jr.

vision

(to 13Junockey (13oward (18-(from 18-Jun47)

ADC BGen Louis R. Jones (to 10Jun-46) BGen William A. Worton (10Jun-25Aug46) BGen Alfred H. Noble (26Aug-16Dec46)

(None shown 17Dec46-30Jan47) BGen Edward A. Craig (31Jan-17May47)

(None shown after 17May47)

ry (20Janison (from

CofS	Col Robert O. Bare (to 17Oct45) Col Julian N. Frisbie (18Oct45- 9Jun46) BGen William A. Worton (10- Jun-25Aug46) (None shown 26-31Aug46) Col Harry E. Dunkelberger (1- Sep-18Dec46) (None shown 19Dec46) Col Alva B. Lasswell (20Dec46- 17Jun47)	LtCol Elliot E. Bard (from 3May-47) G-4 LtCol Harvey C. Tschirgi (to 24-Jun46) Col Earl S. Piper (25Jun-23Jul-46) LtCol George A. Roll (24Jul-24Aug46) Col James M. Smith (from 25-Aug46)
a .	(None shown after 17Jun47)	Division Headquarters Battalion
G-1	LtCol Clarence R. Schwenke (to 30Jun46)	(30Sep45-19Jun47)
	LtCol Cornelius P. Van Ness (1- Jul-23Aug46)	CO LtCol John D. Muncie (to 5Nov-45)
	LtCol Robert W. Rickert (24Aug- 10Sep46)	LtCol David W. Silvey (5Nov- 22Dec45)
	Col Alva B. Lasswell (11Sep-19- Dec46)	LtCol Richard T. McNown (23- Dec45-17Feb46)
	LtCol Robert W. Rickert (20Dec-46-23Jan47)	Maj Alexander W. Chilton, Jr. (18Feb-30Mar46)
	LtCol Thomas B. Hughes (24Jan-26Feb47)	LtCol Glenn C. Funk (31Mar- 5Jun46)
	LtCol Robert W. Rickert (from 27Feb47)	LtCol Gallais "E" Matheny (6- Jun-29Jul46)
G–2	LtCol John W. Scott, Jr. (to 28-Oct45)	Col Augustus W. Cockrell (30- Jul-4Nov46)
	LtCol James M. Masters, Sr. (28- Oct45-3Mar46)	LtCol Marvin T. Starr (5Nov46- 9May47)
	Maj Bernard W. McLean (4Mar- 9Jun46) Col Charles C. Brown (10Jun-	(None shown 10-25May47) Maj Henry Aplington, II (from 26May47)
	14Nov46) LtCol Charles W. Harrison (14-	1st Engineer Battalion
	Nov46-19Jan47) Col George W. McHenry (20Jan-	(30Sep45-19Jun47)
	29Apr47)	CO LtCol Theodore E. Drummond (to 5Apr46)
	LtCol Charles W. Harrison (from 30Apr47)	LtCol Edmund M. Williams (5- Apr-9Jun46)
G–3	LtCol Russell N. Honsowetz (to 31Jan46)	(None shown 10-22Jun46)
	LtCol Robert T. Vance (1Feb-30Mar46)	LtCol Clifford H. Shuey (23Jun- 14Oct46)
	LtCol Henry Aplington, II (31-Mar-30Jun46)	LtCol John C. Brewer (from 15- Oct46)
	LtCol William K. Enright (1Jul-20Aug46)	1st Medical Battalion
	Col Jaime Sabater (21Aug46-	(250ct45-2May47)
	1May47) (None shown 2May47)	CO LCdr Francis Giuffrida (MC) (to 6Nov45)

21 VI 11 VI VIII (220) (2	. 10
Cdr Harold H. Hill (MC) (6-	1st Marines 12
Nov45-27Jun46)	(30Sep45-20May47)
Cdr Louis R. Gens (MC) (from 28Jun46)	CO Col Arthur T. Mason (to 20Sep-46)
1st Motor Transport Battalion	LtCol James M. Ranck, Jr. (21-
(30Sep45-20Jun47)	Sep-70ct46)
· • • • • • • • • • • • • • • • • • • •	Col John E. Curry (8Oct46-20-
CO LtCol Calvin C. Gaines (to 9Jan-46)	May47) Maj Edwin B. Wheeler (18Feb-
Capt Eero Nori (9Jan-1Jul46) Capt Lloyd F. Barker (2Jul-11-	8Mar48) Col George W. McHenry (9Mar-
Aug46)	27Apr48)
LtCol Robert E. Hommel (12- Aug46-8May47)	Col Miles S. Newton (from 28-Apr48)
LtCol Francis T. Eagan (from 9May47)	ExO(None shown to 5Nov45) LtCol Max C. Chapman (5Nov45-
	14Feb46)
1st Pioneer Battalion (30Sep45-11Jun47)	(None shown 15Feb-5Apr46) LtCol James M. Ranck, Jr. (6-Apr-19Sep46)
CO Maj Austin S. Igleheart, Jr. (to	(None shown 20Sep-7Oct46)
31Oct45) Maj Robert H. C. Johnston (31-	Col James M. Ranck, Jr. (80ct-46-10Mar47)
Oct-10Nov45)	LtCol Edward L. Hutchinson
LtCol Lloyd G. Coutts (11Nov45-	(from 11Mar47)
30Sep46)	S-3 Maj John V. Kelsey (to 31Mar46)
LtCol Edmund M. Williams (1- Oct46-17Apr47)	Maj Noel C. Gregory (31Mar- 5Sep46)
Maj James P. Jacobson (18Apr– 19May47)	LtCol Gallais "E" Matheny (from 6Sep46)
LtCol Edmund M. Williams (from 20May47)	1st Battalion, 1st Marines
	(30Sep45-27Aug47)
1st Service Battalion (30Sep45-15Jun47)	CO LtCol Austin C. Shofner (to 4-Feb46)
	LtCol Wilbur F. Meyerhoff (4-
CO LtCol William E. Benedict (to 8-	Feb-28Oct46)
Jan46) LtCol Edward H. Drake (8Jan-	LtCol Edward L. Hutchinson (29-
14Sep46)	Oct46-6Mar47)
Maj Fraser E. West (15Sep-31-	(None shown 7-12Mar47)
Oct46)	LtCol Francis T. Eagan (13Mar- 30Apr47)
LtCol Earl E. Sneeringer (1Nov- 46-8May47)	LtCol John A. Burns (from 1- May47)
LtCol Gallais "E" Matheny (from	
9May47)	12 On 20May 1947, as part of the overall strength reduction of Marine units in North China, the 1st
1st Tank Battalion	Marines was reorganized into two battalions without a
(4Oct45–24Jan47)	regimental headquarters. The 2d Battalion was assigned that date to Fleet Marine Force, Western Pacific, and
(2000-290an21)	was redesignated 1st Marines, Fleet Marine Force,

CO LtCol Alexander B. Swenceski

that date to Fleet Marine Force, Western Pacific, and was redesignated 1st Marines, Fleet Marine Force, Western Pacific, on 1 October 1947.

2d Battalion, 1st Marines 13 (30Sep45-30Sep47) CO	LtCol John H. Masters (from 4Oct46) S-3
3d Battalion, 1st Marines	Maj Maxie R. Williams (from 7- Feb47)
(30Sep45-15Apr46)	1st Battalion, 5th Marines
CO LtCol Hector R. Migneault (to	(30Sep45-25May47)
16Jan46) LtCol Bowers C. G. Davis (from 16Jan46)	CO LtCol John H. Masters (to 20ct-46) Maj Jeff P. Overstreet (3-80ct-
5th Marines	46)
(30Sep45-14May47)	LtCol Richard T. McNown (9Oct- 15Dec46)
CO Col Julian N. Frisbie (to 16Oct-45)	LtCol Theodore M. Sheffield (from 16Dec46)
LtCol Robert E. Hill (16Oct- 8Nov45) Col Theodore A. Holdahl (9Nov-	2d Battalion, 5th Marines (30Sep45-14May47)
45-31Mar46) LtCol August Larson (1Apr-15-	CO LtCol John B. Baker (to 15Oct45) Maj Robert T. Washburn (15-
Jul46) Col Julian N. Frisbie (from 16-	31Oct45) LtCol Edwin C. Godbold (1Nov- 45-19Jul46)
Jul47) ExO LtCol Robert E. Hill (to 16Oct- 45)	LtCol George D. Rich (from 20- Jul46)
(None shown 17Oct-8Nov45) LtCol Robert E. Hill (9Nov45- 27Jan46)	3d Battalion, 5th Marines (30Sep45-15Apr46)
(None shown 27Jan-14Mar46)	CO LtCol Joseph L. Winecoff
LtCol August Larson (15-31Mar-46)	7th Marines (30Sep45-11Jan47)
(None shown 1-14Apr46) LtCol Joseph L. Winecoff (15-	CO Col Richard P. Ross (to 28Jan46) Col Paul Drake (from 28Jan46)
Apr-11Jul46) LtCol John A. Anderson (12Jul- 30Sep46)	ExO LtCol James M. Masters, Sr. (to 270ct45)
(None shown 1-30ct46)	LtCol Willard C. Fiske (270ct-29Dec45)
¹³ Redesignated 1st Marines, Fleet Marine Force, Western Pacific, on 1 October 1947.	Maj Walter Holomon (30Dec45-4Jan46)

LtCol Charles E. Shepard, Jr.	
(from 5Jan46)	LtCol William F. Kramer (1–21- Jul46)
S-3 Maj Walter Holomon (to 31Mar-	LtCol Noah P. Wood, Jr. (22Jul-
46)	1Dec46)
Maj Wallace G. Fleissner (1Apr- 13Aug46)	LtCol Thomas B. Hughes (from 2Dec46)
LtCol Thomas C. Kerrigan (from	S-3 (None shown to 310ct45)
14Aug46)	LtCol Roger S. Bruford (1Nov- 20Dec45)
1st Battalion, 7th Marines	LtCol Thomas G. Roe (21Dec45-
(30Sep45-5Jan47)	6Jan46)
CO LtCol John J. Gormley (to 9Feb-46)	Maj William P. Oliver, Jr. (7-31Jan46)
LtCol Russell N. Honsowetz (9- Feb-5Jul46)	LtCol Harry N. Shea (1Feb-30- Jun46)
LtCol Norman E. Sparling (6Jul-	LtCol Henry E. W. Barnes (from
22Dec46)	1Jul46)
LtCol Carlo A. Rovetta (from 23- Dec46)	1st Battalion, 11th Marines
·	(30Sep45-24Jan47)
2d Battalion, 7th Marines (30Sep45–5Jan47)	CO LtCol Richard W. Wallace (to 3-Apr46)
CO LtCol Charles T. Hodges (to 25- Feb46)	LtCol Thomas R. Belzer (3Apr- 12Dec46)
LtCol James D. Hittle (25Feb-	LtCol Fred T. Bishopp (from 13-
25Jun46)	Dec46)
Maj Louis G. Ditta (26Jun-1Jul-	2d Battalion, 11th Marines
46)	
_ ·	(30Sep45-24Jan47)
LtCol Henry Aplington, II (2Jul- 17Dec46)	CO LtCol Samuel S. Wooster (to 1-
LtCol Henry Aplington, II (2Jul- 17Dec46) LtCol Edward H. Drake (from	CO LtCol Samuel S. Wooster (to 1-Jan46)
LtCol Henry Aplington, II (2Jul- 17Dec46)	CO LtCol Samuel S. Wooster (to 1- Jan46) LtCol David W. Silvey (1Jan-
LtCol Henry Aplington, II (2Jul- 17Dec46) LtCol Edward H. Drake (from	CO LtCol Samuel S. Wooster (to 1-Jan46)
LtCol Henry Aplington, II (2Jul- 17Dec46) LtCol Edward H. Drake (from 18Dec46)	CO LtCol Samuel S. Wooster (to 1- Jan46) LtCol David W. Silvey (1Jan- 3Mar46) Maj Maurice L. Appleton, Jr. (4- 31Mar46)
LtCol Henry Aplington, II (2Jul- 17Dec46) LtCol Edward H. Drake (from 18Dec46) 3d Battalion, 7th Marines	CO LtCol Samuel S. Wooster (to 1- Jan46) LtCol David W. Silvey (1Jan- 3Mar46) Maj Maurice L. Appleton, Jr. (4- 31Mar46) LtCol Edward L. Peoples (1Apr-
LtCol Henry Aplington, II (2Jul- 17Dec46) LtCol Edward H. Drake (from 18Dec46) 3d Battalion, 7th Marines (30Sep45-15Apr46)	CO LtCol Samuel S. Wooster (to 1- Jan46) LtCol David W. Silvey (1Jan- 3Mar46) Maj Maurice L. Appleton, Jr. (4- 31Mar46) LtCol Edward L. Peoples (1Apr- 26Jun46) LtCol Noah P. Wood, Jr. (27Jun-
LtCol Henry Aplington, II (2Jul- 17Dec46) LtCol Edward H. Drake (from 18Dec46) 3d. Battalion, 7th Marines (30Sep45-15Apr46) CO LtCol Stephen V. Sabol	CO LtCol Samuel S. Wooster (to 1- Jan46) LtCol David W. Silvey (1Jan- 3Mar46) Maj Maurice L. Appleton, Jr. (4- 31Mar46) LtCol Edward L. Peoples (1Apr- 26Jun46) LtCol Noah P. Wood, Jr. (27Jun- 21Jul46)
LtCol Henry Aplington, II (2Jul- 17Dec46) LtCol Edward H. Drake (from 18Dec46) 3d Battalion, 7th Marines (30Sep45-15Apr46) CO LtCol Stephen V. Sabol 11th Marines (30Sep45-24Jan47) CO Col Wilburt S. Brown (to 22Dec-	CO LtCol Samuel S. Wooster (to 1- Jan46) LtCol David W. Silvey (1Jan- 3Mar46) Maj Maurice L. Appleton, Jr. (4- 31Mar46) LtCol Edward L. Peoples (1Apr- 26Jun46) LtCol Noah P. Wood, Jr. (27Jun-
LtCol Henry Aplington, II (2Jul- 17Dec46) LtCol Edward H. Drake (from 18Dec46) 3d. Battalion, 7th Marines (30Sep45-15Apr46) CO	CO LtCol Samuel S. Wooster (to 1- Jan46) LtCol David W. Silvey (1Jan- 3Mar46) Maj Maurice L. Appleton, Jr. (4- 31Mar46) LtCol Edward L. Peoples (1Apr- 26Jun46) LtCol Noah P. Wood, Jr. (27Jun- 21Jul46) LtCol Edward L. Peoples (22Jul- 18Aug46) LtCol Warren P. Baker (from
LtCol Henry Aplington, II (2Jul- 17Dec46) LtCol Edward H. Drake (from 18Dec46) 3d. Battalion, 7th Marines (30Sep45-15Apr46) CO	CO LtCol Samuel S. Wooster (to 1- Jan46) LtCol David W. Silvey (1Jan- 3Mar46) Maj Maurice L. Appleton, Jr. (4- 31Mar46) LtCol Edward L. Peoples (1Apr- 26Jun46) LtCol Noah P. Wood, Jr. (27Jun- 21Jul46) LtCol Edward L. Peoples (22Jul- 18Aug46)
LtCol Henry Aplington, II (2Jul- 17Dec46) LtCol Edward H. Drake (from 18Dec46) 3d Battalion, 7th Marines (30Sep45-15Apr46) CO	CO LtCol Samuel S. Wooster (to 1- Jan46) LtCol David W. Silvey (1Jan- 3Mar46) Maj Maurice L. Appleton, Jr. (4- 31Mar46) LtCol Edward L. Peoples (1Apr- 26Jun46) LtCol Noah P. Wood, Jr. (27Jun- 21Jul46) LtCol Edward L. Peoples (22Jul- 18Aug46) LtCol Warren P. Baker (from 19Aug46) 3d Battalion, 11th Marines
LtCol Henry Aplington, II (2Jul- 17Dec46) LtCol Edward H. Drake (from 18Dec46) 3d. Battalion, 7th Marines (30Sep45-15Apr46) CO	CO LtCol Samuel S. Wooster (to 1- Jan46) LtCol David W. Silvey (1Jan- 3Mar46) Maj Maurice L. Appleton, Jr. (4- 31Mar46) LtCol Edward L. Peoples (1Apr- 26Jun46) LtCol Noah P. Wood, Jr. (27Jun- 21Jul46) LtCol Edward L. Peoples (22Jul- 18Aug46) LtCol Warren P. Baker (from 19Aug46) 3d Battalion, 11th Marines (30Sep45-5Jan47)
LtCol Henry Aplington, II (2Jul- 17Dec46) LtCol Edward H. Drake (from 18Dec46) 3d. Battalion, 7th Marines (30Sep45-15Apr46) CO	CO LtCol Samuel S. Wooster (to 1- Jan46) LtCol David W. Silvey (1Jan- 3Mar46) Maj Maurice L. Appleton, Jr. (4- 31Mar46) LtCol Edward L. Peoples (1Apr- 26Jun46) LtCol Noah P. Wood, Jr. (27Jun- 21Jul46) LtCol Edward L. Peoples (22Jul- 18Aug46) LtCol Warren P. Baker (from 19Aug46) 3d Battalion, 11th Marines
LtCol Henry Aplington, II (2Jul- 17Dec46) LtCol Edward H. Drake (from 18Dec46) 3d. Battalion, 7th Marines (30Sep45-15Apr46) CO	CO LtCol Samuel S. Wooster (to 1- Jan46) LtCol David W. Silvey (1Jan- 3Mar46) Maj Maurice L. Appleton, Jr. (4- 31Mar46) LtCol Edward L. Peoples (1Apr- 26Jun46) LtCol Noah P. Wood, Jr. (27Jun- 21Jul46) LtCol Edward L. Peoples (22Jul- 18Aug46) LtCol Warren P. Baker (from 19Aug46) 3d Battalion, 11th Marines (30Sep45-5Jan47) CO
LtCol Henry Aplington, II (2Jul- 17Dec46) LtCol Edward H. Drake (from 18Dec46) 3d. Battalion, 7th Marines (30Sep45-15Apr46) CO	CO LtCol Samuel S. Wooster (to 1- Jan46) LtCol David W. Silvey (1Jan- 3Mar46) Maj Maurice L. Appleton, Jr. (4- 31Mar46) LtCol Edward L. Peoples (1Apr- 26Jun46) LtCol Noah P. Wood, Jr. (27Jun- 21Jul46) LtCol Edward L. Peoples (22Jul- 18Aug46) LtCol Warren P. Baker (from 19Aug46) 3d Battalion, 11th Marines (30Sep45-5Jan47) CO

(13Oct45-26Mar46)

CO LtCol Orin C. Bjornsrud

Maj David S. Randall (from 30-	6th Medical Battalion
Dec46)	(140ct45-26Mar46)
4th Battalion, 11th Marines (30Sep45-5Jan47)	CO Cdr John S. Cowan (MC) (to 28Jan46)
CO Maj Andre D. Gomez (to 15Jan-46)	LCdr Rich H. Pembroke (MC) (from 28Jan46)
LtCol William J. Van Ryzin (15-	
Jan-9Jul46)	$6th\ Motor\ Transport\ Battalion$
LtCol Claude S. Sanders, Jr. (10-	(140ct45-26Mar46)
Jul-19Nov46)	CO LtCol Robert E. McCook
Maj Lewis E. Poggemeyer (20-	ari Di Diri
Nov-12Dec46)	6th Pioneer Battalion
LtCol Thomas R. Belzer (from	(140ct45-23Mar46)
13Dec46)	CO LtCol Samuel R. Shaw (to 15Oct-45)
6th Marine Division	Maj John G. Dibble (15-210ct45)
(11Oct45-31Mar46)	LtCol Harry A. Schmitz (220ct-
CG MajGen Lemuel C. Shepherd, Jr.	45-19Mar46)
(to 24Dec45)	(None shown after 19Mar46)
MajGen Archie F. Howard (from	
24Dec45)	6th Service Battalion
ADC BGen William T. Clement	(14Oct45-22Mar46)
CofS Col John C. McQueen (to 10Feb-	CO Col William W. Orr (to 3Dec45)
46)	LtCol Alexander N. Entringer (3-
Col Harry E. Dunkelberger (from 10Feb46)	Dec45-19Mar46)
G-1 Col Karl K. Louther (to 17Nov-	LtCol Harry A. Schmitz (from
45)	20Mar46)
LtCol Frederick Belton (from 17-	Atl Maril Dattalian
Nov45)	6th Tank Battalion
G-2 LtCol Thomas E. Williams (to	(13Oct45-26Mar46)
16Feb46)	CO LtCol Robert L. Denig, Jr.
LtCol Carl V. Larson (from 16-	111. Mar. Suran 14
Feb46)	4th Marines 14
G-3 LtCol Victor H. Krulak (to 15Oct-	(17Jan-2Sep46)
45)	CO LtCol Fred D. Beans (to 27Jan-
LtCol Wayne H. Adams (150ct-	46)
31Dec45)	2dLt Paul V. Stone (27Jan-7Feb-
LtCol George W. Killen (from 1-	46)
Jan46)	2dLt Lawrence H. Guthart, Jr.
G-4 LtCol Wayne H. Adams (to 15-	(8Feb-6Mar46)
Oct45)	Col William J. Whaling (7-25-
LtCol Samuel R. Shaw (from 15-	Mar46) Col John D. Blanchard (26Mar-
Oct45)	30Jun46)
Division Headquarters Battalion	——————————————————————————————————————
(12Oct45-31Mar46)	14 On 1 April 1946, the 3d Marine Brigade was acti-
CO LtCol Floyd A. Stephenson	vated, at which time the 4th Marines became a com- ponent unit of that command. When the 3d Brigade was
6th Engineer Battalion	deactivated with the formation of Marine Forces,
(100 +45 00W4C)	Tsingtao, on 10 June, the regiment became the 4th

deactivated with the formation of Marine Forces, Tsingtao, on 10 June, the regiment became the 4th Marines (Reinforced), the reinforcing elements representing support units formerly under the brigade.

BGen William T. Clement (1Jul-	22d Marines
24Aug46)	(11Oct45-22Mar46)
LtCol Robert L. Denig, Jr. (from	CO Col John D. Blanchard (to 26-
25Aug46)	Mar46)
ExO (None shown to 9Mar46)	Maj George B. Kantner (from
LtCol August Larson (9-14Mar-	26Mar46)
46)	ExO LtCol August Larson (to 8Mar-
LtCol John E. Weber (15Mar-	46)
22Apr46)	(None shown 9-14Mar46)
LtCol William N. McGill (from	·
22Apr46)	Maj George B. Kantner (15-25-
S-3 (None shown to 8Mar46)	Mar46)
LtCol Jack F. Warner (8-18Mar-	(None shown 26Mar46)
46)	S-3 LtCol Walter H. Stephens (to
Maj Norris E. Lineweaver (19-	1Dec45)
Mar-3Apr46)	Maj George B. Kantner (2Dec45-
LtCol Richard I. Moss (4Apr-	6Mar46)
9Jun46)	(None shown after 6Mar46)
·	1st Battalion, 22d Marines
(None shown after 10Jun46)	(11Oct45-26Mar46)
1st Battalion, 4th Marines	CO LtCol Gavin C. Humphrey
	•
(8Mar-3Sep46)	2d Battalion, 22d Marines 16
CO LtCol Joseph P. Sayers (to 22Jul-	(11Oct45-8Mar46)
46)	CO LtCol John G. Johnson
LtCol Warren P. Baker (23Jul-	
7Aug46)	3d Battalion, 22d Marines 17
LtCol Walter H. Stephens (from	(11Oct45-8Mar46)
8Aug46)	CO LtCol Clair W. Shisler (to 9Nov-
2d Battalion, 4th Marines	45)
(8Mar-3Sep46)	Maj George B. Kantner (9-13-
CO LtCol John G. Johnson (to 12Apr-	Nov45)
46)	LtCol Clair W. Shisler (14-26-
Maj Jeff P. Overstreet (13-21-	Nov45)
Apr46)	Maj George B. Kantner (26–30-
LtCol John E. Weber (21Apr-	Nov45)
5Aug46)	LtCol Walter H. Stephens (from
LtCol Edwin C. Godbold (6-15-	1Dec45)
Aug46)	anth Manines
LtCol Theodore F. Beeman (from	29th Marines
16Aug46)	(11Oct45-26Mar46)
	CO Col William A. Whaling (to 6-
3d Battalion, 4th Marines 15	Mar46)
(8Mar46-2Sep46)	(None shown after 6Mar46)
CO LtCol Walter H. Stephens (to 5-Aug46)	ExO LtCol George W. Killen (to 12- Oct45)
Col Samuel B. Griffith, II (from	Col Orin K. Pressley (12-31Oct-
5Aug46)	45)
	
15 On 3 September 1946, 3/4 (Reinforced) became the	16 Redesignated 2d Battalion, 4th Marines on 8 March 1946.

major element of the Marine forces in Tsingtao, and on

the 12th was attached to the 1st Marine Division, Marine

Forces, China, for operational control.

¹⁸ Redesignated 2d Battalion, 4th Marines on 8 March 1946.

 $^{^{\}rm 17}$ Redesignated 3d Battalion, 4th Marines on 8 March 1946.

LtCol John E. Weber (1Nov45-	1st Battalion, 15th Marines
10Mar46)	(11Oct45-23Nov45)*
(None shown after 10Mar46) S-3 LtCol George W. Killen (to 31-	CO LtCol Walter S. Osipoff
Dec45)	2d Battalion, 15th Marines
(None shown 1-9Jan46)	(11Oct45-26Mar46)
LtCol Jack F. Warner (10Jan- 7Mar46)	CO Maj Nat M. Pace
(None shown after 7Mar46)	3d Battalion, 15th Marines
1st Battalion, 29th Marines 18	(11Oct45-26Mar46)
(11Oct45-26Mar46)	CO LtCol Joe C. McHaney (to 8Jan-46)
CO LtCol LeRoy P. Hunt, Jr. (to 11- Mar46)	LtCol Walter S. Osipoff (8-14- Jan46)
Maj Wallace G. Fleissner (from 11Mar46)	Maj George F. Vaughan (from 15Jan46)
2d Battalion, 29th Marines 10	4th Battalion, 15th Marines 20
(10Oct45-8Mar46)	(11Oct45–17Mar46)
CO LtCol William G. Robb (to 8Feb-46)	CO Maj William H. Hirst (to 25Oct-
Maj Thomas J. Gross (from 8Feb- 46)	45) Maj Francis F. Parry (250ct45–
,	8Jan46) Maj John S. Hartz (9Jan-24Feb-
3d Battalion, 29th Marines	46)
(110ct45-26Mar46)	Maj Marshall R. Pilcher (25-
CO LtCol Angus M. Fraser (to 8Feb-	28Feb46)
46)	LtCol Louis A. Ennis (from 1-
(None shown 8–19Feb46) LtCol Joseph P. Sayers (from 19-	Mar46)
Feb46)	3d Marine Brigade 21
2022)	(1Apr-9Jun46)
15th Marines	Marine Henry Main the
(110ct45-26Mar46)	Marine Forces, Tsingtao
CO Col Robert B. Luckey	(10Jun-3Sep46)
ExO LtCol James H. Brower (to 13-	CG BGen William T. Clement CofS Col Harry E. Dunkelberger
Jan46) (None shown 13Jan–11Feb46)	G-1 LtCol Frederick Belton
LtCol Louis A. Ennis (from 12-	G-2 LtCol Carl V. Larsen
Feb46)	G-3 LtCol George W. Killen
S-3 Capt William W. Curtis (to 10-° Dec45)	G-4 LtCol Samuel R. Shaw
LtCol Walter S. Osipoff (10Dec- 45-7Jan46)	3d Marine Brigade Headquarters Battalion ²² (1Apr-9Jun46)
Capt William W. Curtis (8Jan-	
1Mar46)	* Disbanded 23 November 1945.
(None shown after 1Mar46)	²⁰ On 17 March, the 4th Battalion, 15th Marines, was redesignated Artillery, 3d Marine Brigade.

¹⁸ Attached to 1st Marine Division on 14 February 1946.

¹⁰ Redesignated 1st Battalion, 4th Marines on 8 March 1946.

redesignated Artillery, 3d Marine Brigade.

²¹ On 10 June 1946, the brigade was redesignated Marine Forces, Tsingtao.

²² Redesignated Headquarters Battalion, Marine Forces, Tsingtao, on 10 June 1946.

Headquarters Battalion, Marine Forces, Tsingtao	
(10Jun-3Sep46)	
CO Maj Floyd A. Stephenson	
Artillery Battalion, 3d Marine Brigade 23 (17Mar-24Aug46)	
CO LtCol Louis A. Ennis	-
Medical Battalion, 3d Marine Brigade 24	
(1Apr-10Aug46)	
CO LCdr Rich H. Pembroke (MC) (to 26Apr46)	
LCdr Douglas J. Giorgio (MC) (26Apr-7May46)	
LCdr Henry R. Ennis (MC) (from 8May46)	
• • •	
Service Battalion, 3d Marine Brigade 25 (1Apr-23Oct46)	
CO LtCol Harry N. Schmitz (to 5-Jul46)	
LtCol Kenneth P. Corson (6Jul- 24Aug46)	
LtCol Robert E. McCook (from 25Aug46)	
3d Battalion, 4th Marines (Reinforced) 26	
(3Sep46-30Sep47)	
CO Col Samuel B. Griffith, II (to 22-May47)	
LtCol Edward L. Hutchinson (22- May-5Jun47)	
Col Jaime Sabater (from 6Jun47)	
²³ On 17 March 1946, the 4th Battalion, 15th Marines, was redesignated the Artillery Battalion, 3d Marine Brigade. This unit designation was again changed on 22 May 1946, when the battalion became 3/12 (Reinforced).	
0.50 0.50 0.50 0.50 0.50 0.50 0.50 0.50	

²⁴ Redesignated 3d Medical Battalion, 3d Marine Brigade, on 22 May 1946. On 10 June 1946, designated 3d Medical Battalion, 4th Marines (Reinforced).

Fleet Marine Force,	Western Pacific 27					
(20May47-8Feb49)						

- CG BGen Omar T. Pfeiffer (to 15-Aug47) BGen Gerald C. Thomas (from 15Aug47)
- CofS Col George W. McHenry (to 27-Aug47)
- Aug47) Col William J. Scheyer (from 27-Aug47)
- G-1 LtCol Warren P. Baker (to 25-May48) Maj Drew J. Barrett, Jr. (25May-
 - 9Aug48) Maj John R. Chaisson (from 10-
- Aug48)
 G-2 Maj Carl V. Larsen (to 14Sep47)
 Capt John B. Bristow (14Sep-
 - 8Dec47) LtCol William A. Kengla (9Dec-47–26Jan49)
 - Capt John B. Bristow (from 27-Jan49)
- G-3 Maj John P. Wilbern (to 5Jun47)

 LtCol Edward L. Hutchinson (6-
 - Jun-10Sep47) LtCol Thomas J. Colley (11Sep47-22Oct48)
 - LtCol Floyd H. Moore (23Oct48-26Jan49) LtCol William A. Kengla (from
 - 27Jan49)
 LtCol John E. Weber (to 10Sep.
- G-4 LtCol John E. Weber (to 10Sep-47) LtCol Edward L. Hutchinson (11-
 - Sep47-20Jan48)
 LtCol Frederick L. Wieseman
 - (21Jan-31Mar48) LtCol Paul A. Fitzgerald (1Apr-
 - 31Jul48) Maj Stephen C. Munson, Jr. (1-
 - Aug-20Sep48) Maj Edwin B. Wheeler (from 18-Sep48)²⁸

²⁵ Redesignated 3d Service Battalion, 3d Marine Brigade on 22 May 1946. On 10 June 1946, redesignated 3d Service Battalion, 4th Marines (Reinforced).

²⁶ With the disestablishment of Marine Forces, Tsingtao, 3/4 became the major Marine unit in that city. The support units formerly under Marine Forces, Tsingtao, were generally reduced to company-sized organizations and represented the battalion's reinforcement. On 12 September 1946, the reinforced battalion came under the operational control of the 1st Marine Division, Marine Forces, China. On 1 October 1947, 3/4 was redesignated 3d Marines, Fleet Marine Force, Western Pacific.

²⁷ With the withdrawal of all Marine units from Hopeh, the center of Marine activities and FMFWesPac, the major Marine command in China, were located at Tsingtao.

²⁸ No apparent reason is indicated for this discrepancy in dates in the *Muster Rolls*, FMFWesPac, Sep48 (Diary Unit, Files Sec, PersDept, HQMC).

Headquo	arters Battalion, FMFWesPac		LtCol Frederick L. Wieseman (1-Apr-17Aug48) 31
со	(20May47-8Feb49) LtCol Marvin T. Starr (to 21Sep-47)		Col Walfried M. Fromhold (18-Aug-24Oct48)
	Maj John A. Burns (22-29Sep47) LtCol Marvin T. Starr (30Sep47-	n o	LtCol Thomas J. Colley (from 25- Oct48)
	5Jan48) LtCol Paul A. Fitzgerald (6Jan-	ExO	LtCol Thomas W. Brundage, Jr. (to 31Mar48)
	31Mar48) LtCol Thomas W. Brundage, Jr.		LtCol John A. Burns (1Apr-6Jul-48) Maj William T. Bray (7Jul-12-
	(from 1Apr48) 1st Marines 20		Aug48) Maj James G. Juett (13Aug-
	(10ct47-8Feb49)		2Sep48) (None shown 3-30Sep48)
CO	Feb48)		LtCol William T. McKennan (from 10ct48)
	Maj Edwin B. Wheeler (18Feb- 8Mar48) Col George W. McHenry (9Mar- 27Apr48)	S-3	Maj William T. Bray (to 6Jul48) Maj James G. Juett (7Jul-12Aug- 48)
	Col Miles S. Newton (from 28-Apr48)		(None shown 13Aug-2Sep48) Maj James G. Juett (3-20Sep48) Maj William T. McKennan (21-
ExO	LtCol Harold Granger (to 8Jul-48)		30Sep48) (None shown 1-31Oct48)
	Maj Edwin B. Wheeler (9-19Jul-48)		Maj Meryl F. Kurr (from 1Nov-48)
	Maj John P. Wilbern (20Jul-12- Aug48) LtCol Floyd H. Moore (13Aug-	2d Pro	ovisional Artillery Battalion, 11th Marines
	190ct48) Maj John P. Wilbern (20-290ct-	CO	(10ct47-3Feb49) Maj Elliott Wilson
	48) Maj Charles H. Brush, Jr. (30-		t Marine Aircraft Wing
	Oct48-27Jan49) Maj John P. Wilbern (from 28-	CG	(70ct45–17Apr47) MajGen Claude A. Larkin (to
C 9	Jan49)		310ct45) MajGen Louis E. Woods (310ct-
S–3	Maj Edwin B. Wheeler (to 19- Jul48) Capt Emil J. Radics (20Jul-12-		45–23Jun46) (None shown 24Jun46)
	Aug48) Maj John P. Wilbern (from 13-		BGen Lawson H. M. Sanderson (from 25Jun46)
	Aug48)	AWC	BGen Byron F. Johnson (to 17- Feb46)
	3d Marines 30		BGen Walter G. Farrell (17Feb- 14Jun46)
	(1Oct47-3Feb49)		(None shown 15-21Jun46)
CO	Col Jaime Sabater (to 31Mar48)		Col John N. Hart (22Jun-3Jul46)
Marines, Flee October 1947.	attalion, 1st Marines, was redesignated 1st t Marine Force, Western Pacific, on 1	CofS	(None shown after 3Jul46) Col Clarence J. Chappell, Jr. (to 25Jan46)
	tober 1947, 3/4 (Reinforced) redesignated leet Marine Force, Western Pacific.	31 Promoted	to Colonel 1 July 1948.

³¹ Promoted to Colonel 1 July 1948.

	Col Vernon M. Guymon (25Jan-		Col Frank E. Lamson-Scribner
	3Jul46) Col John N. Hart (4Jul46–16Apr-	ExO	(from 18Aug47) LtCol Edward B. Carney 32
	47)	S-3	LtCol Benjamin S. Hargrave, Jr.
G-1	Col Joe A. Smoak (17Apr47) LtCol Etheridge C. Best (to 13-		(to 9Feb48) LtCol George W. Herring (9Feb-
	Feb46) (None shown 14–21Feb46)		90ct48) LtCol Birney B. Truitt (100ct48-
	Col William B. Steiner (from 22-		30Jan49)
G–2	Feb46) Maj Manual Brilliant (to 1Feb-	CO, HqSqn,	(None shown after 30Jan49)
	46) Col Roger T. Carleson (1Feb-	AirFMF- WesPac	Col John N. Hart (to 12May47)
	26Mar46)	West ac	Maj James N. Cupp (12May-
	(None shown 27Mar-15Apr46) LtCol John F. Carey (from 16-		30Jun47) Maj Walter J. Carr, Jr. (1Jul47–
a a	Apr46)		28Feb48)
G–3	Col Carson A. Roberts (to 12Nov-45)		LtCol Lee C. Merrell, Jr. (1Mar- 29Jun48)
	LtCol Leonard K. Davis (12Nov- 45-25Jan46)		Maj Walter J. Carr, Jr. (30Jun- 14Nov48)
	Col Charles J. Schlapkohl (26- Jan-10Aug46)		LtCol George W. Nevils (from 15Nov48)
	(None shown 10Aug-2Sep46) Col Joe A. Smoak (3Sep46-16-	Mo	rine Aircraft Group 12
	Apr47)		(25Oct45-26Apr46)
	Maj Frank E. Hollar (acting, 17Apr47)	CO	Col Marion L. Dawson (14Jan-
G–4	LtCol Milo G. Haines (to 24Jan-46)		3Apr46) (None shown 4–5Apr46)
	Col Elliot E. Bard (25Jan46-		Col Edward L. Pugh (from 6-Apr46)
	17Mar47) LtCol Zane Thompson, Jr. (from	ExO	LtCol Robert D. Moser (to 14-
CO Ha	18Mar47)		Jan46) LtCol Joseph N. Renner (14Jan-
CO, Hq- Sqn–1	Maj Robert W. Baile (to 24-		1Apr46)
	Oct45) Maj Finley T. Clarke, Jr. (24-		LtCol Elmore W. Seeds (from 2Apr46)
	Oct45-13May46)	GruOpsO	Maj John S. Payne (to 30Nov45) (None shown 1-9Dec45)
	(None shown 14May46) Maj Kenneth D. Frazier (15May-		LtCol James B. Moore (10Dec45-
	46-24Jan47)		14Jan46) LtCol William A. Houston, Jr.
	(None shown 25Jan47) Maj James N. Cupp (26Jan-31-		(15Jan-5Apr46)
	Mar47)	CO, Hq-	(None shown after 5Apr46)
	Capt Robert M. Keim (from 1-Apr47)		Maj Philip "L" Crawford (to 13- Dec45)
Aircraft, F	leet Marine Force, Western Pacific (1May47-8Feb49)		Maj Eugene A. Trowbridge (13- Dec45-5Apr46)
CO	Col John N. Hart (to 18Aug47)	32 Promoted	to colonel 10 July 1948.

1stLt Joseph B. Harrison (from Capt Charles F. Hughes (28Mav-17Jun46) 6Apr46) Capt Harold E. Smith (from 18-CO, Jun46) SMS-12. LtCol Richard E. Figley (to 13-CO, Dec45) SMS-24. LtCol Benjamin B. Manchester, Maj Philip "L" Crawford (13-III (to 25Jan46) Dec45-31Mar46) LtCol John F. Carey (25Jan-LtCol Harlan Rogers (from 1-6Apr46) Apr46) LtCol William A. Houston, Jr. (7Apr-27May46) Marine Aircraft Group 24 Maj Charles S. Manning (28May-(18Oct45-17Apr47) 15Sep46) CO Col Edward A. Montgomery (to LtCol William A. Cloman, Jr. 29Jan46) (16Sep46-11Apr47) Col Edward L. Pugh (29Jan-Maj Joseph H. Elliott, Jr. (from 5Apr46) 12Apr47) Col Marion L. Dawson (from 6-Apr46) Marine Aircraft Group 25 ExO LtCol Martin A. Severson (to 2-(7Oct45-7Jun46) Mar46) CO Col Herbert P. Becker (to 6Jun-LtCol John D. Harshberger (2-46) Mar-2Apr46) LtCol Gregory J. Weissenberger LtCol Joseph E. Renner (3-17-(from 6Jun46) Apr46) ExO LtCol Elmore W. Seeds (to 1Apr-LtCol John D. Harshberger (18-46) Apr-19Jun46) LtCol Edwin P. Pennebaker, Jr. LtCol Edwin P. Pennebaker, Jr. (1-5Apr46)(from 20Jun46) (None shown after 5Apr46) GruOpsO ... LtCol Guy M. Morrow (to 26Jan-GruOpsO LtCol John G. Walsh, Jr. (to 25-46) Jan46) LtCol John D. Harshberger (26-(None shown 26Jan-16Feb46) Jan-10Mar46) LtCol Gregory J. Weissenberger Maj Billie K. Shaw (11Mar-(17Apr-5Jun46) 4Apr46) (None shown after 5Jun46) LtCol John D. Harshberger (5-CO, Hq-17Apr46) Sqn-25 ... Capt Lawrence N. Laugen (to (None shown 18-30Apr46) 14Feb46) Maj Philip "L" Crawford (1-Maj William P. Dukes (from 14-28Mav46) Feb46) Maj William P. Addington (29-CO, May-19Jun46) SMS-25. Maj Philip E. Sweeny (to 12Nov-LtCol John D. Harshberger (20-45) Jun-26Nov46) Capt Stanley Roszek (12Nov45-LtCol Lee C. Merrell, Jr. (27Nov-10Jan46) 46-11Apr47) Maj Jack A. Church (11Jan-(None shown after 11Apr47) 31Mar46) LtCol James R. Christensen (1-CO, Hq-Apr-30May46) Sqn-24 ... Capt John S. Court (to 8Apr46) Maj Jack A. Church (from 1-Capt William J. Suhr (8Apr-Jun46) 27May46)

	(16Oct45-26May46)	25May46)
co	Col Thomas G. Ennis (to 29Jan-	Capt Richard B. Cropley (26May- 21Aug46)
	46)	Maj James N. Cupp (22Aug-23-
	(None shown 29Jan-4Feb46)	Sep46)
	Col Frank D. Weir (from 5Feb-	Capt Richard B. Cropley (24Sep-
F. 0	46)	12Dec46)
ExU	LtCol Wallace T. Scott (to 11Dec-	·
	45)	Capt Harold F. Brown (from 13-
	(None shown 12–17Dec45)	Dec46)
	LtCol William M. Frash (18Dec-	Marine Air Warning Squadron 7 33
	45-4Apr46)	(270ct45-31Jul47)
	LtCol Charles N. Endwess (5Apr-	•
	17May46) (None shown after 17May46)	CO Maj Thomas Turner (to 30Nov-
Grufnen	LtCol James B. Moore (to 6Dec-	45)
Gruopso	45)	Capt Lawrence W. Canon (30-
	(None shown 7Dec45)	Nov45-19Jan46)
	LtCol William M. Frash (8-17-	Capt Frank M. Richard (20Jan-
	Dec45)	12Mar46)
	LtCol James R. Anderson (from	Maj Nelson B. Palmer (13Mar-
	18Dec45)	14Jun46)
CO, Hq-		Maj Albert L. Jones (from 14Jun-
Sqn-32	Capt Ernesto Giusti (to 18May-	46)
	46)	Marine Air Warning Squadron 11
	Capt LaVerne Gonnerman (from	(28Oct45-20May46)
	18May46)	
CO,		CO Capt Craig W. Parris (to 24Nov-
SMS-32.	Maj Sherman A. Smith (to 20Oct-	
	45)	Maj Daniel H. Davis (24Nov45-
	(None shown 21–22Oct45)	28Feb46) 1stLt Wesley "W" Carscaren (1-
	LtCol Wyatt B. Carneal, Jr.	Mar-4May46)
	(from 23Oct45)	- · · · · · · · · · · · · · · · · · · ·
Marin	ie Observation Squadron 3	1stLt Dwight O. Deay (from 5-
	(10Oct45-22Jun47)	May46)
CO	1stLt Daniels F. Nickols, Jr. (to	Marine Fighter Squadron 115
	18Nov45)	(14Nov45-17Jan47)
	1stLt Victor E. Reeves (18Nov45-	CO Maj Thomas W. Coles (to 9Mar-
	12Jan46)	46)
	1stLt Thomas R. Riley (13Jan-	Capt Fred J. Gilhuly (9Mar-
	11Mar46)	30Apr46)
	Capt Billie C. Marks (12Mar-	Maj John E. Reynolds (1May-
	3Nov46)	16Aug46)
	Capt Jesse V. Booker (from 4-	Maj Harry B. Hooper, Jr. (17-
	Nov46)	Aug-6Nov46)
Marin	ne Observation Squadron 6	LtCol Gordon H. Knott (from
	(11Oct45-5Jan47)	7Nov46)
CO	Capt Joe W. Fitts, Jr. (to 15Dec-	33 Redesignated Marine Ground Control Intercept
	421	Traces of the contract of the

45)

Marine Aircraft Group 32

1stLt Edward S. John (15Dec45-25May46) Capt Richard B. Cropley (26May-21Aug46) Maj James N. Cupp (22Aug-23-Sep46) Capt Richard B. Cropley (24Sep-12Dec46) Capt Harold F. Brown (from 13-

³ Redesignated Marine Ground Control Intercept Squadron 7 on 1 August 1946.

Marine T	orpedo-Bomber Squadron 134 (210ct45–26Apr46)		LtCol Lee C. Merrell, Jr. (1May-47-28Feb48)
CO	Maj Gruger L. Bright (acting, to 5Dec45)		Maj James T. McDaniel (1Mar-8Oct48)
	Maj Walter F. Cornnell (5Dec45- 28Feb46)		Maj Ernest R. Hemingway (9- Oct-1Nov48)
	Maj Daniel H. Davis (1Mar- 3Apr46)		LtCol George W. Herring (2-23Nov48)
	LtCol William M. Frash (from 4Apr46)		Maj Walter J. Carr (24-29Nov-48)
Marin	e Transport Squadron 152		Maj Allan L. Feldmeier (30Nov- 10Dec48)
CO	(10Nov45-7Jun46) LtCol William M. Frash (to 8-		LtCol George W. Herring (from 11Dec48)
	Dec45)	Mar	ine Fighter Squadron 218
	Maj Roscoe C. Cline, Jr. (8Dec45-		(14Nov45-7Apr47)
	18Jan46) LtCol Gregory J. Weissenberger	CO	Maj Richard R. Amerine (to 10-Mar46)
	(19Jan-15Feb46) LtCol Frank H. Collins (from 16-		Capt Paul H. Hackstadt (10May-7Apr46)
Marin	Feb46) e Transport Squadron 153		Maj Charles Kimak (8Apr-31-Aug46)
	(5Nov45-29Jan49)		LtCol Robert J. Johnson (from 1Sep46)
	LtCol Louis L. Frank (to 15Apr-46)	Marine	Scout-Bomber Squadron 244
	LtCol Neil R. McIntyre (15Apr-		(18Oct45-21May46)
	46-12Mar47)	CO	Maj John E. Sperzel (to 24Nov-
	LtCol Benjamin S. Hargrave, Jr. (acting, 13Mar-17Apr47)		45) Mai Taylor P. Pohorts (24Nov.
	LtCol Neil R. McIntyre (18Apr-		Maj Taylor R. Roberts (24Nov-45-14Mar46)
	30Sep47) LtCol James R. Christensen (1-		1stLt James D. Freeze (15Mar-
	Oct47-7Feb48)		4Apr46) Maj Daniel H. Davis (5-9Apr46)
	Maj Ernest C. Fusan (8Feb-		Maj Robert L. Anderson (10Apr-
	15Nov48) Maj Richard "F" Ofstad (from		16May46) Maj Daniel H. Davis (from 17-
	16Nov48)		May46)
Mari	ine Fighter Squadron 211	Detachment,	Marine Transport Squadron 252
~~	(14Nov45-4Apr49)		(18Sep45-31Jan46)
CO	Maj Angus F. Davis (to 10Mar-46)		LtCol Glenn T. Todd
	Capt Reinhardt Leu (10Mar- 7Apr46)	Detachment,	Marine Transport Squadron 253 (1Dec45-28Feb46)
	Maj Billie K. Shaw (8Apr-30Jun-	CO	LtCol Desmond E. Canavan
	46) Maj Joseph H. Elliott, Jr. (1Jul- 31Aug46)	Marine	Scout-Bomber Squadron 343 (20Oct45-20May46)
	LtCol John D. Howard (1Sep46- 30Apr47)	CO	Maj Jack Cosley (to 10Jan46) (None shown 11-12Jan46)

Maj Louis R. Babb (13Jan-17- May46) Maj Walter F. Cornnell (from 18May46) Detachment, Marine Transport Squadron 352 (10Oct45-31Jan46) CO LtCol John W. Burkhardt Detachment, Marine Bombing Squadron 413 (21-31Oct45) CO Maj Edward J. Doyle	Marine Carrier Fighter Group 1 (USS Block Island) (D—10May-16Jun45) (E—15Jun-20Jul45) CO
Marine Night Fighter Squadron 533 (70ct45-7Jan47) CO	Marine Carrier Fighter Group 4 (USS Cape Gloucester) (F-10Jul-7Aug45)
46) Maj Jack C. Scott (27May-4Sep- 46) LtCol Alfred N. Gordon (5Sep- 19Dec46)	CO LtCol Donald K. Yost Marine Fighter Squadron 112 (USS Bennington) (B—15Feb-4Mar45) (C—17Mar-11Jun45)
Maj John N. Burnett (acting, 20- Dec46-22Jan47) LtCol Alfred N. Gordon (from 23Jan47)	CO Maj Herman Hansen, Jr. Marine Fighter Squadron 123 (USS Bennington) (B—15Feb-4Mar45)
Marine Night Fighter Squadron 541 (60ct45-12Apr46) CO	(C17Mar-11Jun45) CO
Detachment, Marine Bombing Squadron 611 (21-29Oct45) CO LtCol Winston H. Miller	$Marine\ Fighter\ Squadron\ 124 \ (USS\ Essex) \ (A-3-22Jan45) \ (B-15Feb-4Mar45) \ (C-17-24Mar45)$
Landing Force Air Support Control Unit 3 (12Oct45-6Mar46) CO LtCol John T. L. D. Gabbert D. MARINE CARRIER-BASED	CO Maj William A. Millington Marine Carrier Torpedo-Bomber Squadron 132 (USS Cape Gloucester) (F—10Jul-7Aug45)
AIR UNITS 34	CO Capt Henry W. Hise

D. MARINE CARRIER-BASED AIR UNITS 34

³⁴ Under each unit listed there will appear a letter designation for each operation in which the unit participated, and dates of involvement. Following are the campaigns and dates of entitlement:

A. Third Fleet supporting operations: Luzon attacks, 6-7Jan45; Formosa attacks, 3-4, 9, 15, and 21Jan45; China coast attacks, 12, 16Jan45; and Nansei Shoto attacks, 22Jan45.

B. Assault and occupation of Iwo Jima; Fifth Fleet raids against Japan, 15Feb-16Mar45.

C. Third and Fifth Fleet raids in support of Okinawa operation, 17Mar-11Jun45. D. Assault and occupation of Okinawa, 24Mar-

³⁰Jun45.

E. Balikpapan operations, 15Jun-20Jul45.

F. Third Fleet operations against Japan, 10Jul-15Aug45.

(USS Gilbert Islands) (D—21May-16Jun45) (E—26Jun-6Jul45) (F—31Jul-15Aug45) CO Capt John E. Worlund	Marine Carrier Torpedo-Bomber Squadron 233 (USS Block İsland) (D—3May-16Jun45) (E—26Jun-6Jul45) CO
Marine Fighter Squadron 213 (USS Essex) (A-3-22Jan45)	$egin{array}{ll} \textit{Marine Carrier Fighter Squadron 351} \ & (USS ext{ Cape Gloucester}) \end{array}$
(B-15Feb-4Mar45)	(F-10Jul-7Aug45)
(C17-24Mar45)	CO Maj Armond H. Delalio (to 5Jun-
CO Maj Donald P. Frame (to 29Jan- 45) Maj Louis R. Smunk (29Jan- 4Feb45)	45) Maj Charles E. McLean, Jr. (from 5Jun45)
Maj David E. Marshall (from 5- Feb45)	$egin{array}{ll} extit{Marine} & extit{Fighter Squadron 451} \ (USS extit{ Bunker Hill}) \end{array}$
·	(B-15Feb-4Mar45)
Marine Fighter Squadron 214 (USS Franklin)	(C-17Mar-13May45)
(C—17–22Mar45)	CO Maj Henry A. Ellis, Jr.
CO Maj Stanley R. Bailey	Marine Fighter Squadron 452 (USS Franklin)
Marine Fighter Squadron 216 (USS Wasp)	(C—17-19Mar45)
(B—15Feb-4Mar45) (C—17-22Mar45)	CO Maj Charles P. Weiland
CO Maj George E. Dooley	Marine Carrier Night Fighter Squadron 511 (USS Block Island)
Marine Fighter Squadron 217 (USS Wasp)	(D-3May-16Jun45) (E-26Jun-6Jul45)
(B—15Feb-4Mar45) (C—17-22Mar45)	CO Maj Robert C. Maze (to 27May- 45)
CO Maj Jack R. Amende, Jr. (to 16-Feb45)	Capt James L. Secrest (from 27- May45)
Maj George S. Buck (from 16- Feb45)	Marine Carrier Fighter Squadron 512
Marine Fighter Squadron 221	(USS Gilbert Island)
(USS Bunker Hill)	(D—21May-16Jun45)
(B—15Feb-4Mar45)	(E—26Jun–6Jul45) (F—31Jul–15Aug45)
(C—17Mar-13May45)	CO Maj Blaine H. Baesler
CO Maj Edwin S. Roberts, Jr.	OU maj Diame II. Daesiel

Marine Casualties¹

Okinawa		KIA		DOW		WIA		MIAPD		TOTAL	
(1Apr-22Jun45)	Offi- cer	En- sted	Offi- cer	En- listed	Offi- cer	En- listed	Offi- cer	En- listed	Offi- cer	En- listed	
ReconBn, FMFPac	0	3	0	0	3	10	0	0	2	13	
IIIAC Troops	0	18	1	4	14	148	0	0	15	170	
IIIAC Artillery	1	10	1	11	11	458	1	1	14	480	
1st Marine Division	56	1,036	13	149	311	6,094	0	6	380	7,285	
RCT-8	1	36	0	11	11	317	0	0	12	364	
6th Marine Division	27	1,337	18	274	388	7,041	1	10	434	8,662	
2d Marine Aircraft Wing	24	21	0	9	51	162	28	3	103	195	
Replacement Drafts ²	1	157	1	28	9	735	0	1	11	921	
Miscellaneous Air ³	4	0	1	0	9	11	4	0	18	11	
Miscellaneous Ground ⁴	0	16	0	8	0	117	0	0	0	141	
Total Casualties	114	2,634	35	494	806	15,093	34	21	989	18,242	
Marine Ships Detachments	1	47	0	1	8	97	0	10	9	155	
Marine Carrier Air Detachments	10	40	0	0	7	6	2	0	19	46	
Grand Total Marine Casualties	125	2,721	35	495	821	15,196	36	31	1,017	18,443	
Naval Medical Personnel ⁵ Organic to Marine Units	1	108	0	9	12	430	0	0	13	547	
Grand Total	126	2,829	35	504	833	15,626	36	31	1,030	18,990	

¹ These final Marine casualty figures were compiled from records furnished by Statistics Unit, Personnel Accounting Section, Records Branch, Personnel Department, HQMC. They are audited to include 26 August 1952. The key to the abbreviations used at the head of columns in the table follows: KIA, Killed in Action; DOW, Died of Wounds; WIA, Wounded in Action; MIAPD, Missing in Action, Presumed dead. Because of the casualty reporting method used during World War II, a substantial number of DOW figures are also included in the WIA column.

² Most members of replacement drafts who became casualties did so as member of regular combat units. In many instances, these men were hit before official notice of their transfer reached Headquarters Marine Corps, and therefore, they are carried on the casualty rolls as members of the various drafts.

³ Included in the miscellaneous categories are those men whose personnel records still showed them as members of units not part of Tenth Army when the report of their becoming a casualty reached Headquarters Marine Corps.

⁴ This category includes the casualties suffered by the 2d Marine Division while it was in the Okinawa area.

⁵ Compiled from NavMed P-5021, The History of the Medical Department of the Navy in World War II, 2 vols (Washington: Government Printing Office, 1953), II, pp. 1-84.

Unit Commendations

THE SECRETARY OF THE NAVY, Washington.

The President of the United States takes pleasure in presenting the PRESIDENTIAL UNIT CITATION to the

FIRST MARINE DIVISION, REINFORCED,

consisting of

The FIRST Marine Division; Fourth Marine War Dog Platoon; Fourth Provisional Rocket Detachment; Fourth Joint Assault Signal Company; Third Amphibian Truck Company; Third Provisional Armored Amphibian Battalion; First Amphibian Tractor Battalion; Eighth Amphibian Tractor Battalion; Detachment, First Platoon, First Bomb Disposal Company; Second Platoon, First Bomb Disposal Company (less First Section); Battery "B", 88th Independent Chemical Mortar Battalion, U. S. Army; Company "B" (less First Platoon), 713th Armored Flame Thrower Battalion, U. S. Army.

for service as set forth in the following

CITATION:

"For extraordinary heroism in action against enemy Japanese forces during the invasion and capture of Okinawa Shima, Ryukyu Islands, from April 1 to June 21, 1945. Securing its assigned area in the north of Okinawa by a series of lightning advances against stiffening resistance, the FIRST Marine Division, Reinforced, turned southward to drive steadily forward through a formidable system of natural and manmade defenses protecting the main enemy bastion at Shuri Castle. Laying bitter siege to the enemy until the defending garrison was reduced and the elaborate fortifications at Shuri destroyed, these intrepid Marines continued to wage fierce battle as they advanced relentlessly, cutting off the Japanese on Oroku Peninsula and smashing through a series of heavily fortified, mutually supporting ridges extending to the southernmost tip of the island to split the remaining hostile force into two pockets where they annihilated the trapped and savagely resisting enemy. By their valor and tenacity, the officers and men of the FIRST Marine Division, Reinforced, contributed materially to the conquest of Okinawa, and their gallantry in overcoming a fanatic enemy in the face of extraordinary danger and difficulty adds new luster to Marine Corps History and to the traditions of the United States Naval Service."

For the President.

JOHN L. SULLIVAN,

Secretary of the Navy.

THE SECRETARY OF THE NAVY, Washington.

The President of the United States takes pleasure in presenting the PRESIDENTIAL UNIT CITATION to the

SIXTH MARINE DIVISION, REINFORCED

consisting of

The Sixth Marine Division; First Marine War Dog Platoon; Fifth Provisional Rocket Detachment; Third Platoon, First Bomb Disposal Company; Marine Observation Squadron Six; Sixth Joint Assault Signal Company; First Armored Amphibian Battalion; Fourth Amphibian Tractor Battalion; Ninth Amphibian Tractor Battalion; First Section, Second Platoon, First Bomb Disposal Company; 708th Amphibian Tank Battalion, U. S. Army; Third Armored Amphibian Battalion (less 4 platoons); 91st Chemical Mortar Company (Separate), U. S. Army; First Platoon, Company B, 713th Armored Flame-Thrower Battalion, U. S. Army,

for service as set forth in the following

CITATION:

"For extraordinary heroism in action against enemy Japanese forces during the assault and capture of Okinawa, April 1 to June 21, 1945. Seizing Yontan Airfield in its initial operation, the SIXTH Marine Division, Reinforced, smashed through organized resistance to capture Ishikawa Isthmus, the town of Nago and heavily fortified Motobu Peninsula in 13 days. Later committed to the southern front, units of the Division withstood overwhelming artillery and mortar barrages, repulsed furious counterattacks and staunchly pushed over the rocky terrain to reduce almost impregnable defenses and capture Sugar Loaf Hill. Turning southeast, they took the capital city of Naha and executed surprise shore-to-shore landings on Oroku Peninsula, securing the area with its prized Naha Airfield and Harbor after nine days of fierce fighting. Reentering the lines in the south, SIXTH Division Marines sought out enemy forces entrenched in a series of rocky ridges extending to the southern tip of the island, advancing relentlessly and rendering decisive support until the last remnants of enemy opposition were exterminated and the island secured. By their valor and tenacity, the officers and men of the SIXTH Marine Division, Reinforced contributed materially to the conquest of Okinawa, and their gallantry in overcoming a fanatic enemy in the face of extraordinary danger and difficulty adds new luster to Marine Corps history, and to the traditions of the United States Naval Service."

For the President.

JAMES FORRESTAL, Secretary of the Navy. UNIT CITATIONS 887

THE SECRETARY OF THE NAVY, Washington.

The President of the United States takes pleasure in presenting the PRESIDENTIAL UNIT CITATION to the

SECOND MARINE AIRCRAFT WING

for service as set forth in the following

CITATION:

"For extraordinary heroism in action against enemy Japanese forces during the Okinawa Campaign, from April 4 to July 14, 1945. Bearing the entire burden of landbased aircraft support during the early part of the Okinawa Campaign, the Second Marine Aircraft Wing established facilities and operated its aircraft under the most hazardous field conditions with a minimum of equipment and personnel. Undeterred by either the constant rain during April and May or by heavy enemy artillery shelling and repeated day and night aerial bombing of the air strips, the unit succeeded in carrying out highly effective aerial operations against the enemy from Kyushu to the southernmost islands of the Ryukyu Group, flying picket-ship and anti-submarine patrols, fighter sweeps, day and night fighter and bomber strikes, reconnaissance and search missions, escort missions, and minesweeper and photographic plane cover, in addition to paradrop missions to move essential supplies to our forces. Blasting night and day at the enemy's dug-in infantry and artillery positions and executing some of the most successful night fighter operations of the Pacific War, the unit furnished close air support for our ground forces, shooting down 495 Japanese planes during this period. A gallant, fighting unit, complemented by skilled officers and men, the Second Marine Aircraft Wing played a major role in achieving the air superiority essential to our success in the Okinawa operation."

For the President.

THE SECRETARY OF THE NAVY, Washington.

The President of the United States takes pleasure in presenting the PRESIDENTIAL UNIT CITATION to the

MARINE OBSERVATION SQUADRON THREE

for service as set forth in the following

CITATION:

"For extraordinary heroism in action against enemy Japanese forces during the invasion of Okinawa, April 2 to June 21,1945. The first aviation squadron to land on and operate from Yontan Airfield, Marine Observation Squadron THREE assisted in preparing a landing strip on the field while under enemy fire and, during the first nine days of the operation, provided that field with the only available fire, crash and ambulance service. Despite inclement weather, intense enemy antiaircraft fire and constant bombing of its operational field, this squadron rendered invaluable service for more than two months, conducting extremely low-altitude searches, spotting and photographic missions over organized enemy positions to furnish thorough observation for all the Marine artillery units on Okinawa, serving as many as fourteen battalions during some periods. Though reduced in number by enemy action and operational losses, Marine Observation Squadron THREE effectively pursued its mission throughout a hazardous campaign and, by the indomitable courage and excellent teamwork of its officers and men, contributed immeasurably to the destruction of the Japanese on Okinawa."

For the President.

THE SECRETARY OF THE NAVY, Washington.

The Secretary of the Navy takes pleasure in commending the

AMPHIBIOUS RECONNAISSANCE BATTALION FLEET MARINE FORCE, PACIFIC

for service as follows:

"For outstanding heroism in action against enemy Japanese forces in the Gilbert Islands, from November 19 to 26, 1943; the Marshall Islands, from January 30 to February 23, 1944; Mariana Islands, from June 15 to August 4, 1944; and Ryukyu Islands, from March 26 to July 24, 1945. The only unit of its kind in the Fleet Marine Force, Pacific, the Amphibious Reconnaissance Battalion rendered unique service in executing secret reconnaissance missions on enemy-held islands. Frequently landing at night from submarines and other vessels prior to the assault, the small unit entered areas where friendly aircraft, Naval gunfire and other forms of support were unavailable and, under cover of darkness, moved about in hostile territory virtually in the presence of enemy troops. Despite hazards incident to passage through dark and unfamiliar hostile waters, often through heavy surf onto rocky shores, the Battalion persevered in its mission to reconnoiter enemy islands and obtain information vital to our assault forces and, on several occasions, succeeded in overcoming all enemy resistance without the aid of regular troops. Carrying out its difficult tasks with courage and determination, the Amphibious Reconnaissance Battalion contributed materially to the success of our offensive operations throughout four major campaigns and achieved a gallant record of service which reflects the highest credit upon its officers and men and the United States Naval Service."

All personnel attached to and serving with the Amphibious Reconnaissance Battalion during one or more of the above-mentioned periods are authorized to wear the NAVY UNIT COM-MENDATION Ribbon.

THE SECRETARY OF THE NAVY, Washington.

The Secretary of the Navy takes pleasure in commending the

FIRST SEPARATE ENGINEER BATTALION

for service as follows:

"For exceptionally meritorious service in support of military operations on Guadalcanal, December 10, 1942, to February 27, 1943; Tinian from August 20, 1944, to March 24, 1945; and Okinawa from April 14 to September 2, 1945. Faced with numerous and difficult problems in engineering throughout two major campaigns, the First Separate Engineer Battalion initiated new techniques and procedures in construction, repair and maintenance, executing its missions under adverse conditions of weather and terrain and in spite of Japanese shellings, artillery fire, bombing raids, sickness and tropical storms. Technically skilled, aggressive and unmindful of great personal danger, the officers and men of this gallant Battalion constructed, developed and maintained vital routes of communication, airfields and camp facilities; they served as combat engineer units in performing demolitions, mine detection and disposal and bomb disposal tasks in support of various units of the Fleet Marine Force; and they built bridges and repaired air-bombed air strips toward the uninterrupted operations of Allied ground and aerial forces. Undeterred by both mechanical and natural limitations, the First Separate Engineer Battalion completed with dispatch and effectiveness assigned and unanticipated duties which contributed immeasurably to the ultimate defeat of Japan and upheld the highest traditions of the United States Naval Service."

All personnel attached to the First Separate Engineer Battalion during any of the above mentioned periods are hereby authorized to wear the NAVY UNIT COMMENDATION Ribbon.

UNIT CITATIONS 891

THE SECRETARY OF THE NAVY, Washington.

The Secretary of the Navy takes pleasure in commending the

III AMPHIBIOUS CORPS SIGNAL BATTALION

for service as set forth in the following

CITATION:

"For extremely meritorious service in support of military operations, while attached to the I Marine Amphibious Corps during the amphibious assault on Bougainville, and attached to the III Amphibious Corps during operations at Guam, Palau and Okinawa, during the period from November 1, 1943 to June 21, 1945. The first American Signal Battalion to engage in amphibious landings in the Pacific Ocean Areas, the III Amphibious Corps Signal Battalion pioneered and developed techniques and procedures without benefit of established precedent, operating with limited and inadequate equipment, particularly in the earlier phase of these offensive actions, and providing its own security while participating in jungle fighting, atoll invasions and occupation of large island masses. Becoming rapidly experienced in guerrilla warfare and the handling of swiftly changing situations, this valiant group of men successfully surmounted the most difficult conditions of terrain and weather as well as unfamiliar technical problems and, working tirelessly without consideration for safety, comfort or convenience, provided the Corps with uninterrupted ship-shore and bivouac communication service continuously throughout this period. This splendid record of achievement, made possible only by the combined efforts, loyalty and courageous devotion to duty of each individual, was a decisive factor in the success of the hazardous Bougainville, Guam, Palau and Okinawa Campaigns and reflects the highest credit upon the III Amphibious Corps Signal Battalion and the United States Naval Service."

All personnel attached to the III Amphibious Corps Signal Battalion who actually participated in one or more of the Bougainville, Guam, Palau and Okinawa operations are hereby authorized to wear the NAVY UNIT COMMENDATION Ribbon.



Index

Abe, VAdm Koso, 745

Air activities-Continued

Acorn, 456, 456n. See also Navy Units. American—Continued 176, 188, 193, 202, 213, 216-217, 231, Adams, LtCol John P., 775 245, 259–260, 265, 275, 284–286, 311, Adjutant & Inspector's Dept, HQMC, 678 344-345, 352, 369, 371, 430, 433, 461, 500, Admiralties, 4 503, 635, 767, 772-775, 779 Advanced Naval Bases, 4, 94, 103, 406, 467, carrier strikes, 12, 60, 78-79, 96, 98, 106, 550, 650, 653-654, 687-689. See also Bases. Aerial photography. See Air activities. 259, 393, 426, 673 close support, 13, 57, 60-61, 90-91, 111, Aerial photography interpreters, 61, 687 136, 138n, 180–182, 193, 202, 230, 305, Agana, 734 348, 375n, 376-377, 380, 383, 390, 410-Agat, 734 Agina, 128 411, 417, 421, 424-425, 427, 561, 586, 613, 669-672, 717 Aguijan, 462 combat air patrols, 69, 99, 138, 177, 181, Aguni Shima, 34, 347–348, 381 186, 224-226, 370, 372, 374, 383, 415, Aid stations. See Medical activities. 577, 601, 623 Aihara, RAdm Aritaka, 455 losses, 208n, 369 Ainoura, 500, 500n reconnaissance, 77, 337, 377, 564, 566, 577, Air activities 595, 613, 783 American search and rescue, 103 Air attacks, 11, 18, 32, 40, 57, 61n, 63, 67, strafing, 97, 111, 154-155, 167, 417, 586, 60, 104, 134-135, 152, 164, 186, 190, 192-635 193, 209, 211, 220, 343, 352, 371, 495, 529 Japanese air control, 177, 182, 184, 226, 657 air attacks, 81, 97, 99-100, 102, 109, 116, air defense, 26, 69, 177, 183-184, 242, 274, 177-179, 183-184, 186, 209, 224, 241n, 373, 381, 410, 465 274-275, 690 air drop, 25, 130, 234, 271, 293, 295, 297, airborne raids, 227-229 304, 328-329, 329n, 330-331, 331n, 340, air personnel, 98, 100, 107, 178, 186, 224, 342, 361n, 374, 383, 707, 783, 785 air evacuation. See Medical Activities. air liaison parties, 182, 259, 344, 374-375, air photography, 225 382-383, 386, 670-671 air support, 675 air observers, 90, 102, 132, 162, 186n, 377 air tactics, 177, 223-224 air personnel, 16, 22, 69, 75, 95, 102, 177n, bombing, 177, 179 180, 185-186, 208, 208n, 209, 223-224, combat air patrols, 21 226-227, 227n, 228-230, 278, 331, 370losses, 15-16, 100, 178, 180, 180n, 184-186, 371, 373-374, 377, 409-412, 418, 424-426, 186n, 209, 227, 229, 242, 251, 274 461, 470, 528, 552n, 561, 566, 576-578,reconnaissance, 177, 189 582, 591n, 621, 623, 636, 670-671, 704,suicide attacks, 22, 53, 81, 100, 166, 177-712, 715-716, 731, 745-746, 783 180, 185, 190, 208, 223, 227-228, 236, air photography, 61, 78-80, 102, 185, 252n, 264, 421. See also Kamikazes; Kikusui. 377, 460, 577, 685 Aircraft air raid warning services, 177, 182-183 American, 21, 32, 41, 60, 75, 97, 103n, 104, air tactics, 26, 85, 226, 230, 425 177, 179, 182, 185-186, 192, 193, 211, 271, artillery spotters, 376-377 277, 307, 364n, 375, 379, 382-383, 411, bombing, 5, 8, 13, 15, 17, 20, 39, 55, 63, 67, 414, 483, 532–534, 561, 566–567, 595, 643, 670, 715–717, 741, 748, 774, 776–778, 783 97-98, 103, 111, 138, 144-145, 148, 155,

Aircraft—Continued	Aircraft—Continued
American—Continued	American—Continued
types	types—Continued
B-24s (Liberators), 373, 453n	transports, 25, 123, 180n, 225, 243, 437,
B-25s (Mitchells), 373	485, 566, 576, 595, 599, 602, 604, 623,
B-29s (Superfortresses), 13, 78, 98,	629, 638, 643, 713, 729
373 <i>n</i> , 379, 401, 430, 433, 436, 503, 779–	German
780, 783, 785	Messerschmitt ME-109, 227n
bombers, 8, 25, 98, 167, 373, 438, 577,	Japanese
779	aircraft, 21-22, 57-58, 69, 76, 100, 109,
carrier aircraft, 16, 61, 78, 98-99, 102,	166, 177, 179, 224–225, 293, 307–308,
104, 109, 111, 111 <i>n</i> , 115, 129, 179, 181,	370–371, 503, 665, 731, 741
193, 243, 329, 329n, 374-375, 383, 407,	types
409-410, 431, 436, 484, 538, 561, 566,	Bettys (light bombers), 415
645, 776, 779–780	bombers, 21, 100, 179–180, 208, 227–228,
C-46s (Commandos), 786	534
dive bombers, 716	carrier planes, 16
F4Us (Corsairs), 95, 154, 177n, 186, 225,	fighters, 21, 179-180, 502
371, 373, 413, 415, 417–418, 424–428, 431, 495, 566, 588, 608, 613, 621, 624,	Franks (fighters), 227, 371, 371n
716	Jacks (fighters), 227 reconnaissance planes, 21, 179, 208, 225
F6Fs (Hellcats), 91, 128, 225-226, 413,	
415, 417, 424–426	seaplanes, 773
FM-2s (Wildcats), 428, 716	suicide planes, 94, 104, 175, 419. See
fighter bombers, 26	also Kamikazes; Kikusui.
fighters, 8, 13, 25–26, 129, 152, 154, 166–	Tonys (fighters), 227n
167, 370, 431, 438, 566, 585, 613, 627,	training planes, 21
716	Zekes (fighters) ("Zeros"), 227, 371,
gliders, 713	371n
night fighters, 25, 181, 208, 225, 374, 588	Airfields
observation planes, 25, 117, 120, 219,	American, 4, 11–12, 25–26, 32, 55, 60–61, 69,
277-278, 335, 337, 601, 668, 729	73, 75, 78, 90, 98, 120, 181, 208, 224, 228-
OYs (Sentinels) ("grasshoppers"), 128,	229, 251, 299–300, 302, 309, 311, 314,
376, 564, 578, 585, 610, 613, 622, 628	370, 372, 376, 378–379, 408, 460, 487–
patrol bombers, 97, 103	488, 538-539, 541, 545-546, 550, 552,
P-38s (Lightnings), 773	556, 566, 566n, 584, 599, 618, 624, 630,
P-47s (Thunderbolts), 226-227, 371-372	709, 729
PBJs (Mitchells), 373n	development, 72, 74–74, 123, 166, 226,
PBY-5As (Catalinas), 84n	242n, 335, 379, 694
photo-reconnaissance planes, 29, 417, 577–578	Japanese, 21, 32, 46, 66-67, 98, 100, 102-103, 183, 226, 372, 406, 417, 455, 716, 772
reconnaissance planes, 564, 618	Aitape, 4
R5Cs (Commandos), 629	Aka Shima, 452
R5Ds (Skymasters), 636, 642	Akron, Ohio, 712
scout bombers, 25, 564, 576-577	Alabama, $479n$
seaplanes, 107, 185n, 484, 555-556, 636	Alamogordo, N. Mex., 432
TBFs (Avengers), 715	Alaska, 763
TBMs (Avengers), 91, 226, 293, 304,	Albertville, 747n
329n, 374, 383, 424, 428n, 431, 781	Allied forces, 3, 5, 15–17, 19–21, 31–32, 57, 63,
torpedo bombers, 25-26, 61, 226, 417, 423, 564, 576, 588	436–437, 439, 462, 497, 528, 557, 582, 675, 707, 740, 749, 779, 781

1	
Allied POW Rescue Group, 484. See also	Ammunition—Continued
Prisoners of War.	Japanese—Continued
Alward, Maj Everett V., 416	Types—Continued
Amami O-Shima, 11, 34, 39, 39n, 43, 97, 179,	mortar, 211, 262, 511
370, 427	parachute flares, 508n
Amamiya, LtGen Tatsumi, 43, 212, 268, 289,	320mm mortar, 45, 308
363	white phosphorous shells, 252, 254
Amend, Maj Jack R., Jr., 416	Amoy, 11, 402
American Civilian Internment Center (Shang-	Amphibious assault operations, 4-5, 11, 12n
hai), 754. See also Prisoner of War Camps.	40, 60, 66–67, 76, 86 <i>n</i> , 109, 166, 177, 196
American Embassy Guards, 543, 583, 732	205, 242, 299, 303, 324, 348, 376, 394, 403
Peiping, 731	410-411, 413, 429, 447, 460, 467, 481, 485
American flag, 295, 545, 552, 780-781	534–535, 615, 653, 655–658, 661–662, 664
Amethyst, 644, 645	667, 669–670, 674–676, 679, 684, 691, 694
Amike, 303	701, 710–711, 725, 728, 778
Ammunition	Amphibious doctrine, tactics, 382, 429, 654
American, 65, 103, 144, 149n, 151, 173, 180n,	658, 663, 669, 677, 680, 687
196, 225, 234, 237, 240, 262, 275, 304,	Amphibious exercises, 468, 630, 635. See also
331, 339, 342, 344, 479, 579, 625, 627,	Fleet Landing Exercises.
667, 668n, 697. See also Supplies and	Amphibious forces, 637, 659-660, 668, 670. See
Equipment.	also Navy Units.
Types	Amsterdam, 479n
armor piercing, 316n	Anchorages
artillery, 192, 192n, 211, 217, 241, 338,	American, 4, 7–8, 22, 94, 103, 184, 208, 455
459	539, 542, 552–553, 561
bombs, 148, 152, 154, 192, 211, 249, 277,	Japanese, 31
352, 373–374, 382, 419, 426–427, 459,	Andaman Islands, 178n
503	Angaur, 4, 240n, 450
81mm mortar, 180n	Annam, Annamites, 522, 767
.50 caliber, 192, 374, 417	Anning, 610, 612–614, 648
5-inch shells, 385	Ansel, Lt Walter C., 654
flares, 209, 254, 299, 341, 338, 590	Anshan, 588-589
14-inch, 305	Antiaircraft Artillery. See also Army Units
high explosive shells, 305, 316n, 589	Marine Units; Weapons.
machine gun, 211	American, 75, 106, 109, 166, 177, 179, 181-
mortar, 326, 625	184, 185n, 208, 228-229, 274, 279, 369- 370, 380n, 384, 453, 464, 688-690, 692
155mm, 240	692n, 695, 707
105mm, 189n, 262	Japanese, 41, 45, 47, 115, 194, 350, 484
rockets, 211, 373n, 374, 385, 417, 714	Antonelli, LtCol John W. A., 503
75mm, 189n, 218n, 260, 262, 305	Anwhei Province, 759
smoke, 374	Aola Bay, 710
star shells, 190, 254	Aoyangai, LtCol Tokio, 108, 121
.30 caliber, 260	Aragachi, 344, 357, 363, 368
tracers, 209	Aragusuku, 298
20mm, 142, 374	Arakabesan, 453
Japanese, 154, 289, 455, 709	•
Types	Ara Saki, 351, 361–362
artillery, 222	Arawe, 722
bombs, 208, 419, 737	Ariake Wan, 408
8-inch, 320	Arita, 501

47mm, 353

Arlington, Virginia, 678

896

Armor. See also Army units; Marine Units; Army Units--Continued Sixth Army, 399, 404, 408-409, 476, 490, Weapons. 492-493, 496, 509, 512, 786 American, 84n, 126, 142, 194, 201, 201n, 203, 206, 219, 222, 231, 247, 249-250, 260, 262, Seventh Army, 747 264, 266-267, 273, 284, 306, 310-312, Eighth Army, 408, 438, 476, 481, 484n, 488-315-316, 335, 339, 344, 346, 351, 363, 489, 492, 512, 517, 781, 786 386-387, 390, 467, 563, 576, 598, 629, Tenth Army, 350, 353, 354n, 356-357, 363, 684, 691-694, 703, 720, 722, 726 365, 365n, 368-369, 372, 374-375, 378-Japanese, 20, 44, 80, 206 385, 385n, 386, 388-350, 392, 397, 408,Army Air Forces, 13, 60-61, 75, 401, 414 410, 452, 476, 476n, 691, 705 Units Island Command, 58, 71, 75-77, 84, 92-93, Far East Air Forces, 373, 407-409, 430, 122, 160, 191, 241-242, 348, 365, 378-381 438, 496, 535, 783 Tactical Air Force, 25, 61, 69, 74-75, 92-Fifth Air Force, 407, 430, 438, 488, 490, 93, 95-96, 136, 152, 176-177, 181, 183, 509 185-186, 192, 228-230, 243, 278n, 329n, Seventh Air Force, 407, 430-431 371-372, 372n, 373-374, 430, 671 Eighth Air Force, 430 Air Defense Command, 61, 61n, 69, 98, Thirteenth Air Force, 407, 430 176-177, 182, 184-185, 226, 229, 243, 372, Fourteenth Air Force, 529 372n, 431Twentieth Air Force, 401n, 430, 783 Air Defense Control Center (ADCC), 176, Air Transport Command, 595 182-184, 223, 381 Fighter Command, 373n Bomber Command, 61 XX Bomber Command, 430 I Corps, 404, 408, 492, 512, 514, 517 XXI Bomber Command, 430 IX Corps, 399, 404, 408 314th Bombardment Wing, 783 X Corps, 11n, 492 301st Fighter Wing, 372n XI Corps, 404, 408, 488 413th Fighter Wing, 372n XXIV Corps, 60, 66, 68, 72, 80-81, 83-84, 507th Fighter Wing, 372n 84n, 85, 91-93, 96, 112, 117, 125, 128, 131, 11th Bombardment Group, 372n 136n, 138, 158, 160, 164n, 166, 169, 176, 41st Bombardment Group, 372, 372n 181, 183, 188-198, 202, 204, 206-207, 209, 319th Bombardment Group, 372n 211, 213n, 214, 216-217, 233, 236, 240-241, 494th Bombardment Group, 372n 266, 268-269, 274, 281, 293, 297-298, 300, 318th Fighter Group, 229-230, 372n 303-304, 344, 351, 351n, 352, 354, 356, 362, 13th Troop Carrier Group, 599 364, 374-375, 387, 389, 476n, 534 19th Fighter Squadron, 230n Artillery, 68, 103, 106, 189, 195, 216, 216n 73d Fighter Squadron, 230n Americal Division, 408 333d Fighter Squadron, 230n 1st Cavalry Division, 408, 488, 778 28th Photo Reconnaissance Squadron, 185 1st Infantry Division 656, 681 Army of the United States. See also U. S. 7th Infantry Division, 60, 68, 92, 112, 112n, Army, 772 117, 120, 125, 128, 131, 188–190, 194, 196, Army Units 199, 199n, 206–207, 210–211, 213, 270–272, 274, 276, 280-281, 287, 290, 292-293, 293n,Army Advisory Group, Nanking, 638 297-298, 300, 303, 351-352, 356-357, 362, Army Counterintelligence Corps, 122 368 Army Military Intelligence Training Center, 9th Infantry Division, 656 687 11th Airborne Division, 404, 408, 438, 475, Army Service Command OLYMPIC, 404 481, 483-485, 487 Leyte Base Command, 85, 85n 24th Infantry Division, 514, 517 10th Military District, 771 First Army, 409 25th Infantry Division, 408

Army Units-Continued	Army Units-Continued
27th Infantry Division, 49, 62, 65, 86, 90,	Infantry Regiments—Continued
164, 164 <i>n</i> , 189, 192–199, 199 <i>n</i> , 216, 380,	126th, 505-506
412n	127th, 505, 505n, 506
32d Infantry Division, 493, 493n, 496, 500,	128th, 505–506
502-503, 505, 506n, 508n, 511, 512	158th, 404, 407
33d Infantry Division, 408	164th, 686, 696
36th Infantry Division, 747	165th, 348
40th Infantry Division, 404, 407	184th, 211, 270, 272, 278, 280–281, 303, 357
41st Infantry Division, 408	305th, 167, 169, 233, 263, 267, 269, 293n,
43d Infantry Division, 408	303, 364
· · · · · · · · · · · · · · · · · · ·	
77th Infantry Division, 62, 65, 67, 91, 96, 98,	306th, 212, 269, 282, 295
103-104, 106, 142 <i>n</i> , 166-167, 169, 196-199,	307th, 91, 202, 204, 216, 267–269, 368
206, 209, 212–213, 233, 244, 256, 263, 265–	381st, 398, 357
269, 272, 274, 281–283, 286, 293, 293 <i>n</i> ,	382d, 267–269
297–298, 368, 408	383d, 131, 233, 266, 269, 298, 326, 328, 331
81st Infantry Division, 65, 408	708th Amphibious Tank Battalion, 305
93d Infantry Division, 452	870th Antiaircraft Artillery (AW) Bat-
96th Infantry Division, 60, 68, 85, 92, 96,	talion, 308n
125, 128, 131, 188–189, 189n, 190, 193–194,	713th Armored Flamethrower Battalion,
196-199, $199n$, $206n$, 220 , 233 , 236 , 244 ,	201n, 386, 386n
256, 266-270, 272, 274, 277, 281, 293, 293n,	Infantry Battalions
297–298, 300, 303, 325, 326n, 327, 333, 335,	1/127, 496, 507
351, 353–354, 356–357, 363, 368	1/184, 362
98th Infantry Division, 408	1/305, 169
110th Division, 771-772	1/307, 282
53d Antiaircraft Artillery Brigade, 183, 274,	1/383, 269
691	2/184, 270
1st Engineer Special Brigade, 160	2/305, 298
2d Provisional Army Brigade, 655	2/306, 106, 269
	2/307, 104, 204
Artillery 17th Field Artillery, 655	2/383, 267–270, 304, 328
131st Field Artillery, 763, 766	3/105, 164
	3/305, 267
419th Field Artillery Group, 188 420th Field Artillery Group, 106, 111, 189	3/306, 281–282
	3/307, 267
Battalions 104th, 216, 216n	3/381, 268, 270
105th, 216	3/383, 297, 331
106th, 216	91st Chemical Mortar Company, 253
145th, 216, 216n	Arnold, MajGen Archibald V., 60
148th, 763 n	Arnold, Gen H. H., 303, 351, 401n, 403n, 430
249th, 199n	Artillery. See also Army units; Marine Units;
149th, 189	Weapons.
	American, 63, 79, 86n, 88-89, 91, 93, 103n,
Infantry Regiments	114, 116–117, 117 <i>n</i> , 130, 135–136, 1 44–
17th, 293, 303	145, 148, 172, 175, 183, 185, 189–190,
18th, 655	192–194, 209, 211–212, 216, 218, 221, 240, 245, 249, 254, 262, 264, 268–269, 277–
32d, 272, 298, 303, 367	278, 298, 305, 352, 376–377, 384, 409,
105th, 164, 193, 199 106th, 199	467, 598, 621, 625, 629, 635, 638, 657,
111th, 453–454	667–668, 670, 673, 688–690, 692–695, 705,
111th, 455–454 112th, 488	720–723
1140H, 400	100-100

Artillery-Continued Awards and decorations, 729 American—Continued Aware Saki, 106, 388n operations, techniques, 86, 89-90, 90n, 118, Aware Shima, 67 144-146, 150-151, 155, 188, 190, 198, 202, Awase, 372 213, 216-217, 218n, 220, 222, 231, 235, Awashi Peninsula, 128 248-249, 253, 254n, 259, 265, 275, 280. Axis, 18 286, 289, 296, 305, 311, 320, 326, 333, Axtell, Maj George C., Jr., 374n 339, 341, 343, 345, 351, 358, 369, 374, Azuma, 487 380, 382-383, 385, 390, 645, 717. See also Babelthuap, 453 Tactics. Badger, RAdm Oscar C., 476, 479n, 483-484, Japanese, 45, 55, 111, 139, 142, 145, 146n, 487-488; VAdm. 637, 639-640, 642-645, 647 151-152, 185, 185n, 201, 214, 253, 271, Bailey, Maj Stanley R., 419 275, 363, 485, 511, 675, 709 Bailey bridge, 223, 223n, 231, 275, 307. See also operations, techniques, 111, 126, 131, 140, Bridges. 144, 148, 193-194, 197-198, 201-202, 204, Baird, Capt Robert, 226 207, 212, 221, 230-234, 237, 245, 248, Balikpapan, Borneo, 427, 429 251-252, 259-260, 270, 275, 295, 393, 741 Ballance, Col Robert G., 112n, 158n; BGen, Asa, 202-203 116nAsa Kawa River, 199, 201, 203, 205, 212, 214, Banana Wars, 675, 720 216, 219-220, 222-223, 223n, 230, 234-235,Bangkok, 766 257, 302, 388nBanika, 70, 74, 93, 391 Asama Maru, 734n Bank of Chosen, 502 Asato, 282 Banten Bay, 763n Asato Gawa River, 233-236, 247, 251, 254, 256, Barbey, VAdm Daniel E., 358, 408, 534, 536, 271, 273, 275-276, 280, 301 551-552, 555, 559, 559n, 561, 563, 565, 569, Ashurst, Col William W., 732-733, 751, 753-574,604 754, 757 Barr, MajGen David, 641 Asia, 60, 475, 528, 589 Barrett, Maj Charles D. 654-655; Col. 688; Assault signal companies, 598, 695. See also MajGen, 690 Army Units; Marine Units. Barrett, 1stLt Edward M., 739n Assembly areas, Barry, 370, 370n American, 111, 132, 145, 197, 214, 218n, 270, 275, 293n, 307, 338, 342 Bases American, 7, 65, 75, 98, 103, 146, 424, 680, Japanese, 193 Astor House, 546 709, 776 Japanese, 39, 57-58, 139, 406, 455 Atlanta, 479n Atlee, Clement, 434 Basic School, Quantico, 724 Atoll Commander, Eniwetok, 444n Basset, RAdm Melvin H., 452n Atolls, 666, 671, 745 Bataan, 45, 439, 740-741, 786 Atomic Bomb, 192, 399-400, 428, 432, 433, 436, Bataan, 479n 452n, 459, 476, 536, 780-781 Bataan Death March, 769, 772, 788 Atrocities, 741, 745 Batavia, 740, 763, 765 Atsugi Airfield, 438, 481, 483-485, 487, 786 Battles, Cpl Connie Gene, 754 Atsutabaru, 132 Bayfield, 639-640, 642 Attu, 763 Bay of Chaungzon, 766 Australia, 87, 696, 760, 770-772, 781, 786 Bayler, Col Walter L. J., 459 Austria, 746 Beaches, 34, 63-66, 76, 79, 91, 93, 96, 100, 102, Awa, 135, 136n, 140, 142, 144, 149, 152 104, 106, 109, 112, 114-115, 125, 136, 160, Awacha, 199, 204, 217, 220n, 259 162, 167, 272, 306, 323, 330, 332, 379, 485 Awacha Draw, 220-221 Black, 118 Awacha Pocket, 203, 216, 218, 220, 232, 726 Green, 485

Beaches—Continued Black market, 502, 753, 761 Green 1, 115 Green 2, 112 Orange, 158, 164 Purple 1, 158 392nRed, 305, 485 Red 1, 42, 158, 305 102-103 Red 2, 305 White, 723-724 Yellow 2, 160 Yellow 3, 158 Beachheads, 70, 117n, 118, 222, 273, 375, 719, 729. See also Beaches. Beachmaster, 663 Beach party, 663-664. See also Beachmaster; Shore Party Activities. Naval gunfire. Beans, LtCol Fred D., 145, 149, 151, 174, 256n, 476, 485, 488 "Beast of the East," 752 Beecher, Col Curtis T., 769, 776-777; BGen, 769 Bell, LtCol George B., 254, 310 Boston, 479n Belleau Wood, 479n Benedict, LtCol W. E., 128n, 303, 342, 345, 358, 364, 364nBougainville, 564 Benevolence, 484, 781 Benner, Col Kenneth W., 183-184 Bennington, 180, 185, 416, 421, 479n Beppu, 505 Berger, Lt Col Spencer S., 116, 171-172, 210, 330, 332 350, 356, 360, 362 Bergren, Maj Orville V., 144n, 145n, 320n; Col, 479n, 489nBoxer Protocol, 732 Beriberi, 453, 740 Berlin, 432 Boyd, Maj Clay, 489n Besena Misaki, 136 Best, Col William N., 560-561 716 Biak, 48 Bias Bay, 603 "Big Ben," 419. See also Franklin. Big Three Meeting, 431 Bikini Atoll, 444n, 459 Brazil Maru, 777-778 Bill, 1stLt Josiah W., 439 Bremen, 747 Biloxi, 496 Birmingham, 208 Breton, 95 Bise Saki, 140 Bridge House, 754 Bishi Gawa, 67, 100, 112, 116, 158 Bishop, Lewis S., 758-759 Bismarck Archipelago, 4 Biwa-ko, 779 Black List, 484, 783

Blake, BGen Robert, 450, 455, 457 Blakelock, BGen David H., 65n, 72n, 123n, 158n, 162n, 166n, 180n, 240n, 242n, 272n, Blandy, RAdm William H. P., 60, 99n, 100, Bleasdale, Col Victor F., 129, 142, 146 Block Island, 424, 426, 427n, 429 Bloody Nose Ridge, 232 Bloody Ridge, 167, 169, 209 Boatner, BGen Haydon L., 544 Boats. See Landing Craft. Bodnar, Sgt John P., 746-747 Bombardments, 65, 99, 102, 111, 348. See also Bomb disposal activities, 25 Bon Homme Richard, 479n Bonins, 7-9, 11, 11n, 12, 21, 40, 43, 159, 449-450, 452, 460-461, 468, 746 Bonins Occupation Forces, 450, 460-461 Bougainville, 4, 25, 27, 88, 372n, 410, 412, 535-536, 566, 686, 698, 711, 714, 717–720 Bougainville Milk Run, 670 Bouker, LtCol John G., 103n Boundaries, 67, 112, 115, 117-118, 125, 173, 202-204, 214, 233-234, 248, 273, 282, 293n, 297-298, 303, 305, 312, 314, 318, 329, 338, Bourke, MajGen Thomas E., 397n, 409, 495, 500 Boxer Rebellion, 522, 524, 547 Boyington, Maj Gregory, 745, 750, 785; LtCol, Bradford, BGen William B., 216 Bradley, MajGen James L., 60, 125, 198, 326n Bradley, Gen Omar, 685n Bradshaw, Capt Harvey D., 426n Bremerton, Washington, 418, 421 Bridges, 102, 116, 116n, 132, 134-135, 139, 155, 203, 219, 231, 233, 276, 283, 302, 304, 307–308, 310, 312, 325, 326, 327n, 330, 346, 590, 599 Brimmer, Cpl Charles, 754-755 British Broadcasting Corporation, 757

British Carrier Force, 60, 100, 406, 431, 435, British Chiefs of Staff, 3n British commandos, 707, 707n, 708 British Commonwealth Occupation Force, 514 British expeditionary force, 522 British flag, 781 British Flagship Group, 438. See also Task Organizations. British forces, 479, 749, 764, 766, 781 British Government, 436 British Landing Force, 483, 485, 487 British Naval Units, 60, 100, 369, 406, 438, 479, 649. See also Task Organizations. British observers, 382 British Pacific Fleet, 431 British Support Force, 438 Brittain, Commo Thomas B., 551 Broadcasts, 357, 583 Brodie gear, 668 Brown, Col Charles C., 544 Brown, Maj Luther A., 731, 733, 752-753; Col, 732, 732n, 751Brown, Col Wilburt S., 116-117, 123, 189, 189n, 194; MajGen, 88n, 189n, 194n, 195n, 199n, 219n, 383n, 613nBruce, MajGen Andrew D., 62, 91, 96, 104, 166, 196, 198, 286; LtGen, 142n Brunner, Sgt Frederick J., 747, 747n Buckley, LtCol Edmond J., 685n, 686; Col, 686nBuckner, LtGen Simon B., Jr., 6, 11-12, 12n, 58, 60, 62-68, 71, 73, 76, 82, 83n, 84-86, 90, 92, 125, 129, 132, 141n, 159, 164n, 188, 195-199, 218, 240-242, 278, 278n, 280-281, 287, 292, 298, 338, 338n, 347-348, 350, 353-354, 354n, 364, 379, 384, 724 Bunker Hill, 180, 185, 415-417, 419n, 421 Bureau of Aeronautics, 410 Burma, 3n, 45, 530, 740, 750, 766-768 Burton, LtCol Custis, Jr., 216 Bushido, 367, 788 Butuan Bay, 772 Byroade, BGen Henry A., 595 Cabanatuan, 743, 769, 778

Cabanatuan, 743, 769, 778
Cactus Air Force, 686n, 716, 716n
Cairo Conference (SEXTANT), 3
Cairo Declaration, 399, 434
Caldwell, Col Frank C., 707n
California, 647, 681, 699
Campbell, BGen Harold D., 453

Camp Elliott, Calif., 442, 680, 682, 705 Camp Gillespie, San Diego, Calif., 705 Camp Lejeune, N. C., 27, 441, 448, 468-469, 616, 681, 687, 689-690, 698, 705, 714 Camp Pendleton, Calif., 27, 442, 448, 468, 512, 616, 625, 631, 642-643, 647, 680, 698, 721 Camp Ritchie, Md., 687 Canals, 276, 283, 537. See also Terrain. Cannes-Nice area, 747 Cannibalism, 461-462 Canton, 407, 521, 525, 534, 603, 631 Cape Esperance, 91 Cape Gloucester, 86-87, 676, 686, 696n, 720 Cape Gloucester, 424, 428, 428n Cape Torokina, 25, 719 Cargo. See Supplies and Equipment. Caribbean, 469, 649, 680, 718 Carlson, Maj Evans F., 698, 707-710, 710n; LtCol, 744 Carney, RAdm Robert B., 483, 487 Caroline Islanders, 455 Caroline Islands, 14, 450, 654

Campbell, LtCol William R., 427

Casualties

American, 27, 73, 87–88, 99–100, 104, 109, 11n, 114, 118, 126, 128, 134, 138n, 140, 144–146, 148, 148n, 151–152, 155, 158, 160, 164, 166–167, 169, 171, 175, 178–179, 180n, 184, 190, 194, 196, 198, 201–203, 204n, 205, 208, 212–213, 219–221, 228–229, 231–232, 234–239, 243–245, 249–250, 252–253, 261, 263, 265, 271, 276–277, 278n, 281, 283, 296, 298, 304, 309, 311–312, 316, 320n, 324, 327, 329, 332–335, 339–342, 344–345, 348, 358, 362, 369, 389, 403, 419, 421, 432, 434, 527, 531, 558, 612–613, 625, 627, 672, 675, 683–684, 699, 704n, 709–710, 728–730, 737, 750, 769, 776

Japanese, 16, 18, 103-104, 120-121, 130, 132, 136, 148, 150, 152, 154-155, 166, 169, 171-173, 175-176, 190-191, 194, 205, 208, 210-213, 213n, 221, 228, 230, 234-235, 239, 242, 244, 247, 254, 266, 282, 289-290, 298, 300, 307, 312, 316, 320, 323-324, 330, 345, 356, 360n, 368-369, 369n, 380-381, 710, 729

Casualty Division, HQMC, 750
Casualty evacuation. See Medical Activities.
Cates, MajGen Clifton B., 24, 24n
Catoctin, 551-552, 555, 558-559, 561, 563, 569
CAUSEWAY Operation, 6, 9, 11-12, 12n, 13, 57. See also Planning.

Caves. See Terrain features. Ceasefire, 436, 574, 594 Cemeteries Arlington National, 678, 730 77th Infantry Division, 169n Central America, 697, 720 Central Carolines, 449, 463n Central China, 527, 537, 541, 783 Central Pacific, 4, 4n, 5, 14, 20, 24, 26, 410, 412, 429, 454, 654, 665-668, 672-673, 675, 690, 718, 720, 729 Operations, 4n, 74n, 239, 390, 690, 704 Central Solomons, 666 Centron, 747, 747n Chamberlain, Maj Clair "C," 181 Chamorros, 461 Chan, 274, 290, 292, 298, 300, 325 Chandler, QMClk Paul G., 733-734 Changchun, 530, 584, 636 Chang Chun, Gen, 594 Changkeichuang Field, 538-539, 546, 550, 556, 566, 566n, 584, 599, 618, 624, 630 Chang-li, 590, 600, 610, 764, 766-767 Changtien, 577 Chaplains, 323, 691, 726-727, 742 Chapman, LtCol Leonard F., Jr., 88 Chapman, LtCol Max C., 183 Chappell, Col Kenneth B., 116, 202, 210, 217n Charts. See Maps and Charts. Chatan, 50, 117 Chatan-Futema line, 50 Chefoo, 541, 545, 559n, 561, 563-564, 570, 577, 601, 603, 632 harbor, 558 operation, 559 Cheng Kai Ming, MajGen, 594 Chennault, MajGen Claire, 529 Chen Pao-tsang, LtGen, 565 Chiang Kai-shek, Generalissimo, 437, 525-529, 531-532, 542, 545, 547, 557, 559, 559n, 565, 569-572, 579, 584-585, 603, 632 Chibana, 197, 218 Chicago, 479n Chichi Jima, 8, 418, 460-462, 745 Chief of Naval Operations (CNO), 26, 76, 414, 446, 464, 640, 642, 687. See also Commander in Chief, U. S. Fleet; Adm King. Chief of Staff, U. S. Army, 11n; See also Gen

George C. Marshall.

Chihfeng, 602

Chikuto, 314

Chilton, 644, 647 Chimu, 68, 132, 171, 176, 241 Chimu airfield, 373n, 488, 560 Chimu Wan, 66, 162, 166 China, 5, 7, 19-20, 31-32, 36-37, 41, 44, 60, 98, 174, 402, 433, 433n, 437, 441, 444, 450, 468-470, 500, 505, 517n, 521-522, 524, 526, 528-529, 529n, 530-532, 534-536, 539-540, 543-544, 547, 551, 557, 559-561, 566, 569, 572-573, 573n, 574, 576, 578, 581-582, 584, 586, 589, 592, 594, 596, 605-607, 610, 613, 617-624, 628-634, 637, 639-641, 645, 647-648, 650, 654, 675, 697, 708, 716, 732, 738, 741, 750, 778 cities, 527, 532, 540 coalition government, 573, 601, 632 coal mines, 541, 574-575, 578, 582, 585-585, 600, 649. See also Tangshan mines. coast, 3, 5-7, 9, 11, 373, 407, 437, 778 communications centers, 437 economy, 531, 582 ports, 437, 533, 578 rail facilities, 533, 536, 578-579, 585-586, 617 China (Okinawa), 371-372 China-Burma-India Theater, 401, 528-529 China Sea, 97, 107 China Theater, 533, 536, 545, 555, 557, 559, 568-569, 574, 596-597, 600, 603, 606. See also U. S. Forces, China Theater. Chinchow, 584, 639 Chin Chung River, 627 Chinen Peninsula, 50-51, 55, 164, 205, 270, 274, 278, 281, 287-289, 292-293, 293n. 298, 300, 303 Chinen Point, 66

Chinese, The, 37, 455, 499, 499n, 508, 527, 531-532, 537, 546-547, 556, 580, 607, 619, 758 Air Force, 528

Government. See alsoCentral Nationalists, Kuomintang. 521, 526-527, 531-533, 541, 543, 561, 565, 569, 571-574, 578, 581, 584, 594, 596, 607-609, 614, 616, 620, 631-633, 640-642, 644, 649

civil war, 437, 521, 532-533, 543-544, 559, 568, 570, 573-574, 578, 603, 623, 631, 633, 636, 641, 645, 648

Communists, Communist Party, 437, 521, 525-528, 529n, 532, 542-543, 545, 556, 558-559, 561, 563-565, 570, 572, 574, 576-580,

```
Chinese, The-Continued
                                                Chinwangtao, 535-536, 541-542, 545, 547-548,
  Communists, Communist Party-Continued
                                                    552, 555-556, 563, 568-570, 575, 585-586,
    582, 585-586, 588, 590-591, 594-596, 602,
                                                     588, 590, 600, 604, 607, 609-610, 615, 617,
    604, 608-610, 612-614, 616-620, 625, 627-
                                                     621, 624, 628, 649, 731
    628, 630-633, 636, 639-642, 644-645, 647-
                                                Chitose, 786
                                                Chiwa, 316
  Communist areas, 527, 600-601, 623, 636
                                                Cho. MaiGen Isamu. 40: LtGen. 40. 40n. 48.
  Communist forces, 542, 548, 554, 556, 563,
                                                    206, 213, 338n, 367, 370
    565-567, 569-570, 572, 585, 588, 594-595,
                                                Chocolate Drop Hill, 266-267
    601, 603, 608-604, 612-613, 617, 623, 627,
                                                Choiseul, 700, 706
    636-637, 643-644, 647, 759
                                                Choshi, 408
    Communist New Fourth Army, 759
                                                Chou En-Lai, Gen, 547, 558, 594
    Eighth Route Army, 527, 556, 564, 610,
                                                Christmas Day, 90n, 578
      612, 708, 759
                                                Chuda, 173
   53d Communist Regiment, 619
                                                Chungking, 528-529, 531-532, 543-544, 546-
   Road Protecting Battalion, 619
                                                    548, 569, 57-574, 594-595, 601, 604, 755
 Communist guerrillas, guerrilla tactics, 527,
                                                Churchill, Prime Minister Winston S., 3, 432,
   542, 556, 570, 603, 609, 708, 759
                                                    434, 531
 Communist leaders, 548, 563-564, 594-595,
                                                Chu Teh, Gen, 708
                                                Cities, 38, 233, 257
   602-603, 610, 614n, 623n, 633
                                                Civil affairs, 76-77, 121, 380. See also Military
 Communist operations, tactics, 536, 570-571,
                                                    Government.
   584-586, 588-590, 609-610, 612-613, 617,
                                                Civil Affairs Handbook for the Ryukyu Islands,
   622, 625, 628, 630, 632, 638, 643-644, 648
                                                    77
 Communist propaganda, 609-610
                                                Civilians, 77, 78n, 80, 87, 101, 118, 121-122,
 Imperial Government (China), 522
                                                    131-132, 136, 162, 167, 173, 175, 176n, 357,
 Imperial troops, 522
                                                    357n, 361, 363, 369, 369n, 455, 577, 738n
 Military academy, 525
                                                Clark, Col Saville T., 498n
 Nationalists,
                Chinese.
                          See
                                      Chinese
                               also
                                                Clement, BGen William T., 438-439, 476, 478-
   Central Government, Kuomintang. 437,
                                                    479, 479n, 481, 485, 487-488, 489n, 600-601,
      521, 532, 540, 542, 544, 546-547, 559,
                                                    606, 608
      568, 571, 573-574, 580, 582, 584-586,
                                                Coast artillery. See also Artillery, Weapons.
      590-591, 594-597, 601-604, 616, 620,
                                                  American, 183, 688-689, 742
     623, 623n, 625, 627-628, 631-633, 640,
                                                  Japanese, 65, 483-485
      642-644, 649
                                                Cobb, RAdm Calvin H., 62, 370
   Army, 437, 526-529, 532-535, 542, 544-
                                                Colley, LtCol Thomas J., 643
     546, 557, 559n, 561, 564-565, 568-569,
                                                Colmer, LtCol Parker R., 463n
     571, 573-574, 578-579, 581, 585-585, 591,
                                                Coln, LtCol Royce W., 426, 426n, 428, 429n
     594, 597, 601, 604, 607-610, 612, 616-
                                                Colorado, 260
     617, 623, 627-628, 631-632, 639, 641,
                                                Columbia University, 92
     643, 759
                                                Combat efficiency, 74, 109, 249, 615, 623, 682
     Eleventh War Area, 520, 565, 580
                                                Combat Intelligence School (Camp Lejeune),
     Tientsin Garrison Force, 568n
                                                    687
     8th CNA, 561, 579, 581
     13th CNA, 561, 569
                                                Combat readiness, 74, 83, 615
     52d CNA, 561, 569
                                                Combined Chiefs of Staff, 3n, 7, 9, 399-400
     92d CNA, 558, 568
                                                CominCh-CinCPac conferences, 7, 12, 111
     94th CNA, 568, 568n, 570, 616-617
                                                Command, commanders
     43d Division, 568, 570, 588
                                                  American, 26, 76, 658, 661, 671, 673
 puppet soldiers, 543, 564, 579, 590
                                                  Japanese, 14, 18-19, 56, 185, 274, 436, 544,
 Revolution, 524
                                                    580
 warlords (China), 525-526
                                                Commandant, Marine Corps Schools, 654, 699
```

- Commandant of the Marine Corps. See also Generals Cates, Shepherd, Vandegrift. 12n, 24n, 89n, 136n, 197n, 376, 412, 414, 422, 442, 446-447, 465, 468-469, 551, 592, 605-606, 608, 622, 654, 660, 677-680, 682, 687-689, 699, 705, 712-713, 721, 736n
- Commander, Aircraft, Pacific Fleet, 7, 74-75, 413
- Commander, Air Support Control Unit, 102, 177, 181-182, 375
- Commander, Amphibious Force, South Pacific, 659
- Commander, Amphibious Forces, Western Pacific, 638
- Commander, Asiatic Fleet, 489n
- Commander, Cruiser-Destroyer Forces, Pacific Fleet, 673
- Commander, Fifth Fleet, 6, 62, 493n
- Commander, Fleet Activities, Yokosuka, 488-489
- Commander, Ie Shima Attack Group, 166 Commander in Chief, 8, 431. See also President Roosevelt.
- Commander in Chief, Army Forces in the Pacific, 401, 403, 430-431. See also General MacArthur.
- Commander in Chief, Atlantic Fleet, 468-469 Commander in Chief, Pacific Fleet, 3n, 4, 9, 11-12, 31, 370, 373n, 398-399, 401, 403, 407, 411, 413, 422, 424, 429n, 430-431, 439, 450, 452, 459, 462-463, 465-466, 505n, 509, 533-535, 544, 569, 660, 707, 783. See also Admiral Nimitz.
- Commander in Chief, Pacific Ocean Areas, 4, 6, 31, 58, 62-63, 65, 65n, 76, 240, 280, 347, 354n, 373, 399, 401, 430, 436, 439, 449, 450n, 783. See also Admiral Nimitz.
- Commander in Chief, Southwest Pacific Area, 3, 3n, 6, 8, 25, 403. See also General MacArthur.
- Commander in Chief, U. S. Fleet, 3, 8, 294, 411, 413-414, 422, 424, 688, 712-713. See also, Chief of Naval Operations; Admiral King.
- Commander, Joint Expeditionary Force, 661 Commander, Marianas, 450, 452n
- Commander, Marshalls-Gilberts Area, 457
- Commander, Naval Air Bases, Okinawa, 74-75
- Commander, Naval Air Base, Truk, 457
- Commander, Naval Facilities, Tsingtao, 616
- Commander, Naval Forces, Ryukyus, 370

- Commander, Naval Forces, Western Pacific, 636
- Commander, Naval Port Facilities, Shanghai, 638
- Commander, Northern Attack Force, 152n
- Commander, Service Squadron Ten, 242 Commander, South Pacific Force, 659, 661, 663,
- Commander, Support Aircraft, Pacific Fleet, 671
- Commander, Truk and Central Caroline Islands, 457
- Command functions, 659
- Command posts
 - American, 91, 112, 125, 134, 140, 146, 556 Japanese, 49, 236, 304
- Commanding General, Army Air Forces, Pacific Ocean Areas, 11, 62
- Commanding General, Expeditionary Troops, 24n, 661
- Commanding General, Fleet Marine Force Pacific, 365n, 466, 688
- Commanding General, Marine Barracks, Quantico, 468
- Commanding General, Marine Garrison Forces, 14th Naval District, 465
- Commanding General, Marine Garrison Forces, Pacific, 465
- Command relationship
 - American, 58, 401, 536, 658-660, 677 Japanese, 58
- Commencement Bay, 26, 413, 424-425
- Committee of Three, 594-595, 601, 604, 608
- Commonwealth of Australia, 439
- Communications
 - American, 91, 117, 136, 175, 182, 184, 195, 326, 329, 361, 378, 437, 528, 532, 539, 564, 568, 575, 595, 600-602, 604, 663, 666, 669-671, 718
 - equipment, 183, 307, 323, 338, 583, 669, 705, 719, 722
 - radio, 136, 182, 195, 305-306, 375, 534, 583, 591, 595, 599, 601, 612-613, 669, 722, 766, 771
 - wire, 195
- Japanese, 11, 20, 51, 97, 104, 121, 152, 710 Conical Hill, 233, 236, 244, 263n, 266-270, 274, 277, 281
- Consort, 645
- Conte Verde, 734n

Convoys	Derenses—Continued
American, 21, 109, 134, 180, 189, 331, 532,	American—Continued
558-560, 612	259–260, 269, 276, 280, 284, 286, 288
Japanese, 20, 178n, 776	298, 315, 318, 335, 337, 346, 356, 358
Cook, Maj Earl J., 245	638, 709
Cooke, VAdm Charles M., Jr., 6, 604-607,	abatis, 134
614n, 616 , $623n$, $627n$, 628 , $630n$, $633n$, 637	airfield, 228
Cooley, Col Albert D., 415	antiaircraft, 183, 184
Coral, coral reefs, 34, 91, 100, 102, 104, 106,	base, 424
106n, 112, 114, 116, 157-158, 167, 176, 207,	beach, 203, 247, 688
209, 231, 260, 305, 324, 346, 667	blocking positions, 117, 212
Coral Sea, 763	camouflage, 132
CORONET Operation, 402, 404, 406, 408, 476.	foxholes, 343
See also, OLYMPIC Operation; Planning.	observation posts, 277, 338
Corregidor, 439, 488, 741-743, 771, 786	outposts, 601, 608
Corwin, 2dLt Douglas A., 612	perimeter, 135, 139-140, 144, 148n, 151
Cosgrove, LtCol John J., 699n	171, 276, 287, 341, 358, 609
Courtney, Maj Henry A., Jr., 237, 244-245	reverse slope, 256, 271
Cowpens, 479n, 781	Japanese, 4, 7, 14, 16-22, 25, 39-41, 45-51
Craig, BGen Edward A., 624	54–55, 61, 69, 78–81, 93, 96, 98, 102–103
Cram, LtCol Jack R., 373n	107, 116–118, 120, 123, 125, 130–132, 134
Crawford, RAdm George C., 638n	138–140, 142, 145–146, 148, 151, 154
Crawford, Col William D., 547	167, 173, 188, 190–194, 204–205, 210, 217
Crist, BGen William E. 76-77	230-231, 236-237, 239, 239n, 244, 250
Croix de Guerre, 747n. See also Awards and	252, 256, 269–271, 274, 289, 298, 308
Decorations.	312, 323, 363, 393, 441, 455, 485, 530
CROSSROADS Operation, 459	673, 675, 685, 687, 704, 719, 720, 723–724
Culebra, 654, 656	antitank obstacles, 49, 102, 121, 125, 127
Cummings, Col Gale T., 454	139, 154, 188, 190, 214, 260, 264, 318
Cunningham, Cdr Winfield S., 737, 755	barbed wire, 188
Cunningham Field (Cherry Point), 681	barricades, 49
Currin, LtCol Michael S., 711	•
Curtis, 370	beach, 40, 80, 392
Czechoslovakia, 747n	blockhouses, 276, 723
Dachau, 749	bunkers, 49, 151, 167, 216n, 361, 718, 720
Dailey, BGen Frank G., 415, 415n, 419n	725
Dai Naichi Maru, 764	camouflage, 79, 154, 167, 192, 310
Dairen, 522, 541, 559n, 561, 569	cave, 48-50, 115, 118, 149, 151, 154-155
Dakeshi, 199, 203, 216, 217n, 220, 222, 231-232,	167, 169, 173, 190, 193, 201, 204, 212
234–236, 238, 259, 261–262	214, 216n, 217-219, 221, 230-231, 236
Dakeshi Ridge, 221-222, 232, 236, 260-261, 726	244, 248, 253, 261–263, 267–268, 271, 304
Dakiton, 330, 342	308, 337, 368, 380, 385, 393, 704, 723
Davao, 769-770	725–726
Day, Col Karl S., 545-546	coastal, 46
Dayton, 479n	dummy guns, 115
D-Day (Europe), 16	fire lanes, 55, 268
Defense battalions, 25, 88-89, 688-692, 712. See also Marine units.	fortified positions, 5, 49-50, 53, 116, 152 213, 247, 263, 286, 380, 718, 721, 741
Defenses	fortified tombs, 162, 169, 212, 260, 267
American, 24, 58, 86, 129-130, 140, 146, 148,	276, 296, 337, 725
152, 184, 238–239, 245, 247–249, 251,	forts, 439, 483-485, 487
· · · · · · · · · · · · · · · · · · ·	, , , =:

Defenses—Continued Japanese—Continued gun positions, 135, 151, 154, 202, 237, 248, 262, 265, 337, 672, 726 minefields, 49, 135, 142, 188, 190, 198, 249, 251, 306-307, 312, 320, 386 observation posts, 54, 111, 125, 138, 197-198, 201, 233, 245, 268, 314, 332, 356 outposts, 54, 131, 221, 235, 256, 290 pillboxes, 148, 173, 190, 202, 212, 218-219, 221, 232, 260-261, 267, 296, 364, 393, 720-721, 723 reverse slope, 217, 245, 247-248, 263-265, 267-268, 273, 276, 281, 337, 340, 345-346, 387, 393 roadblocks, 132, 135, 139, 362, 567 spider holes, 167 trenches, 154-155, 162 tunnels, 167, 231, 244, 296, 306, 309, 324 del Valle, MajGen Pedro A., 24, 60, 66, 68, 74, 86-87, 117, 123, 125-126, 129-130, 173, 195, 197, 199, 202, 212, 214, 217, 219-221, 234, 256-257, 278n, 286, 293, 295, 325, 329-330, 339, 362, 387, 390, 392, 397, 397n, 654, 691; LtGen, 125n, 337n, 353n, 354n, 655n, 691n, 703n, 707nDemolitions. See also Supplies and Equipment: Weapons. American, 149, 231, 250, 253, 262, 312, 384, 461, 780 Japanese, 139, 169, 172, 207, 257-228, 296, 315, 498 Demonstration Group, 95, 347 Denig, LtCol Robert L., Jr., 114 Deputy Island Commander, Guam, 454 Devereux, Maj James P. S., 737-738, 752, 756-757, 781 Dewey Boulevard, 743 Deyo, RAdm Morton L., 60, 60n, 99, 99n Dickey, Col Ward E., 95 Dick Hill, 267-269 Dilbert Dunker, 425, 427 Diplomatic corps, 547, 734n Diplomatic immunity, 733 Disarmed military personnel, 452, 463-464 Division of Aviation, HQMC, 678-679, 713, 715 Division of Operations and Training, HQMC, 678 Division of Personnel, HQMC, 678 Division of Plans & Policies, HQMC, 412, 414n, 631, 678, 691, 700-701. See also "Pots and Pans."

Division of Public Relations, HQMC, 678 Division of Reserve, HQMC, 678 Dobbin, LtCol John F., 427; BGen 424n, 425n. 426n, 427n Dobervich, 1stLt Michiel, 770-772 Docks, 553, 555 Documents, Japanese, 78, 191, 285, 312 Doma Cove, 91 Domei news agency, 463 Dominion of Canada, 439 Dominion of New Zealand, 439 Donne, John, 730 Donohoo, LtCol Malcolm "O", 115, 129, 175, 248-249 Dooley, Maj George E., 416 Doolittle, LtGen James H., 430 Dorroh, Maj Jefferson D., 374n DRAGOON Operation, 60n Draguignan, 748 Dublon, 454 Duluth, 479n Dumps. See Supplies and Equipment. Dunlap, 460 Durgin, RAdm Calvin T., 69 Dutch forces, 740 Dutch military cantonment, 740 Dutch nationals, 503 Dyess, Capt Acquilla J., 712; LtCol 699n Eagle Mountain Lake, Texas, 713 Easely, BGen Claudius M., 358 East Asia, 434 East Carolines, 449 East China Sea, 18, 21, 34, 99, 188, 315, 325, 428 Easter, 96, 109 Eastern Islands, 34, 66, 68, 164, 381 Eastern Islands Attack & Fire Support Group, 162, 164 Eastern Manchuria, 530 Eastern New Guinea, 665 East Station, 547, 599 Easy Hill, 323 Edenton, N. C., 713 Edson, LtCol Merritt A., 708-709 Edson's Ridge, 709 Edwards, VAdm Richard S., 422 Efate, 717 Eichelberger, LtGen Robert L., 481, 487 Eighty-Eight Balls, 736 Eisenhower, Gen Dwight D., 403n Elbe River, 747

Eldorado, 182, 225, 375, 644, 647-648 Far East, 444, 461, 463-464, 470, 517n, 572, Eleventh War Area, 596 633 Ellice Islands, 660 Far East War Crimes Tribunal, 739n Ellis, Maj Earl H., 654, 666, 691 Farrell, BGen Walter G., 600, 606 Ellis, Maj Henry A., Jr., 416 Fast Carrier Forces, 16, 21-22, 60, 94, 96-100, Embarkation activities, 95, 391, 595 178–181, 185, 192, 280, 404, 406, 411, 415– Emirau, 25, 88, 712 418, 421, 430-431, 438-439, 461, 534, 561, Endo, Capt, 752 566 Engebi, 225, 225n, 230n, 459 Fayence, 748 Engineer mine removal operations, 123, 204, Fegan, MajGen Joseph C., 707 264, 306-307, 311, 322, 346 Feldmeier, Maj Allan L., 135, 293, 331 Engineers. See also Army Units; Marine Fellows, BGen Joseph H., 439, 663n Units; Seabees. Fengt'ai, 760 American, 25, 32n, 71, 86n, 112, 123, 134-135, Fenton, 1stLt Francis I., Jr., 439 149n, 158-159, 176, 223, 242n, 271, 275-Fertig, Col Wendell W., 771 276, 283, 302, 307-308, 310, 333, 379, 467, Field Manual 31-5, 655 551, 558, 576, 585, 599, 624, 643, 663, 692-Fighter-director site, 141n, 381 694, 702, 720-721, 726 Fike, Col Charles L., 452n Japanese, 43-46, 122, 363 Filipinos, 740-744, 769, 774 England, 708, 746, 746n. See also Great Filipino underground organization, 774 Britain; United Kingdom. Fink, Maj Gerald, 561n Eniwetok, 70-71, 88, 225, 242n, 428, 444, 450, Finschhafen, 70n 464, 464nFire coordination, 718 Enogai, 711 Fire direction, fire direction system, 193, 385 Enoura Maru, 777 Fire direction center, 117, 195, 383 Enright, Col William K., 547n Fire Plan NEGAT, 377, 378n Enterprise, 98, 419 Fire Plan VICTOR, 377, 378n Entwistle, RAdm Frederick I., 637, 638n Fire support coordination centers, 383, 670 Equipment. See Supplies and equipment. Fire support operations, 166, 209n, 253-254, Ercanbrack, CWO Earl B., 734n, 736, 736n, 287, 305 762, 774, 780, 781n First Battle of the Philippine Sea, 4, 16 Erskine, MajGen Graves B., 24 First Joint Training Force, 656 Espiritu Santo, 25, 70, 70n, 86, 90, 95, 710, 716-Flamethrowers. See Weapons. Flanagan, PltSgt Cecil J., 612-613 Essex, 26, 415-418 Flat Top Hill, 266-267, 269 Estes, 102 Fleet landing exercises (FLEXs), 655-656, Eureka, 667 662-663, 677 Fleet Training Publication 167 (FTP-167). Europe, 13, 15, 218, 409, 430, 525, 528, 589, 655, 658, 660 746-747 FLINTLOCK Operation, 661 Evacuation activities, 450, 456, 461, 638-640, Florida Islands, 708 642, 644-645, 650, 728, 731, 741, 781, 786 Flycatchers, 201, 209n, 210, 233 Ewa, T. H., 25, 96, 441, 470, 621, 716 Flying Tigers, 716, 758 Executions, 459, 741, 745, 768 Foley, LtCol Ernest P., 216 Executive Headquarters, 594-595, 599, 601-Folino, 1stLt Fred C., 226 605, 610, 612-614, 618, 621-623, 677 Food. See Supplies and Equipment. Exercises. See Fleet Landing Exercises; Training. Footbridges, 219, 222, 273, 276, 283. SeeBridges. Expeditionary Force, 677. See alsoTask FORAGER Operation, 661 organizations. Forbidden City, 540 Expeditionary Troops, 60, 354, 354n, 558, 661, Foreign concessions (China), 521, 546

Foreign legations, 524 Formosa, 3, 5-9, 11, 11n, 12, 12n, 13, 17, 19, 21-22, 26, 32, 34, 38-41, 56-57, 69, 84, 97-98, 100, 178-179, 400, 416, 427, 437, 463, 522, 744, 750, 768, 772-778, 783 Formosa-first policy, 9, 11n Formosa-Luzon Line, 7 Formosans, 499 Formosa operation, 5-6, 8-9, 12-13. See also Planning. Formosa Strait, 9 Forrestal, James V., 3, 725 Fortifications. See Defenses. Fort Ord, Calif., 92 Fort Robinson, Nebr., 713 Fort Washington, Md., 713 Forward observers, 117, 259 14th Naval District, 465 Frame, Maj Donald P., 415 France, 746, 746n, 747, 747n, 521-522 Franklin, 94, 98, 419, 421. See also "Big Ben." Fraser, LtCol Angus M., 138n Freeny, LtCol Samuel W., 777 Freising (Oberbayern), 748 French Arsenal, 546, 556, 613 French coast, 15 French expeditionary force, 522 French Foreign Legion, 746 French Government, 747n French Indo-China, 20 French Municipal Bldg., 516, 557 French officials, 547, 767 French underground, 731, 746, 746n, 747-748 Fuel. See Supplies and Equipment. Fujioka, LtGen Takeo, 44, 289-290 Fukada, Sgt, 774 Fukien Province, 522 Fukuoda, 506n Fukuoka, 493, 493n, 499-502, 505, 514 Fukuoka Base Command, 505 Fukuoka Occupation Force, 501-502, 505-506 Fukuoka Prefecture, 502, 506, 512, 514 Funakoshi, 481 Funauki Fortress, 39n Furugen, 117 Futema, 54, 68, 125, 206, 206n, 214

Funakoshi, 481
Funauki Fortress, 39n
Furugen, 117
Futema, 54, 68, 125, 206, 206n, 214
Futtsu Saki, 483, 485
Gagusuku, 138
Gaja, 205, 220
Gallipoli, 662

GALVANIC Operation, 661 Gard, BGen Robert G., 189n Gasoline. See Supplies and equipment. Gavutu, 706, 708 Geheime Staats Polizei. See Gestapo. Geiger, MajGen Roy S., 24, 60, 66-68, 71n, 79, 84n, 86, 89, 91, 93, 123, 125-126, 129, 159, 175, 195-197, 214, 216, 252, 273, 299, 323, 353, 353n, 354n, 363, 363n, 365, 365n, 373, 381-382, 385-389, 397n, 534, 545, 571, 605; LtGen. 365n. 439, 605n General Order 241, 677 Geneva Convention, 739n Geneva Protocol, 749, 753, 755-756, 760 Genka, 174 German forces, 731, 749 German hospital, 748-749 Germans, 455, 546-547, 563, 748-749 Germany, 12, 18, 522, 527-528, 746, 747n surrender of, 530-531 Gestapo, 747, 747n Ghormley, VAdm Robert L., 663n Gilbert Islands, 240, 390, 450, 665, 690, 710, 724, 744 Operation, 674-675 Gilbert Islands, 427, 429 Gilliam, LtCol William M., 278n Ginowan-Shuri highway, 194, 268 Gisushi, 303-304, 326n Goettge, LtCol Frank B., 686 Goettge Patrol, 676 Gormley, LtCol John J., 171, 260, 556, 556n Grasse, 748 Great Britain, 433-434, 521-522, 572, 747n. See also England, United Kingdom. Great Harbor, 540, 563, 580 Great Wall of China, 537, 585, 608 Green, Maj Bernard W., 134, 144-145 Green Island, 25, 96 Grew, Joseph C., 433 Griebel. Col John H., 116, 128n, 212, 217, 257, 342, 345, 378 Griffith Board, 700 Griffith, Maj Samuel B. II, 708; LtCol, 699, 709; Col, 616, 699-700 Griner, MajGen George W., Jr., 62, 193, 298 Gripsholm, 734n Guadalcanal, 24, 27, 66, 70, 70n, 74, 86-88, 90,

90n, 91-92, 95-96, 160n, 186, 371, 376, 389,

391, 410, 412, 517, 656-660, 662, 664, 666-

667, 667n, 670, 673-676, 685-686, 686n,

Guadalcanal—Continued Hamahika Shima, 164, 388n 687, 690-691, 694, 696, 696n, 702-703, 703n, Hamburg, 749 706, 708, 708n, 709-711, 716, 716n, 717-Hanagusuku, 289 719 Hanchos, 761 Operation, 659, 664-665, 702, 708 Hancock, 128, 421, 479n Guam, 4, 7, 7n, 23-24, 71, 75, 95n, 97, 97n, 123, Hangchow, 530 123n, 160, 196, 242n, 363n, 372n, 373n, Hangchow Bay, 7, 428 397-398, 412, 428, 441, 444, 448, 452n, 454, Hanja, 330 456-457, 461-464, 468, 470, 478, 488, 509n, Hankow, 524 512, 512n, 534-535, 544-545, 551-552, 560, Hansen, Maj Herman, Jr., 416 564-565, 620, 624, 628, 630-631, 638-639, Hanza, 115, 117, 120 642, 673, 712, 714, 736, 745, 783, 785–786 Hara, VAdm Chuichi, 454-455 Operation, 88, 671 Hara-kiri, 367 Guam Evacuation Unit, 450 Harbors, 4, 271n, 299, 460, 522, 540 Guantanamo, Cuba, 653 Harmon, LtGen Millard F., 11 Guerrilla Activities, 174, 541, 559, 589, 609, Harriman, W. Averell, 431 746, 759, 771. See also Tactics. Harris, BGen Field, 412 Guidebook for Marines, 756n Harris, LtCol Harold D., 691 Gulf of Chihli, 522, 534, 539, 541, 577 Hart, Col John N., 623, 631 Gunfire and Covering Force, 60, 99n, 102 Haute Savoie, 746-747 Gushi, 311, 314 Haven, 786 Gushichan, 290 Hawaii, Hawaiian Islands, 24, 66n, 141, 397-Gushikawa, 128 398, 407, 448, 452, 465, 468, 470, 493, 500n, Gustafson, Maj John A., 116 636, 654, 672, 704, 709 Gusuku, 360 Hawkins, 1stLt Jack, 770-772 Gusukuma, 199, 203, 205, 220 Hay, John, 522 Hayden, LtCol Reynolds H., 144, 146, 174, 253 Hadnot Point, N. C., 705 Heanza Shima, 164, 388n Hagushi, 51n, 55, 63, 68, 73, 109, 241, 298 Headquarters Marine Corps, 372n, 447-448, anchorage, 159, 223 466-467, 597, 655, 677-679, 681, 688, 690 beaches, 51, 54, 64, 67, 70, 91, 100, 103, 107, Hedo Misaki, 140-141, 348, 363n, 380 109, 111, 158, 160, 162, 166, 241, 393, 421, Heinl, Col Robert D., Jr., 508n, 547n, 670 551, 685 Hemphill, LtCol Bruce T., 173; Col, 254n transport area, 135, 179, 233, 348 Henderson Field, 91, 186, 410, 709, 716 Haha Jima, 460 Hai Ho River, 539, 542, 546, 550, 552-553, 556, Henderson, LtCol Frederick P., 189; Col, 89n, 621 117n, 123n, 186n, 193n, 377, 377n, 378n, 382, 385n; BGen, 192n, 216n, 383n Hainan, 416, 783 Henderson Group, 189 Haiphong, 561 Hentona, 175 Hai River, 621 Haiti, 654 Hermle, BGen Leo, D., 454; LtGen, 454n Heydrich, Reinhard, 747n Hakata, 499 Higgins, Andrew J., 667 Halazone, 331n Half Moon Hill, 244, 247-253, 256, 264, 271 Hill, VAdm Harry W., 229n, 242, 370, 372n, 408, 672, 704 Halifax, Lord, 436 Hill, LtCol Robert E., 342n Hall, RAdm John L., Jr., 60, 91-93, 241 Hill 26, 316 Halmahera group, 452 Hill 27, 296 Halsey, Adm William F., 4-5, 97, 229n, 280, Hill 28, 315-316 431, 476, 479, 479n, 481, 483-484, 484n,487, 493n, 660, 663, 781; FAdm, 403n, 404, Hill 52, 343 416, 421, 422nHill 53, 320, 323

Hill 55, 257, 257n, 261-262, 264-265, 287, 315-Hollandia, 96 Holomon, LtCol Walter, 327n, 330n 316 Home Islands (Japan), 4, 15, 17, 19, 31-32, Hill 55-1, 315 36-37, 40, 57, 100, 178, 206, 368, 370, 372, Hill 55-2, 316 400-402, 406-407, 409, 418, 430, 438, 455, Hill 57, 257n, 309, 325 Hill 58, 320 459, 461, 463, 511, 529, 533, 737, 779, 783, Hill 59, 257n 788 Homma, LtGen Masaharu, 741, 768 Hill 60, 217, 219 Honan Province, 44, 542 Hill 62, 320-321 Hill 69, 335, 340, 344-345, 345n, 346 Honda Bay, 773 Hill 72, 360-361 Hong Kong, 19, 407, 416, 522, 603, 609, 645, Hill 79, 346, 354, 358, 361-364, 378 647, 752, 783, 786 Honolulu, 752 Hill 80, 360-361 Honshu, 5, 7, 31n, 98, 180, 402, 406-408, 430-Hill 81, 354, 358, 361-364, 378 431, 476, 488, 490, 492, 500-501, 736, 760, Hill 85, 362 765, 783 Hill 89, 292, 353, 357, 362, 364, 364n, 367-368 Honsowetz, Col Russell E., 117n, 120n Hill 95, 351 Hopeh, 537, 541-542, 544-545, 548, 550, 552, Hill 103, 314, 330 Hill 107, 325 564, 570, 574-575, 584-585, 588, 593, 596, 599, 609, 614, 616, 620, 622-623, 627, 631-Hill 108, 325, 330 632, 641, 649 Hill 153, 356 Hopkins, Harry L., 431, 431n, 432 Hill 165, 120n, 131, 131n Hill 200, 148 Horie, Maj Yoshitaka, 461 Horseshoe Hill, 244, 252-254, 256 Hill 210, 148-149, 154 Hospitals. See Medical activities. Hill 220, 50 Houston, 739-740, 740n, 750, 763 Hilliard, LtCol Robert C., 385n, 668n Howard, MajGen Archie F., 581-582, 601-602 Hillyer, Col Roy N., 323 Howard, Col Samuel L., 744, 768; MajGen, 618, Himeji, 43, 774 622-623, 625nHinsdale, 109 Hsin Ho, 618-619, 625, 627, 632, 648 Hinunangan Bay, 91 Hudson, Maj John S., 337n Hirado Shima, 505 Hugh W. Hadley, 224 Hirohata, 736, 761-762, 780, 781n Huizenga, 1stLt Richard M., 758-759 Hirohito, 436. See also Emperor of Japan. Hiroshima, 433, 436, 780, 786 Hull, Cordell, 436 Hulutao, 561, 569-570 Hiroshima Prefecture, 514 Humphrey, LtCol Gavin C., 602 Hiza, 116 Hunt, Capt George P., 723, 724n Hizaonna, 127, 127n, 130 Hunt, BGen LeRoy P., 348; MajGen, 496, 506, Hobbs Victory, 180n 514, 517 Hochmuth, LtCol Bruno A., 112, 154, 174, 254, Hunt, LtCol LeRoy P., Jr., 602 254n, 311Huntington, LtCol Robert W., 653 Hodge, MajGen John R., 60, 68, 84, 131, 164n, Hurley, Ambassador Patrick J., 546, 555, 563, 188-189, 192, 194, 204, 270, 330, 352, 387, 620 389 Hurst, LtCol Edward H., 116, 127, 128n, 130, Hogback Ridge, 266, 268-270 173, 261; Col, 127n Ho-Hsi-Wu, 567 Hydrographic conditions, 668 Hokkaido, 31n, 760, 781 Hydrographic survey, 378 Holcomb, MajGen Thomas, 655n; LtGen, 660, 660n, 665n, 677, 687-688, 688n, 699; Gen, Ibaru Ridge, 358, 360 414, 414nICEBERG Operation, 13, 31, 57, 60, 63, 63n, Holdahl, Col Theodore A., 601 64, 69, 71-73, 75, 77, 82-84, 89, 91-92, 94-Hollandia, 4, 6, 70n 96, 99-100, 103, 117, 128, 135, 141, 159,

372, 379 672, 688, 718, 721	so Army units; Marine 17, 353, 384, 668, 670,
354n, 369, 373, 381, 389-390, 398-399, 685 Infantry units. See als alternate plan, 65-66, 196 units. base development, 58, 70-71, 75, 84, 92, 166, 372, 379 672, 688, 718, 721	
alternate plan, 65-66, 196 units. base development, 58, 70-71, 75, 84, 92, 166, American, 62, 112, 1 372, 379 672, 688, 718, 721	
372, 379 672, 688, 718, 721	17, 353, 384, 668, 670,
372, 379 672, 688, 718, 721	
commanders, 166, 280 battalion landing	
	teams, 88 , $88n$, $109n$,
expeditionary forces, 6, 31, 97, 177 552, 635, 638-639	
expeditionary troops, 6, 58, 94, 104 battalions, 112, 114	4, 131, 479, 555, 628-
	, 692–693, 701–702, 713
forces, 64, 72, 74, 78, 83, 86, 93, 96, 98, 103, brigades, 447, 635	,
107, 109, 179, 376, 382 companies, 210, 223	2, 265, 281n, 573, 579,
initial support, 71 628-629, 640, 64	14, 689, 692–693, 695–
Joint Staff Study, 57-58, 63, 77 697, 702, 718-719	
landing, 63, 72-73, 111, 202, 239 divisions, 24, 58, 67	7-68, 72, 74, 81, 84-86,
	38n, 383n, 447, 467-468,
phases, 62, 70, 77, 162, 378 533, 579, 635, 68	56-657, 663, 683, 691-
	596, 701–702, 717, 720,
Plan Fox, 63-64, 66 723	
scheme of maneuver ashore, 57, 102 fire teams, 265, 699	3, 697-698, 698 <i>n</i> , 700-
support elements, 71, 103 701, 725	
Ichi, 174 platoons, 586, 629, 6	640, 645, 647, 692n, 693,
Ichinomaya, 408 696-697, 699, 707,	
Idaho, 344 regimental combat of	teams, 86n, 87-88, 88n,
	34, 214, 467, 476, 478
Ie, 167 regiments, 86n, 87-	-88, 129, 135, 467, 550,
Iegusugu Yama, 166-167 599, 635, 657, 570-	-671, 692-695, 714, 717,
Ie Shima, 34, 50, 55, 58, 62n, 66, 68-69, 75, 142, 721-722, 725, 727	
142n, $166-167$, 169 , $169n$, $196-197$, 226 , rifle squads, $692n$, 6	596, 698–701, 718–720
229, 230n, 370, 372n Japanese, 4, 45, 54,	80, 312, 608, 686–687,
airfields, 46, 50, 75, 166, 227 733, 788	
anchorage, 223 battalions, 41, 44, 50	0, 80, 207
base development program, 75 brigades, 44, 80	
invasion, 91 companies, 44-45	
Iheya-Aguni landings, 348 divisions, 43-44, 80-	-81
Iheya Retto, 34 regiments, 44-45, 80) - 81
Iheya Shima, 347-348, 378n, 381 squads, 173	
Ike Shima, 164, 388n Inflation, 582, 532	
Ikibaru, 127, 130 Initial Occupation Line,	485, 487
Illana Bay, 11n Inland Sea 419 765	•
Inqua I +Con Sadaa 459	3.453n
Imperial City, 540 Incurs VAdm Soik: 15	, 100.0
Imperial Rescript, 449, 530, 532 Imperial Russia, 521 Imperial Russia, 521 Imperial Russia, 521	Pag 591
Imperial Russia, 531 Imperial Way Council (I. a. a.) 10 Inspector General, U. S.	
Imura, H., 584n Instrument of surrender	
Insular Patrol (Guam),	734
Independence 479n Intelligence	40-404-405
	107, 121, 136, 169, 174,
India 00 American, 60, 78, 102,	
India, 98 191, 329, 369, 38	
India, 98 191, 329, 369, 38 India Command, 3n 588, 617, 676, 684,	686, 709–710
India, 98 191, 329, 369, 38	686, 709–710

Intelligence—Continued Iwo Jima, 8, 11-14, 21-22, 27, 45, 48, 57, 72, American—Continued 95-97, 104, 159, 162n, 178, 197n, 240, 242n, estimates, 78, 139, 207, 406, 408 257, 308, 391, 393, 398, 417, 429-431, 438, personnel, 498, 543, 686 460, 461n, 503n, 512n, 621, 666, 670, 670n, problems, 685 672, 674-675, 683, 703, 705, 707, 714, 722-725, 729, 745 sources, 20n, 565 Izena Shima, 378n studies, 78-79, 433, 479 training, 685-686 Jajiya, 149 Japanese, 530 Jaluit, 450, 455, 462 International Concession, 599 Janiszewski, LtCol George, 703n International Red Cross, 745, 749-750, 753-Japan, 4-8, 11, 11n, 13-15, 17-21, 37, 41, 57, 755, 761, 764, 781 63, 67, 75-76, 78n, 93, 98, 178, 226-227, International Settlement, 698 357, 370, 386, 398-400, 402-403, 416, 418, Interpreters 430, 432, 434, 436-439, 441, 444, 449-450, American, 121, 296, 357, 485, 580, 589, 603 461, 463, 465-469, 475-476, 487-490, 492-Chinese, 544 493, 495, 499-500, 500n, 505, 508-509, 511-Japanese, 580, 776 512, 517, 518n, 522, 525-529, 531, 553, 560, Intrepid, 419, 715 565, 580, 582, 593, 597-598, 607, 641, 654, Inubi, 127, 129-130 659, 661, 732, 734, 734n, 735, 738n, 739n, Isa, 210 741, 750, 755, 761, 765, 769, 775, 776n, 778, Isahaya, 501, 506 781, 783, 786 Ishihara, Isamu, 752, 738n invasion of, 8, 401, 432-433, 576, 763n. See Ishikawa, 126, 129-130, 132, 134, 171 also CORONET; OLYMPIC. Ishikawa Isthmus, 34, 50, 68, 126, 128-129, 132, occupation of, 437-438, 454-455, 464, 475, 135-136, 155, 166, 171, 174, 380 481, 489-490, 493, 496-497, 500-503, 508, Ishikawa Take, 171 510-511, 518, 533-534, 536, 714 Ishimine, 128n, 309 occupation authorities, 499 Ishimmi, 206, 267-268 occupation forces, 428, 450, 453, 456, 463, Ishimmi Ridge, 268-269 476, 481, 490, 492-493, 497, 499, 501, 502n, Island Command 506, 509, 511, 560 Guam, 454, 456, 459, 463n, 478 occupation operation, 488, 495, 507, 518 Okinawa, 62 occupation tasks, 436, 441, 479, 497, 508-509, Peleliu, 453 511-512, 514 Saipan, 453 Japanese, 11-12, 31, 103, 106, 151, 452, 455, Italian 526, 532, 540, 542, 544, 546-547, 564, 568, concession, 556 579, 589, 596–597, 607, 648, 675, 709, 745, consulate, 547 embassy, 583nhospital, 748 Army-Navy agreement, 14, 21 Army-Navy relations, 46 nationals, 503 cities, 492 Italy, 748 civilians, 38, 46-47, 76-77, 106, 172, 251, 452, Item Pocket, 49 456, 557, 565, 567, 580, 584, 608, 763, 775 Itokazu, 54, 298, 303 economy, 20, 492 Itoman, 36-38, 290, 312, 315, 318, 325, 326n, elder statesmen, 15-16. See also Jushin. 330, 332, 332n, 335, 337-338, 345, 351 Emperor, 18, 321, 357, 367, 433, 436, 439, 449, Itomi, 139-140, 142, 146, 148n, 151-152, 154 475, 485, 497, 518, 530, 752. See also Itomi-Toguchi road, 142, 154 Hirohito. Iwa, 303, 325-328, 331 Empire, 3-5, 11, 32, 35, 58, 76, 78, 370, 432, Iwahig Penal Colony, 774 654, 675 Iwakuni, 509n forces, demobilization of, 452, 462, 487, 497, Iwa-Shindawaku ridge, 328 499, 505, 511, 568, 574

Japanese-Continued Japanese—Continued General Staff, 16, 274 Army—Continued government, 16-17, 19-20, 38, 436, 476, 497, Thirty-second Army, 18, 22, 39-41, 43-51, 509, 517, 732-733, 755 51n, 53-55, 55n, 106-107, 120, 122, 179, government officials, 14-15, 484, 495, 743, 188-192, 197, 205-208, 210-213, 251, 763, 774, 777 251n, 257, 265-266, 270-272, 274, 280, Home Minister, Ministry, 38, 498, 511 288, 292-293, 295, 297, 304, 316, 330, industry, 5, 14, 20, 98, 417, 492, 546, 571, 744 332, 338n, 340, 350-353, 353n, 357, 362, intendance service, 40n 364n, 367-368, 379, 386, 393, 675 Forty-third Army, 542, 565, 579-581 interservice, rivalry, 55 Forty-seventh Army, 507n military doctrine, 350 Fiftieth Army, 507n Military Service Act, 47 2d Armored Division, 44 military system, 14n, 676 8th Air Division, 21, 100 mines, 492, 501, 552 9th Infantry Division, 41, 43, 46, 50, 55 munitions, 569, 581 24th Infantry Division, 43-45, 50, 54-55, Naval Headquarters, 487 191, 205-207, 210-213, 220, 268, 289, 292, operations, 14, 20 350-351, 353, 357, 363, 368 pirates, 36-37 62d Infantry Division, 44, 50, 54-55, 188, ports, 21, 492 190-191, 199, 205, 207, 211-213, 216, 217n, 218, 220, 257, 280-281, 289-290, schools, 546, 556, 563 292, 350, 352 surrender, 393, 400-402, 427-429, 434, 436, 84th Division, 43 438-439, 441, 449-450, 452, 452n, 454, 457, 97th Division, 50 459-460, 470, 475-476, 484-485, 487-488, 118th Division, 542 490, 497, 511, 521, 530, 533-534, 556-558, 63d Brigade, 44, 191 565, 579, 581, 741, 781, 783, 785-786 64th Brigade, 44, 236, 257 transportation facilities, 51, 492, 502, 502n 5th Independent Mixed Brigade, 542, 565, Japanese Units 581 Imperial General Headquarters, 14, 14n, 16-24th Independent Mixed Brigade, 53 22, 39-41, 43, 45, 178, 227, 356-357, 368, 4th Independent Mixed Brigade, 43-45, 50, 392-393, 438-439, 509, 529 53, 55, 142, 189, 205, 211, 220, 251-252, Army, 14, 17-18, 21, 41, 178, 321, 393, 501, 289, 292, 297, 350-352 542, 675, 736, 738, 742n, 755, 756n, 760-1st Specially Established Brigade, 54, 247 761, 763 2d Specially Established Brigade, 54 General Staff, 14n 5th Artillery Command, 45, 54, 106, 203, Chinese Expeditionary Army, 44, 529, 532 207, 213, 289-290, 350 Formosa Army, 18 42d Field Artillery Regiment, 45 Kwantung Army, 43, 527, 529-530 7th Heavy Artillery Regiment, 45, 292, 295 Mongolian Garrison Army, 542 1st Independent Heavy Mortar Regiment, Nakagusuku Wan Fortress, 39n 15th Independent Mixed Regiment, 43-44, North China Area Army, 532, 542, 546, 221, 247, 351-352 557, 568 Infantry Regiments North China Pacification Army, 542 22d, 43, 191, 205-206, 211, 220, 267-268, Southern Area Army, 178n 347, 363 First Army, 542 32d, 43, 206, 211-212, 292-293, 297, 347, Sixth Air Army, 21, 178 Twelfth Army, 542 89th, 43, 206, 211, 220, 260, 269, 351, 363 Seventeenth Area Army, 530 1st Infantry Unit, 43 19th Air Sector Command, 46, 54 2d Infantry Unit, 43-44, 49-50, 55 Thirty-first Army, 454 1st Medium Artillery Regiment, 45

apaneseContinued	Japanese—Continued
Army—Continued	Army—Continued
23d Medium Artillery Regiment, 45	Special Guard Engineer Units
24th Reconnaissance Regiment, 352	502d, 47
23d Shipping Engineer Regiment, 207,	503d, 47
292, 295	504th, 47
26th Shipping Engineer Regiment, 207,	Navy, 14, 18-19, 21, 31, 81, 99, 191, 252, 290,
221	321, 393, 400, 738
11th Shipping Group Headquarters, 54	General Staff, 14n
1st Specially Established Regiment, 54,	Air Fleets
108, 120	First, 21
27th Tank Regiment, 44-45	Third, 21
24th Transportation Regiment, 289	Fifth, 21–22, 178, 207
81st Field Antiaircraft Battalion, 257	Tenth, 21
7th Independent Antitank Battalion, 221	Combined Fleet, 18, 178
100th Independent Heavy Artillery Bat-	First Mobile Fleet, 16
talion, 45	First Naval District, 484
Independent Infantry Battalions	Fourth Fleet, 454
1st, 53, 221	Okinawa Naval Base Force, 46, 54, 55n,
2d, 53, 221	220, 242, 290, 321, 507n
3d, 53	Sea Raiding Squadrons
11th, 44	26th, 207
12th, 44, 191	27th, 207
13th, 44, 191, 352	28th, 207
14th, 44, 191	29th, 207
15th, 44, 257	4th Surface Escort Unit, 46
21st, 44	Special Attack Unit, 100, 106, 177, 227.
22d, 44, 265, 290, 292, 297	See also Kamikazes; Kikusui.
23d, 44, 216, 257	Special Naval Landing Party, 489n.
26th, 53	Fleet, 4, 11, 16, 22, 63, 654, 673
27th, 53	Miscellaneous Units
28th, 53	antitank group, 41, 44–45, 107
29th, 53	Boeitai, 47, 53-54, 120, 132, 141, 175, 220,
272d, 44	350, 357n, 363
273d, 44, 257	
14th Independent Machine Battalion, 216,	coast defense, 47
257	Giretsu (Act of Heroism) Airborne Raid-
Infantry Battalions	ing Force, 227
1st Bn, 1st SpecEstabRegt, 120	Imperial Reservists Association, 47
1/32, 212, 268	Iwao Force, 251n
2d Bn, 1st SpecEstabRegt, 120	labor forces, 53, 122, 191, 530, 770
2/22, 191	local defense units, 47, 80, 120, 174
2/32, 212	midget submarine unit, 46
3d Bn, 1st SpecEstabRegt, 120	Nakagusuku Wan Fortress Artillery Unit,
3d Bn, 2d InfUnit, 217n, 221	39, 45
1st Light Mortar Battalion, 45, 191	Okinawan conscripts, 43, 53, 80, 142, 171
2d Light Mortar Battalion, 45	shipping engineers, 46, 107n, 122, 209-210,
Special Guard Companies	351
223d, 47	suicide sea-raiding squadrons, 46, 53, 56,
224th, 47	81, 103, 106, 209, 220, 351, 380n
225th, 47	suicide swimmers, 81
·	

Japanese—Continued	Kaimon-Dake, 408
Miscellaneous Units—Continued	Kakazu, 188, 194
Tekketsu (Blood and Iron for the Em-	Kakazu Ridge, 190, 193-194
peror Duty Units), 47	Kakibana, 303
Udo Force, 142, 148n, 174	Kaluf, Col John, 557n
volunteer youth groups, 47	Kamikazes, Kamikaze attacks. See als
Java, 3n, 739-740, 786	Kikusui; Special Attack Forces. 26, 100
Jehol Province, 595, 602	107, 157, 177, 178n, 179-181, 185-186, 189
Jessfield Road Jail, 754	190, 196, 207–208, 211, 223–224, 227, 229
Jewell, LtCol Duncan H., 507n	230, 240-241, 274, 278n, 348, 369n, 370
Jichaku, 199, 203, 212	371, 372n, 374, 383, 406, 415, 419, 421, 427
Johnson, Col Byron F., 25; BGen, 552, 576, 600	508n, 665, 671, 673, 675
Johnson, Maj John G., 296	Kaminokawa beach, 408
Johnston Island, 465	Kamiyama Shima, 106n
Joint Assault Signal Companies, 182. See also	Kamizato, 300, 303
Army units; Marine units.	Kanchanburi, 767
Joint Board, 664	Kaniku, 188, 194
Joint Chiefs of Staff, 3n, 4-7, 9, 13, 31, 57, 63,	Kanoya, 226, 496, 507, 508n
76, 82, 84 n , 197, 399–401, 401 n , 402–403,	Kantner, Maj George B., 249
429-430, 432-433, 437, 498, 529, 531, 533,	Kanto Plain, 5, 408
561, 572, 596-597, 659	Karadera, 290, 292, 298, 300
Joint Expeditionary Force, 58, 93, 242, 390,	Kase, Toshikazu, 16
661. See also Task Organizations.	Katchin Peninsula, 125, 127-128, 130, 132, 162
Joint Logistics Committee, 12	172, 176
Joint Mobilization plans, 467	Katsuren Wan (Bay), 125
Joint operations, 481, 485	Kawabe, LtGen Torashiro, 178n
Joint planning, 62-63	Kawada, 140–141, 173–175
Joint staff planners, 7, 62	Kawatana, 501, 505
Joint Staff Study LONGTOM, 399	K-Day, 303
Joint U. S. Military Advisory Group, 573, 633,	Keisan Sho, 106n
641	Keise Shima, 63-64, 67-68, 100, 103, 106, 106n
Joint War Plans Committee, 6-7, 9	107n, 111, 388n
Jones, Maj James L., 104, 162, 164, 167, 381,	Kelley, 1stLt Alfred E. W., 439
388n	Kelley, Capt John W., 439
Jones, BGen Louis R., 548, 553, 567, 599, 606	Kellum, Maj William C., 181
Jungchen, 578	Kenney, Gen George C., 407, 430
Jungle. See Vegetation.	Kerama Retto, 22, 34, 46, 56, 64-67, 73, 91, 96-
Jushin, 15–16	100, 103-104, 106-107, 122, 164, 166, 177
Wadana 26 42 E0 69 164 104 105	180n, 370, 380, 380n, 407
Kadena, 36, 43, 50, 68, 164, 184-185	Kerby, Col Kenneth D., 181
Kadena airfield, 46, 50, 54-55, 117, 120, 158,	Kerman, Maj John R., 316n
158n, 159, 176-177, 184, 190, 228, 274 Kadena Pete, 185, 186n	Kiangsi Province, 526
Kagamisui, 302, 306	Kiangwang, 738, 757
Kagoshima, 406, 408, 427, 493n, 499-500, 507,	Kiaochow Bay, 540, 561, 636
507n, 514	Kijak, SupSgt Henry, 733
Kagoshima Prefecture, 500, 507	Kikai Shima, 196, 347, 378
Kagoshima Wan, 406, 408, 507	Kikusui attacks, 179n, 180, 189, 223, 369n. See
Kahoolawee Island, 673	also Kamikazes.
Kailin Mining Administration, 541, 545, 547,	Kikusui No. 1, 179, 180, 185, 190
552, 563, 585, 590, 599–600, 604, 609, 617, 621, 649	Kikusui No. 2, 186
021, 047	Kikusui No. 5, 208

Krulak, LtCol Victor H., 283, 700; LtGen, Kikusui No. 7, 227, 274 Kikusui No. 8, 370 658nKuba Saki, 68, 128 Kikusui No. 9, 370 Kubiri, 481 Kikusui No. 10, 370 Kubo, 126 Kiland, RAdm Ingolf N., 62, 92, 104, 550 Kuefu Shima, 106n Kimmu Wan, 130. See also Chimu Wan. Kumamoto, 493n, 506-507, 514 King, RAdm Ernest J., 664; Adm, 5-8, 9n, Kumamoto Prefecture, 500, 506 11n, 12, 12n, 13, 56, 653, 660, 660n, 712; FAdm, 3, 394, 402, 403n, 411-414, 424, Kumi Shima, 34, 348, 378n Kunishi, 290, 338, 340-343, 345 432-433, 446 Kunishi Ridge, 290, 333, 337, 338n, 340-345, Kinkaid, Adm Thomas C., 534-535, 555-556, 347, 351, 351n, 354, 356, 358, 362, 388n558, 559n, 561, 563, 569, 574Kinney, 1stLt John R., 758-759 Kunming, 583 Kuomintang, 525-527, 531, 543, 620. See also Kinsman, Cdr Otto, 416 Nationalists; Chinese Central Kitamura, MajGen, 462n Chinese Kiyamu, 289-290, 292, 304, 316, 337, 350, 360, Government. Kurawa, 126 Kure, 94, 419, 509n Kiyamu-Gusuku Ridge, 360-361, 368 Kuribayashi, LtGen Tadamichi, 460, 725 Kiyamu Peninsula 288, 292, 303, 350 Kurile Islands, 17 Kiyan Point, 55 Kuro Shima, 67, 106, 388n Klingman, 1stLt Robert R., 225 Kurume, 502 Knob Hill, 263n, 276 Kusaie, 455, 462 Kobakura, 36 Kushikino, 408 Kobe, 94, 98, 419, 760 Kutaka Shima, 164, 388n Kochi, 206, 211 Koiso, Gen Kuniaki, 17 Kuwan, 198, 203, 207, 209-210 Kokuba, 36, 274, 276, 283-284, 296-297, 299-Kuwanga-Makabe road, 346 Kuwanga Ridge, 345-346, 360 300, 309, 312, 325 Kuyeh, 585, 599, 600, 617 Kokuba Channel, 302 Kwajalein, 70n, 242n, 412, 444, 450, 459, 463-Kokuba estuary, 280, 283, 305, 320 Kokuba hills, 283 464, 464n, 667, 674, 715n, 745, 721Kokuba Gawa, 252, 298-299, 314, 325, 329 Kwantung, 19, 522 Kokumba River, 290 Kwantung Peninsula, 522, 531 Kokumbona, 709 Kyoto, 512, 514, 517 Kokura, 433, 514 Kyushu, 6, 9, 11, 18, 22, 31n, 32, 34, 36, 43, 57, Komesu, 340, 356, 360, 362 98, 100, 178, 226-227, 371-372, 399-400, Komesu Ridge, 362, 368 402-404, 406-409, 418-419, 421-422, 428-Korea, 31, 103, 437, 463, 499-500, 505, 530, 534, 431, 476, 490, 492-493, 493n, 496, 499-501, 551, 553, 672, 760, 769, 778, 783 502n, 505-507, 507n, 508, 508n, 510-511, Korean 514, 517–518, 783, 778, 785 occupation, 476, 533 Kyushu occupation, 492, 517 Occupation Force, 476n Kyushu operation, 402-404 civilians and laborers, 104, 455-456, 499, 499n, 500, 502, 505, 596, 763 Laboehan, 740 Koror, 453 Lake Geneva, 747 Lakehurst, N.J., 705 Koshiki Retto, 407, 507 Koshiwabaru, 408 Lamotrek, 462 Lamson-Scribner, Col Frank H., 631 Kouri Shima, 173 Kowloon, 522, 561 Landing Craft. See also Ships. K-rations, 295, 295n, 326, 328 American, 91, 94, 111, 114, 122, 157-158, 164, 211, 293, 392, 417, 483, 485, 550, Krueger, Gen Walter, 404, 408, 492, 496

310-224 O - 69 - 59

Landing Craft—Continued

Lingayen Gulf, 12, 26, 64, 777

American—Continued Lin-Shou-Ying, 609 551, 553, 555-556, 628, 640, 657, 666-Linsi, 586, 599, 601, 617 668, 724, 786 Lisbon, Portugal, 746 Little, MajGen Louis McC., 655n LCIs (Landing Craft, Infantry), 104, 104n, 357, 361, 553, 668 Little Sugar Loaf, 310-311 LCMs (Landing Craft, Mechanized), 111, Little White House, 708 114-115, 305, 555 Litzenberg, LtCol Homer L. Jr., 699n LCSs (Landing Craft, Support), 208 Litzenberg Board, 699 LCTs (Landing Craft, Tank), 114, 152, Liversedge, LtCol Harry S., 710 305, 311, 550, 553 Loading activities. See also Supplies and LCVPs (Landing Craft Vehicle and Per-Equipment. 27, 95-96, 478, 551, 662 sonnel), 667, 781 Logan Victory, 80n rubber boats, 162, 164, 299, 307, 644, 709, Logistics, 38, 51, 62, 64, 71-75, 167, 120, 129-130, 239-240, 293, 295, 302, 304, 343, 378self-propelled barges, 158, 158n 379, 390-392, 448, 466, 548, 550, 555, 598, Japanese, 207, 209, 739 662, 664-667, 674 Landing forces. See also Army units; Marine London, 434-435, 658n units. 60, 80-81, 467, 560, 656, 658, 661, London, 645 663-664, 667, 669, 781 Longaog, 771 Landing signal officer, 546 Long Island, 418 Langfang, 567, 599 Long March, 526 Lantienchang, 599 LONGTOM Operation, 398 Lantienchang Field, 539, 566 Loomis, Col Francis B., Jr., 66, 71n, 302 Lantz, LtCol William T., 479n Loomis Harbor, 302 Larkin, MajGen Claude A., 552, 560, 566 Loudspeakers, 121, 296 Larsen, MajGen Henry L., 450, 454 Louisville, 559 Larson, LtCol August C., 253n, 356 Lourenco Marques, 734n Laureta, Capt Claro, 771 Louther, LtCol Karl K., 253n L-Day, 57, 64, 66-67, 98, 104, 107, 347, 391 Love Hill, 266, 269-270 Leaflets, leaflet drops, 436, 595 LST 628, 114 League of Nations, 526 LST 884, 109 Leahy, FAdm William D., 400, 403n, 433, 687 Luanhsien, 586, 590 Legation Quarter, 540, 547 Luan River, 590, 599 Legion d'Honneur, 747n Lubeck, 749 Lei-chuang, 599-600 Lejeune, MajGen John A., 654 Luckey, Col Robert B., 116 Lend-Lease supplies, 528 Ludwig, Capt Verle E., 172n, 332n Levy, 457 Lunga Point, 710 Lexington, 479n, 716 Lunga River, 709-710 Leyte, Leyte operation, 5, 8-9, 11-12, 18, 41, Lutai, 599, 617 70, 72, 81, 84, 84n, 85, 92–93, 96, 178, 223, Luzon, Luzon operation, 3, 5-7, 9, 11, 11n, 12-240, 240n, 390, 415, 422, 427, 431 13, 18, 21, 26, 41, 72, 85, 85n, 97, 399, 416, Leyte Gulf, 8, 18, 91, 93 475, 742, 763n, 769, 776-777 Liaotung Peninsula, 569 Liberation, 773, 787, 789. See also Recovered Luzon-Formosa controversy, 9n Allied Military Personnel. Mabuni, 292, 352, 356-357, 364, 368 Lidice, 747n MacArthur, General Douglas. See also Com-Li Huang airstrip, 759 mander in Chief, Army Forces in the Lines of communication, Pacific; Commander in Chief, Southwest American, 169, 548, 584, 594, 603, 607, 608, Pacific Area: Supreme Commander, Allied 631, 649 Powers. 3, 3n, 4-6, 8-9, 11, 11n, 12-13, 25, Japanese, 31, 58, 125, 351

MacArthur, General Douglas-Continued 41, 57, 64, 84, 84n, 177, 372n; General of the Army, 393, 401-403, 403n, 430, 436, 438-439, 463, 470, 475, 476n, 481, 483, 484n, 485, 487, 497-498, 508, 617, 671, 707n, 744, 778, 783 MacGillivray, George C., 696n, 702n Machisi, 273, 275

Machinato, 188, 232, 302

Airfield, 49, 198, 203, 209, 283

MacNulty, LtCol William K., 734

Madaira, 173

Maeda, 198, 205-206, 220

Maeda Escarpment, 197

Mae Shima, 67, 106, 388n

Maeta Saki, 118

Magee, LtCol James C., Jr., 117, 281, 335

Magic Carpet, 463

Magruder, Commo John H., Jr., 460

Magruder, LtCol Marion M., 225, 225n

Majiya, 146, 154

Majuro, 26, 441, 450, 452

Makabe, 290, 340, 352-354, 358, 362-365

Makin, 70n, 242n, 710-711, 744-745

Malakal, 453

Malaria, 740, 757, 767

Malaya, 11, 750, 768

Malnutrition, 452-453, 455, 459, 740-741, 754, 757, 766, 768–769

Maloelap, 455, 462

Manchester, 647

Manchu Dynasty, 521-522, 524, 540

Manchuria, 20, 41, 43-45, 525-526, 530-531, 533, 537, 541, 561, 569-572, 574, 579, 584-585, 590, 594-596, 602, 604, 608, 628, 631-633, 636, 639, 649, 750, 769, 783

Manila, 403, 436, 438, 489n, 497, 533, 743-744, 768-769, 773, 775n, 776-778, 783, 786

Manila Bay, 741, 775

Manila Bay, 715n

Manna, 139-142, 152, 154

Manus, 25, 70n, 95

Mao Tse-tung, 526-527, 532, 609, 632-634, 636, 639, 643-644, 708

Maps and Charts

American, 61, 78-79, 96, 103, 120n, 332n, 625, 719

Japanese, 79, 154, 191, 199, 686

Maguis, 746, 746n, 747. See also French guerrilla activities.

Marcus Island, 452-453, 464

Marcus Island Command, 452

Marianas, 4-5, 8, 14, 16-17, 21-22, 26, 39, 56, 74, 85, 93-95, 98, 159, 162, 166, 240, 411, 429-430, 448-450, 450n, 463, 493n, 624, 639, 666, 672, 690, 722, 724, 783

operation, 5-6, 72, 391, 668, 671, 674, 683,

Surrender Acceptance and Occupation Command, 450

Marine Deputy Chief of Staff, Tenth Army, 62, 83n, 85, 192

Marine units

Air

Aircraft, Fleet Marine Force, Atlantic, 469

Aircraft, Fleet Marine Force, Pacific, 25-26, 74, 228, 372n, 376, 412-413, 441, 448, 469-470, 488, 509, 552, 600, 605-606

Aircraft, Fleet Marine Force, Western Pacific, 623, 629-631, 636, 642-643

Marine Aircraft Wings, Pacific, 412-413 Marine Air Training Command, East Coast, 424

Marine Fleet Air, West Coast, 26, 414, 422, 442, 606

1st Marine Aircraft Wing, 25, 372n, 441, 469-470, 535-536, 550-552, 552n, 560, 563-564, 566, 588, 599, 600, 606, 615-616, 623-624, 629, 716-717

2d Marine Aircraft Wing, 25, 61, 75, 95, 365, 373, 373n, 431, 441, 469-470, 566,716, 786

3d Marine Aircraft Wing, 25-26, 441, 470 4th Marine Aircraft Wing, 25-26, 225n, 230n, 424, 424n, 441, 457, 476

9th Marine Aircraft Wing, 26, 422-423,

Marine Carrier Groups, Aircraft, FMF-Pac, 414-415, 424

Marine Aircraft Group 11, 716

Marine Aircraft Group 12, 566, 588, 595, 599

Marine Aircraft Group 14, 371

Marine Aircraft Group 15, 470

Marine Aircraft Group 21, 509n, 545, 716 Marine Aircraft Group 22, 230, 230n, 370-371, 495, 509

Marine Aircraft Group 24, 470, 566, 588, 595, 599, 606, 613, 615, 621, 624, 642

Marine Aircraft Group 25, 25, 535, 558, 566, 576, 583, 595, 605

Marine Units—Continued	Marine Units—Continued
Air—Continued	Air—Continued
Marine Aircraft Group 31, 95, 95n, 136,	VMF-123, 180, 416, 421
177, 181, 229, 469-470, 488, 490, 495,	VMF-124, 415-416, 418, 716
509	VMF-211, 566, 623-624, 630, 635, 642,
Marine Aircraft Group 32, 560-561, 564,	737–738, 787
566, 576, 577, 605	VMF-213, 415, 417-418
Marine Aircraft Group 33, 93, 95, 136,	VMF-214, 371, 419, 421, 745
177, 373, 374n	VMF-216, 416, 418
Marine Aircraft Group 43, 95	VMF-217, 416, 418
Marine Aircraft Group 62, 423	VMF-218, 371, 566, 624, 630
Marine Aircraft Service Group 48, 415	VMF-221, 180, 416
Marine Aircraft Service Group 51, 414-	VMF-222, 371
415	VMF-224, 95
Marine Base Defense Aircraft Group 48,	VMF-311, 95, 177
414	VMF-312, 95, 152, 154, 225
Marine Carrier Aircraft Group 1, 424,	VMF-314, $320n$, $364n$
426–427	VMF-322, 95, 152, 154
Marine Carrier Aircraft Group 2, 427	VMF-323, 95, 152, 224n, 364n, 374
Marine Carrier Aircraft Group 3, 426, 428	VMF-351, 428
Marine Carrier Aircraft Group 4, 424,	VMF-422, 230n
427–428	VMF-441, 95, 186, 264n, 488
Marine Carrier Aircraft Group 5, 429	VMF-451, 180, 416, 421
Marine Carrier Aircraft Group 6, 429	VMF-452, 419, 421
Marine Ground Control Intercept Squadron	VMF-511, 414
7, 642	VMF-512, 414
Marine Glider Group 71, 713	VMF-513, 414
AWSs, 61, 182, 226, 381, 413, 448	VMF-514, 414
AWS-1, 348	VMF(CVS)-112, 414
AWS-7, 95	VMF(CVS)-321, 429
AWS-8, 95	VMF(CVS)-351, 428
AWS-11, 381	VMF(CVS)-511, 427
HqSqn-1, 551, 558	VMF (CVS) -512, 427
HqSqn-2, 95	VMF(CVS)-513, 428
HqSqn-3, 25	VMF(N) = 533, 225, 225n, 230n, 374, 566,
HqSqn-12, 599	621 VMR/N) 541 566 599 500
HqSqn–22, 230 <i>n</i> HqSqn–24, 588	VMF(N)=541, 566, 588, 599 VMF(N)=40, 191, 274
HqSqn-71, 713	VMF(N) -542, 181, 374 VMF(N) -542, 06, 181, 274
SMS-1, 560	VMF(N)-543, 96, 181, 374
SMS-22, 230n	VML-71, 713
SMS-71, 713	VMO-2, 376, 376 <i>n</i> , 377 <i>n</i>
VMB-612, 373, 373n	VMO-3, 335, 376, 376n, 564, 585, 613, 627
	VMO-6, 376, 376n, 564, 577-578, 606, 616,
VMB-621, 423	618, 621
VMB-622, 423	VMO-7, 89, 335, 377
VMB-623, 423	VMO-351, 414, 414n
VMB-624, 423	VMR–152, 566, 576, 605
VMD-254, 577-578	VMR-153, 566, 576, 605-606, 673-624,
VMF-112, 180, 414, 421	629–630, 636, 632
VMF-113, 230n, 495	VMR=353, 509n
VMF-115, 566, 608, 621	VMR-952, 509n

919

Marine Units-Continued Air-Continued VMSB-231, 716 VMSB-244, 560, 577 VMSB-343, 577-578 VMTB-131, 230n, 331, 331n, 373-374 VMTB-132, 414 VMTB-134, 560, 577, 599, 715, 715n VMTB-143, 414 VMTB-232, 185, 226, 293, 304, 328, 331, 373-374 VMTB-233, 414 VMTB-234, 414 VMTB-454, 414 VMTB(CVS)-132, 428 VMTB(CVS)-143, 327 VMTB(CVS)-144, 429 VMTB(CVS)-233, 427 VMTB(CVS)-234, 428 VMTB(CVS)-454, 429 CASD-1, 427 CASD-2, 427 CASD-3, 428 CASD-4, 428 CASD-5, 429 CASD-6, 429 Ground

Fleet Marine Force, 12n, 23-24, 27, 410, 441-443, 447-448, 450, 464-468, 483, 550, 592, 598, 605, 635, 655-656, 665-667, 677, 679-680, 682-683, 687, 698, 700, 705, 707, 712, 729

Amphibious Corps, Atlantic Fleet, 656 Department of the Pacific, 453-454, 565, 618

Fleet Marine Force, Atlantic, 448, 469
Fleet Marine Force, Pacific, 23-25, 74, 83, 95, 348, 397, 397n, 398-399, 413, 439, 441, 443-444, 444n, 461, 465-466, 468-469, 475-476, 489-490, 506, 571, 579, 598, 605, 620, 637, 647-649, 692, 714
Fleet Marine Force, San Diego Area, 699
Fleet Marine Force, Western Pacific, 624, 628-631, 635, 637-639, 642-644, 650

Marine Garrison Forces, 14th Naval District, 465

Marine Garrison Forces, Pacific, 464n, 465-466, 466n, 618

Marine Forces, China, 534, 597, 604, 606, 616-617, 621

Marine Forces, Tsingtao, 606, 616 Marine Group, Peiping, 567, 599, 612, 617 Marine Units-Continued

Ground—Continued

Marine Supply Service, FMFPac, 391

Marine Training and Replacement Command, 441-442

Service Command, FMFPac, 598, 636, 692 South Pacific Echelon, FMFPac, 391

Troop Training Command, Amphibious Forces, Atlantic Fleet, 581

I Marine Amphibious Corps, 660, 690, 707, 709, 714

III Amphibious Corps, 24-25, 27, 60, 65-68, 72, 79, 80-81, 83n, 86, 88, 90-91, 93,95. 103. 103n. 112. 114-118. 126. 129-130, 132, 134-135, 155, 158-160, 160n, 167, 169, 174-175, 183-184, 188, 195-197, 201n, 214, 216, 220, 235-236, 241, 252, 266, 271, 273, 277-278, 281, 299-300, 302, 302n, 303-305, 330, 345, 350, 358, 362-363, 363n, 364-365, 374-376, 382-383, 387, 388n, 391, 397, 397n, 398, 408, 441, 449, 476n, 533-534, 534n, 535-536, 542-548, 550-552, 553n, 555n, 561,563, 566-567, 569, 571-573, 575-576, 579, 579n, 581-583, 583n, 585-586, 591n, 592-593, 596-598, 600-601, 604-605, 615, 648-649, 694, 725

V Amphibious Corps, 24–25, 27, 104, 162n, 398–399, 404, 408–409, 417, 441, 449, 492–493, 493n, 496, 499–500, 500n, 501–502, 505, 505n, 506–508, 508n, 509, 511–512, 518, 544, 704–705, 707, 721

III Corps Artillery, 68, 88-89, 90n, 117, 123, 136n, 169, 181, 188-189, 199n, 216n, 217-218, 249, 377, 382, 397, 535

III Corps Evacuation Hospital No. 2, 95nII Corps Evacuation Hospital No. 3, 208

III Corps Service Group, 160

III Corps Shore Brigade, 550, 553, 555, 567

1st Marine Division, 24, 49, 60, 63, 66, 68, 74, 79-80, 83n, 84n, 86, 86n, 87, 91, 93, 112, 114-116, 116n, 120-122, 125-126, 128, 128n, 130, 132, 141, 158, 172, 174, 183, 194-195, 197-199, 201n, 202, 206-207, 210-214, 216, 216n, 218, 218n, 221-222, 230-232, 234-235, 238-239, 244, 247, 256, 262-263, 266, 271-273, 277, 281-284, 286, 293, 295, 297, 299, 304, 314, 325, 328, 328n, 330, 332, 344, 346-

```
Marine Units—Continued Ground—Continued
```

1st Marine Division—Continued
347, 351, 353, 354n, 356, 358, 361, 363,
376-377, 380, 383-384, 385n, 386, 389,
391, 397, 441, 468, 517n, 535, 547, 550553, 557, 557n, 560, 564, 567-568, 574575, 575n, 583-585, 588-589, 596, 599600, 605-606, 613-617, 621-625, 627,
631, 635, 642-643, 650, 656, 659-660,
662-663, 680-682, 686, 686n, 691, 693,
695-696, 701, 703, 706, 708-709, 716,
718, 720, 723, 725, 727

2d Marine Division, 23-24, 62, 65, 67, 72, 74, 84, 88-90, 95, 107, 109, 195-196, 347-348, 378n, 397, 408-409, 441, 492-493, 496, 500-501, 505n, 506-507, 509, 511-512, 514, 517, 517n, 616, 680, 682

3d Marine Division, 23-24, 398, 408-409, 441, 456, 460, 468, 492, 493n, 535, 670, 698, 705-706, 711, 719

4th Marine Division, 24, 398, 441, 468, 535, 699, 705, 721, 729

5th Marine Division, 24, 397n, 398, 408-409, 441, 492-493, 495-497, 499-502, 505, 505n, 506, 509, 511, 512n, 705, 707

6th Marine Division, 24, 27, 60, 66, 68, 74, 79, 79n, 83n, 88, 93, 101, 114-115, 117-118, 120, 126, 128–130, 132, 134, 134n. 135-136, 138, 138n, 141-142, 149, 151, 154-155, 158, 160, 166, 171-173, 173n, 174, 176n, 183, 197, 214, 216, 218, 222, 223n, 230-231, 233-235, 244, 247, 249-252, 254, 256, 271, 275-276, 280, 284, 296-297, 299-300, 302, 302n, 303-304, 307-308, 310-311, 318, 320, 323-325, 330, 344-346, 356, 357n, 360, 361n, 363, 368, 376, 380, 384, 385n, 387, 389, 391,397, 438, 441, 476, 487, 487n, 488-490, 514, 535, 545, 547, 552, 558-561, 563-565, 567–568, 575, 578, 580–581, 584, 592, 596, 598-600, 616, 685, 695, 712, 725

1st Provisional Marine Brigade, 88, 468-469, 469n, 487n, 624, 631, 638-639, 642, 712

3d Marine Brigade, 599, 605-606, 616, 710 1st Field Service Command, 74 2d Field Service Command, 74

Fleet Landing Force, 438-439, 476, 481, 485, 487-488

Marine Units—Continued Ground—Continued

1st Marines, 68, 91, 116, 130, 195, 199, 201-204, 209, 212, 214, 216-218, 218n, 220, 220n, 221, 231, 234-235, 239, 257, 262, 264, 266, 269, 277, 282, 287, 325-326, 329, 331-332, 340-343, 368, 388n, 550, 556, 558, 567-568, 583, 599, 608, 612, 617, 621-622, 624, 635, 637, 643, 683

2d Marines, 496, 506-507, 512-514, 517 3d Marines, 635, 637, 640, 642-645, 647, 711

4th Marines, 68, 88, 112, 115, 117-118, 120, 120n, 126, 129-130, 132, 134-135, 138, 141-142, 144, 146, 148-152, 154, 174, 235, 252-254, 254n, 256n, 271, 273, 275-276, 280, 283, 302, 305, 307-308, 310-312, 314-316, 318, 320-321, 356, 358, 360, 360n, 361, 363, 438, 441, 476, 478, 478n, 479, 483, 485, 487-488, 489n, 490, 543, 565, 593, 598, 606, 608, 616, 618, 711-712, 731, 733-734, 740-741, 744, 765, 768, 770, 778

5th Marines, 68, 112, 116-117, 125, 128, 130, 173, 199, 202-203, 211-212, 214, 216, 218, 218n, 219-220, 220n, 221, 234, 239, 253, 257, 259-260, 262, 264, 266, 277, 282, 284, 286-287, 296-297, 300, 303-304, 326, 326n, 344, 354, 354n, 358, 388n, 550, 558, 567, 599, 617, 622, 624, 627, 709

627, 709
6th Marines, 272, 496, 505n, 506, 512
7th Marines, 68, 112, 115-117, 120n, 125127, 130, 134, 171, 173-174, 176, 203,
210, 212, 214n, 218, 218n, 220, 220n, 221,
231-233, 235-236, 239, 259n, 261, 265n,
299, 304, 308, 311, 325-326, 329-333,
337, 339-344, 347, 351n, 353, 362-363,
388n, 548, 553, 556, 556n, 575-576, 586,
588, 590-591, 600, 610, 617, 621, 647, 696
8th Marines, 90, 347-348, 353, 353n, 354,
354n, 358, 360-363, 388n, 397, 506-507,

9th Marines, 639-642, 644, 711

10th Marines, 506, 512, 514

512, 514, 517

11th Marines, 87, 89, 90n, 116-118, 123, 125, 189, 189n, 194-195, 195n, 199, 199n, 216, 330, 333, 376n, 383, 385n, 550, 556-557, 599, 613, 617, 621

Marine Units—Continued	Marine Units-Continued
Ground—Continued	Ground—Continued
12th Marines, 89	Antiaircraft Artillery Battalions
13th Marines, 495, 505, 511-512	2d, 95n, 183, 690
15th Marines, 88-89, 90n, 117, 136, 149-	5th, 183, 690
150, 216, 308, 563	8th, 183-184, 690
	9th, 95n, 183, 690
21st Marines, 456–457, 460, 468	16th, 183
22d Marines, 68, 88, 112, 115, 117–118,	Armored Amphibian Battalions
126, 129, 129 <i>n</i> , 132, 134, 138, 172, 173 <i>n</i> ,	1st, 136, 149, 397
174, 218–219, 222, 230–231, 234–235, 237, 245, 247–249, 252–253, 253 <i>n</i> , 254, 276,	3d, 210
283–284, 296, 299, 304, 311, 314–315,	Barrage Balloon Squadrons 1st, 712
318, 320–321, 323, 344–346, 353, 356,	2d, 712
360, 363n, 388n, 563, 565, 598	3d, 712
24th Marines, 699	5th, 712
•	6th, 712
26th Marines, 454, 495, 505, 505n, 506	Corps Artillery Battalions
27th Marines, 495, 512, 683	1st 155mm Howitzer, 188, 216
28th Marines, 495, 501, 505-506, 512	3d 155mm Howitzer, 89, 188, 216, 216n
29th Marines, 68, 91, 115, 117, 129-130,	6th 155mm Howitzer, 89, 188, 216
134-135, 138 , $138n$, $139-142$, 144 , 146 ,	7th 155mm Gun, 136n, 149, 216
149, 151, 154, 174, 235, 237–238, 247, 249,	8th 155mm Gun, 89, 188, 216
251–252, 280, 283–284, 296, 302, 307,	9th 155mm Gun, 188, 216
309–310, 312, 314, 318, 320–321, 323,	Defense Battalions
323n, 361 , 363 , $559-560$, 563 , 565 , 580	1st, 737
1st Marine Parachute Regiment, 706	3d, 688
1st Marine Raider Regiment, 710-711	6th, 690
2d Marine Raider Regiment (Provisional),	51st, 688–689 52d, 688
711, 714	Divisional Artillery Battalions
7th Service Regiment, 550-551, 567, 598, 606, 616, 624-625, 627-628, 630-631	1/11, 123, 189, 189 <i>n</i> , 218 <i>n</i> , 385 <i>n</i> , 599, 612–613
4th Base Depot, 74, 391	1/15, 172, 478n
7th Field Depot, 95n	2/11, 189, 194, 216n, 218n, 599, 612, 638, 642
5th Field Service Depot, 478	2/15, 144, 576
1st Provisional Antiaircraft Artillery	3/10, 506
Group, 83-84, 274, 456	3/11, 189 , 194 , $318n$, 600 , 621
2d Provisional Antiaircraft Artillery	3/12, 616
Group, 456	4/11, 189, 621
2d Provisional Combat Service Group	4/15, 173, 254n, 598
(Light), 640, 642-643	Engineer Battalions
2d Provisional Field Artillery Group, 89,	1st Separate, 95n, 598, 606
136, 136n, 216, 216n	6th, 120, 128, 135, 139, 172, 219, 222- 223, 223n, 230, 273, 275, 283, 478n
Amphibian Tractor Battalions	Headquarters Battalions
4th, 302n, 478	FMFPac, 628
9th, 302n	FMFWesPac, 643
Amphibious Reconnaissance Battalion	HQMC, 678
(FMF), 67, 104, 106n, 162, 164, 167, 173,	IIIAC, 605–606
$303,\ 378n,\ 381,\ 388$	111AO, 000-000

```
Marine Units-Continued
                                                  Marine Units-Continued
  Ground-Continued
                                                    Ground-Continued
    Infantry Battalions
                                                      Infantry Battalions-Continued
      1st Separate, 708, 741
                                                        2/5, 128, 128n, 199, 202, 204, 216-217,
      1/1, 117, 125, 128, 198, 201–203, 203n,
                                                          221, 232, 257, 259-262, 264, 297, 303-
        209-211, 214n, 219-220, 220n, 222,
                                                          304, 326-327, 342, 344-345, 358, 361-
        222n, 238-239, 262, 265, 287, 295, 325-
                                                          364, 567, 599, 708-709
        326, 328, 331, 333, 335, 342, 621, 624,
                                                        2/6, 512, 516
        628
                                                        2/7, 116, 120n, 127, 130, 171, 203, 210,
      1/2, 507
                                                          214, 214n, 221, 232, 234, 236, 238,
      1/3, 460-461, 468, 643-644, 647, 718
                                                          239n, 262, 299, 329-330, 332n, 337,
      1/4, 120, 126, 132, 134, 144–146, 148–
                                                          339-345, 548, 553, 555, 590-591, 600,
        152, 154, 174, 254, 271, 273, 275-276,
                                                          610
        280, 283, 305-306, 309, 311, 314, 316,
                                                        2/8, 348, 353, 358
        318, 320, 323, 361, 363, 483, 485, 487,
                                                        2/21, 456-457, 460, 468
        489, 598, 711
                                                        2/22, 115, 129, 141, 234-235, 237-238,
      1/5, 112, 116, 128, 204, 217, 220-221,
                                                          245, 247, 276, 280, 280n, 283-284, 296,
        257, 264-265, 282, 284, 286-287, 297
                                                          314-316, 318, 356, 363, 579, 598
        299, 303-304, 353-354, 358, 361-363,
                                                        2/26, 454, 506, 707
        599, 617, 619, 625, 627-628, 708
                                                        2/27, 502-503, 512
      1/6, 514
                                                        2/28, 495
      1/7, 120n, 127, 130, 171, 203, 220n, 221,
                                                        2/29, 138-140, 146, 152, 154, 245, 247,
        232-234, 236, 238, 239n, 259-262, 332-
                                                          249-252, 252n, 283, 307, 309-310, 312,
        333, 337, 339-340, 343-344, 381, 548,
                                                          320, 323, 578, 598
        552, 556, 556n, 570, 600, 610, 621, 647,
                                                        3/1, 125, 130, 173n, 174, 198, 201–202,
        648, 709
                                                          204, 212, 216-217, 219, 222, 231, 234-
      1/8, 348, 353, 507
                                                          235, 239, 257, 262-263, 265-266, 281-
                                                          282, 286-287, 293, 325-328, 331, 342,
      1/9, 644
                                                          723
      1/22, 115, 129, 140, 146, 149-152, 154,
                                                        3/2, 109, 496, 507
        173, 173n, 174-175, 218-219, 222, 222n,
                                                        3/3, 686
        223, 231, 233, 235, 245, 247-249, 251,
                                                        3/4, 112, 118, 120, 126, 134–135, 141–
        283-284, 296, 308, 315, 318, 330, 345-
                                                          142, 144-146, 149-152, 154, 174-175,
        347
                                                          252-254, 254n, 256, 271, 273, 275, 280,
      1/26, 512n
                                                          283, 307-309, 311-312, 314-315, 318,
      1/27, 495, 502, 505
                                                          320-321, 323, 356, 360-361, 363, 464,
      1/29, 88, 115, 117–118, 126, 129, 129n,
                                                          483, 485, 487-489, 598, 616, 618, 624,
        138-140, 142, 146, 151, 238, 247-250,
                                                          629, 635, 711, 775
        275-276, 280n, 283-284,
                                   296,
                                                        3/5, 116, 128, 164, 172, 199, 202, 204,
        323n, 360-361, 363, 575-576, 588, 599
                                                          218, 220, 220n, 221, 232, 252, 257, 273,
      2d Separate, 709
                                                          275, 284, 299, 303-305, 342, 342n, 345,
      2/1, 117, 125, 128, 174, 203-204, 210,
                                                          358, 361–362, 364, 567
        216-217, 219, 231, 234-235, 239, 257,
                                                        3/6,514
        263, 263n, 264-265, 281-282, 295, 328,
                                                        3/7, 116, 127, 127n, 128, 130, 171, 173,
        330-333, 335, 341-342, 599, 624, 629,
                                                          203, 212, 220, 220n, 221, 232, 236,
        631, 635
                                                          260-262, 299, 327n, 328-332, 339, 344-
     2/2,507
                                                          347, 358, 548, 553, 555, 555n, 590, 708
     2/4, 68, 115, 132, 134–135, 144–145, 148–
                                                        3/8, 348, 353, 358
        152, 154, 174, 247, 252–253, 256, 271,
                                                       3/22, 129, 140, 142, 144, 146, 154, 174-
        273, 275–276, 280, 283, 302, 305–307,
                                                          175, 218-219, 222, 233-234, 237, 245,
        312, 315, 318, 320, 323, 360-361, 363,
                                                          247-249, 275, 280, 284, 296, 311, 314-
        483-484, 489, 598, 711
                                                          316, 318, 320, 345-346, 598
```

Marine Units—Continued	Marine Units—Continued
Ground—Continued	Ground—Continued
	3d DUKW Company, 551
Infantry Battalions—Continued	Joint Assault Signal Companies, 25, 375,
3/24, 698	375n, 383, 383n, 657
3/26, 495, 512n	Medical companies, 467, 598-599, 692, 729
3/28, 502	
3/29, 138–142, 144–146, 148–150, 152,	11th Military Police Company (Provisional), 453
154, 234–235, 238, 245, 247–250, 283–	Reconnaissance Companies
284, 307, 309–310, 312, 323, 323 <i>n</i>	1st, 125, 127, 210, 304, 329, 624, 694
7th Separate, 441	
Medical Battalions, 623-624, 728	6th, 118, 132, 134, 136n, 140, 173, 247, 272, 275-276, 278, 299, 305, 307, 323,
3d, 616	360, 388 <i>n</i> , 563
6th, 478n, 563	3d Island Base Headquarters, 453
Military Police Battalions	Landing Force Air Support Control Units
1st, 550	LFASCU-1, 95n, 96, 181, 375, 378
1st Provisional, 95n	LFASCU-2, 96, 193, 375
5th Provisional, 464	LFASCU-3, 96, 181, 375
8th Provisional, 464	
Motor Transport Battalions	Marine Air Base, Iwakuni, 509n
6th, 283n, 478n	Marine Air Base, Omura, 509, 517n
11th, 550, 598 Parachute Battalions	Marine Barracks Guam, 465, 466n
1st, 698, 705, 708	Kwajalein, $464n$, $466n$
2d, 700, 705–706	Marcus, 453
3d, 706	New River, N. C., 680
4th, 706	Olongapo, 741
Pioneer Battalions	Peiping, 547n
1st, 548, 552, 567, 624, 628, 665	Peleliu, 466n
5th, 500	Saipan, 464, 466
6th, 478n	Sangley Point, Philippine Islands, 464
Raider Battalions	Sumay, Guam, 734
1st, 698, 700, 707 <i>n</i> , 708–710	Naval Air Facility, Honolulu, T. H., 466n
2d, 698, 707, 709-711, 744	Naval Air Stations
3d, 710-711	Barber's Point, Oahu, 466n
4th, 710	Ford Island, Pearl Harbor, 466n
2d Replacement Battalion, 682	Johnston Island, 466n
Replacement Drafts	Kahului, Maui, 466n
55th, 345n	Kaneohe Bay, Oahu, 466n
57th, 281	Naval Ammunition Depot, Oahu, 466n
59th, 281	Naval Base, Pearl Harbor, 465, 466n Naval Operating Bases
62d, 345n	Midway Island, 466n
63d, 281	Okinawa, 466n
12th Service Battalion, 598, 606, 616, 628,	Subic Bay, P. I., 466n
635, 640	Marine Camp, Ainoura, 506
Tank Battalions	Marine Corps Air Facility, St. Thomas, V.I.,
1st, 114, 195, 198, 201, 201n, 259-260,	448
339, 621, 693, 703, 703n, 722	Marine Corps Air Stations, 448, 465, 651
5th, 495, 503, 506	Cherry Point, N.C., 26, 442, 469-470, 642,
6th, 114, 126, 222n, 248, 253, 306, 478n	681
6th Assault Signal Company, 478n	Eagle Mountain Lake, Texas, 713

Marine Corps Air Stations-Continued McBridge, BGen Robert B., Jr., 506 El Centro, Calif., 26, 421, 429n, 681 McCain, VAdm John S., 96-97 El Toro, Calif., 429n, 681 McCaulley, Maj Edwin F., 733, 734n Miramar, Calif., 442 McGovern, Commo John B., 62 Mojave, Calif., 26, 424, 429n, 681 McLish, LtCol Ernest E., 771 Santa Barbara, Calif., 415, 424, 681 McMillin, Capt George J., 734 Marine Corps Base Depot, Norfolk, Va., 441 McMorris, VAdm Charles H., 373n Marine Detachments McQueen, Col John C., 323 Commander, Naval Forces, Philippines, 464, Medal of Honor, 371, 707, 712, 716, 729-730, 745. See also Awards and Decorations. Fita-Fita Guard, Samoa, 466n Medeera, 290, 352, 356-357, 362-363, 368 Fleet Activities, Yokosuka, 444n, 466n Medical Activities Truk, 466n American, 23-25, 40, 73, 77, 85, 123, 141, USS Houston, 739-740, 767-768 149n, 150, 160n, 175, 208, 231, 256, 261, USS Missouri, 439 271, 273, 297, 304, 309n, 325, 332, 335, 345, Marine Detachments (Provisional) 353, 369, 377, 511, 535, 550, 556, 580, 663, Commander, Philippine Sea Frontier, 444n, 689, 691, 726-729, 737, 769 Japanese, 49, 290, 292, 363, 556*n*, 760 Eniwetok, 444n, 459, 464n Medina, 771 Peleliu, 454, 464 Megee, Col Vernon E., 62, 181, 375, 375n, 376, Samar, 44n, 464 415, 417; Gen, 193n Truk, 457 Meka, 298 Marcus Island, 466n Meteorological data, 64 Wake, 459, 464n Metzger, BGen Louis, 476n, 481n, 484n, 485n Marine's Hymn, 557, 759 Mezado, 339, 344, 345n, 346 Marine Legation Guard, Tientsin, 731 Mezado Ridge, 289, 338, 341-343, 345, 351, 353, Marine Corp Recruit Depots 356, 388nParris Island, S. C., 442, 448, 682 Micronesia, 654 San Diego, Calif., 442, 445, 680, 682 Midway, 26, 470, 690, 709, 716, 763 Marine Corps Schools, Quantico, Va., 441, 447, Military government, 58, 76-77, 92, 121-122, 467, 655, 689, 699-700, 724 348, 378-380, 456, 497-498, 507n. See also Marine ships detachments, 23, 439, 447-448, Civil affairs. 467, 489, 496, 647, 739 Military Police, 77, 220n, 464, 500, 565, 663, Marshall, Maj David E., 417 692. See also Army units; Marine Units. Marshall, Gen George C., 11n, 402, 432, 508; Mille Atoll, 450, 452, 455 General of the Army, 573-574, 585, 593-594, Miller, LtCol John C., Jr., 116, 172 596-598, 600-606, 608, 614, 616, 618-620, 622, Miller, Maj Lyle H., 654 712; Secretary of State, 627n, 632 Millington, LtCol William A., 415-417; BGen, Marshalls, 4, 26, 95, 240, 450, 452, 654, 673, 416n690, 704n, 724, 745 Milne Bay, 70n Marshalls-Gilberts Area, 449-450, 463 Minamata, 406 Marshalls Operations, 4n Minami, 188 Mason, Col Arthur T., 217, 217n, 219, 221, Minami Daito, 97 262-263, 282, 282n, 295, 327, 327n, 328 Minami-Uebaru foothills, 206 Massachusetts, 479n Minatoga, 51n, 66, 109, 205 Matanikau River, 709 Minatoga beaches, 51, 54-55, 98, 100, 107, 109, Matsuzaki, 408 112Maui, 24, 398, 441, 468, 493, 535 Mindanao, 4, 6, 9, 11n, 441, 535-536, 769, 771-McAlister, LtCol Francis M., 160n 772McAlister, 1stLt John A., 758-759 Mindoro, 773 McBrayer, 1stLt James D., 758-759 Ming Dynasty, 32

Minna Shima, 388n Munda, 718 Missouri, 438-439, 452, 479, 479n, 483-484, Munich, 749 488, 781 Munn, Col John C., 95, 181, 488 Mitchell, MajGen Ralph J., 25, 372n, 412 Murray, VAdm George D., 450, 454 Mitscher, VAdm Marc A., 16, 60, 97-98, 415-Murray, LtCol James C., Jr., 117, 220n 419 Myers, Maj Thomas J., 115, 129, 150, 245, Mitsushima, 765 245n, 699Miura Peninsula, 438-439, 481 Nagahama, 118 Miyagusuku, 198, 201-203 Naganna Shima, 106n Miyake, Maj Tadao, 41 Nagano, MajGen Eiji, 542, 565, 581n, 607, 608n Miyako Jima, 45, 197, 378, 398 Nagaru Maru, 744 Miyakonojo, 507 Nagasaki, 428, 433, 436, 492-493, 493n, 495-Miyazaki, 408, 493n, 501, 507n, 514496, 500–501, 503, 506–507, 514, 786 Miyazaki Prefecture, 500, 507, 517 Nagasaki Prefecture, 500, 505-506 Mizell, LtCol Maxwell H., 602 Nagato, 483, 485 Moen, 455 Nago, 37, 50, 135, 138-139, 160, 173 Moji, 499, 502, 778 Nago Wan, 136, 142, 172, 184, 241 Mongolia, 537 Nagoya, 18, 98, 418 Monterey, 479n Nagusuku, 360n Montford Point, N. C., 689 Naha, 34, 36-39, 46, 50, 75, 96, 106n, 176n, 205, Montgomery, Col Edward A., 371 207, 232-236, 248, 251, 271, 271n, 274, 276, Moore, Sgt Balthazar, 757 278, 280, 284, 292, 296, 299, 305, 307, 309, 381 Moore, RAdm Charles J., 662 Naha Canal, 302, 388n Moore, MajGen James T., 25, 228, 376, 534, Naha City Command, 283n 552nNaha Estuary, 252, 323 Moosburg, 749 Naha Harbor, 299, 300, 307, 312, 323 Moreau, LtCol Jean W., 115, 126, 129, 139, Naha-Yonabaru highway, 270, 300, 368 146, 248 Naha-Yonabaru valley, 54, 205, 270, 274, 293n, Moran, LtCol Sherwood F., 544n 298 Mori, VAdm Kunizo, 461 Naiki, Lt Hisakichi, 745 Morotai, 4, 40, 452 Nakadomori, 126, 129n, 134, 136 Mortlake, 455 Nakagusuku Wan, 51, 75, 81, 128, 162, 166, Moscow, 431n 241, 270 Motobu Peninsula, 34, 46, 50, 55, 69, 132, 135-Nakama, 132, 188, 218n, 220n 136, 138-140, 142, 144, 152, 154-155, 166, Nakama Valley, 351 169, 171-173, 173n, 174-175, 184, 379-380, Nakanishi, 198, 202 384, 397, 551, 725 Nakaoshi, 136, 138, 172-173 Motor transport Nakasoni, 139 American, 25, 77, 84n, 123, 159-160, 392, Namoluk, 455 467, 500, 576, 599, 623-624, 643, 664, 667, Namur, 95 692–693, 695. See also Army units; Nanashino, 43 Marine units; Vehicles. Nanking, 526-527, 533, 541, 609, 623n, 629-632, Japanese, 44 640, 642, 644-645, 758-759 Moulmein, 766 Nansei Shoto, 18, 31, 34, 37, 39, 39n, 56, 58 Mou Ting Fang, Gen, 568 Nan Yuan Field, 539, 547, 566, 588, 599 Mt. McKinley, 493 Naoetsu, 785 Mugikura, LtGen Shunsaburo, 454 Napalm, 26, 148, 154, 167, 201, 218, 260, 263, Mukden, 439, 530, 572, 584, 636, 783 364n, 374, 417, 703-704, 704n Mukue Gawa, 331-332, 332n, 333 Napunja, 127, 130 Mulcahy, MajGen Francis P., 25, 60-61, 69, 75,

Narashido, 138

Nasipit, 772

95, 176, 180–181, 185, 372, 372n Muncie, LtCol John D., 117n

Nationalist China, 528, 531-532, 648-649. See also Chinese Central Government.	Navy Units—Continued Fleet Air Wing 1, 373, 373n, 639, 643
	Transport Divisions, 93, 478, 550-551, 558
National Security Act of 1947, 466	560
Natives, 121, 173, 348, 361, 378n. See also	Transport Division 60, 478
Chamorros; Okinawans.	Amphibious Group 2, 704
Nauru, 462, 455	Amphibious Group 7, 550
Naval	Fleet Flagship Group, 438
Air Base, Marcus, 453	Group Pacific 13, 550, 556, 567, 628
Air Station, Lakehurst, N.J., 705	Mine Group One, 98
blockades, 20, 32, 81, 400–402, 433, 763n	Acorn 52, 456
Forces, Ryukyus, 62	Destroyer Squadron 52, 98
gunfire, 32, 39, 55, 57, 60, 63, 65-67, 87, 90-	Naval Construction Battalions (Seabees)
91, 98–100, 102–103, 103 <i>n</i> , 104, 106, 109,	32n, 72, 158, 166, 176, 454, 535, 556, 692
111-112, 135-136, 140, 144-147, 152, 152n,	
155, 164, 167, 176, 190, 192–193, 202, 211,	692n, 694
213, 216, 218, 220, 222, 231-232, 238, 242,	29th, 456
245, 247, 259–260, 265, 274, 277–278, 296,	32d, 599
305, 311, 326, 341, 343-345, 348, 352, 369,	58th, 128
374, 375n, 377, 382-384, 390, 417, 461,	96th, 599, 606
478n, 483, 561, 635, 645, 666, 669–670, 672–	Transport Squadrons, 90, 93, 493, 495, 563
674, 717, 721, 774	15, 95
Occupation Force, 535	17, 551–552, 555, 561
Operating Base, Ryukyus, 378	24, 560–561
Navy Cross, 707, 729-730, 747n. See also	VC-7, 715n
Awards and Decorations.	Underwater Demolition Flotilla, 99
Navy Department, 605	Underwater demolition teams, 99, 102, 102n
Annex, 678	104, 106, 164, 167, 657
Navy Units. See also Task Organizations.	Group Able, 99–100
Civil Engineer Corps, 691	Group Baker, 99-100
Transportation Service, 448	Nazis, 218, 589, 749
Asiatic Fleet, 540	Negro Marines, 688
Atlantic Fleet, 664	Nelson, Capt Albin F., 603
Pacific Fleet, 448	Nemoto, LtGen Hiroshi, 542
Third Fleet, 229n, 280, 404, 404n, 406-407,	Neuffer, Maj Robert P., 248, 283n
409, 415–416, 422, 431, 438, 475–476, 478–	Neuse River, N.C., 680
479, 483–484, 488, 781, 786	New Britain, 4, 87, 665, 686, 696, 716, 720
Fifth Fleet, 16, 57, 60, 64, 114n, 280, 354n,	operation, 86
404, 404n, 406–407, 416, 419, 421, 428, 490,	New Caledonia, 65, 717
492, 786	New Delhi, 757
Seventh Fleet, 533-534, 544, 561, 565, 569,	New Georgia, 70n, 88, 410, 489n, 706, 711, 719
574, 580, 582, 604, 606–607, 614n, 616,	Occupation Force, 711
623n, 628, 673	operation, 700, 710, 718
Support Aircraft, Pacific Fleet, 671	New Guinea, 4, 659n, 763
Amphibious Force, Atlantic Fleet, 708	New Hebrides, 25, 86, 95
Amphibious Force, South Pacific, 660	New Ireland, 4, $659n$
Amphibious Support Force, 99	Newman, 560-561
Fleet Naval Landing Force, 483	New Navy Building, 678
Naval Forces, Western Pacific, 628, 634, 648	New Orleans, 277
Submarine Force, Pacific Fleet, 20, 97	New Orleans, La., 667
Battleship Division 7, 476	New River, N. C., 680-682, 702, 705, 713
Carrier Division 27, 441	New York, 188, 277

New York, N.Y., 76, 94, 421 Ocean, 455, 462 New Zealand, 86n, 87, 662-663, 706, 719 Oceanside, Calif., 680 Nicaragua, 645, 697-698, 708 OCTAGON Conference 9, 400-401 Night illumination, 136, 184, 209, 237, 254, 338, Office of Strategic Services (OSS), 731, 746-590 747, 769 Niigata, 433 Ofuna, 745 Niland, Calif., 680 Ogasawara Gunto, 460 Nimitz, Adm Chester W., 3n, 4, 6, 8-9, 9n, O'Halloran, LtCol James S., 183-184 11, 11n, 12-13, 31, 56-58, 62, 64-65, 76, 82, Ohka, 186n 195-196, 354n, 369, 372n, 373n, 399, 401-Oita, 493n, 500, 503, 507n, 514402; FAdm, 97, 97n, 403, 403n, 411-414, Occupation Force, 506 430, 436-437, 446, 475-476, 484, 484n, 487, Prefecture, 502, 506, 514, 517 533-534, 544, 660n, 707n. See also Com-Okamura, Gen Yasuji, 529 mander in Chief, Pacific Fleet; Com-O'Keefe, 1stLt Jerry J., 374n mander in Chief, Pacific Ocean Areas. Okinawa, 9, 11-13, 18-19, 21-22, 25, 27, 31-32, Nimmer, BGen David I., 89, 102, 123, 216, 382 32n, 34, 36-39, 41, 43-46, 48, 56-58, 60-63, Nishibaru, 194 63n, 64-65, 65n, 66-67, 70, 72-73, 75-78, Nishikoku, 300, 303-304 78n, 80-82, 85, 85n, 87-100, 102-104, 106-Nishi Omote-Jima, 39n 107, 109, 117, 123n, 177, 179, 240, 390, 393, Nitta Maru, 738 407, 410, 416, 418, 421, 427-430, 438, 441, Nobeoka, 406 463, 470, 475-476, 484, 487n, 488, 495-496, Noble, Maj Alfred H., 655; BGen, 618, 624 509, 535, 545, 551-552, 558, 560-561, 566, 576-577, 581, 591, 598, 621, 624, 648, 653, No Man's Valley, 340 664-666, 670-675, 683, 685, 691, 694-695, Nomoi, 455 Norfolk, Va., 441, 517, 616 703, 703n, 705, 712, 714-715, 722-725, 783, 786, 789 Normandy, 15, 60n, 653 North Borneo, 402 agriculture, 36-38 North Carolina, 479n beaches, 72, 80, 85 North China, 468, 490, 500, 521-522, 524, 527, cities, 36-38, 87 532-537, 539-546, 550-552, 567-567, 571coast, 56, 66, 80, 125 572, 574-576, 578-579, 582-583, 588-589, government, 32, 34, 38 592-593, 595, 597-598, 601-602, 604-605, history, 32, 37–38 607-608, 615, 618, 621, 623, 627, 632, 637population, 36-37, 43, 53, 77, 87, 121-122, 640, 643, 648–649, 708, 732, 758, 783 141, 164, 172, 175, 251, 312, 508 Northeast China Command, 584-585, 588 tombs, 233, 262, 267, 273, 296 villages, 36–37, 87 Northern Attack Force, 60, 93-95, 108, 166. Okinawa Gunto, 34, 46, 79, 185 See also Task Organizations. Oklahoma City, 479n Northern Solomons, 666, 719 Oldendorf, VAdm Jesse B., 60n Northern Tractor Flotilla, 93-94 Olongapo, 776 North Korea, 530 OLYMPIC Operation, 399, 402-404, 404n, Notogawa, 779 406-407, 408n, 409, 429, 429n, 430-432, Noumea, New Caledonia, 660, 686, 706, 708-476, 502n, 508n, 685 710, 712 Omori, 781 Oahu, 25, 70, 83, 93, 95, 441, 621 Omura, 495, 500, 506, 509, 517, 517n Obara, Capt Yoshio, 745 Omura airfield, 373, 428 Oberbayern, 749 Onaga, 206, 211 Oboe Hill, 266, 268-269 110 Meter Hill, 263, 263n, 264-265, 268-269, 281-282 Observers, 102, 159, 250, 704 Onna, 132, 134, 169 Occupation forces, 463, 490, 510, 529n, 561, 582 Truk & Central Caroline Islands, 457 Onna Take, 380

Pacific War, 3, 5, 11, 14, 449, 530, 653, 658, Ono Yama, 302-303, 305, 307-308, 310 666-667, 670, 674, 676-677, 684, 690, 694, Onslow Beach, N.C., 656 717, 723, 725, 730, 744 Open Door Policy, 522 Operation Plan 712, 654 Pagan, 428, 455 Pakanbaru, 768 Operation Spring-Em, 781 Palaus, 6, 8, 16, 26, 87, 94, 96, 98, 159, 240, Ora, 135, 138, 141, 174 240n, 449-450, 452n, 453-455, 505, 505n, Oradour-sur-Vayres, 747 Order of the British Empire, 747n. See also 654, 690, 724 Palau Occupation Unit, 450 Awards and Decorations. Order of Battle Palawan, 772-774 American, 23, 71, 207, 478, 594, 608, 639, Palmyra Island, 465 779, 695-696, 717 Pan American Airways, 459 Japanese, 18, 20, 44-47, 50-51, 53-54, 56, Panamint, 91 68-69, 78-81, 90, 97, 107, 121, 125, 130-Parachute troops. See also Marine units. 131, 142, 148, 152, 191, 205, 213, 221, 230, American, 692-694, 698, 705-707, 709, 711 250, 251n, 252, 266, 268, 274, 312, 530, 542-Japanese, 126 543, 675, 685 Parmelee, Col Perry O., 61 Ordnance. See Supplies and equipment. Parris Island, S.C., 680-681, 702, 712-713. See also Marine Corps Recruit Depot, Parris Oroku airfield, 55, 66, 307-308 Island. Pasadena, 479n landing, 302n, 303, 305, 314 Mura, 309, 309n, 310, 312, 314, 320-321, 323Patrols Peninsula, 34, 36, 46, 54-55, 66, 290, 292, American, 99, 117, 122, 125-126, 129-130, 299-300, 302-304, 307-308, 310, 312, 314, 132, 134, 136, 141-142, 146, 149, 151, 154, 320, 323-325, 330, 344, 350-351, 360, 388n171, 174-175, 175n, 192, 198, 201, 204n, Orote Peninsula, 734 219, 222, 233, 271, 273-274, 276, 278, 293, Ortiz, Maj Peter J., 746, 746n, 747, 747n, 749 298-299, 303, 315, 325, 332, 339-340, 362, Oryoku Maru, 775-776 380-381, 500, 563, 567, 610, 612, 624, 686 Osaka, 8, 98, 512, 734, 736, 738n, 760, 765, 779, Japanese, 128 785-786 Pavuvu, 24, 70, 74, 86-88, 93, 389, 397 Osumi, 34, 507 Paymaster Department, HQMC, 678 Ota, RAdm Minoru, 46, 54-55, 205, 207, 390, Peale Island, 459 292, 297, 310, 312, 314, 316, 321, 330 Pearl Harbor, 6, 61n, 63, 66, 80, 92, 94, 96, 97n, Ouki, 188, 190 370, 372n, 398, 412, 418, 422, 427-428, 449, Outer Mongolia, 531 528, 577, 600, 605, 647, 658, 673-675, 679, OVERLORD Operation, 60n 682, 691, 703n, 710, 716, 718, 744, 749 Owsley, Maj Roy, 439 Conference, 8, 12 Oyama, 206-207, 209 Peck, Maj DeWitt, 655; MajGen, 397n, 551, 555n, 556, 558n, 567n, 568, 568n, 575n, Ozark, 478 583n, 584, 584n, 586, 586n, 600, 606, 655n, Ozato, 50, 332-333, 345n 659,660nOzato Hills, 270, 272, 251 Peiping (Peking), 524-527, 532, 536, 539-540, Pace, Maj Nat M., 144, 172; LtCol, 144n 542-547, 547n, 548, 550, 556, 558, 558n. Pacific Islands, 444, 530, 576, 582, 698 566-568, 572, 575, 575n, 576, 579, 583, 483n, 585, 588, 591, 594-594, 599-600, 602-Pacific Ocean, 3n, 7, 11, 13, 15-16, 23-25, 34, 60, 67, 70-71, 78, 93, 98-99, 188, 441, 443, 604, 606-609, 612-613, 615, 617, 622, 624, 627, 637, 639, 641, 649, 731-732, 760, 783 475, 653-654, 657, 662, 665-667, 669, 672, 674-676, 679-680, 686, 691, 698, 702, 707, Peiping-Mukden Railroad, 541-542, 547-548, 567-568, 570, 574-575, 584-585, 588, 591, 713, 716, 788 Pacific Ocean Areas, 3n, 6, 60, 84n, 399, 441, 452, 465 Peiping-Tientsin road, 558, 610, 613

Peiping Union Medical College, 595 Portland, 454 Peitaiho, 556, 556n, 570, 576, 590, 599-600, 607, Ports, 70, 72, 75, 406, 499, 540, 545, 553, 569, 610, 617, 621, 628 597 Peleliu, 4, 40, 48, 87, 158-159, 242n, 450, Portugese nationals, 503 453, 464, 505, 512n, 675, 683, 701, 704, 714, Poshan, 582 722–723, 727 Post, BGen Elwyn D., 353 Island Command, 452n, 453 Pots and Pans, 678-679, 700. See also Divioperation, 4n, 5, 8, 63, 72, 86, 89, 232, 232n sion of Plans and Policies, HQMC. Penglai, 577-578 Potsdam, 432 Pentagon, 687 Potsdam Conference, 403, 433-434 Penzoll, LtCol August F., Jr., 183 Potsdam Declaration, 434, 436, 462 People's Liberation Army, 609 Powell, 1stLt Robert J., 125, 127 Pepper, LtCol Robert H., 688 Percival, LtGen Arthur E., 439 President Harrison, 731 Perry, Commo Matthew C., 32, 461 Pressley, Col Orin K., 602 Perth, 739-740 Preston, 140 Pescadores, 11, 416, 522 Price, MajGen Charles F. B., 707 Pfeiffer, BGen Omar T., 628, 631; MajGen, Princeton University, 92 660n, 667nPrisoner of War Information Bureau, HQMC, Philadelphia, Pa., 503 750 Philippine Islands, 4-5, 9, 9n, 11n, 12, 17-19, Prisoners of War 25, 41, 45-46, 70, 83-84, 91, 98, 129, 177-Allied, 77-78, 122, 131, 310, 450, 452, 453n, 178, 178n, 223, 389, 392, 401-402, 407, 422, 461, 492, 502, 518, 533, 566, 686, 731, 733-429-430, 437, 463, 476, 493, 496, 670, 674, 734, 736, 736n, 737-738, 738n, 739, 739n, 676, 712, 718, 733, 741, 744, 750, 763n, 740-745, 749-755, 756n, 757-758, 760-761, 765, 768–769, 771–773, 775, 778, 788 761n, 762, 764-781, 783, 785-789 Philippines operation, 57, 94, 476, 671 Australian, 428, 763 Photographs, 78-80, 97, 138. See also Air British, 484, 749, 763-764 activities; Maps and charts. Chinese, 499 Picardi, Maj Robert J., 456 Commonwealth, 783 Pickett, BGen Harry K., 465 Corregidor, 742, 744, 769 Pingtu, 577-578 Dutch, 763 Pioneers, 467, 551, 692, 692n, 694. See also Filipinos, 770 Marine Units. Guam Marines, 736, 750, 760-762, 765, 779 Pistol Pete, 186 Indians, 453 Pittsburgh, 421 Indonesians, 760 Planning Javanese, 453 American, 3-9, 11-14, 21, 24, 31-32, 57, 61n, North China Marines, 731-733, 750-752, 760 63-65, 65n, 66, 68-71, 78, 81, 95-96, 100, Wake prisoners, 737-738, 738n, 750, 785 102, 106-107, 114, 131, 158n, 164, 166, Prisoner of War Camps 177, 196–197, 244, 298, 338, 347, 399, 460, American, 454 464, 492, 530, 534, 545, 654, 657, 662, 728 German, 756-757 Japanese, 21, 39, 50, 100, 103, 178, 206-107, Marlag-Milag Nord, 747 188, 191, 197 Westertimke (Tarmstadt Oest), 747 Point Cruz, 709 Japanese, 175, 439, 484, 492, 503, 547, 734, 737–739, 743–746, 748, 750, 753–754, Point discharge system, 442, 591-592. See also Demobilization. 756, 760, 763-767, 769-770, 773-774, Political Consultative Conference, 573, 601 778-781, 783, 785, 787-788 Bicycle Camp, 740, 763-764 Ponape, 455, 462 Bilibid Prison, 743-744, 769, 775, 778 Pontoon bridge, 310. See also Bridges. Cabanatuan #1, 744, 769 Port Arthur, 522

Prisoner of War Camps-Continued Quartermaster Department, HQMC, 678 Japanese-Continued Quebec Conference, 9, 400 Cabanatuan #2, 744 Quincy, 479n Cabanatuan #3, 744, 722 Qui Nhon, 20 Quonset huts, 591, 591n Davao, 769-770, 775 Formosa, 499 Rabaul, 659n, 665, 676, 715-716, 718, 745, 781 Hirohata, 761-762, 774 Radar, 61, 89, 99, 118, 140, 141n, 182-184, 186, Hokkaido, 760, 785 208, 223, 226, 228, 232, 274, 345, 381, 424, Karenko, 768 657, 668 Kiangwan, 753-758, 760 Radio Tokvo. 157, 434 Mukden, 769 Radio towers, 284, 296 Omori Camp 8, 745, 784 Raider battalions, 660, 694, 698-699, 705, 707-Osaka Camp 1, 760-762, 779 710, 710n, 711. See also Marine units. Puerto Princesa, 772 Railroads, 203, 231-232, 249, 259, 296, 300, Santo Tomas, 778 522, 539, 541-542, 547-548, 551, 565-566, Tarlac, 744 574, 577, 585-586, 588, 590-591, 599-600, Woosung, 751 602, 617, 649, 766, 768 5 Kilometer, 760 Railway guards, 567-568, 575-576, 580, 582-25 Kilometer, 766 584, 586, 588-591, 591n, 609, 614-618, 635 26 Kilometer, 766 RAMPS (Recovered Allied Military Person-30 Kilometer, 767 nel), 484, 488, 490, 492, 496, 779, 781, 786, 40 Kilometer, 766 789. See also Prisoners of War. 100 Kilometer, 768 Randolph, 479n Prisoner of War Rangoon, 766 escapes, escapees, 731, 749, 752n, 755-756, Rations. See Supplies and Equipment. 758-759, 766, 770-771, 774, 779 Rawlings, VAdm Sir H. Bernard, 60, 100, 479 evacuation, 490, 786 rescue, 427, 484n, 767, 779, 781 Reconnaissance activities, 80, 85, 100, 102, 104, guards, 579, 648-649, 740, 757-759, 762, 765-106, 118, 126, 130, 132, 135, 164, 201, 219, 767, 769, 773, 775-776, 779, 787 234, 273, 280, 298, 329, 710. See also Japanese, 104, 121, 132, 296, 398, 323-324, Patrols. 357, 357n, 360n, 361, 361n, 368-369, 676. Reconnaissance units American, 91, 126, 127n, 135, 140, 276, 299, Propaganda, 107, 121, 256, 338, 357n, 543 302, 467, 505, 558, 628, 694. See also Army Prospective CG, Occupation Forces Truk & units; Marine units. Central Carolines, 455 Japanese, 44 Prospective Island Commander, Truk, 455 Red Cross, 583, 583n, 753, 757, 772. See also Provisional Government of the French Re-International Red Cross. public, 439 Reef formations, 67, 234, 241. See also Coral Provost Marshal General of the Army, 750 Formations. Rehearsals, 89, 90-91, 93, 389, 719. See also Psychological warfare, 338, 357, 361 Training. Puerto Princesa, 741, 772-774 Reifsnider, RAdm Lawrence F., 60, 91, 166, Puget Sound, 429 348; VAdm, 152n Puluwat, 455 Reinforcements Pusan, 760 American, 231, 271, 339, 364, 481 Putnam, Maj Paul A., 738; BGen, 737n Japanese, 20 Pyle, Ernie, 169n Rendova, 642-643 Quantico, Va., 441, 446, 606, 655, 680-681, 689-Repatriation activities, 450, 452, 456, 461, 463, 690, 699, 705, 712, 716, 723. See also 499-500, 502, 505, 512, 514, 517-518, 533, Marine Corps Schools. 561, 565, 568, 571-572, 574, 576-577, 579-

INDEX Repatriation activities—Continued 582, 584-585, 593, 595-597, 600, 607-608, 648, 732-733, 734n, 775, 786 Replacements American, 24, 27, 85-86, 88, 90, 149n, 160, 219, 237, 281-282, 345, 369, 389-390, 398, 409, 450, 468, 511, 517n, 615, 635, 680, 682-684 Japanese, 20, 220 Repose, 645 Republic of China, 434, 436, 439, 525-526, 594. See also Chinese Central Government. Reusser, Capt Kenneth L., 225 Revolutionary Army, 525-526 Rhone Valley, 746 Richardson, LtGen Robert C., Jr., 354n Rineer, Capt Francis D., 220n Risler, Sgt Jack R., 746-747 Rivers, 68, 219, 222, 235, 271, 273, 275n, 284, 299, 323, 329, 332, 539, 551, 599, 709 Rixey, Col Presley M., 450, 460-462; BGen, Roads, 36, 72, 86n, 87, 122-123, 126, 129, 134-135, 139, 142, 144, 149n, 155, 158, 160, 169, 171, 203, 221-222, 242n, 268-271, 274, 278, 282, 288-289, 304, 308, 310, 316, 325-326, 331, 333, 338, 346, 379, 536-537, 577, 599 Robb, LtCol William O., 139 Roberts, Maj Edwin S., Jr., 416 Roberts, Col Harold C., 253, 253n, 316, 353, 356 Robertson, Walter S., 594 Robinson, BGen Ray A., 501-502 Rockaway, N.Y. 712 Rockey, MajGen Keller E., 24, 55, 397n, 534-536, 544-546, 550-553, 557-559, 561, 563, 563n, 565, 569-571, 573-574, 576, 578-579, 582-583, 586, 589, 589n, 600, 601n, 604-606, 608, 613, 616, 618, 622, 649; LtGen 57n, 529n, 534n, 535n, 547n, 552n, 553n, 559n, 569n, 583n, 597n, 616n, 622nRogers, Col Ford O., 25; BGen, 450, 453, 452n; MajGen, 61n, 427n, 452n, 453n

Rogers, BGen William W., 508n; MajGen,

Roosevelt, President Franklin D., 3, 8-9, 12, 141, 400-402, 403n, 431, 431n, 528-529,

Roi-Namur, 95, 95n, 242n, 713, 721-722

531, 698, 707–708, 713, 779

Roosevelt, Maj James, 709-710

Roth, Maj Martin C., 116; LtCol, 202n Rowell, MajGen Ross E., 412 Royal Marines, 439, 479, 487, 749. See also British forces. Rubber pontoons, 307 Rupertus, MajGen William H., 720, 723, 723n Russell Islands, 24, 74, 391, 412, 710 Russia. See Soviet Union; Union of Soviet Socialist Republics. Russian Concession, 556 Russo-Japanese War, 41, 531 Ryukyu Islands, 7, 9, 11n, 12-13, 17, 21-22, 31-32, 34, 37-40, 57-58, 64, 76, 93, 96-99, 177-178, 225n, 280, 347, 371-372, 378, 393, 402, 418, 430, 452, 462, 499 Ryukyus Area Command, 369, 373 TAF, Ryukyus Command, 372-373 Sabol, LtCol Stephen V., 117, 173n, 263, 265n Sabotage, 172, 176, 559, 764-766 Saddle & Parker Island groups, 428 Saga, 493n, 500, 502, 512, 514 Saga Prefecture, 502, 505, 512 Sagami Wan, 438, 483, 488 Saidor, 4 Saigon, 416, 767-768 Saipan, 4, 7, 7n, 16-18, 23-24, 48, 67, 70, 70n, 71-72, 84, 86, 90, 94-95, 95n, 96, 122, 195, 240, 242n, 347-348, 376n, 393, 397, 411-412, 428, 441, 461, 464, 493, 496, 560, 674-675, 683, 714, 721-723, 734, 745 operation, 88, 729 Sakaibara, RAdm Shigematsu, 457, 459, 738 Sackett, Maj Paul F., 120 Sakhalin, 531 Sakishima Gunto, 34, 97, 100, 197, 371, 398, 416, 427 Salerno Bay, 429 Salerno, Italy, 669 Salzman, Col Elmer H., 550 Samar, 5 Samoa, 708, 712 Samurai, 338n, 356, 367, 370, 581, 788 Sanderson, BGen Lawson H. M., 457, 606, 615 San Diego, 483-484, 487 San Diego, Calif., 26, 414, 427-428, 442, 512, 512n, 628, 648, 680-682, 706, 709, 714 Sandino, Augusto, 697

Ross, LtCol Richard F., Jr., 220n, 265, 295,

326 - 327

Rota, 428, 454-455

493n, 500n, 506n

Senior Officer Present Afloat, 99n, 241 San Fernando, La Unio, 777 San Fernando, Pampanga, 777 Senzaki, 499, 502, 514 San Francisco, 6, 12, 518n Seoul, 437, 534 Sangamon, 208 Serang, 739-740, 763 Service and supply activities. See also Army San Jacinto, 479n units; Logistics; Marine units; Supply San Juan, 484 San Pedro, Calif., 647 and Equipment. American, 11, 24, 74, 84, 160, 210, 242n, 467, San Pedro, Bay, Calif., 8 550, 598-599, 616, 621, 624, 636, 657, 692, Santa Barbara, Calif., 415, 429n Santa Cruz Islands, 659n 692n, 693, 695Japanese, 46, 53, 116, 120-121, 220, 251, 542 Santa Fe, 94, 98 Santee, Calif., 680 Sesoko Island, 173, 388n Santiago, 653 Settle, Radm Thomas G. W., 558-559 Santo Domingo, 654 SEXTANT, 3-4, 7, 9, 400 Sasebo, Japan, 493, 493n, 495-496, 499-500, Shana Wan, 140 500n, 501-503, 505, 505n, 506-507, 508n, Shanghai, 32, 399, 428, 526, 530, 533-534, 539-509, 512, 514, 517 541, 543, 545, 552, 561, 566, 572, 574, 576, Naval Air Station, 503n 582-583, 585, 595, 597, 609, 618, 621-622, Sashiki, 293 624, 629-630, 640-642, 644-645, 647, 675, 698, 731, 733-734, 738, 740, 750, 752n, 754-Satsudo, 32 Savo Island, 708 755, 757-758, 778 Savory, Frederick Arthur, 461 Shanhaikuan, 570-571, 584 Savory, Nathaniel, 461 Shansi, 542 SCAJAP (Shipping Control Administration, Shantung, 537, 541-542, 544-545, 547, 560-561, Japan), 596, 607 564, 574-575, 577-578, 582, 584-585, 593, Scaling operations, 85 596, 598, 60, 608, 631–632, 636, 639, 647, SCAP General Order, No. 1, 436-437 Scheme of maneuver, 67-68, 314, 330 Peninsula, 522, 530, 540-541, 546, 564, 577, Schick, BGen Lawrence E., 63, 365 630 Schilt, BGen Christian F., 453 Province, 522, 759 Schmidt, MajGen Harry, 24, 398-399, 408, 493, University, 563 496, 512, 699 Shapley, LtCol Alan, 711; Col, 112, 115, 118, Schneider, SSgt Loren O., 733 129, 134-135, 144-145, 174-176, 254, 275, Schneider, Col Merlin F., 112, 115, 175, 249, 280, 283, 302, 306, 309, 311, 314, 356, 360 253nShawnee, Okla., 713 Schofield Barracks, 66 Sheetz, BGen Josef R., 189, 189n, 194 Scouts, 118, 140, 162, 164, 167, 173, 272, 275-Shelburne, LtCol Charles W., 112, 286 276, 283, 299, 692. See also Patrols; Re-Shensi City, 632 connaissance activities. Shepherd, MajGen Lemuel C., Jr., 24, 60, 88, Scout-snipers, 694 115, 117, 120, 126, 129, 135, 138, 140, 142, Seabees. See Navy units. 142n, 144, 154-155, 169, 173, 173n, 214, Seattle, Washington, 390 218, 234-236, 247, 252, 256, 273, 275, 283, Seawalls, 112, 222, 302, 307-308, 315, 332 297, 299-300, 302, 314, 320, 323-324, 330, Sechibara, 501 344, 350, 356, 361, 363, 386, 391, 397, 476, Secretary of State, 620 559-561, 561n, 563-565, 575-577, 579, 581, Secretary of the Navy, 3, 394, 410, 442, 447, 581n, 584, 607; Gen, 24n, 68, 115, 136n, 615, 622, 653, 688, 725 152n, 223n, 245nSegi Point, 711 Sherman, RAdm Forrest P., 8, 12, 196, 412, Seitetsu Steel Mills, 736 534 Senaga Shima, 311, 323 Shibushi, 408 Sendai, 404, 406, 408 Shichina, 274, 284, 297, 299

933

Shigemitsu, Foreign Minister Mamouri, 439 Ships-Continued Shikoku, 31n, 95, 407, 418, 431, 492, 734, 783 American—Continued LSTs (Landing Ships, Tank), 72-73, 93-Shimajiri, 50 94, 96, 104, 111, 114, 114n, 158-159, 162, Shimizu, 503 166, 169, 180n, 239-241, 272, 390, 450, Shimonoseki, 5, 493, 499, 502 463, 478, 493, 500, 507, 552, 558, 560, Shimonoseki-Moji Occupation Group, 502 578, 580, 583-584, 596-597, 603, 607, Shinagawa, 781 657, 668, 729 Shindawaku, 325-326, 328, 331, 342 LST(H)s (Hospital Landing Ships), 73, Shinzato, 281, 293 158, 729 Shipping losses LSVs (Landing Ships, Vehicle), 478 American, 100, 179, 208 minelayers, 208 Japanese, 15-17 minesweepers, 60, 98, 102n, 104, 162, 208, Ships. See also Landing Craft. 406, 428, 483, 492, 534, 656 American, 13, 21, 46, 57, 64, 70-74, 76-77, patrol craft, 60, 179, 211, 233-234, 553 81, 83, 93-95, 97, 99-100, 104, 109, 135radar pickets, 99, 177, 179, 181, 186, 208n, 136, 162, 162n, 177–178, 180, 186, 210, 224, 348, 484 224, 240, 240n, 382, 450, 462-463, 479, repair ships, 668 532-534, 560-561, 569-570, 575, 596submarines, 21, 41, 43, 58, 80, 97, 180, 597, 600, 607, 657, 662, 664-665, 667, 709-710, 744, 765, 771, 774, 778 669, 716 tenders, 643 transports, 21, 60, 70-72, 93-96, 103, 109, ammunition ships, 250 amphibious command ships, 164, 166, 447-123, 157, 162, 179–180, 196, 239, 243, 448, 561, 648, 657, 669-670 347, 390-391, 438, 444, 447-448, 467, 478-479, 479n, 484, 488, 493, 495-496, battleships, 16, 94, 104, 111, 192-193, 209, 211, 305, 384, 467, 476, 479, 479n, 674 506, 512, 517, 535, 545, 551-553, 556, 558, 560, 563, 579, 585, 640, 647, 656-657, cargo vessels, 72, 95, 123, 158, 162, 180n, 478, 551, 582, 640 662, 666, 684, 728 carriers, 16, 26-27, 91, 94, 97-98, 100, 128, tugs, 545 178, 406, 410-419, 421-422, 424, 426-Japanese, 20-21, 53, 58, 64, 94, 97, 107, 180, 427, 467, 476, 479, 479n, 674 400, 450, 484, 580, 596, 739, 741 cruisers, 16, 94, 98, 104, 111, 192-193, 209, battleships, 180 305, 384, 467, 479, 479n, 483, 496, 534, cargo vessels, 97, 776 647-648 carriers, 16, 22 destroyer escorts, 225, 427, 454, 479n, 552, cruisers, 776 destroyers, 22, 776 merchant ships, 20, 463, 580, 584, 596 destroyer minesweepers, 99 destroyers, 99, 104, 111, 192-193, 208-209, minesweepers, 483, 508 224, 228-229, 305, 384, 483, 495-496, motor torpedo boats, 56, 100 submarines, 56, 63-64, 76, 81, 107, 745 534, 672 destroyer transports, 99, 106, 162, 164, suicide boats, 53, 102 167, 228, 488, 493, 495, 640, 781 tankers, 463 escort carriers, 26, 95, 177, 411, 414-415, transports, 97, 463, 739-740, 768-769 422-428, 428n, 441, 448, 468, 642, 657, Ship-to-shore movement, 159, 728 Shisler, LtCol Clair W., 275, 296, 316 hospital ships, 73, 73n, 243, 668, 729, 781, Shoals, 106n 786 Shofner, Capt Austin C., 770-772; LtCol, 220n, Liberty ships, 493, 596 326, 327n, 328, 333 LSDs (landing ships, dock), 111, 478 Sho-Go operations, 18 LSMs (Landing ships, medium), 72, 93, Shore fire control parties, 375n, 670, 673. See 104n, 114, 208, 228, 493, 551-553, 555, also Air activities; Naval gunfire. 628, 647

Shore party activities. See also Beach party activities. 27, 112n, 157-160, 160n, 184, 240-241, 389, 478n, 548, 637, 663-664, 670, 683, 728 Shore-to-shore operations, 12, 69, 304-305 Short, Commo Edwin T., 560-561, 563 Shuri, 36, 38, 40, 49-51, 54-55, 169, 188-190, 194-196, 205, 211-212, 216n, 220, 231-234, 238, 240-241, 244, 247, 250, 252-254, 256-257, 263-270, 272, 274, 276-278, 280-282, 286-289, 292-293, 293n, 297-298, 300, 325, 327, 331, 350, 388, 393 Castle, 206, 264, 284, 286-287, 293, 295, 427 defense systems, 54, 192, 198, 205, 214, 219, 230, 232, 236-237, 244, 261, 268, 288-290, 293, 384-393. See also Defenses.

Shutts, Sgt Kenneth A., 128n

Siberia, 530, 541, 608

Silver Star, 729. See also Awards and decorations.

Silverthorn, Col Merwin H., 66, 66n; BGen, 83n, 397n; LtGen, 354n, 363n

Simpson, Commo Rodger W., 781 Singapore, 439, 764, 767-765, 786 Sino-Japanese War, 34, 522, 708 Siskin, Chaplain Edgar E., 727 Sitkoh Bay, 95 Smith, Maj Bernard L., 712

Smith, LtCol Harry O., Jr., 183

Smith, MajGen Holland M., 656, 664; LtGen 23, 197n, 397n, 412n; Gen, 24n, 411, 657, 661, 674, 721

Smith, 1stSgt Nathan A., 733

Smith, BGen Oliver P., 62, 155, 155n, 175n, 365, 468; Gen, 62, 66-67, 84n, 85, 90, 175n, 259n, 271n, 353, 680n

Smoke screens

American, 111-112, 179, 182, 201-203, 221-222, 236-238, 248, 259, 314, 332, 339, 341, 354, 358, 362

Japanese, 341, 374

Snedeker, Col Edward W., 112, 116, 127, 127n,
130, 220, 236, 238, 259, 262, 299, 337, 337n,
338; BGen, 120n, 127n, 130n, 132n, 329n,
332n, 340n; LtGen, 36n, 339n, 351n

Sobe, 116, 125, 208

Soerabaja, 763n

Soida, 508n

Solomon Islands, 4, 67, 74, 84n, 93, 129, 410-411, 659n, 665, 667, 690, 711, 716, 718, 763

South China, 11, 84, 97, 522, 524, 526-527, 534-535, 544, 603, 644

South China Sea, 18, 416

South Dakota, 479n

Southeast Asia, 3n, 31, 779

Southeast Asia Command, 354

Southern Attack Force, 60, 93, 108

Southern Landing Force, 85, 96 Southern Marianas, 6, 8 Southern Tractor Flotilla, 96

South Field, 599, 624

South Korea, 530, 534

South Pacific, 4, 71, 84-85, 87, 180n, 331, 412, 659, 665-666, 710, 729

South Pacific Combat Air Transport Command, 25. See also MAG-25, Marine Air Units.

South Seas Government, 455 South Siak River, 768

Southwest Pacific, 5, 20, 60, 71, 429

Southwest Pacific Area, 3n, 9, 12, 401, 430, 659, 703, 720

Soviet Far East General Army, 530 Soviet occupation, 569, 571, 584, 604 Soviet Union, 431, 434, 436, 525, 531, 569, 584,

603, 632-633. See also Union of Soviet Socialist Republics.

Spaatz, Gen Carl A., 430, 433, 436

Spaniards, 455

Spanish-American War, 503, 653

Special Operations Executive, 746n

Special Weapons Battalion, 692-693, 702. See also Marine units.

Special Weapons Group, 689. See also Marine units.

Speckman, LtCol Peter J., 183n Springfield, 479n

Spruance, Adm Raymond A., 6, 11, 16, 24, 57-58, 97, 100, 226, 242, 280, 404, 406, 416, 419, 421, 492, 493n, 509, 658, 661, 674
Spurlock, Maj Lyman D., 699; LtCol 456

Staging areas, 24, 67, 92-93, 662, 707

Stalin, Marshal Josef, 399, 431, 431n, 432, 434, 530-531

Star Spangled Banner, 759

State-War-Navy Coordinating Committee, 433 St. Cezaire, 748

Steman, Col Louis H., 426n

Stent, Col Howard N., 454

Stewart, PFC Charles, Jr., 754-755

Stilwell, LtGen Joseph W., 368-369, 373n, 393, 430, 528-529, 529n, 533; Gen, 354, 786

Supplies and equipment—Continued Stimson, Secretary of War Henry L., 432 American—Continued St. Louis, 521 cargo parachutes, 329, 374, 783, 785 St. Nicholas Point, 739, 763n Stockades, 118, 121-122, 172, 333, 361, 380. cargo slings, 489 See also Prisoner of War Camps. clothing, 75, 551-552, 576, 601 communications, 595, 705 Stockholm, 434, 436 construction, 157, 166, 318 Stolley, MSgt Fred, 765 dumps and storage, 74, 144, 149n, 157-Story, Cpl Jerold, 752n, 754-755 158, 160, 172, 175, 180n, 184, 192, 208, St. Paul, 647 240-241, 256, 271-272, 325, 331, 379, Straits of Malacca, 768 541, 551, 567, 576, 618, 625, 627, 664 Straits of Shimonoseki, 501 early-warning equipment, 208 Strategy electronic, 226 American, 5-9, 11, 17, 70, 399 equipment, 72-76, 111, 136, 557, 479, 551, Japanese, 13-14, 17, 206 583, 657, 678 Stratemeyer, Gen George C., 535, 555-556, 559, explosives, 102, 218, 296, 701, 720, 724 Stretcher bearers, 150, 287, 329, 365n. food and rations, 74, 86n, 128, 130, 196, 234, 262, 275, 293, 295, 295n, 304, 326, also Medical activities. 330-331, 339, 342, 344, 551, 553, 555, Strike Command, Commander Air Solomons, 591, 601, 742, 761-762, 769, 775 fuel and lubricants, 74-75, 103, 158n, 228, St. Thomas, Virgin Islands, 448 241, 379, 419, 426, 541, 551, 555, 565, Stuart, LtCol Arthur J., 114, 703n 606, 703, 716 Stuart, Ambassador John Leighton, 639–641 gas masks, 697 Subic Bay, 740, 776 Sugar Loaf Hill, 237-238, 244-245, 247-252. heavy equipment, 551 helmets, 697 254, 266, 269-270, 725 Sugawara, LtGen Michio, 178n maintenance, 65nmedical, 234, 275, 293, 331n, 339, 769, 777 Sulu Sea, 773 ordnance, 705 Sumatra, 3n, 786 sound-ranging equipment, 185nSumay, Guam, 734 spare parts, 716 Sunabe, 50 stretchers, 150 Sunda Straits, 740 T-6 flotation equipment, 111n, 114 Sun Yat-sen, 524-526 water, 74, 128, 149n, 150-151, 172, 175, Supplies and equipment. See also Ammunition; Logistics; Shore Party Activities. 234, 293, 295, 297, 331n, 742 American, 65, 65n, 70-76, 90, 103, 118, 122ammunition, 152, 288-289, 557, 581, 632 123, 128, 130-132, 134-135, 141, 149n, 150, 152, 157, 159, 160n, 166, 171, 172n, clothing, 152 dumps, 139, 152, 174, 193, 231, 251, 503, 180n, 231, 234-235, 237, 240-242, 256, 261, 270-275, 277, 282, 293, 295, 297, 710, 744 302-304, 309, 342, 382, 391-392, 481, equipment, 139, 152, 312, 557, 581, 596 512, 528, 551, 553, 555, 560, 565, 567, food and rations, 152, 709, 743, 763 fuel and lubricants, 51, 65 602, 640, 654, 657, 663-664, 678, 723, medical, 289 762 ammunition, 150, 192, 240, 242, 250, 267, ordnance, 151 signal, 511 293, 295, 297, 579n, 625 supplies, 53, 65, 98, 139, 289, 312, 557, 596 aviation, 74-75, 705 Support Air Direction net, 383, 671 barge cranes, 157-158, 241 Supreme Commander for the Allied Powers belts, 697 (SCAP), 393, 436, 439, 488, 490, 492bridging material, 219 493, 497-498, 500, 506, 508, 786. See cargo, 73, 95, 104, 122, 158-159, 162n, 240, 240n, 390, 550-551, 555, 558, 560, 576 also Gen MacArthur.

Surf, 91, 109, 164	Tactics—Continued
Suzuki, MajGen Shigeji, 43, 289	American—Continued
Swatow, 416	diversion, 51n, 97
Swedish Government, 436	double envelopment, 196, 253, 287, 310
Swedish Legation, 781	engineer-infantry teams, 386
Swedish Minister, 434	feint landing, 64, 67, 90, 107, 109, 259, 347
Swiss Consulate, 753	fire and manuever, 142, 199, 329
Swiss diplomatic channels, 732, 755	flanking maneuver, 236
Swiss government, 436, 732-733, 739n	frontal attack, 146
Swiss Legation, 781	harassing and interdiction fire, 68, 189n
Swiss nationals, 503	216, 218n, 277-278
•	infiltration, 332
Swordfish, 80	jungle warfare, 697-698, 700, 718-720
Szechwan Province, 528	mopping up, 85, 155, 199n, 210, 231, 247, 344, 362
Tables of Allowance (T/A), 478	night attacks, 86, 190, 267, 269, 271, 337,
Tables of Equipment, Marine Corps, 692, 696,	337n, 338, 341, 387–388, 388n
701–702	penetration, 199, 201, 219, 256, 268, 290
Tables of Organization, Marine Corps, 470,	358
478, 635, 663–664, 689, 691–692, 693 <i>n</i> ,	search-and-kill missions, 718
694–696, 698, 711	skirmish line, 171, 323
D-Series, 693, 695, 702, 717	sniping, 320
E-Series, 693, 695–696, 698, 704	supporting arms coordination, 68, 86n, 144
F-Series, 467, 693–696, 698, 702, 704	151, 182, 238, 249, 259, 261, 265, 267,
G-Series, 353n, 384, 467-468, 598, 693-696,	286, 330, 335, 344, 351–352, 384, 386
702, 714	669, 673, 719, 721–722, 724–726
Air, 606, 717	tank-infantry assault, 132, 141, 217, 235-
Ground, 444, 635, 688–689, 691, 695–696,	236, 239, 247, 249, 251, 261, 264–265,
700	268, 270, 288, 299, 306, 312, 320, 333
Tachibana, LtGen Yosio, 460-462	337, 345, 354, 362, 364, 386–388, 718,
Tactics	721–723, 725–726
American	Japanese
airborne operation, 484	airborne attack, 81, 87, 126, 274
amphibious raid, 65, 97, 706, 709-710, 744,	ambush, 125, 138n, 142, 145, 171, 174
772	banzai attack, 118, 151, 245, 393
armor, engineer, and infantry teamwork,	bayonet charge, 250
264	cave warfare, 393, 695
armor, infantry, and artillery cooperation, 86, 131, 335, 721	counterattack, 80-81, 98, 150, 197, 204, 206-207, 210, 212-213, 220-221, 230,
assault demolition teams, 218, 222, 256n,	234, 238–239, 244–245, 247–248, 250,
265, 315, 364, 721, 723–724	252, 252n, 254, 254n, 265, 270, 272, 274,
assault of a fortified position, 724	276–277, 300, 309, 320, 335, 339, 343,
base of fire, 697, 701	345-347, 352, 356, 393
bayonet assault, 312	counterbattery fire, 142
chemical warfare, 663	counterlanding, 207, 209, 234
"contact imminent," 719	delaying, 18, 54-55, 146, 207
converging attack, 234	
coordinated attack, 298–299	envelopment, 207, 210
"corkscrew and blowtorch," 218, 364, 384, 724	guerrillas, 47, 86, 121, 148, 169, 171–175 hit-and-run attack, 100, 172
counterbattery fire, 68, 214, 216, 308, 343	infiltration, 117, 125-126, 130, 146, 148n,
counterguerrilla operations, 175, 697	171, 174, 197–198, 202, 207, 210, 221,

Tactics—Continued Japanese—Continued infiltration—Continued 232, 236, 239n, 252, 277, 282, 303, 308, 321, 335, 341, 347, 356, 360 jungle warfare, 675, 719 mopping up, 23 night attack, 121, 139, 235 penetration, 238, 254 raid, 100, 419 sniping, 115, 121, 125, 172, 220, 231, 234, 236-237, 260, 263, 276, 296-297, 308, 328-329, 340-341, 344, 346, 356, 358,	Task Organizations. See also Army units; Marine units; Navy units. Central Pacific Task Forces, 4, 6, 57, 109 TF 31, 229n, 370, 372, 438, 476, 479, 481, 483-485, 487-488 TF 35, 438 TF 37, 431, 438 TF 37, 431, 438 TF 38, 94, 96-97, 280, 416, 421, 431, 438-439 TF 40, 407 TF 50, 57-58, 63 TF 51, 58, 60, 80, 192, 229n, 242-243 TF 52, 56, 60, 69, 99, 99n, 102, 102n, 103, 192
362 suicide attack, 21-22, 100, 179, 194, 222, 380 supporting arms, 44	TF 53, 60, 91, 93-94 TF 54, 60, 99n, 102 TF 55, 60 TF 56, 60, 354, 354n TF 57, 60, 100
withdrawal, 121, 152, 290 Tahara, Mr., 774-775 Taian, 577 Taira, 173-174, 176	TF 58, 60, 97-100, 178-181, 185, 192, 280, 411, 415-418, 421 TF 59, 98 TF 71, 534
Taiwan, 197 Takabanare Shima, 164, 388n Takagi, RAdm Sokichi, 15	TF 72, 534, 561, 566 TF 78, 534 TF 79, 535 TF 95, 373
Takamotoji, 248 Takanyuta, 329 Takao, 777 Takasu, 507	TF 96, 449, 450n TF Able, 476, 478, 488 TG 30.2, 438 TG 30.6, 781
Taku, 533-534 Taku Bar, 539, 545, 552, 621 Talienwan, 522	TG 31.2, 428 TG 31.3, 438 TG 35.9, 438 TG 51.1, 62
Tanabaru, 206 Tanambogo, 708 Tanega Shima, 407	TG 51.2, 62, 90 TG 51.3, 62 TG 52.1, 69
Tangku, 535, 539, 541-542, 548, 550-551, 553, 555, 558, 560, 566-568, 575, 584-585, 590, 592, 597-599, 617-619, 622, 625, 628, 641, 670	TG 94.3, 450 TG 99.2, 373 TG Able, 534 TU 32.1.3, 427
Tangshan, 547-548, 556, 568, 575, 585-586, 590-591, 599, 602 Tarawa, 27, 55, 242n, 410-411, 450, 460, 500n,	TU 58.1, 97 TU 58.2, 97 TU 58.3, 97
658, 661, 666–667, 669, 670, 672–674, 720–722	Tateyama Naval Air Station, 488 Taxis, Col Samuel G., 507n, BGen, 507n Taylor, 2d I t. Wolter, W. 746-749
Tarawa, 621 Target information centers, 102, 103n, 382-383, 670	Taylor, 2dLt Walter W., 746-749 Teeters, Nathan Dan, 755 Tengan, 128
Tartar City, 540 Tasimboko, 686, 709	Tennessee, 152 Tenryu River, 765

```
Terrain—Continued
Tentative Landing Operations Manual, 655,
                                                    river flats, 323
                                                    rivers, 201, 212, 276, 537
Tentative Manual for Landing Operations,
                                                    slopes, 114, 144, 146, 150, 204, 217, 232, 236-
    655, 663n
                                                      237, 248, 251, 253, 261-262, 266, 269, 271,
Tent Camp #1, New River, N.C., 680
Tera, 300, 303, 325, 326n, 333, 335, 337, 339
                                                      277, 282, 312, 337, 346, 356, 363, 393
Terabaru, 126
                                                    soil, 34, 85, 106n, 158
Terauchi, Field Marshall Count Hisaichi, 177n
                                                    streams, 34, 36, 116, 219, 257, 273, 330, 333,
Terrain
                                                    swamps, 307, 719-720, 770-771
  boulders, 112, 360
  caves, 49, 116, 128, 148, 203, 247, 252n, 265,
                                                    valleys and ravines, 36, 50, 118, 130, 136,
    288-290, 295-296, 307, 310, 312, 314-316,
                                                      139, 145, 151, 201–203, 247–248, 250–251,
                                                      271-272, 274, 296, 310, 325-326, 335, 337-
    321, 324, 346, 357, 361-362, 364, 367, 377
  cliffs, 34, 36-37, 139, 158, 169, 201, 233, 288-
                                                      339, 345, 537, 577, 726
    289, 360-361, 704, 726
                                                  Teton, 92
                                                  Thailand, 750, 767-768
  coastal plains, 233, 267
                                                  Thanbyuzayat, 766-767
  creek, 326
                                                  The North China Marine, 583
  defiles, 134, 203
                                                  The Pinnacle, 343-344
  depressions, 244, 254
                                                  The Stars and Stripes, 583
  description, 32n, 34, 36, 49, 51, 69, 78-79,
    86-87, 106, 112, 115-116, 118, 120n, 123,
                                                  Thomas, Col Gerald C., 690; BGen, 196, 412,
                                                      631, 635, 637-639, 643; Gen, 414n, 638n,
    126, 129-132, 134-135, 142, 145, 148, 149n,
    151, 155, 167, 169, 171, 175, 197, 203-204,
                                                      688n, 690n, 701n
                                                  Ticonderoga, 479n
    238, 265, 270, 311, 337, 358, 386, 460, 697,
    705, 720, 722-723, 725
                                                  Tides, 112, 114, 157, 551
  draws, 118, 150, 205, 217, 221, 257, 259, 262,
                                                  Tientsin, 531, 533-536, 539, 541-544, 546-547,
    264-265, 321, 726
                                                      550-552, 555n, 556-558, 563-564, 566, 568,
  escarpments, 204, 335, 337, 351, 351n
                                                      575n, 576-577, 583-585, 588, 590, 598-599,
  flatlands, 34, 323
                                                      602, 607-608, 610, 612-613, 615, 617-618,
                                                      622, 627-631, 637, 639, 641, 731, 733, 759
  gorges, 171, 259
                                                  Tientsin-Peiping road, 567
  hills, 34, 36-37, 49-50, 111, 116, 121, 128n,
                                                  Tientsin Race Club, 553n
    131, 145, 148, 151, 172, 174, 197-198, 202,
                                                  Tinian, 4, 71, 95n, 242n, 412, 674, 704, 704n, 722
    204, 216-217, 231, 233, 250-253, 263, 265-
    266, 269, 271-272, 281, 284, 287-290, 297-
                                                  Tobaru, 125
                                                  Toguchi, 139-141, 144, 146, 151-152
    299, 303, 306, 309-310, 312, 321, 324-325,
                                                  Tojo, Gen Hideki, 15-17, 20
    330, 333, 380, 537
  isthmus, 34
                                                  Tokara, 34
                                                  Tokashiki Shima, 106, 452
  jungles, 87-88, 697, 719-720, 767
                                                  Tokuyama Naval Base, 180
  marshes, 323, 537
                                                  Tokyo, 5, 14n, 16, 18, 21-22, 40, 97-98, 207,
  mountains, 34, 130, 134-135, 138, 146, 162,
                                                      321, 368, 400, 409, 416-418, 428n, 431, 434,
    171, 174, 406, 537, 541, 546, 564, 603
                                                      436, 439, 452, 475, 483, 485, 488, 490, 496,
  mud flats, 537
                                                      498, 500n, 596, 673, 745, 760, 774, 781n,
  peninsulas, 126, 135, 138, 154-155, 299-300,
                                                      783, 785-786
    302, 306, 311, 316
                                                  Tokyo Bay, 438, 470, 479n, 481, 508, 781
  plateaus, 36, 166, 260-261, 306, 346
                                                  Tokyo Plain, 7, 9, 403. See also Kanto Plain.
  ridges, 50, 87, 126, 131, 144-146, 162, 171,
                                                  Toma, 308-309
    188, 194, 198-199, 202, 205, 216, 222, 232-
                                                  Tomb of the Unknowns, 730
    233, 236, 248-249, 260-263, 265, 267-269,
                                                  Tolman, 56
    273, 276, 286, 289-300, 304, 306, 310-312,
    315-316, 318, 326, 328, 330, 332-333, 338-
                                                  Tomigusuki, 47, 300, 318, 320-321
    341, 343-345, 358, 360, 393, 709, 725
                                                  Tominaga, LtGen Kyoji, 732
```

Tomui, 298 Tsukasan, 40, 55, 290, 297-298, 303-304 Tomusu, 290, 328 Tsuno, 404, 406, 408 Tonachi Shima, 99 Tsuwa, 188, 207 Tongking, 522 Tuberculosis, 754, 757 Topeka, 479n Tulagi, 658, 659n, 706, 707n, 708 Tori Shima, 348, 381 Tu Li Ming, LtGen, 584, 586 Torrey, Col Daniel W., Jr., 230n, 495 Turner, RAdm Richmond K., 659; VAdm, 6, Toshino, 776, 776n, 777 11, 58, 60, 62-64, 65n, 71, 73, 78n, 92, 103, Totsuka, VAdm, 484, 487n 109, 118, 140, 158-160, 162, 166, 177, 180, Tower, VAdm John H., 7-8, 412 196, 209n, 225, 229n, 242, 348, 407, 660-661, 667n, 674 Townley, Capt Edward F., Jr., 407n Towns, 38, 120n, 139, 199 Tutuila, 707n, 708 Twining, Gen Merrill B., 430n Townshend, Sir Charles, 655 Toyama, 303 Twining, LtGen Nathan F., 430, 430n Toya Maru, 43 Uchida, LtGen Ginnosuke, 542, 557 Toyoda, Adm Soemu, 178-179 Uchima, 199, 203, 219 Trails, 126, 134-135, 171, 175, 325. See also Uchitomari, 203 roads. Udo, Col Takesiko, 49, 55, 141, 148, 171, 362 Training Uebaru, 188 American, 23, 26-27, 83, 83n, 84-89, 92, 94, Uibaru, 314, 316, 320 195, 276, 281, 389, 398, 411, 423-425, 466-Ulithi Atoll, 4, 21-22, 60n, 65n, 70n, 71, 93-95, 467, 579, 590, 592, 615, 623, 630, 635, 650, 97-98, 415-419, 421, 427, 450 654, 656, 663, 672, 679–684, 686–687, 689– Umezu, Gen Yoshijiro, 439 690, 700, 705-707, 712, 718-721, 726 Unconditional surrender, 432 Japanese, 46, 53, 120, 251 UNION, 746 Transfer lines, 91, 114, 116-117, 157 UNION II, 747, 747n Transport areas, 99, 104, 108, 111-112, 116, Union of Soviet Socialist Republics. See also 158, 179, 184, 241, 665 Soviet Union. 193, 399, 431, 434, 436, 439, Transport quartermasters, 95-96, 391, 447, 476, 522, 525-526, 528, 530, 533, 573, 769, 467, 662, 664. See also Loading operations; 781 Logistics Activities. United Kingdom, 434, 436, 439 Treasury Islands, 668 United Kingdom of the Netherlands, 439 Treaties, 521-522, 531, 569 United Nations, 600, 633 Trilling, Sgt Paul, 128n Charter, 572 Truce agreement, 594-596, 601, 604, 608, 620 Relief Truce teams, 595, 601, 603-604, 610 & Rehabilitation Administration Truk, 4, 39, 444, 449-450, 454-457, 464, 468-(UNRRA), 600–601, 612, 623 United States, 19-20, 26, 39, 70-71, 78, 78n, 745 Truk Occupation Force, 450, 456, 460 87-88, 434, 436, 439, 441, 443, 447-448, Truman, President Harry S., 400, 402-403, 468, 470, 490, 509, 512, 514, 517, 521-522, 431-434, 436, 498, 532, 572-574, 619-620, 524-528, 531-532, 537, 566, 572, 598, 600, 616, 633, 648, 653-654, 656, 658, 662, 665, 632, 633nTsangkou, 541, 566, 579-580, 623, 629, 636 668, 675, 679-681, 706, 710, 714, 716, 729, Tsangkou Field, 560, 563-564, 575-577, 600, 732-733, 739n, 746, 749, 755, 757, 759, 762-608, 616, 618, 623, 627, 638, 643 786 Tsinan, 541-542, 565, 577, 579-580, 623, 639 aid programs, 528, 574 Tsingtao, 490, 522, 533-534, 536-537, 540-541, Congress, 503, 523n, 592, 623n, 633, 657, 687 544, 547, 559-561, 563-566, 568, 575-583, Consulates, 636, 639 592-593, 597-598, 600, 602, 604-608, 615-Department of State, 573, 618, 622, 628, 631, 616, 622-623, 627-632, 635-640, 642-644, 638, 645, 650, 733, 750, 755 647, 650 Personnel, 546-547, 597, 636, 639 Tsugen Shima, 162, 164, 166, 193, 388n Economic missions, 528

```
United States—Continued
                                                  U. S. Strategic Bombing Survey, 684
   Embassies, 544, 639-640
                                                  U. S. War Department, 13, 76, 351n, 354n, 655,
   Foreign Policy, 532-533, 561, 573-574, 590,
                                                        687
                                                  Units of fire, 74, 579
   Government, 573-574, 755
                                                  Unjo, 125
U. S. Army, 3n, 74-76, 400-401, 407, 484, 497,
                                                  Unloading activities, 63, 93, 111, 118, 122-123,
       505, 509, 514, 517, 583, 591, 601, 607,
                                                        125, 135, 155, 157-160, 166, 241, 272,
       655, 667, 703, 712-713, 786. See also
                                                        556
       Army units.
                                                  Unten-ko, 46, 56, 139, 142
U. S. Army Forces, China, 604
                                                  Uraga, 481, 489
U. S. Army Forces, Pacific Ocean Areas, 354n,
                                                  Uragashira, 499
       438, 783
                                                  Uraga Strait, 483
U. S. Coast Guard, 664
U. S. Forces, China Theater, 533, 536, 545,
                                                  Urasoe-Mura escarpment, 194, 205, 211
       555, 557, 559, 568-569, 574, 596-597,
                                                  Ushijima, LtGen Mitsuru, 40-41, 43, 46-48.
       600, 603, 606. See also China Theater.
                                                        50-51, 53-55, 97, 103, 107, 120, 177, 194,
U. S. Marine Corps, 12n, 23, 74, 365, 387, 411,
                                                        205, 210-211, 213, 217n, 219-220, 247,
       413, 442-444, 446-449, 466-468, 518,
                                                        251, 257, 264, 270, 274, 278, 280-281.
       544, 592, 598, 605, 635, 649, 653-654,
                                                        284, 287-290, 292, 298, 321, 338, 338n,
       656-658, 662, 666, 670, 675-677, 679-
                                                        340, 350-352, 356-357, 364, 367, 370,
       681, 687-688, 691, 695, 697, 699, 701-
                                                        386, 392-393, 675
       702, 705, 707, 711-715, 726, 741, 746,
                                                  Vandegrift, MajGen Alexander A., 657-660;
       789. See also Marine units.
                                                        LtGen, 12n, 84n, 196, 412, 412n, 413-414,
  Equipment Board, 606
                                                        414n, 422, 448; Gen, 570n, 589n, 592n,
  Programs
                                                        605n, 606n, 615n, 621n, 622n, 624n, 656.
    barrage balloon, 712
                                                        663, 664, 676, 686, 686n, 690, 691, 709
    defense battalion, 688
                                                 Vegetation, 34-35, 38, 86, 135, 145, 166, 171,
    demobilization, 442-443, 445, 450, 469-
                                                        307, 310, 360, 537, 719. See also Terrain
       470, 499, 556, 571, 590-592, 615
                                                        features.
    escort carrier, 649
    FMFPac base roll-up, 445
                                                   bamboo, 171
                                                   banana trees, 769
    glider, 713
                                                   cereal grains, 537
    mobilization, 689
                                                   citrus trees, 770
    parachute, 707, 713
                                                   coconut groves, 86
    personnel procurement, 442, 445-446
                                                   kaoliang, 527, 539, 610
    postwar garrisons, 463
                                                   kunai grass, 88
    Women's Reserve, 23, 678
                                                   palmetto, 307
U. S. Naval Station, Olongapo, 740
                                                   papaya, 770
U. S. Naval Training Center, Bainbridge, Md.,
                                                   rice paddies, 38, 139, 204n, 323, 337, 346, 492,
U. S. Naval Training Center, Great Lakes, Ill.,
                                                       502n, 527, 537
                                                   rubber trees, 764
      443
                                                   sweet potatoes, 38, 455, 492
U. S. Navy, 3n, 8, 63, 75, 78, 209, 382, 400-401,
                                                   sugar cane, 38, 210, 323, 704
      411, 439, 460, 467, 484n, 490, 553, 591n,
      622, 642, 647, 656-658, 660, 667, 707,
                                                 V-E Day, 218, 767
      712. See also Navy units.
                                                 Vehicles
  Basic Post-War Plan No. 2, 446
                                                   American, 74, 111-112, 123, 135, 174, 241,
                                                       270, 293, 325, 333, 551, 555, 560, 612,
  personnel, 24, 479, 507n, 552, 546, 600, 664,
      670, 691, 726, 755
                                                       625, 667, 693, 703, 705
  V–12 College Program, 445–446
                                                     ambulance jeeps, 335, 729
U. S. Strategic Air Force in the Pacific, 430,
                                                     amphibian tractors, 90, 93, 104, 111-112,
      433
                                                       114, 116-117, 123, 141, 157-158, 176,
```

Vehicles—Continued Wana Draw, 234, 236, 257, 258-263, 265-266, 281-282, 287, 293, 296-297 American—Continued amphibian tractors—Continued Wana Ridge, 232, 238-239, 257, 259-266, 287, 241, 272, 275n, 302, 302n, 304-306, 309-310, 315, 330, 551, 667-669, 704, 723 War Area Service Corps (WASC), 583 amphibian trucks, 112, 114, 116, 157-158, War Crimes Commission, 464 303, 305, 667-668 War crimes trials, 462, 745, 752, 775n, 787 armored amphibian tractors, 86, 104, 111-War crimes tribunals, 457 112, 114, 140, 193, 209-210, 218n, 222, War criminals, 456, 463-464, 498, 499, 752 235, 269, 302, 305, 324, 332, 360n, 384-War Criminal Stockade, Guam, 464 385, 385n, 704 War Dogs, 25, 171, 360n, 695, 713-714 Ward Road Gaol, 755 automobiles, 612, 742 bulldozers, 134, 325, 392, 551, 723 Warm Springs, Ga., 708 cargo carriers (Weasels), 123, 705 Warner, LtCol Jack F., 602 jeeps, 123, 259n, 353, 558, 586, 612-613, War Plans Section, Div P&P, HQMC, 688 625, 694, 727 Washburn, Maj Richard T., 364 prime movers, 123, 392 Washington, D. C., 5, 9, 13, 56, 431, 437, 448tractors, 112, 160, 325, 478, 742 449, 508, 532, 546, 555, 569, 571-572, trailers, 123, 169, 705 547, 604, 621, 623, 627n, 628, 633n, 641trucks, 123, 235, 372, 325, 346, 528, 612, 642, 677-678, 706 625, 664, 714, 742 Wasp, 26, 98, 416, 418-419, 479nJapanese, 139, 277-278 Watanabe, LtGen Masao, 34-40 trucks, 132, 230, 289, 545, 563 Watson, MajGen Thomas E., 24, 62, 65-67, 90, Vella Lavella, 706 95, 195, 347 Vella Gulf, 426, 428 Wavell, General Sir Archibald V., 3n Veterans Administration, 503 Weapons V-J Day, 441, 445-446, 448-450, 682, 785 American, 74, 85, 479, 579, 590, 664, 695, Vladivostok, 522 703-704, 720, 724. See also Ammuni-Vogel, MajGen Clayton B., 699, 707 units; Volcano Islands, 14, 461 tion; Armv Marine Vehicles. Wachtler, Col Walter A., 66, 197 antiaircraft guns, 784n Wada, MajGen Kosuke, 45, 289 assault guns, 217 Wade, LtCol Sidney S., 66 automatic rifles, 697-698, 701 Wainwright, LtGen Jonathan M., 439, 744, 768 automatic weapons, 697 Wakayama, 492, 786 bangalore torpedoes, 724 Wake Island, 450, 452, 455, 457, 459, 464, 464n, bayonets, 267, 697, 721 690, 733, 737, 737n, 738, 755-756, 758, bazookas, 286, 701-702, 723 786 BARs, 692n, 696-700, 724 Waldorf, LtCol Harry A., 353 carbines, 184, 696, 700 Walker, Maj Anthony, 118, 135, 173, 275-276, crew-served weapons, 235, 269, 282, 314, 280n, 283, 299; LtCol, 136n Wallace, Col Clarence R., 347, 350, 353n, BGen, 8-inch howitzers, 186n, 189, 193, 211, 249, 385, 385n, 386Wallace, MajGen Fred C., 62, 160, 378-380 81mm mortars, 74n, 127, 140, 142, 204, 235, Wallace, LtCol Ricard W., 123 259-260, 333, 341, 343, 387, 692n 695 Wallace, BGen William J., 61, 95, 176-177, 181, 11.75-inch rockets (Tiny Tims), 421, 715 183, 226, 241 .50 caliber machine guns, 74n, 177n, 184, Walsh, Capt Kenneth A., 371 690 Walt, Col Lewis W., 723 5-inch guns, 104, 689 Wana, 203, 231, 234, 236, 238, 256-257, 262, 5-inch rockets, 340, 348, 364n, 715

57mm recoilless rifles, 351, 387

264, 266

```
Weapons-Continued
Weapons-Continued
  American-Continued
                                                   American—Continued
    flamethrowers, 231, 250, 253, 262-263, 258,
                                                     rocket launchers, 25, 104n, 154-155, 192,
      312, 361n, 386n, 667, 701-704, 704n,
                                                       217, 238, 264, 296, 305, 316, 343, 363,
      720-721, 723-724
                                                       413, 419, 426, 695, 714-715
    flamethrowing tanks, 201, 201n, 221, 260-
                                                     7-inch guns, 689
      261, 267, 320, 343, 351, 362-364, 384,
                                                     75mm guns, 201n, 385n, 692n, 695, 703,
      386n, 703, 705, 718, 722-723, 725
                                                        723
    flat trajectory cannon, 201, 222
                                                     75mm howitzers, 86, 114, 189n, 193, 216n,
    4.2-inch mortars, 112, 238, 259, 364, 387,
                                                       218, 218n, 267, 385, 385n, 689, 692, 694,
    4.5-inch rocket, 714
                                                     75mm recoilless rifles, 351n, 387
    14-inch rifles, 188
                                                     200mm guns, 690, 692n, 702
    40mm guns, 672, 690
                                                     240mm howitzers, 385
    .45 caliber pistols, 184
                                                     2.36-inch bazookas, 387
    grenades, 149-150, 217, 237, 244, 247, 251,
                                                     16-inch guns, 249
      267, 296, 612, 725
                                                     60mm mortars, 74n, 320n, 589-590, 692n,
    grenade launchers, 191, 696, 696n, 697, 700
                                                        695-696, 711
    guns, 192, 274, 667
                                                     submachine guns, 696-698
    half-tracks, 236, 384, 384n, 695, 702
                                                     tank dozers, 134, 306, 318, 340, 345, 360,
    howitzers, 116, 192, 384, 387, 667
                                                       362, 723
    light tanks, 703-704, 722
                                                     tanks, 86n, 93, 111-112, 114-115, 120, 126,
    Long Toms, 106
                                                        131-132, 135, 158n, 190, 194, 199-201,
    machine guns, 150, 184, 209, 228, 263, 267,
                                                       201n, 203, 204n, 214, 217, 218n, 221-
      277, 590, 613, 619, 689, 692n, 695-696,
                                                       222, 222n, 231-232, 235-238, 247-249,
      700, 720-721, 723
                                                       251, 253, 256-257, 259-265, 267, 269,
    medium tanks, 111n, 201n, 235, 259, 262,
                                                       271-272, 298, 302, 305-306, 308-310,
      264-265, 267-268, 309, 312, 333, 339-
                                                       314-315, 316n, 318, 320, 324-325, 335,
      340, 354, 358, 503n, 703, 705, 722, 725
                                                       337, 339-346, 353-354, 357-358, 360,
    mines, 627
                                                       362-363, 384-385, 385n, 386, 386n, 409,
    mortars, 146, 201, 209, 216-217, 220, 248,
                                                       503, 551, 558, 579, 675, 703n, 704, 718,
      260, 263, 265, 277, 314, 339, 345, 384-
                                                       721-725
      385, 387, 586, 589-590, 613, 619
                                                     37mm guns, 236, 264, 305, 308, 311-312,
    naval guns, 382
                                                       318, 384n, 692n, 695, 696n, 703, 723
    90mm guns, 183, 184n, 689-690, 692, 712
                                                     3-inch guns, 689
    155mm guns, 24, 106, 186n, 189, 211, 385,
                                                     12-inch rifles, 175
      385n, 386, 689
                                                     20mm cannon, 177n
    155mm guns (self-propelled), 385
                                                   Japanese, 19, 45, 152, 289, 312, 557, 581,
    155mm howitzers, 74n, 167, 211, 320, 385,
                                                        720, 724
      385n, 386
                                                     antiaircraft guns, 144, 374
    105mm guns, 725
                                                     antipersonnel land mines, 172
    105mm howitzers, 74n, 114, 144, 167, 189,
                                                     antitank guns, 194, 201, 236, 239, 248, 251,
      194, 216n, 262, 267, 320, 355n, 613, 625,
                                                       260, 265, 337, 341, 354, 386
      629, 635, 668n, 692-694
                                                     automatic weapons, 45, 232, 237, 248, 251,
    105mm howitzers, self-propelled (M-7s),
                                                       308, 310, 312, 330
      218n, 257, 263-264, 305-306, 309, 311,
                                                     "Baka" bomb, 186
      314, 318, 362, 384, 384n, 385, 385n, 695,
                                                     bamboo spears, 130
      725
                                                     bayonets, 130, 221
    pole charges, 724, 724n
                                                     booby traps, 134
    recoilless rifles, 351n, 387
                                                     cannon, 350
    rifles, 74n, 184, 696, 696n, 697-698, 700,
                                                     depth charges, 511
      702, 724-725
```

Weapons—Continued	Weapons—Continued
Japanese-Continued	Japanese—Continued
dual-purpose guns, 484	rockets, 186
8-inch guns, 152, 324	75mm guns, 44-45, 49, 142, 191, 316, 718
8-inch rockets, 308	70mm howitzers, 44, 49
81mm mortars, 44, 45, 49, 54	6-inch guns, 142, 142n, 308
field guns, 308	smoke grenades, 254, 262, 276
15cm guns, 50, 106, 186n	tanks, 82, 206, 212, 278
57mm guns, 45	torpedoes, 511
flat-trajectory cannon, 282	13mm antiaircraft guns, 47, 54
14cm guns, 47	37mm guns, 44
47mm antitank guns, 44-45, 49, 199, 231,	320mm spigot mortars, 45, 308
259, 296, 344	12cm guns, 47
grenades, 128, 130, 146, 150, 172, 202, 207,	20mm cannon, 45, 120, 127, 137, 142, 146,
227-228, 232, 236-237, 248, 250, 260,	151, 310-311, 692n
339, 341, 343	25mm antiaircraft guns, 54
grenade launchers, 49, 120, 150n, 237,	Weapons companies, platoons, 135, 171, 305,
251n, 262, 309	692, 692n, 695-696, 702, 711. See also
guns, 207, 407, 484	Army units; Marine units.
harbor mines, 506n	Weart, MajGen Douglas L., 545
howitzers, 207	Weather, 36, 64, 66, 78, 90-91, 109, 118, 129,
knee mortars, 150, 150n, 172	132, 182, 201, 219, 223, 229, 266, 275, 292-
light tanks, 45	293, 297
machine cannon, 45, 47, 304	climate, 86, 537
machine guns, 44–46, 49, 54, 115, 117–118,	clouds, 79, 109, 223
120, 126, 128–129, 131, 138–139, 142,	dust storms, 537
144–145, 148, 150, 162, 173, 188, 191,	fog, 118, 222
193-194, 201-202, 204, 212, 221-222,	gales, 64
231, 234–236, 238, 239n, 244, 248–249,	humidity, 129
251, 251 <i>n</i> , 253, 260, 262–263, 265, 267,	monsoons, 64
273, 281, 284, 309, 335, 350, 393, 511,	rain, 36, 132, 160, 190, 201-202, 218, 229,
723, 773	241n, 265–266, 271, 275, 293, 325
medium tanks, 45	storms, 293
mines, 64, 99–100, 102, 114, 125, 131, 134,	temperature, 109, 537
139, 154, 194, 203, 204n, 222n, 236, 265,	typhoons, 38, 201, 241n, 483, 503, 560-561,
275n, $310-311$, 318 , 324 , 344 , 346 , 511 ,	566, 603
726	winds, 64, 109, 560
mortars, 44-45, 111, 114, 117-118, 126-	winter, 551, 734
128, 131, 139-140, 144-146, 148, 150-	Wedemeyer, MajGen Albert C., 529; LtGen,
151, 162, 164, 173, 188, 193-194, 198,	437, 533, 535, 544-545, 555, 571-574, 579,
201, 204, 207, 212, 221, 230-234, 236-	585-586, 596-597, 603-604, 632-633; Gen,
238, 244-245, 248-252, 254, 256, 259-	529n
260, 263, 265, 267, 271, 275-276, 281,	Weihaiwei, 522, 544, 564, 578
284, 286, 309, 311, 341, 350-351, 383,	Weihsien, 547, 566, 577, 579
485	Weiland, Maj Charles P., 419
mountain guns, 148, 150	Weir, Col Kenneth H., 181, 378
90mm mortars, 191	
150mm guns, 451, 350	Wellington, N.Z., 663, 663n, 710
105mm howitzers, 45, 142, 247, 350	Wensinger, Col Walter W., 493, 495
120mm guns, 47, 308	Weser River, 747
rifles, 120, 130, 138, 145-146, 150, 248,	Western Carolines, 449
251n, 262, 273, 773	Western Islands Attack Group, 92, 104, 178

Western Manchuria, 532 Yagihara, 501 Western Pacific, 3n, 18, 94, 97, 430, 462, 470 Yahara, Col Hiromichi, 41, 41n, 51n, 190-191, Westertimke, 749 206-207, 213, 338n, 357, 389 West Field, 599 Yaka, 129, 134 Westphalia, 541 Yakabi Shima, 104 Whaling, Col William J., 146, 146n, 148n, 151, Yakada, 129, 134 283, 307, 360, 694 Yakamaru, Maj, 51n Whampoa, 525-526 Yalta Conference, 399, 432, 530-531 Whangpoo River, 642, 644-645, 733 Yamadadobaru, 138 White House, 402 Yamaguchi Prefecture, 493, 500-502, 506, 514 White Plains, 96 Yamashita, Gen Tomoyuki, 775n White, Maj Robert O., 186 Yamato, 180 Wichita, 496 Yamazaki, 408 Wieseman, LtCol Frederick L., 628, 631 Yangtze River, 372, 522, 528, 533, 594, 640, Wilkes Barre, 479n 642-645, 758 Wilkes Islands, 459 Yangtze Valley, 637-638 Wilkinson, VAdm Theodore S., 408 Yap, 9, 84n, 449-450, 453, 462 Window, 185, 185n, 201n, 208 Winslow, SgtMaj Robert R., 785 Yeaton, LtCol Samuel S., 283n Wisconsin, 479n Yeh-Chien-Ying, Gen. 594 Woleai Atoll, 450, 455, 462, 463n Yehhsien, 577 Woodhouse, LtCol Horatio, C., Jr., 115, 129, Yellow List, 783 141, 237, 245, 247, 280, 296 Yellow Sea, 534, 561 Woodruff, MajGen Roscoe B., 514, 517 Yenan, 526-527, 532, 548, 564, 588, 609-610. Woods, MajGen Louis E., 26, 373-373, 376, 430, 632 566, 576, 578, 608; LtGen, 225n, 372n, Yingkow, 569 373n, 376n, 552n, 566n, 583n, 586n, 591n, Yofuke, 142, 144 686n, 704n, 786n, 789 Woosung, 734, 734n, 752 Yokohama, 484, 488, 492, 509, 738, 745, 760, 781, 783 Woosung Prison Camp, 733, 738, 750, 752-757, 760, 781 Yokosuka, 45, 438n 439, 441, 464, 470, 481, 483-World War I, 525, 653, 662, 691, 712 485, 487-490, 495, 509, 509nWorld War II, 39, 573, 653-654, 656, 658, 663, Air Station, 479, 481, 485, 488 667-668, 670, 672, 677-678, 682, 685, 689, Naval Base, 438, 475, 481, 483-484, 489n 693n, 702, 705, 712, 715, 717, 727, 730–731, Occupation Force, 438, 464, 476, 484 787–788 Yonabaru, 36, 50, 66, 233, 236, 266-270, 272, Worton, BGen William A., 397n, 465, 534, 544-290, 293, 296 548, 552, 553, 558, 573, 606, 618; MajGen, Yonabaru-Naha road, 272 465n, 534n, 553n, 554n, 555nYonai, Adm Mitsumasa, 15 Wotje, 455, 462 Yonawa, 272, 274 Wright, LtCol Erma A., 139, 189 Yontan airfield, 46, 50, 54-55, 68, 115, 117, 120, Wright, RAdm Jerauld, 62 120n, 123, 126, 128, 129n, 130, 158, 158n, Wyckoff, Maj Don P., 239n 159, 176–177, 181, 183–184, 227-228, 228n, 230n, 274, 379 X-Day, 404, 407-408 Yontan Hill, 126

Yabuchi Shima, 132 Yae Take, 142, 142n, 144, 146, 148, 148n, 150-151, 154, 169, 172 Yaeju Dake, 351-352 Yaeju Dake-Yuza Dake Escarpment, 289 Yagachi Shima, 139, 173, 388n Yorktown, 419, 479n Yoron Shima, 34 Yost, LtCol Donald K., 428, 428n; BGen, 424n, 428n

Young, Sir Mark, 752 Yunagusuku, 290 Yuan Shih-K'ai, 525 Yuza, 331, 333, 335 Yuza Dake, 335, 337, 351-352 Yuza Dake-Yaeju Dake Escarpment, 333, 351-352 Yuza Hill, 333, 335, 342 Zamboanga, 535, 552 Zampa Misaki, 118, 126 Zawa, 330-331, 333 Zentsuji Prison Camp, 734, 736n, 760 Zillig, Edward, 503 Zushi area, 481

